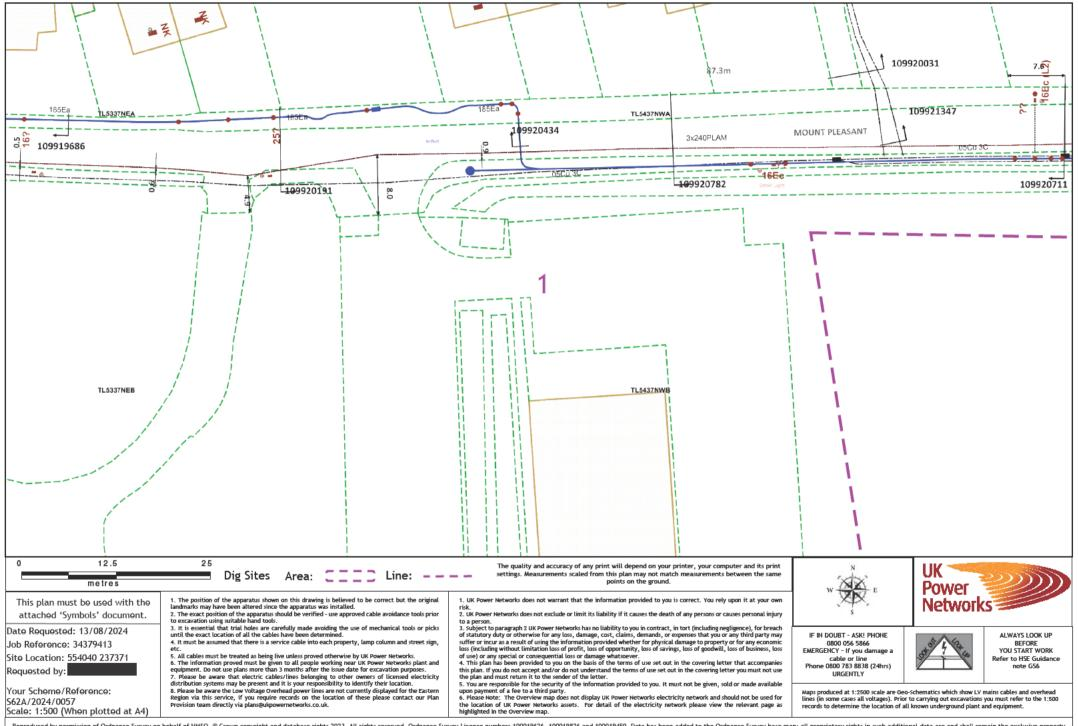
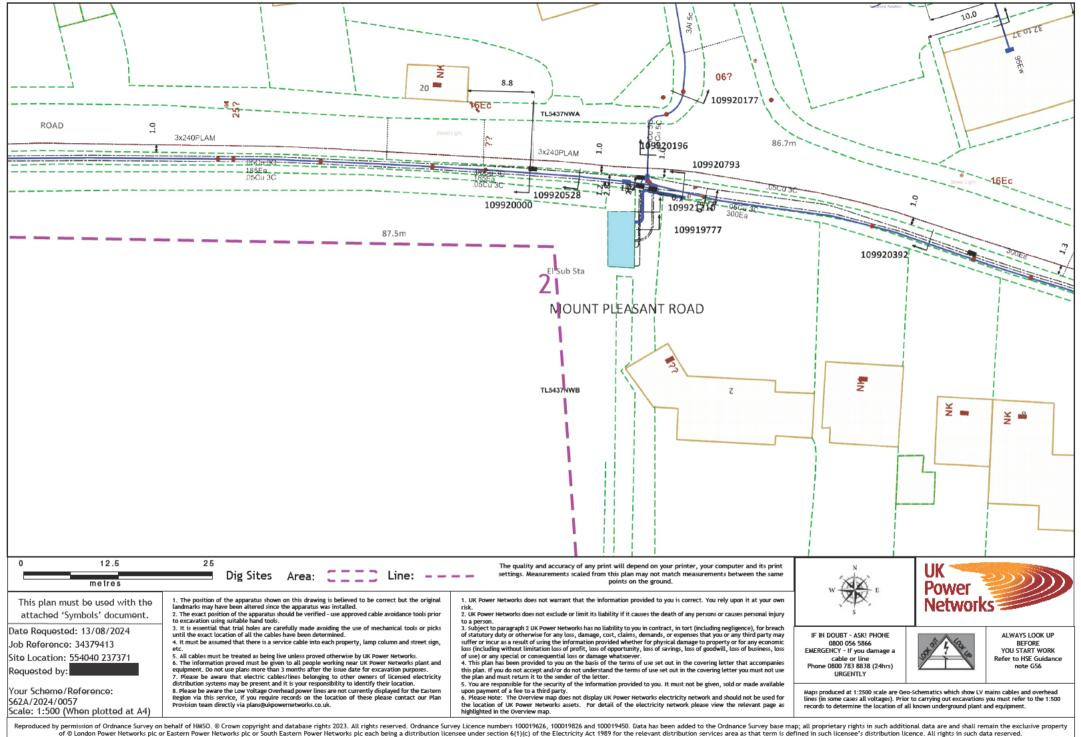


eproduced by permission of Ordnance Survey on behalf of HMSD. © Crown copyright and database rights 2023. All rights reserved. Ordnance Survey Licence numbers 100019826, and 100019450. Data has been added to the Ordnance Survey base map; all proprietary rights in such additional data are and shall remain the exclusive property of © London Power Networks plc or Eastern Power Networks plc or South Eastern Power Networks plc each being a distribution licensee under section 6(1)(c) of the Electricity Act 1989 for the relevant distribution services area as that term is defined in such licensee's distribution licence. All rights in such data reserved. Plans generated by DigsAFE Pro<sup>®</sup> software provided by Linesearch-HobeforeUdig.

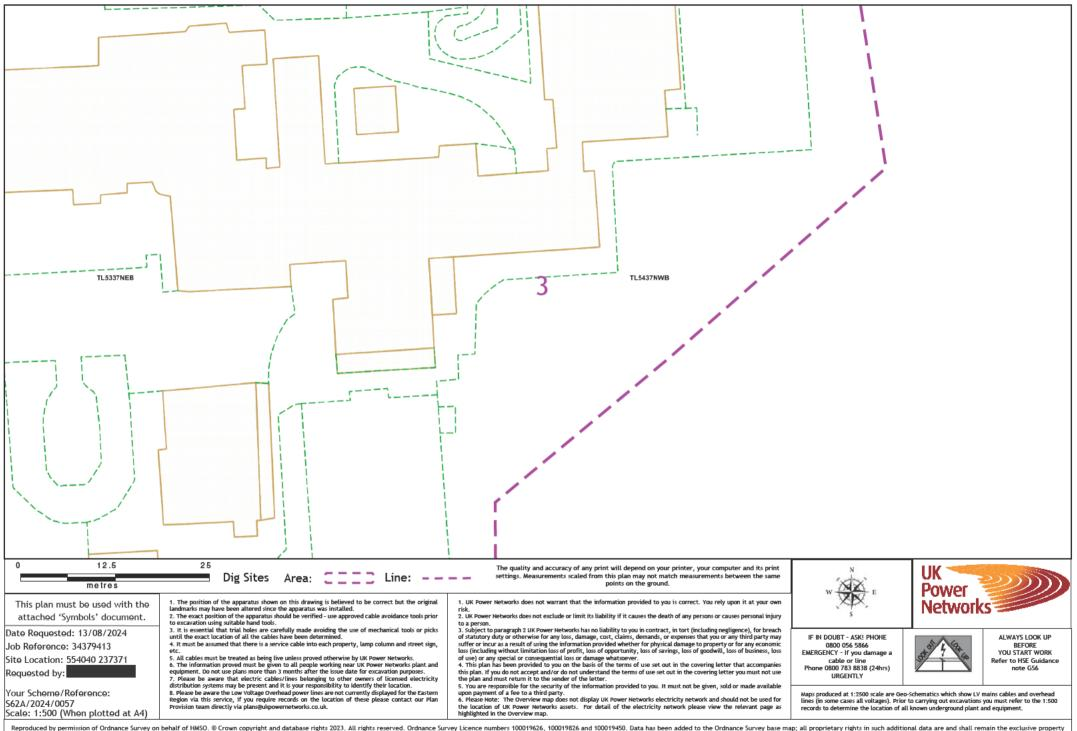


Reproduced by permission of Ordnance Survey on behalf of HMSO. © Crown copyright and database rights 2023. All rights reserved. Ordnance Survey Licence numbers 100019626, 100019826 had 100019450. Data has been added to the Ordnance Survey base map; all proprietary rights in such additional data are and shall remain the exclusive property of © London Power Networks plc or Eastern Power Networks plc or South Eastern Power Networks plc each being a distribution licensee under section 6(1)(c) of the Electricity Act 1989 for the relevant distribution services area as that term is defined in such licensee's distribution licence. All rights in such data reserved. Plans generated by DigSAEP F0° Software Provided by LineserchbeforeUdig.

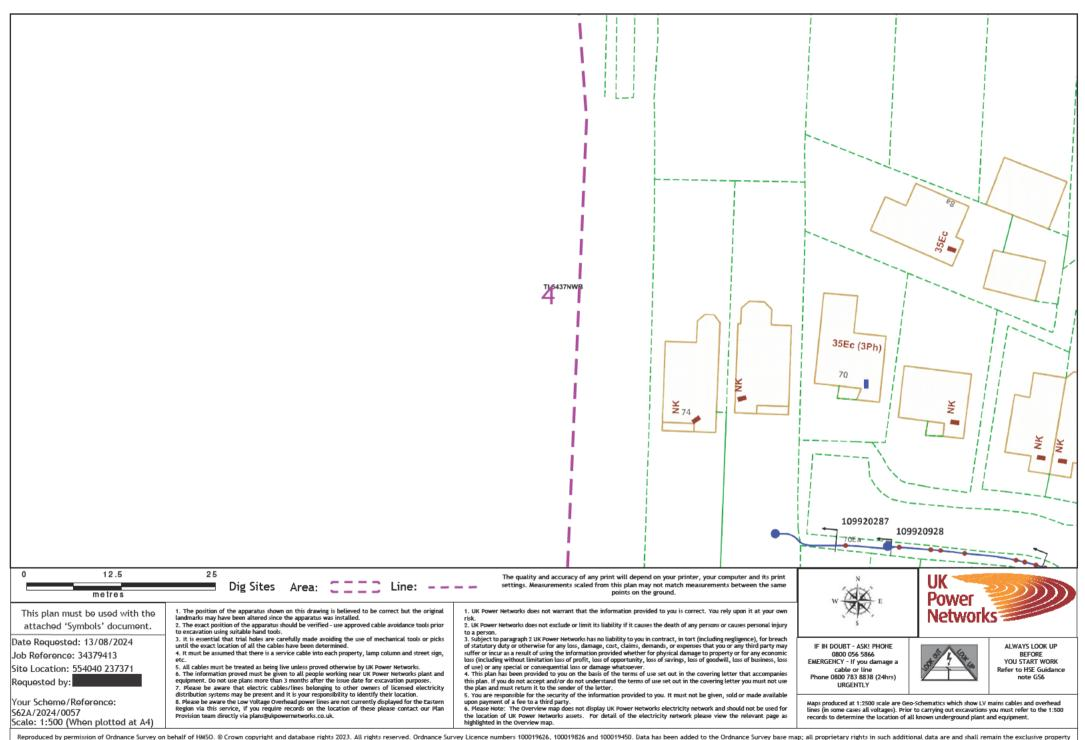


Plans generated by DigSAFE Pro™ software provided by LinesearchbeforeUdig.

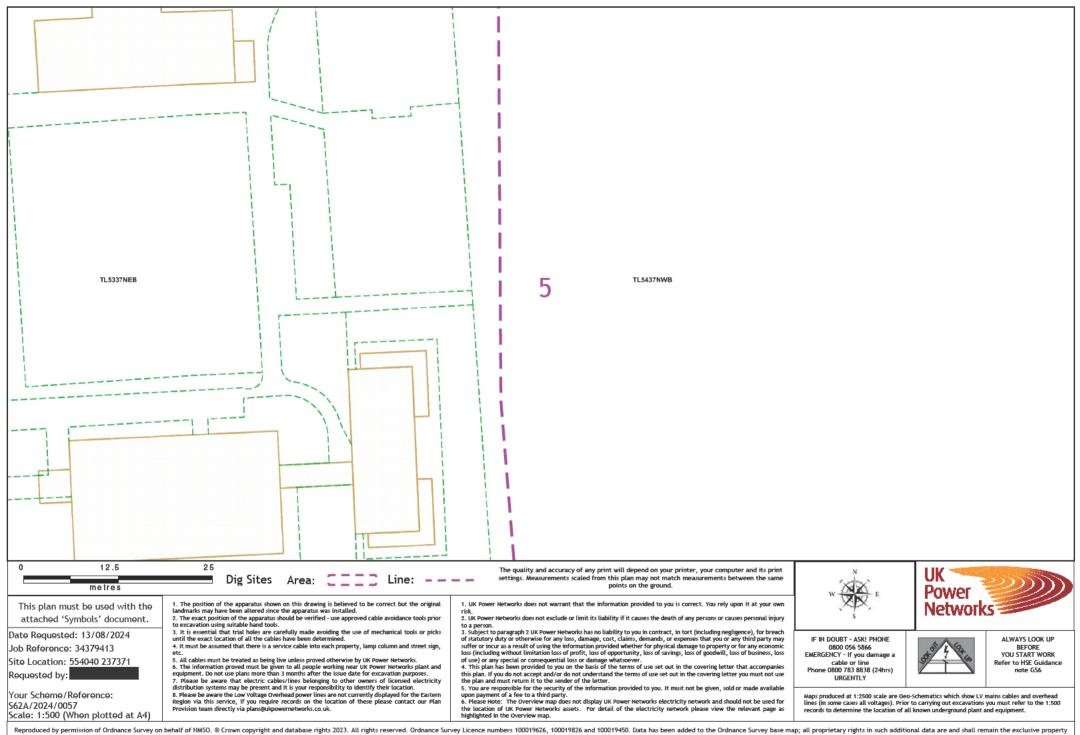
ned in such licensee's distribution licence. All rights in



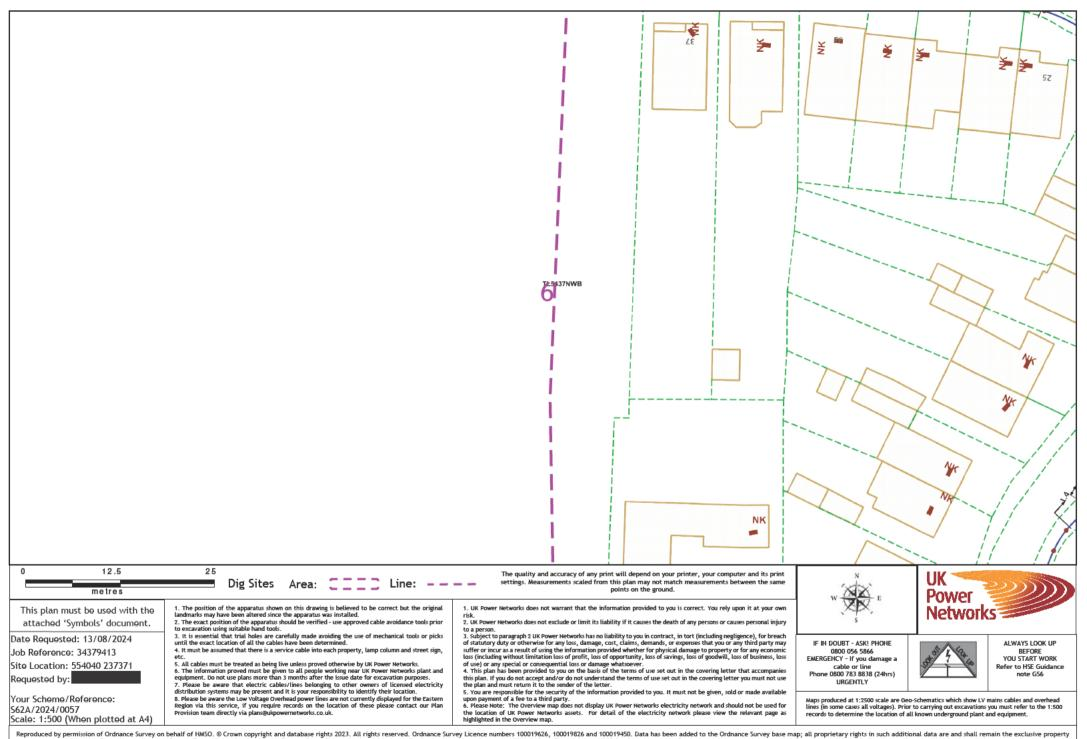
of © London Power Networks plc or Eastern Power Networks plc or South Eastern Power Networks plc each being a distribution licensee under section 6(1)(c) of the Electricity Act 1989 for the relevant distribution services area as that term is defined in such licensee's distribution licensee. All rights in such data reserved. Plans generated by DigSAFE Pro™ software provided by LinesearchbeforeUdig.



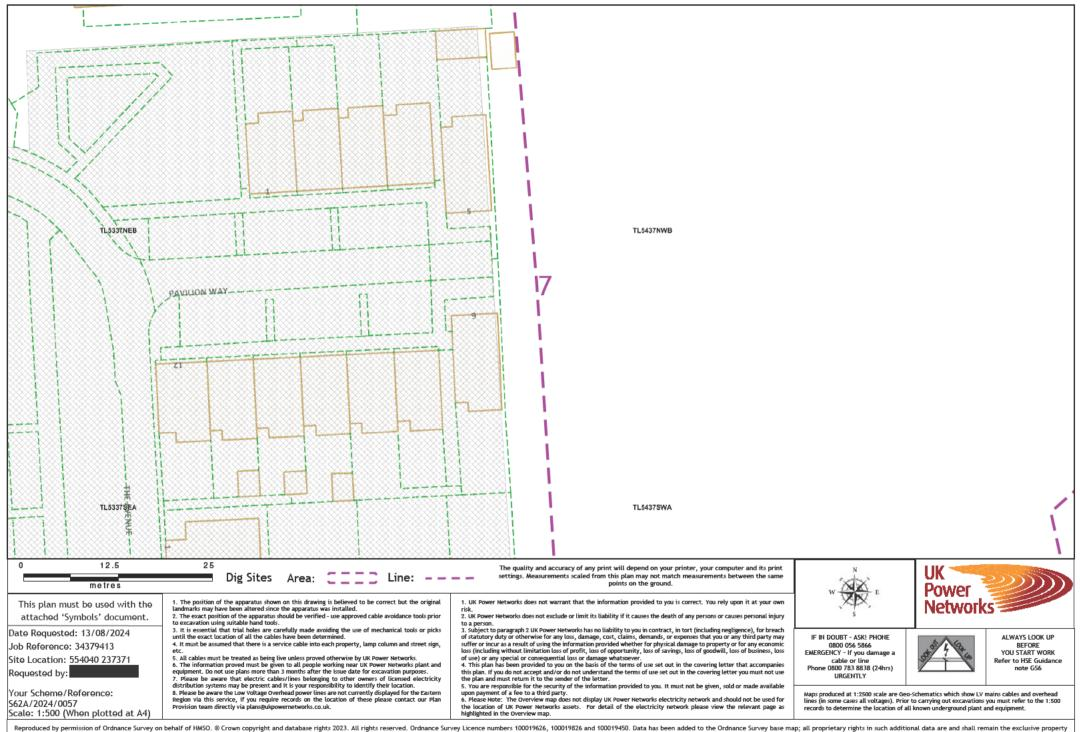
oduced by permission of Ordnance Survey on behalf of HMSO. © Crown copyright and database rights 2023. All rights reserved. Ordnance Survey Licence numbers 100019826, 100019826 and 100019826 and 100019826 and 100019826 and 500019826 and 500019



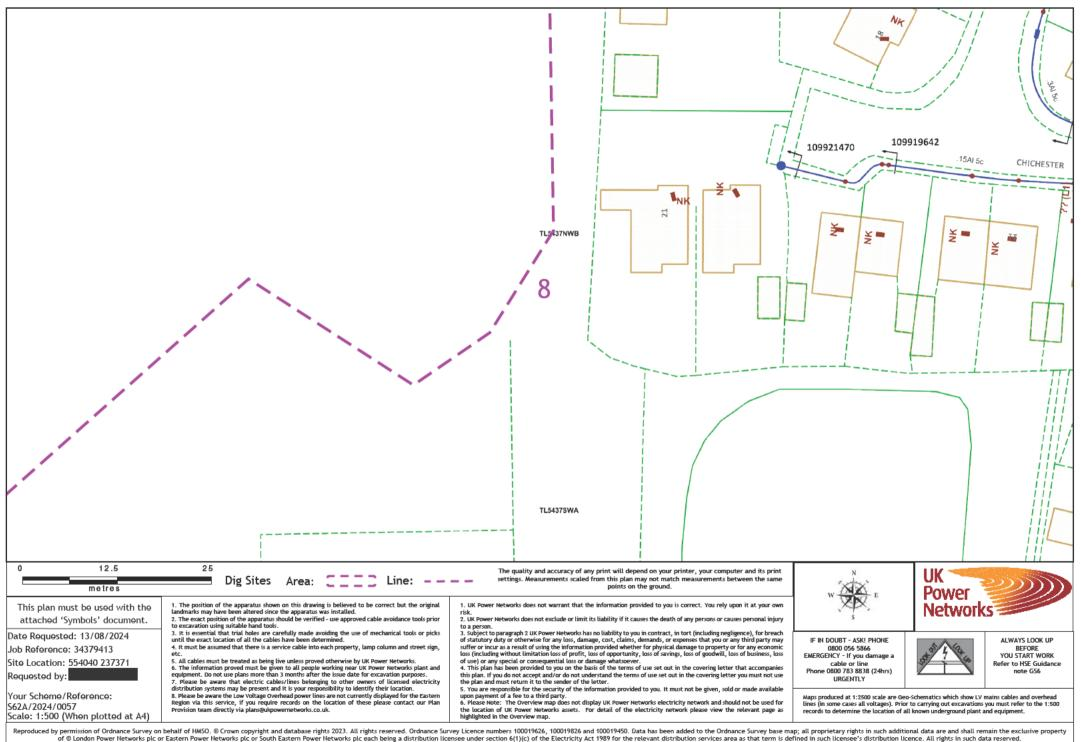
roduced by permission of Ordnance Survey on behalf of HMSD. © Crown copyright and database rights 2023. All rights reserved. Ordnance Survey Licence numbers 100019826, 100019826 and 10



of © London Power Networks plc or Eastern Power Networks plc or South Eastern Power Networks plc each being a distribution licensee under section 6(1)(c) of the Electricity Act 1989 for the relevant distribution services area as that term is defined in such licensee's distribution licensee. All rights in such data reserved. Plans generated by DigSAFE Pro<sup>®</sup> software provided by LinesearchbeforeUdig.

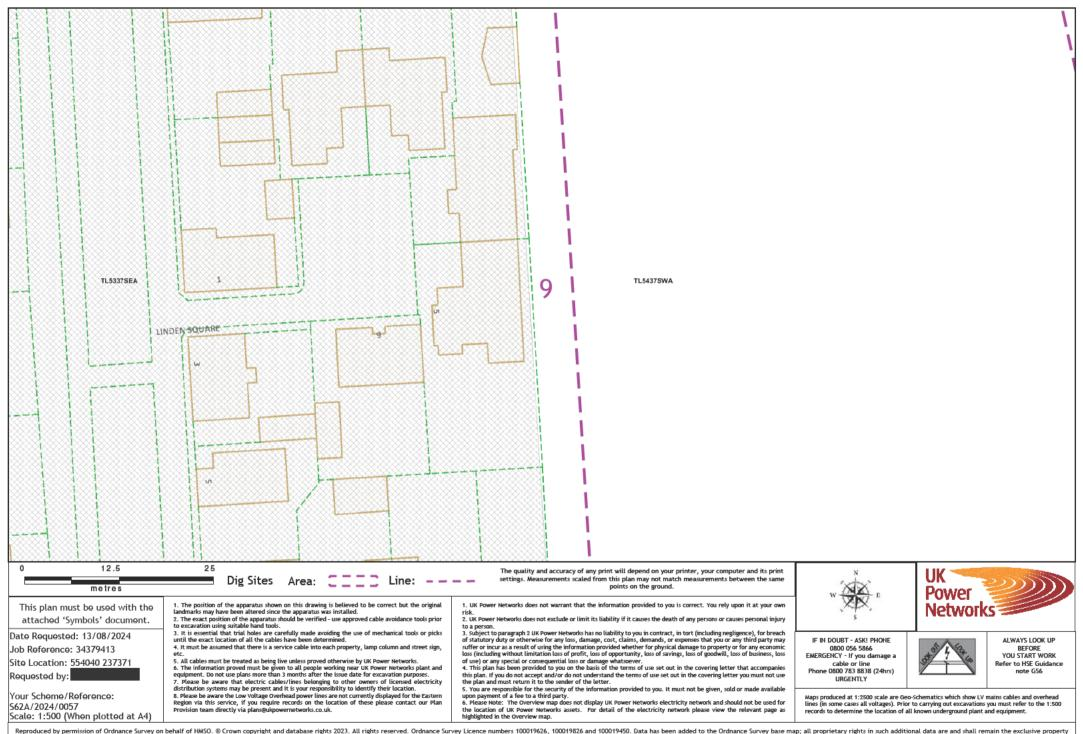


oduced by permission of Urdnance Survey on behait of HMSO. © Crown copyright and database rights 2023. All rights reserved. Ordnance Survey Licence numbers 100019826, 100019826 and 100

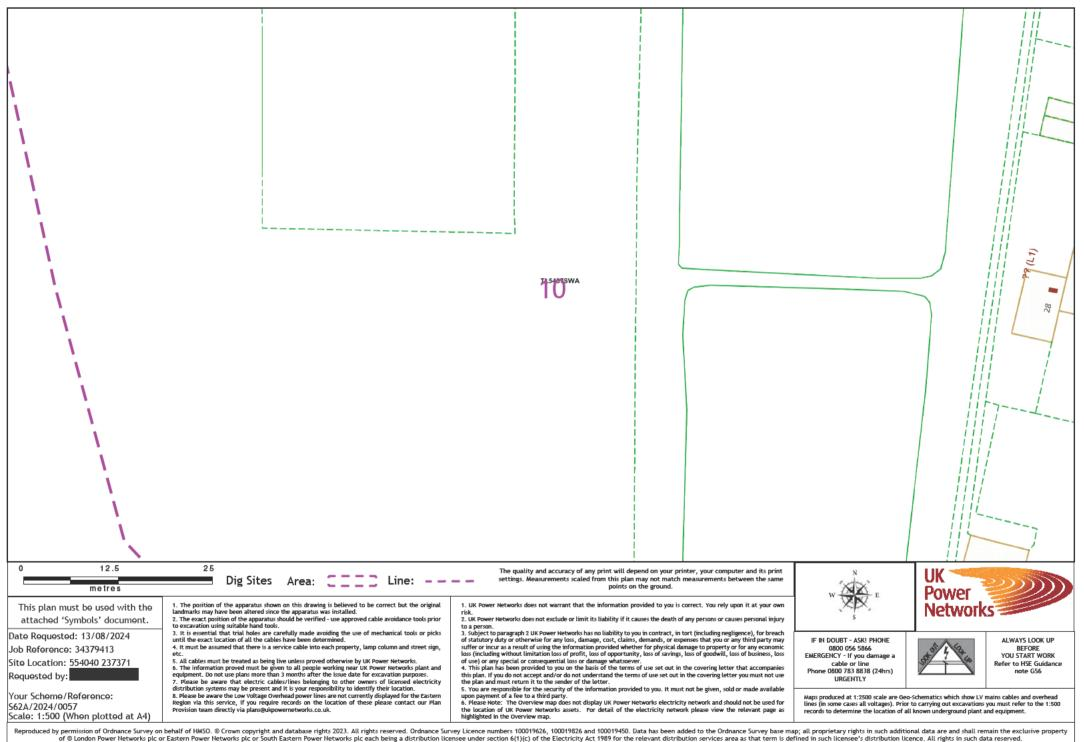


Plans generated by DigSAFE Pro<sup>™</sup> software provided by LinesearchbeforeUdig.

searchbeforeUdig.

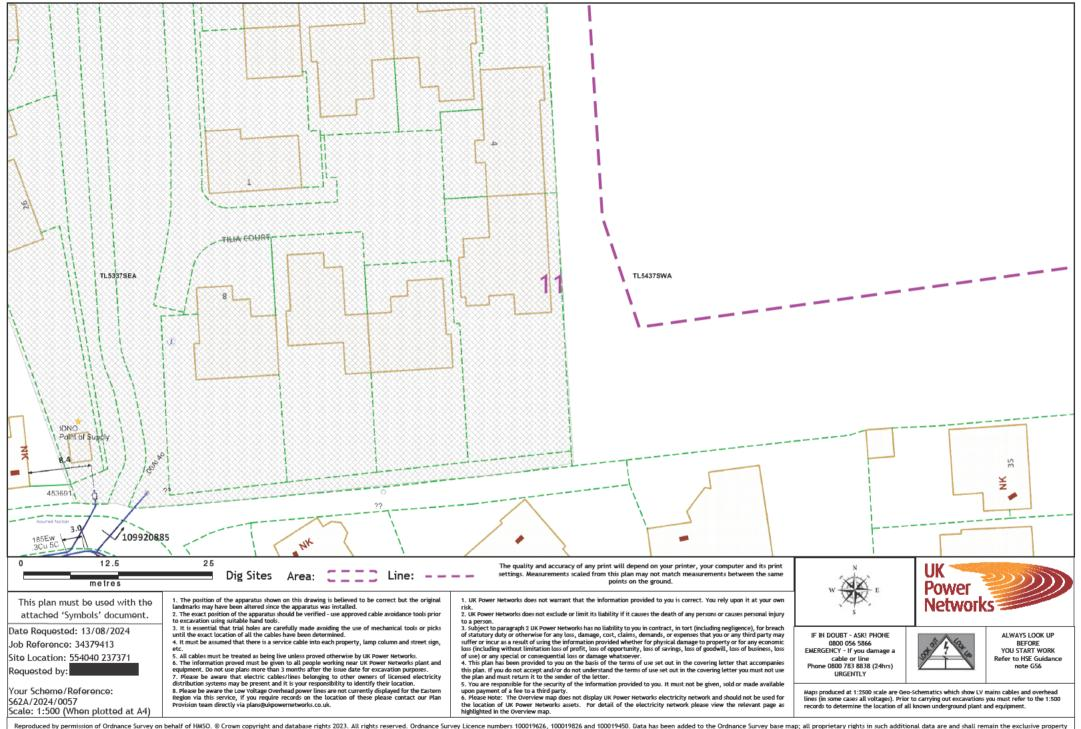


roduced by permission of Ordnance Survey on behalf of HWSO. © Crown copyright and database rights 2023. All rights reserved. Ordnance Survey Licence numbers 100019626, 100019826 and 100019450. Data has been added to the Ordnance Survey base map; all proprietary rights in such additional data are and shall remain the exclusive property of © London Power Networks plc or Eastern Power Networks plc or South Eastern Power Networks plc each being a distribution licensee under section 6(1)(c) of the Electricity At 1989 for the relevant distribution services area as that term is defined in such licensee's distribution licence. All rights in such data reserved. Plans generated by DisSAFE Pro<sup>®</sup> software provided by LinesearchbeforeUdig.

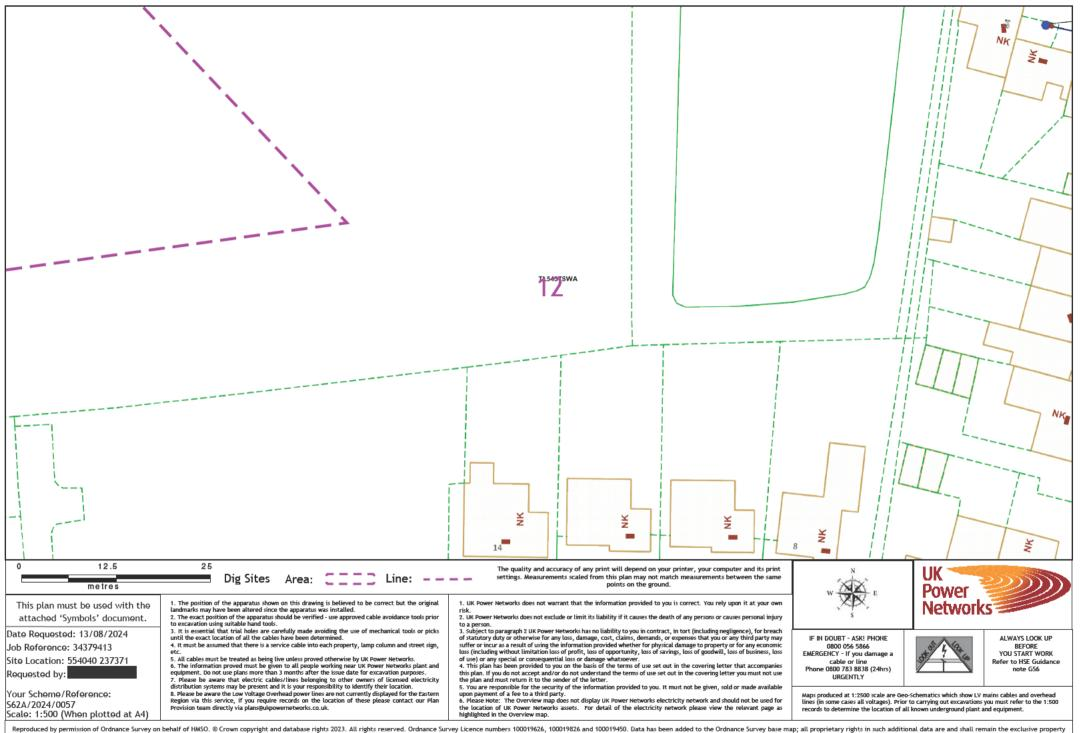


Plans generated by DigSAFE Pro™ software provided by LinesearchbeforeUdig.

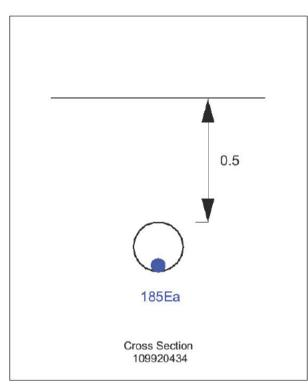
is cribución services area as chac cerm is defined in such ticensee's di

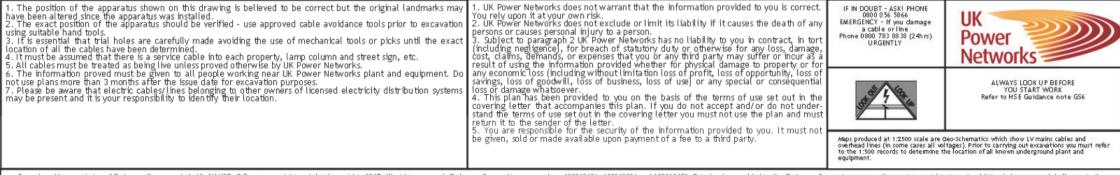


oduced by permission of Ordnance Survey on behalf of HMSO. © Crown copyright and database rights 2023. All rights reserved. Ordnance Survey Licence numbers 100019826, 100019826 and 100

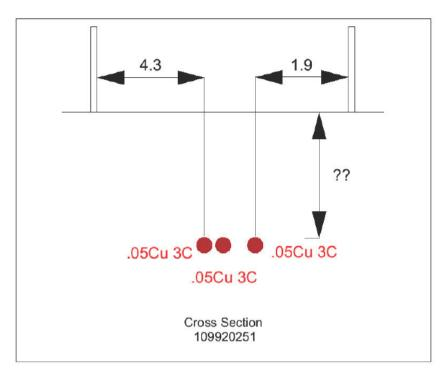


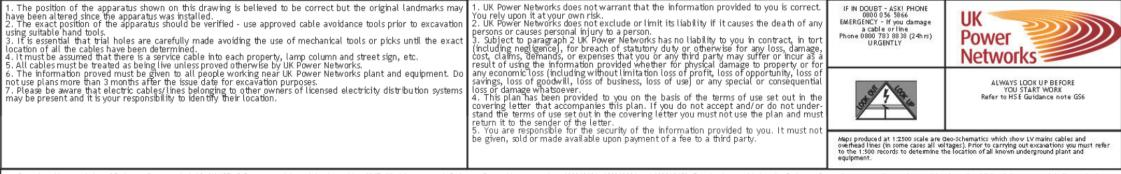
oduced by permission of Ordnance Survey on behalf of HMSO. @ Crown copyright and database rights 2023. All rights reserved. Ordnance Survey Licence numbers 100019826, 100019826 and 100019826 and 100019826 and 100019826 and 500019826 and 500019



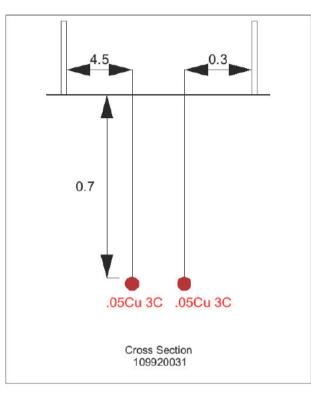


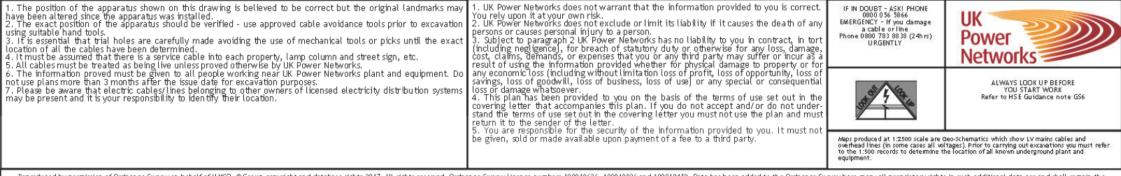
Reproduced by permission of Ordnance Survey on behalf of HMSO. @ Crown copyright and database rights 2017. All rights reserved. Ordnance Survey Licence numbers 100019626, 100019826 and 100019450. Data has been added to the Ordnance Survey base map; all proprietary rights in such additional data are and shall remain the exclusive property of @ London Power Networks plc or Eastern Power Networks plc or South Eastern Power Networks plc ach being a distribution licensee under section 6(1)(c) of the Electricity Act 1989 for the relevant distribution services area as that term is defined in such licensee's distribution licensee. All rights in such data re-



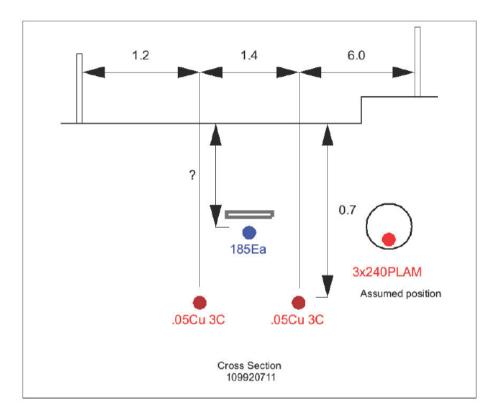


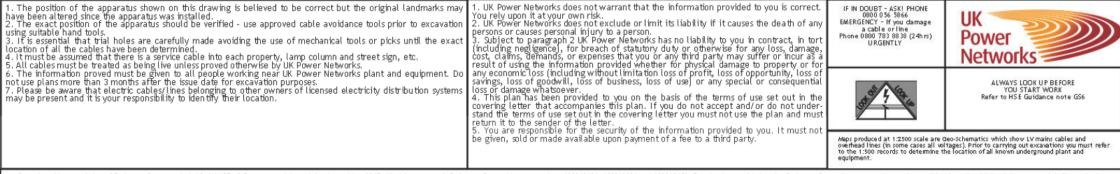
Reproduced by permission of Ordnance Survey on behalf of HMSO. © Crown copyright and database rights 2017. All rights reserved. Ordnance Survey Licence numbers 100019626, 100019826 and 100019450. Data has been added to the Ordnance Survey base map; all proprietary rights in such additional data are and shall remain the exclusive property of © London Power Networks plc or Eastern Power Networks plc or South Eastern Power Networks plc ach being a distribution licensee under section 6(1)(c) of the Electricity Act 1989 for the relevant distribution services area as that term is defined in such licensee's distribution licensee. All rights in such data re-



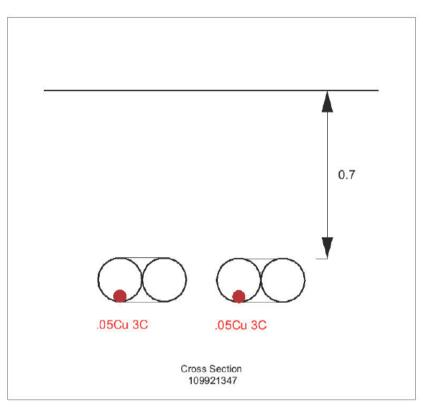


Reproduced by permission of Ordnance Survey on behalf of HMSO. © Crown copyright and database rights 2017. All rights reserved. Ordnance Survey Licence numbers 100019626, 100019826 and 100019450. Data has been added to the Ordnance Survey base map; all proprietary rights in such additional data are and shall remain the exclusive property of © London Power Networks plc or Eastern Power Networks plc or South Eastern Power Networks plc ach being a distribution licensee under section 6(1)(c) of the Electricity Act 1989 for the relevant distribution services area as that term is defined in such licensee's distribution licensee. All rights in such data re-



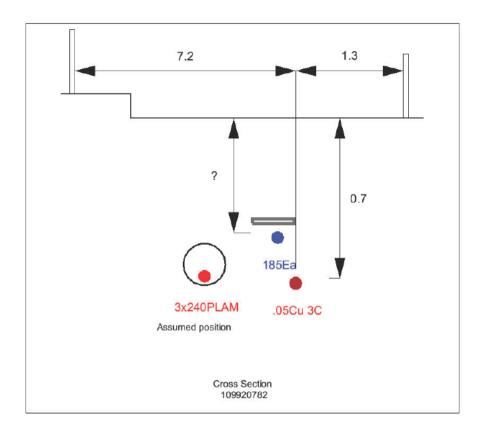


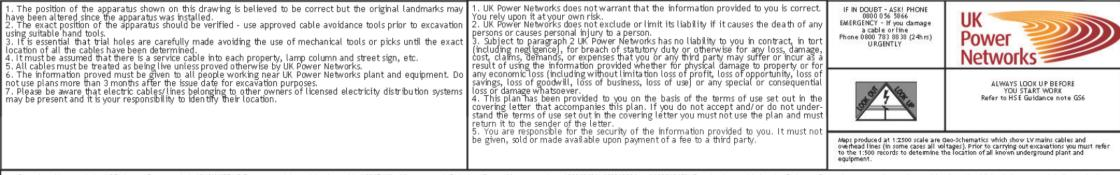
Reproduced by permission of Ordnance Survey on behalf of HMSO. @ Crown copyright and database rights 2017. All rights reserved. Ordnance Survey Licence numbers 100019626, 100019826 and 100019450. Data has been added to the Ordnance Survey base map; all proprietary rights in such additional data are and shall remain the exclusive property of @ London Power Networks plc or Eastern Power Networks plc or South Eastern Power Networks plc ach being a distribution licensee under section 6(1)(c) of the Electricity Act 1989 for the relevant distribution services area as that term is defined in such licensee's distribution licensee. All rights in such data re-



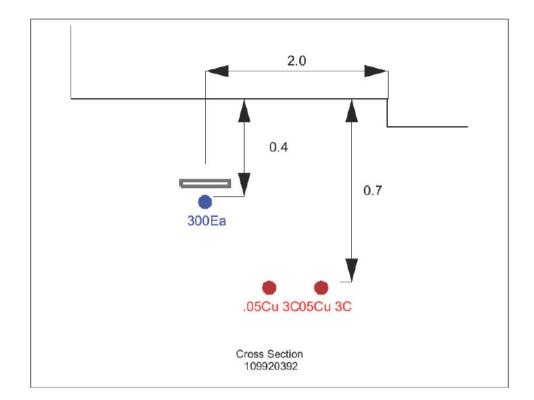
<ol> <li>The exact position of the apparatus should be verified - use approved cable avoidance tools prior to excavation 2 using suitable hand tools.</li> <li>It is essential that trial holes are carefully made avoiding the use of mechanical tools or picks until the exact location of all the cables have been determined.</li> <li>It is essential that trial holes are carefully made avoiding the use of mechanical tools or picks until the exact location of all the cables have been determined.</li> <li>It is essential that trial holes are carefully made avoiding the use of mechanical tools or picks until the exact location of all the cables have been determined.</li> <li>It is essential that trial holes are is a service cable into each property, lamp column and street sign, etc.</li> <li>All cables must be treated as being live unless proved otherwise by UK Power Networks.</li> <li>The information proved must be given to all people working near UK Power Networks plant and equipment. Do not use plans more than 3 months after the issue date for excavation purposes.</li> <li>Please be aware that electric cables/lines belonging to other owners of licensed electricity distribution systems may be present and it is your responsibility to identify their location.</li> </ol>	You rely upon it at your own risk. 2. UK Power Networks does not exclude or limit its liability if it causes the death of any persons or causes personal injury to a person. 3. Subject to paragraph 2 UK Power Networks has no liability to you in contract, in tort (including negligence), for breach of statutory duty or otherwise for any loss, damage, cost, claims, demands, or expenses that you or any third party may suffer or incur as a result of using the information provided whether for physical damage to property or for any economic loss (including without limitation loss of profit, loss of proprunity, loss of savings, loss of goodwill, loss of business, loss of use) or any special or consequential loss or damage whatsoever. 4. This plan has been provided to you on the basis of the terms of use set out in the covering letter that accompanies this plan. If you do not accept and/or do not under- stand the terms of use set out in the covering letter you must not use the plan and must return it to the sender of the letter.	IF IN DOUBT - ASK! PHONE 0800 056 3866 EMERGENCY - If you damage a cable or line Phone 0800 783 8838 (24hrs) URGENTLY	UK Power Networks	
		and the second second	ALWAYS LOOK UP BEFORE YOU START WORK Refer to HSE Guidance note GS6	
	<ol><li>You are responsible for the security of the information provided to you. It must not be given, sold or made available upon payment of a fee to a third party.</li></ol>	Weps produced at 1:2500 scale are Geo-Schematics which show LV mains cables and overhead lines (in some cases all voltages). Prior to carrying out excavations you must refer to the 1:500 records to determine the location of all known underground plant and equipment.		
Repending of Department in a constraint and detabased by a material databased by a material constraint and databased by a material constraint and databased by a material constraint and constraint and databased by a material constraint and constra				

Reproduced by permission of Ordnance Survey on behalf of HMSO. © Crown copyright and database rights 2017. All rights reserved. Ordnance Survey Licence numbers 100019626, 100019826 and 100019450. Data has been added to the Ordnance Survey base map; all proprietary rights in such additional data are and shall remain the exclusive property of © London Power Networks plc or Eastern Power Networks plc or South Eastern Power Networks plc each being a distribution licence. All rights in such data re-served. Plans generated by DigSAFE Pro<sup>m</sup>software provided by Lin esearch beforeUdig.



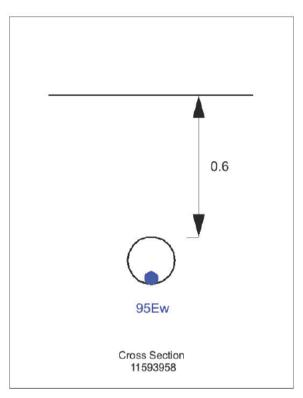


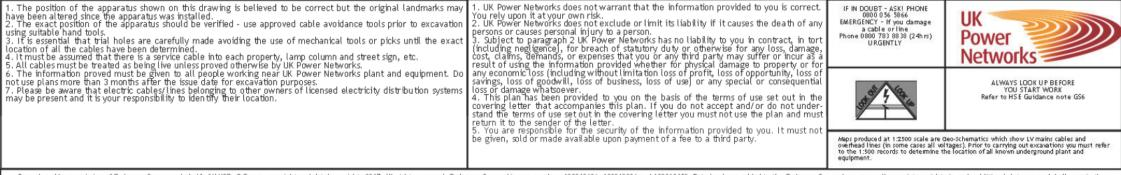
Reproduced by permission of Ordnance Survey on behalf of HMSO. @ Crown copyright and database rights 2017. All rights reserved. Ordnance Survey Licence numbers 100019626, 100019826 and 100019450. Data has been added to the Ordnance Survey base map; all proprietary rights in such additional data are and shall remain the exclusive property of @ London Power Networks plc or Eastern Power Networks plc or South Eastern Power Networks plc ach being a distribution licensee under section 6(1)(c) of the Electricity Act 1989 for the relevant distribution services area as that term is defined in such licensee's distribution licensee. All rights in such data re-



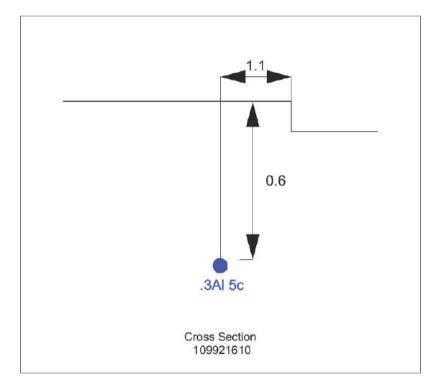
<ol> <li>The position of the apparatus shown on this drawing is believed to be correct but the original landmarks may have been altered since the apparatus was installed.</li> <li>The exact position of the apparatus should be verified - use approved cable avoidance tools prior to excavation using suitable hand tools.</li> <li>It is essential that trial holes are carefully made avoiding the use of mechanical tools or picks until the exact location of all the cables have been determined.</li> <li>It must be assumed that there is a service cable into each property, lamp column and street sign, etc.</li> <li>All cables must be treated as being live unless proved otherwise by UK Power Networks.</li> <li>The information proved must be given to all people working near UK Power Networks plant and equipment. Do not use plans more than 3 months after the issue date for excavation purposes.</li> <li>Please be aware that electric cables/lines belonging to other owners of licensed electricity distribution systems may be present and it is your responsibility to identify their location.</li> </ol>	You rely upon it at your own risk. 2. UK Power Networks does not exclude or limit its liability if it causes the death of any persons or causes personal injury to a person. 3. Subject to paragraph 2 UK Power Networks has no liability to you in contract, in tort (including negligence), for breach of statutory duty or otherwise for any loss, damage, cost, claims, demands, or expenses that you or any third party may suffer or incur as a result of using the information provided whether for physical damage to property or for any economic loss (including without limitation loss of profit, loss of portunity, loss of savings, loss of goodwill, loss of business, loss of use) or any special or consequential loss or damage whatsoever. 4. This plan has been provided to you on the basis of the terms of use set out in the covering letter that accompanies this plan. If you do not accept and/or do not under- stand the terms of use set out in the covering letter you must not use the plan and must return it to the sender of the letter.	IF IN DOUBT - ASK! PHONE 0800 056 5866 EMERGENCY - If you damage a cable or line Phone 0800 783 883 (24hrs) URGENTLY	UK Power Networks	
		State of the state	ALWAYS LOOK UP BEFORE YOU START WORK Refer to HSE Guidance note GS6	
	5. You are responsible for the security of the information provided to you. It must not be given, sold or made available upon payment of a fee to a third party.	Maps produced at 1:2500 scale are Geo-Schematics which show LV mains cables and overhead lines (in some cases all voltages). Prior to carrying out excavations you must refer to the 1:300 records to determine the location of all known underground plant and equipment.		
Dependenced by newspires of Opdeneses Conney on baball of UMCO. @ Course represented databases and databases and aball annual isonese support 100010420. 20010010450. Data bas bas bas and databases and aball annual isonese to an added to the Opdeneses Conney base many all preprint and abala are and aball annual isonese to an added to the Opdeneses Conney base many all preprint and a set and aball annual isonese to an added to the Opdeneses Conney base many all preprint and a set and aball annual isonese to an added to the Opdeneses Conney base many all preprint and a set and aball annual isonese to an added to the Opdeneses Conney base many all preprint and a set and aball annual isonese to an added to the Opdeneses Conney base many all preprint and a set and aball annual isoneses to an added to the Opdeneses Conney base many all preprint and a set and aball annual isoneses to an added to the Opdeneses Conney base many all preprint and a set and aball annual isoneses to an added to the Opdeneses Conney base many all preprint and a set and aball annual isoneses to an added to the Opdeneses Conney base many all preprint and a set and aball annual isoneses to an added to the Opdeneses Conney base many all preprint and a set and aball annual isoneses to an added to the Opdeneses Conney base many all preprint and a set and aball annual isoneses to an added to the Opdeneses Conney base many all preprint and a set and a				

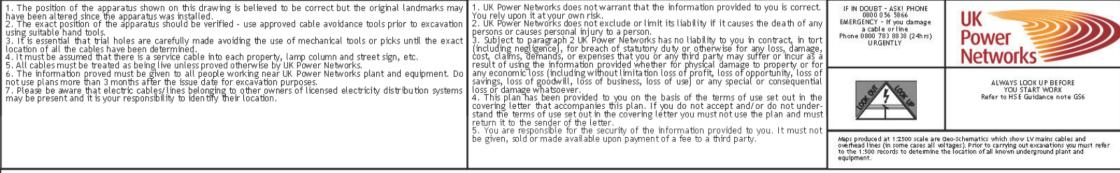
Reproduced by permission of Ordnance Survey on behalf of HMSO. © Crown copyright and database rights 2017. All rights reserved. Ordnance Survey Licence numbers 100019626, 100019826 and 100019450. Data has been added to the Ordnance Survey base map; all proprietary rights in such additional data are and shall remain the exclusive property of © London Power Networks plc or Eastern Power Networks plc or South Eastern Power Networks plc each being a distribution licence. All rights in such data re-served. Plans generated by DigSAFE Pro<sup>m</sup>software provided by Lin esearch beforeUdig.



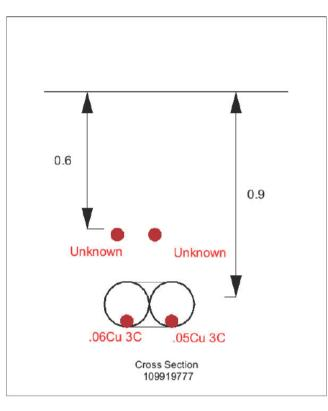



Reproduced by permission of Ordnance Survey on behalf of HMSO. © Crown copyright and database rights 2017. All rights reserved. Ordnance Survey Licence numbers 100019626, 100019826 and 100019450. Data has been added to the Ordnance Survey base map; all proprietary rights in such additional data are and shall remain the exclusive property of © London Power Networks plc or Eastern Power Networks plc or South Eastern Power Networks plc ach being a distribution licensee under section 6(1)(c) of the Electricity Act 1989 for the relevant distribution services area as that term is defined in such licensee's distribution licensee. All rights in such data re-



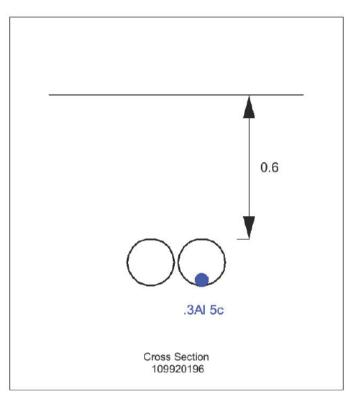



Reproduced by permission of Ordnance Survey on behalf of HMSO. @ Crown copyright and database rights 2017. All rights reserved. Ordnance Survey Licence numbers 100019626, 100019826 and 100019450. Data has been added to the Ordnance Survey base map; all proprietary rights in such additional data are and shall remain the exclusive property of @ London Power Networks plc or Eastern Power Networks plc or South Eastern Power Networks plc ach being a distribution licensee under section 6(1)(c) of the Electricity Act 1989 for the relevant distribution services area as that term is defined in such licensee's distribution licensee. All rights in such data re-



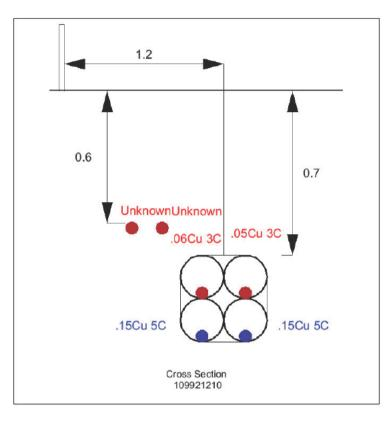


Reproduced by permission of Ordnance Survey on behalf of HMSO. © Crown copyright and database rights 2017. All rights reserved. Ordnance Survey Licence numbers 100019626, 100019826 and 100019450. Data has been added to the Ordnance Survey base map; all proprietary rights in such additional data are and shall remain the exclusive property of © London Power Networks plc or Eastern Power Networks plc or South Eastern Power Networks plc each being a distribution licensee under section 6(1)(c) of the Electricity Act 1989 for the relevant distribution services area as that term is defined in such licensee's distribution licensee. All rights in such data re-



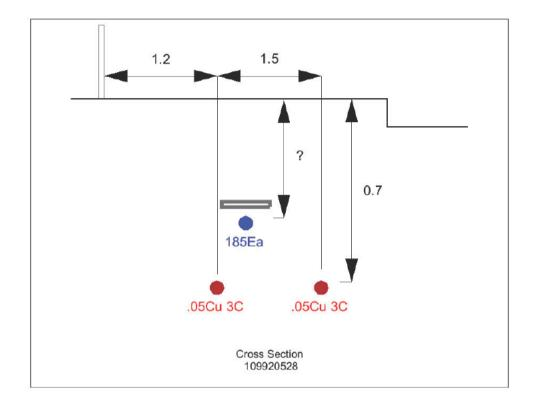


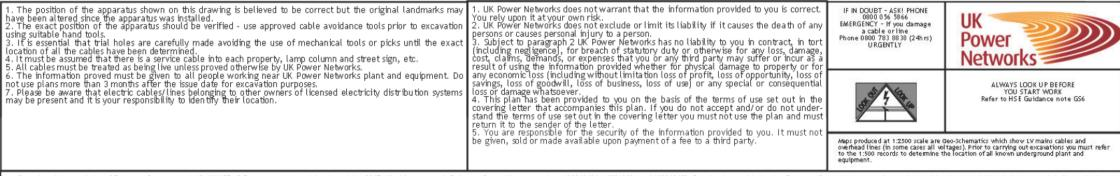
Reproduced by permission of Ordnance Survey on behalf of HMSO. © Crown copyright and database rights 2017. All rights reserved. Ordnance Survey Licence numbers 100019626, 100019826 and 100019450. Data has been added to the Ordnance Survey base map; all proprietary rights in such additional data are and shall remain the exclusive property of © London Power Networks plc or Eastern Power Networks plc or South Eastern Power Networks plc ach being a distribution licensee under section 6(1)(c) of the Electricity Act 1989 for the relevant distribution services area as that term is defined in such licensee's distribution licensee. All rights in such data re-



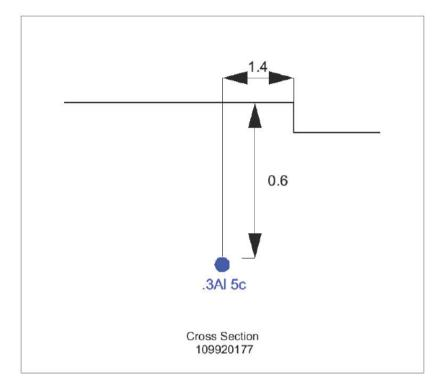
<ol> <li>The exact position of the apparatus should be verified - use approved cable avoidance tools prior to excavation using suitable hand tools.</li> <li>It is essential that trial holes are carefully made avoiding the use of mechanical tools or picks until the exact location of all the cables have been determined.</li> <li>It in usits be assumed that there is a service cable into each property, lamp column and street sign, etc.</li> <li>All to be treated as being the unless proved otherwise by UK Power Networks.</li> <li>The information proved must be given to all people working near UK Power Networks plant and equipment. Do not use plans more that after the issue date for excavation purposes.</li> <li>Please be aware that electric cables/lines belonging to other owners of licensed electricity distribution systems may be present and it is your responsibility to iden thy their location.</li> </ol>	You rely upon it at your own risk. 2. UK Power Networks does not exclude or limit its liability if it causes the death of any persons or causes personal injury to a person. 3. Subject to paragraph 2 UK Power Networks has no liability to you in contract, in tort (including negligence), for breach of statutory duty or otherwise for any loss, damage, cost, claims, demands, or expenses that you or any third party may suffer or incur as a result of using the information provided whether for physical damage to property or for any economic loss (including without limit ation loss of profit, loss of poportunity, loss of savings, loss of goodwill, loss of business, loss of use) or any special or consequential loss or damage whatsoever. 4. This plan has been provided to you on the basis of the terms of use set out in the covering letter that accompanies this plan. If you do not accept and/or do not under- stand the terms of use set out in the covering letter you must not use the plan and must return it to the sender of the letter.	IF IN DOUBT - ASK! PHONE 0800 056 5866 EMERGENCY - If you damage a cable or line Phone 0800 783 883 (24hrs) URGENTLY	UK Power Networks	
		State of the state	ALWAYS LOOK UP BEFORE YOU START WORK Refer to HSE Guidance note GS6	
	5. You are responsible for the security of the information provided to you. It must not be given, sold or made available upon payment of a fee to a third party.	Maps produced at 1:2500 scale are Geo-Schematics which show LV mains cables and overhead lines (in some cases all voltages). Prior to carrying out excavations you must refer to the 1:500 records to determine the location of all known underground plant and equipment.		

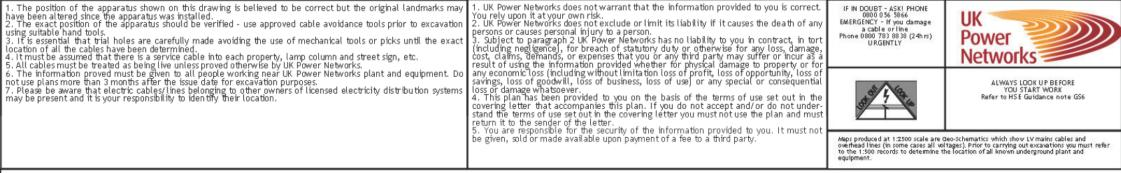
Reproduced by permission of Ordnance Survey on behalf of HMSO. @ Crown copyright and database rights 2017. All rights reserved. Ordnance Survey Licence numbers 100019626, 100019826 and 100019450. Data has been added to the Ordnance Survey base map; all proprietary rights in such additional data are and shall remain the exclusive property of @ London Power Networks plc or Eastern Power Networks plc or South Eastern Power Networks plc each being a distribution licence. All rights in such data re-served. Ordnance burvey for the Electricity Act 1989 for the relevant distribution services area as that term is defined in such licensee's distribution licence. All rights in such data re-served. Plans generated by DigSAFE Pro<sup>tto</sup>software provided by LinesearchbeforeUdig.



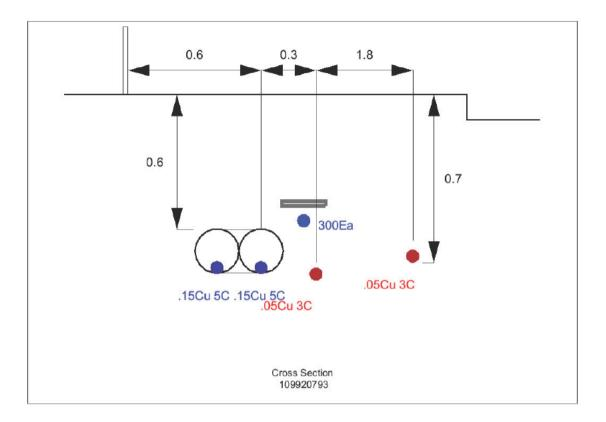



Reproduced by permission of Ordnance Survey on behalf of HMSO. © Crown copyright and database rights 2017. All rights reserved. Ordnance Survey Licence numbers 100019626, 100019826 and 100019450. Data has been added to the Ordnance Survey base map; all proprietary rights in such additional data are and shall remain the exclusive property of © London Power Networks plc or Eastern Power Networks plc or South Eastern Power Networks plc ach being a distribution licensee under section 6(1)(c) of the Electricity Act 1989 for the relevant distribution services area as that term is defined in such licensee's distribution licensee. All rights in such data re-



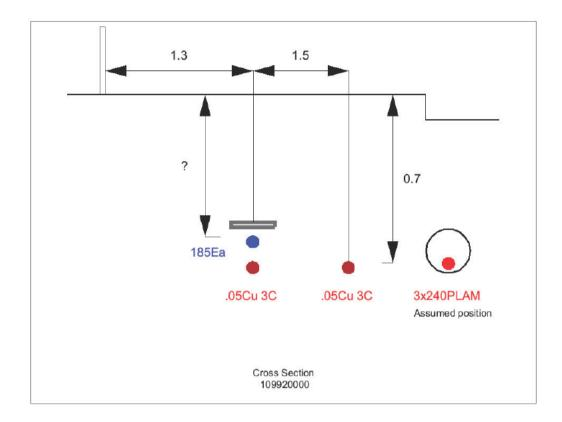



Reproduced by permission of Ordnance Survey on behalf of HMSO. © Crown copyright and database rights 2017. All rights reserved. Ordnance Survey Licence numbers 100019626, 100019826 and 100019450. Data has been added to the Ordnance Survey base map; all proprietary rights in such additional data are and shall remain the exclusive property of © London Power Networks plc or Eastern Power Networks plc or South Eastern Power Networks plc each being a distribution licensee under section 6(1)(c) of the Electricity Act 1989 for the relevant distribution services area as that term is defined in such licensee's distribution licensee. All rights in such data re-



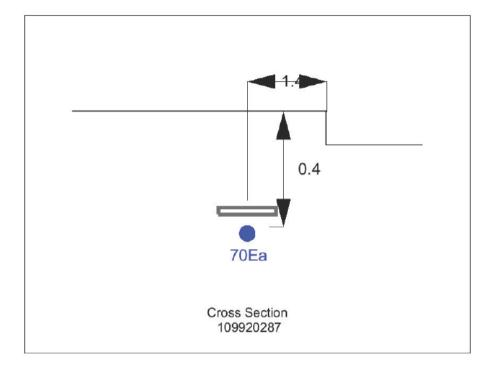


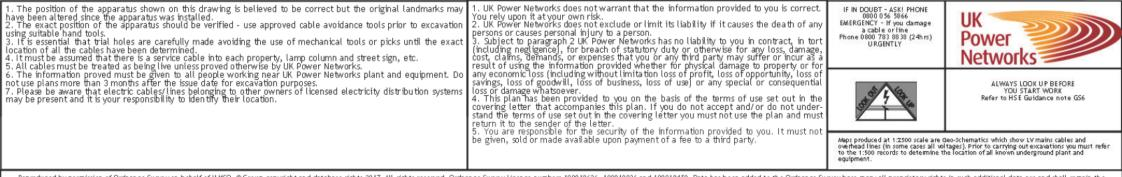
Reproduced by permission of Ordnance Survey on behalf of HMSO. @ Crown copyright and database rights 2017. All rights reserved. Ordnance Survey Licence numbers 100019626, 100019826 and 100019450. Data has been added to the Ordnance Survey base map; all proprietary rights in such additional data are and shall remain the exclusive property of @ London Power Networks plc or Eastern Power Networks plc or South Eastern Power Networks plc ach being a distribution licensee under section 6(1)(c) of the Electricity Act 1989 for the relevant distribution services area as that term is defined in such licensee's distribution licensee. All rights in such data re-



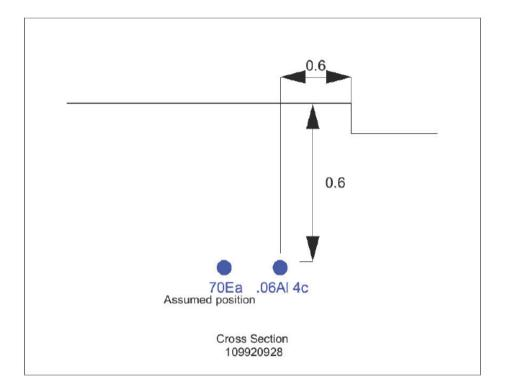


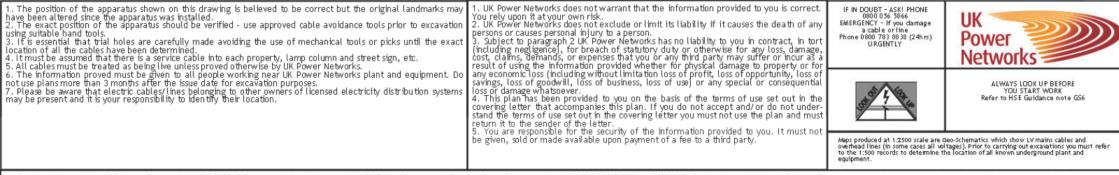
Reproduced by permission of Ordnance Survey on behalf of HMSO. © Crown copyright and database rights 2017. All rights reserved. Ordnance Survey Licence numbers 100019626, 100019826 and 100019450. Data has been added to the Ordnance Survey base map; all proprietary rights in such additional data are and shall remain the exclusive property of © London Power Networks plc or Eastern Power Networks plc or South Eastern Power Networks plc ach being a distribution licensee under section 6(1)(c) of the Electricity Act 1989 for the relevant distribution services area as that term is defined in such licensee's distribution licensee. All rights in such data re-



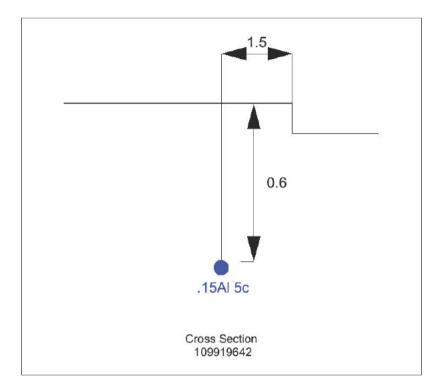



Reproduced by permission of Ordnance Survey on behalf of HMSO. @ Crown copyright and database rights 2017. All rights reserved. Ordnance Survey Licence numbers 100019626, 100019826 and 100019450. Data has been added to the Ordnance Survey base map; all proprietary rights in such additional data are and shall remain the exclusive property of @ London Power Networks plc or Eastern Power Networks plc or South Eastern Power Networks plc ach being a distribution licensee under section 6(1)(c) of the Electricity Act 1989 for the relevant distribution services area as that term is defined in such licensee's distribution licensee. All rights in such data re-



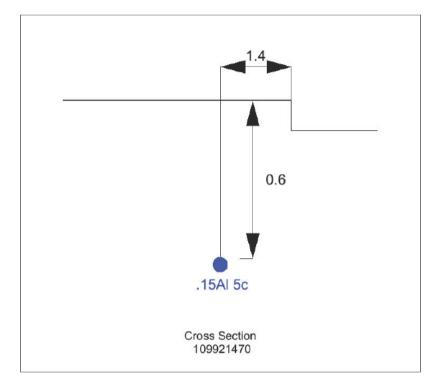


Reproduced by permission of Ordnance Survey on behalf of HMSO. @ Crown copyright and database rights 2017. All rights reserved. Ordnance Survey Licence numbers 100019626, 100019826 and 100019450. Data has been added to the Ordnance Survey base map; all proprietary rights in such additional data are and shall remain the exclusive property of @ London Power Networks plc or Eastern Power Networks plc or South Eastern Power Networks plc ach being a distribution licensee under section 6(1)(c) of the Electricity Act 1989 for the relevant distribution services area as that term is defined in such licensee's distribution licensee. All rights in such data re-





Reproduced by permission of Ordnance Survey on behalf of HMSD. @ Crown copyright and database rights 2017. All rights reserved. Ordnance Survey Licence numbers 100019626, 100019826 and 100019450. Data has been added to the Ordnance Survey base map; all proprietary rights in such additional data are and shall remain the exclusive property of @ London Power Networks plc or Eastern Power Networks plc or South Eastern Power Networks plc each being a distribution licensee under section 6(1)(c) of the Electricity Act 1989 for the relevant distribution services area as that term is defined in such licensee's distribution licence. All rights in such data reserved. Plans generated by DigSAFE Pro<sup>mis</sup>oftware provided by LinesearchbeforeUdig.



<ol> <li>If is essential that trial holes are carefully made avoiding the use of mechanical tools or picks until the exact location of all the cables have been determined.</li> <li>It must be assumed that there is a service cable into each property, lamp column and street sign, etc.</li> <li>All cables must be treated as being live unless proved otherwise by UK Power Networks.</li> <li>The information proved must be given to all people working near UK Power Networks plant and equipment. Do not use plans more than 3 months after the issue date for excavation purposes.</li> <li>Please be aware that electric cables/lines belonging to other owners of licensed electricity distribution systems may be present and it is your responsibility to identify their location.</li> </ol>	persons or causes personal injury to a person. 3. Subject to paragraph 2 UK Power Networks has no liability to you in contract, in tort (including negligence), for breach of statutory duty or otherwise for any loss, damage, cost, claims, demands, or expenses that you or any third party may suffer or incur as a result of using the information provided whether for physical damage to property or for any economic loss (including without limitation loss of profit, loss of opportunity, loss of savings, loss of goodwill, loss of business, loss of our any special or consequential loss or damage whatsoever. 4. This plan has been provided to you on the basis of the terms of use set out in the covering letter that accompanies this plan. If you do not accept and/or do not under- stand the terms of use set out in the covering letter you must not use the plan and must return it to the sender of the letter.	IF IN DOUBT - ASK! PHONE 0800 056 5866 EMERGENCY - If you damage a cable or line Phone 0800 783 883 (24hrs) URGENTLY	UK Power Networks
		Start Land	ALWAYS LOOK UP BEFORE YOU START WORK Refer to HSE Guidance note GS6
	5. You are responsible for the security of the information provided to you. It must not be given, sold or made available upon payment of a fee to a third party.	Maps produced at 1:2500 scale are Geo-Schematics which show LV mains cables and overhead lines (in some cases all voltages). Prior to carrying out excavations you must refer to the 1:500 records to determine the location of all known underground plant and equipment.	

Reproduced by permission of Ordnance Survey on behalf of HMSO. © Crown copyright and database rights 2017. All rights reserved. Ordnance Survey Licence numbers 100019626, 100019826 and 100019450. Data has been added to the Ordnance Survey base map; all proprietary rights in such additional data are and shall remain the exclusive property of © London Power Networks plc or Eastern Power Networks plc or South Eastern Power Networks plc each being a distribution licence. All rights in such data re-served. Plans generated by DigSAFE Pro<sup>m</sup>software provided by Lin esearch beforeUdig.





## **UK Power Networks Feedback Tool**

Please help UK Power Networks improve the accuracy of their network records and help make it safer for all those working around them in future.

All you need to do is:

- 1. Use your phone camera to scan the QR code:
- 2. Provide feedback on what you have found on site (good or bad)
- 3. Upload a photo if needed



Thank you for making the area a safer place to dig.

## **UK Power Networks, working with LSBUD**