

# **Construction Noise and Vibration Monthly Report – June 2023**

West Northamptonshire District Council

© HS2 Ltd.

gov.uk/hs2

Non-	Techni	cal Summary	1	
Abbr	eviatio	ns and Descriptions	3	
1	Intro	duction	4	
	1.2	Measurement Locations	7	
2	Sum	mary of Results	8	
	2.1	Summary of Measured Noise Levels	8	
	2.2	Exceedances of the LOAEL and SOAEL	11	
	2.3	Exceedances of Trigger Level	13	
	2.4	Complaints	13	
Арре	ndix A	Site Location	14	
Appendix B Monitoring Locations				
Appe	27			

### List of tables

Table 1: Table of Abbreviations	3
Table 2: Monitoring Locations	7
Table 3: Summary of Measured dB L <sub>Aeq</sub> Data over the Monitoring Period	9
Table 4: Summary of Exceedances of LOAEL and SOAEL	12
Table 5: Summary of Exceedances of Trigger Levels	13
Table 6: Summary of Complaints	13

Н

-

# **Non-Technical Summary**

This Noise and Vibration Monitoring Report fulfils HS2 Limited's commitment detailed in the Environmental Minimum Requirements (EMRs), Annex 1, Code of Construction Practice, to present the results of noise and vibration monitoring carried out within West Northamptonshire District Council (WNDC) area during the month of June 2023.

Within this period monitoring was undertaken in the vicinity of the following worksites:

- Fir Tree Nursery Worksite (ref.:FTN) where stockpile management, topsoil stripping, vegetation maintenance, site access road maintenance, drainage works, material movements, water management and ditch maintenance were underway.
- Lower Boddington Worksite (ref.:LB) where topsoil stripping, stockpile management, site access road maintenance, material movements, drainage works, vegetation maintenance, viaduct and overbridge works, bulk excavation, water management, landscape fill and ditch maintenance were underway.
- Chipping Warden Worksite (ref.: CW) where tunnel construction, bulk earthworks, site access road maintenance, bridge maintenance, material movements and processing, batching plant operation, general site and compound maintenance, water management, ditch maintenance, vegetation maintenance, stockpile maintenance, and plant maintenance were underway.
- Blackgrounds worksite (ref.: BG) where topsoil stripping, stockpile management, site access road maintenance, vegetation maintenance, material movements and processing, drainage works, water management and ditch maintenance were underway.
- Lower Thorpe worksite (ref.: LT) where topsoil stripping, stockpile management, site access road maintenance, plant crossing works, material movements, excavation, drainage works and pile cap installation were underway.
- Greatworth worksite (ref.: GW) where stockpile management, material movements, bulk excavation, site access road maintenance, drainage work, including installation of temporary ponds, utility diversion works, and road junction construction works were underway.
- Radstone and Hall Farm worksites (ref.: RA and ref.: HF) where stockpile creation and management, material movements, drainage works, piling works, bulk excavation, and maintenance of haul road were underway.

Further works, where monitoring did not take place, were also undertaken at:

• A43 Highway where devegetation in preparation for temporary road diversions, excavation and crossing construction were underway.

• Helmdon Embankment where construction of site access road, excavation and drainage works were underway.

The HS2 threshold levels for significant noise impacts, which are defined in Information Paper E23 (<u>https://www.gov.uk/government/publications/hs2-information-papers-environment</u>), were not exceeded during the reporting period.

There were no exceedances of trigger levels as defined in Section 61 consents during the reporting period at any monitoring position.

Two (2) complaints were received within the WNDC area during the monitoring period. A description of complaints, the results of investigations and any action taken are detailed in Table 6 of this report.

# **Abbreviations and Descriptions**

The abbreviations, descriptions and project terminology used within this report can be found in Table 1.

Table 1: Table of Abbreviations

Acronym/Term	Definition
L <sub>Aeq,T</sub>	See equivalent continuous sound pressure level
Ambient sound	A description of the all-encompassing sound at a given location and time which will include sound from many sources near and far. Ambient sound can be quantified in terms of the equivalent continuous sound pressure level, $L_{pAeq,T}$
Decibel(s), or dB	Between the quietest audible sound and the loudest tolerable sound there is a million to one ratio in sound pressure (measured in Pascal (Pa)). Because of this wide range, a level scale called the decibel (dB) scale, based on a logarithmic ratio, is used in sound measurement. Audibility of sound covers a range of approximately 0-140dB.
Decibel(s) A- weighted, or dB(A)	The human ear system does not respond uniformly to sound across the detectable frequency range and consequently instrumentation used to measure sound is weighted to represent the performance of the ear. This is known as the 'A weighting' and is written as 'dB(A)'.
Equivalent continuous sound pressure level, or L <sub>Aeq,T</sub>	An index used internationally for the assessment of environmental sound impacts. It is defined as the notional unchanging level that would, over a given period of time (T), deliver the same sound energy as the actual time-varying sound over the same period. Hence fluctuating sound levels can be described in terms of an equivalent single figure value, typically expressed as a decibel level.
Exclusion of data	Measurement of noise levels can be affected by weather conditions such as prolonged periods of rain, winds speeds higher than 5m/s and snow/ice ground cover. Noise levels measured during these periods are considered not representative of normal noise conditions at the site and, for the purposes of this report, are excluded from the assessment of exceedances and calculation of typical noise levels and are also greyed out in charts. Identifiable incongruous noise and vibration events not attributable to HS2 construction noise are also excluded.
Façade	A facade noise level is the noise level 1m in front of a large reflecting surface. The effect of reflection, is to produce a slightly higher (typically +3 dB) sound level than it would be if the reflecting surface was not there.
Free-field	A free-field noise level is the noise level measured at a location where no reflective surfaces, other than the ground, lies within 3.5 metres of the microphone position.
LOAEL	Lowest Observed Adverse Effect Level - the level above which adverse effects on health and quality of life can be detected.
Peak particle velocity, or PPV	Instantaneous maximum velocity reached by a vibrating element as it oscillates about its rest position. The PPV is a simple indicator of perceptibility and risk of damage to structures due to vibration. It is usually measured in mm/s.
SOAEL	Significant Observed Adverse Effect Level - the level above which significant adverse effects on health and quality of life occur.
Sound pressure level	The parameter by which sound levels are measured in air. It is measured in decibels. The threshold of hearing has been set at 0dB, while the threshold of pain is approximately 120dB. Normal speech is approximately 60dB at a distance of 1 metre and a change of 3dB in a time varying sound signal is commonly regarded as being just detectable. A change of 10dB is subjectively twice, or half, as loud.
Vibration dose value, or VDV	An index used to evaluate human exposure to vibration in buildings. While the PPV provides information regarding the magnitude of single vibration events, the VDV provides a measure of the total vibration experienced over a specified period of time (typically 16h daytime and 8h night-time). It takes into account the magnitude, the number and the duration of vibration events and can be used to quantify exposure to continuous, impulsive, occasional and intermittent vibration. The vibration dose value is measured in m/s <sup>1.75</sup> .

# 1 Introduction

- 1.1.1 HS2 is required to undertake noise (and vibration) monitoring as necessary to comply with the requirements of the High Speed Rail (London-West Midlands) Environmental Minimum Requirements, including specifically Annex 1: Code of Construction Practice, in addition to any monitoring requirements arising from conditions imposed through consents under Section 61 of the Control of Pollution Act, 1974 or through Undertakings & Assurances given to third parties. Such monitoring may be undertaken for the following purposes:
  - monitoring the impact of construction works;
  - to investigate complaints, incidents and exceedance of trigger levels; or
  - monitoring the effectiveness of noise and vibration control measures.
- 1.1.2 Monitoring data and interpretive reports are to be provided to each relevant local authority on a monthly basis and shall include a summary of the construction activities occurring, the data recorded over the monitoring period, any complaints received, any periods in exceedance of agreed trigger levels, the results of any investigations and any actions taken or mitigation measures implemented. This report provides noise data, and interpretation thereof, for monitoring carried out by HS2 within the West Northamptonshire District Council (WNDC) area for the period 1<sup>st</sup> to 30<sup>th</sup> June 2023.
- 1.1.3 Active construction sites in the local authority area where monitoring was undertaken during this period include:
  - Fir Tree Nursery worksite, ref.: FTN (see Works Identification Plan 1 in Appendix A), where the following work activities were undertaken:
    - Stockpile management.
    - Topsoil stripping.
    - Vegetation maintenance.
    - Site access road maintenance.
    - Drainage works, including installation of temporary ponds.
    - Material movement.
    - Water management.
    - Ditch maintenance works.

- Lower Boddington worksite, ref.: LB (see Works Identification Plan 1 in Appendix A), where the following work activities were undertaken:
  - Topsoil stripping.
  - Stockpile management.
  - Site access road maintenance.
  - Material movements.
  - Drainage works, including installation of temporary ponds.
  - Vegetation maintenance.
  - Viaduct and overbridge works.
  - o Bulk excavation.
  - Water management.
  - Landscape fill.
  - Ditch maintenance.
- Chipping Warden worksite, ref.: CW (see Works Identification Plan 2 in Appendix A), where the following work activities were undertaken:
  - Tunnel construction and maintenance, including erection of precast concrete sections.
  - Bulk earthworks.
  - Site access road maintenance.
  - Temporary bridge maintenance
  - Material movements and processing.
  - Batching plant operation.
  - General site and compound maintenance.
  - Water management.
  - Ditch maintenance.
  - Plant maintenance.
  - Material processing.
  - Vegetation maintenance.
  - Stockpile management
- Blackgrounds worksite, ref.: BG (see Works Identification Plan 2 in Appendix A) where the following work activities were undertaken:
  - Topsoil stripping.

- Stockpile management.
- Site access road maintenance.
- Vegetation maintenance.
- Material movements.
- Drainage works, including installation of temporary ponds.
- Water management.
- Ditch maintenance works.
- Lower Thorpe worksite, ref.: LT (see Works Identification Plan 3 in Appendix A), where the following work activities were undertaken:
  - Topsoil stripping.
  - Stockpile management.
  - Site access road maintenance.
  - Plant crossing works.
  - Material movement.
  - Drainage works, including installation of temporary ponds.
  - Excavation works.
  - Pile cap installation.
- Greatworth, ref.: GW (see Works Identification Plan 4 in Appendix A) where the following work activities were undertaken:
  - Stockpile management.
  - Material movements.
  - Bulk excavation.
  - Site access road maintenance.
  - Drainage works, including installation of temporary ponds.
  - Utility diversion works.
  - Road junction construction.
- Radstone and Hall Farm worksites, ref.: RA and ref.: HF (see Works Identification Plan 5 in Appendix A) where the following work activities were undertaken:
  - Stockpile creation and management.
  - o Material movements.
  - o Drainage works.
  - $\circ$   $\,$  Piling works.

- Bulk excavation.
- Maintenance of haul road.
- 1.1.4 Further works, where monitoring did not take place, were also undertaken at:
  - A43 Highway where de-vegetation in preparation for temporary road diversions, excavation and crossing construction were underway.
  - Helmdon Embankment where construction of site access road, excavation and drainage works were underway.
- 1.1.5 The applicable standards, guidance, and monitoring methodology are outlined in the construction noise and vibration monitoring methodology report which can be found at the following location <a href="https://www.gov.uk/government/collections/monitoring-the-environmental-effects-of-hs2">https://www.gov.uk/government/collections/monitoring-the-environmental-effects-of-hs2</a>. Noise and vibration monitoring reports for previous months can also be found at this location.

### **1.2** Measurement Locations

- 1.2.1 Nine (9) noise monitoring installations were active in June in the WNDC area. Table 2 summarises the position of noise monitoring installations within the WNDC area in June 2023.
- 1.2.2 Maps showing the position of noise monitoring installations are presented in Appendix B.

Worksite Reference	Measurement Reference	Address				
FTN	FTN-N1	Fir Tree Nursery, Banbury Road, Lower Boddington				
LB	LB-N1	Lower Boddington, Daventry				
CW	CW-N1	Chipping Warden and Edgcote, Banbury				
BG	BG-N1	Blackground, Chipping Warden				
LT	LT-N1	Thorpe Mandeville, Banbury				
GW	GW-N1	Helmdon Road, Greatworth				
	GW-N2	Greatworth Hall, Greatworth				
RA	RA-N1	Radstone Road, Brackley				
HF	HF-N1	Hall Farm, Brackley				

Table 2: Monitoring Locations

# 2 Summary of Results

### 2.1 Summary of Measured Noise Levels

2.1.1 Table 3 presents a summary of the measured noise levels at each monitoring location over the reporting period. The L<sub>Aeq,T</sub> is presented for each of the relevant time periods averaged over the calendar month, along with the highest single period L<sub>Aeq,T</sub> that was found to occur within the month.

### Table 3: Summary of Measured dB L<sub>Aeq</sub> Data over the Monitoring Period

Worksite Measurement Reference Reference		Site Address	Free-Field or Site Address Façade Measurement			Weekday Average L <sub>Aeq,T</sub> (Highest Day L <sub>Aeq,T</sub> )				Saturday Average L <sub>Aeq,T</sub> (Highest Day L <sub>Aeq,T</sub> )				Sunday / Public Holiday Average L <sub>Aeq,T</sub> (Highest Day L <sub>Aeq,T</sub> )	
				0700 - 0800	0800 - 1800	1800 - 1900	1900 - 2200	2200 - 0700	0700 - 0800	0800 - 1300	1300 - 1400	1400 - 2200	2200 - 0700	0700 - 2200	2200 - 0700
FTN	FTN-N1	Fir Tree Nursery, Banbury Road	Free-field	50.8 (57.9)	56.1 (61.8)	50.4 (58.5)	48.2 (54.9)	52.8 (66.9)	49.4 (53.3)	49.6 (51.4)	52.2 (59.7)	48.2 (53.2)	52.9 (61.1)	51.0 (63.7)	53.4 (63.2)
LB	LB-N1	Lower Boddington, West Northamptonshire	Free-field	51.2	54.9	49.6	48.1 (50.7)	47.8	50.2	51.7	50.9	49.0	47.4 (51.8)	50.4	47.0
CW	CW-N1	Chipping Warden and Edgcote, Banbury	Free-field	50.5 (56.4)	52.4 (64.3)	48.5	46.5	44.0	47.7	50.9 (62.3)	47.7	46.2	42.6	48.3	43.9
BG	BG-N1	Blackground, Chipping Warden	Free-field	45.0	53.4	45.9	40.8	38.5	44.2	45.5 (49.5)	46.7	43.5	38.3	46.3	37.1
LT	LT-N1	Thorpe Mandeville, Banbury	Free-field	52.4	55.1	48.4 (58.1)	45.6	44.8	50.9	52.3	51.6	49.4 (59.3)	44.6	48.8	44.1 (53.8)
GW	GW-N1	Helmdon Road, Greatworth	Free-field	49.0	49.7	46.7	46.3	45.5	47.8	46.5	46.0	44.9 (48.1)	42.9 (48.7)	49.2	43.6
	GW-N2	Greatworth Hall, Greatworth	Free-field	52.6	52.2	49.2	49.1 (66.9)	51.3	53.7	51.2	46.0	47.7	52.6	50.5	50.2
RA	RA-N1	Radstone Road, Brackley	Free-field	48.0 (55.5)	52.9 (59.1)	49.8 (55.5)	47.2 (54.7)	42.2 (52.3)	47.1 (49.2)	49.9 (51.1)	51.2 (52.0)	48.1 (52.1)	44.8 (52.0)	48.4 (54.7)	42.0 (50.1)

Worksite Measurement Reference Reference		Site Address	Free-Field or Façade Measurement	Weekday Average L <sub>Aeq,T</sub> (Highest Day L <sub>Aeq,T</sub> )				Saturday Average L <sub>Aeq,T</sub> (Highest Day L <sub>Aeq,T</sub> )					Sunday / Public Holiday Average L <sub>Aeq,T</sub> (Highest Day L <sub>Aeq,T</sub> )		
				0700 - 0800	0800 - 1800	1800 - 1900	1900 - 2200	2200 - 0700	0700 - 0800	0800 - 1300	1300 - 1400	1400 - 2200	2200 - 0700	0700 - 2200	2200 - 0700
HF	HF-N1	Hall Farm, Brackley	Free-field	53.4	55.0	52.4	50.0	47.7	50.1	52.1	53.1	50.8	48.3	50.7	47.5
				(58.3)	(58.3)	(55.0)	(52.3)	(52.0)	(50.7)	(53.3)	(54.3)	(53.7)	(51.3)	(55.6)	(50.8)

2.1.2 Appendix C presents graphs of the noise monitoring data over the month for each of the measurement locations. Noise data presented consists of the hourly L<sub>Aeq</sub> values and, where relevant, the L<sub>Aeq,T</sub> values (where the time period T has been taken to be the averaging period as specified in Table 1 of HS2 Information Paper E23). The full data set for the monitoring equipment can be found at the following location: <u>https://data.gov.uk/dataset/24542ae7-dd44-444f-b259-871c4cc43b5e/environmental-monitoring-data</u>.

### 2.2 Exceedances of the LOAEL and SOAEL

- 2.2.1 The lowest observed adverse effect level (LOAEL) is defined in the Planning Practice Guidance – Noise (PPG) as the level above which "noise starts to cause small changes in behaviour and/or attitude, e.g. turning up volume of television; speaking more loudly; where there is no alternative ventilation, having to close windows for some of the time because of the noise. Potential for some reported sleep disturbance. Affects the acoustic character of the area such that there is a perceived change in the quality of life".
- 2.2.2 The significant observed adverse effect level (SOAEL) is defined in the 'Planning Practice Guidance – Noise' as the level above which "noise causes a material change in behaviour and/or attitude, e.g. avoiding certain activities during periods of intrusion; where there is no alternative ventilation, having to keep windows closed most of the time because of the noise. Potential for sleep disturbance resulting in difficulty in getting to sleep, premature awakening and difficulty in getting back to sleep. Quality of life diminished due to change in acoustic character of the area."
- 2.2.3 HS2 Phase One Information Paper E23: Control of Construction Noise and Vibration sets out the LOAELs and SOAELs for construction noise.
- 2.2.4 Where reported construction noise levels exceed the LOAEL and SOAEL, relevant periods will be identified. Summary statistics to evaluate ongoing qualification for noise insulation and temporary rehousing are also presented where relevant.
- 2.2.5 Table 4 presents a summary of recorded exceedances of the LOAEL and SOAEL at each measurement location over the reporting period, including the number of exceedances during each time period.

Worksite Reference	Measurement Reference	Site Address	Day (Weekday, Saturday, Sunday, Night)	Time period	Number of exceedances of LOAEL	Number of exceedances of SOAEL
FTN	FTN-N1	Fir Tree Nursery, Banbury Road	All days	All periods	No exceedances	No exceedances
LB	LB-N1	Lower Boddington	Weekday	0800-1800	1	No exceedances
CW	CW-N1	Chipping Warden and Edgcote, Banbury	Weekday	0800-1800	1	No exceedances
BG	BG-N1	Blackground, Chipping Warden	Weekday	0800-1800	1	No exceedances
LT	LT-N1	Thorpe Mandeville	All days	All periods	No exceedances	No exceedances
GW	GW-N1	Helmdon Road, Greatworth	All days	All periods	No exceedances	No exceedances
	GW-N2	Greatworth Hall, Greatworth	All days	All periods	No exceedances	No exceedances
RA	RA-N1	Radstone Road, Brackley	All days	All periods	No exceedances	No exceedances
HF	HF-N1	Hall Farm, Brackley	Saturday	1400-2200	1	No exceedances

Table 4: Summary of Exceedances of LOAEL and SOAEL

- 2.2.6 Exceedances of the LOAEL were recorded at four (4) monitoring locations during weekday and weekend daytime periods in June 2023.
- 2.2.7 No exceedances of the SOAEL were recorded due to HS2 construction works during June 2023.

## 2.3 Exceedances of Trigger Level

2.3.1 Table 5 provides a summary of exceedances of the Section 61 trigger noise levels determined to be due to HS2 related construction noise measured during the reporting period, along with the findings of any investigation.

Table 5: Summary of Exceedances of Trigger Levels

Complaint Reference Number (if applicable)	Worksite Reference	Date and Time Period	ldentified Source	Results of Investigation (including noise monitoring results)	Actions Taken
-	-	-	-	-	-

### 2.4 Complaints

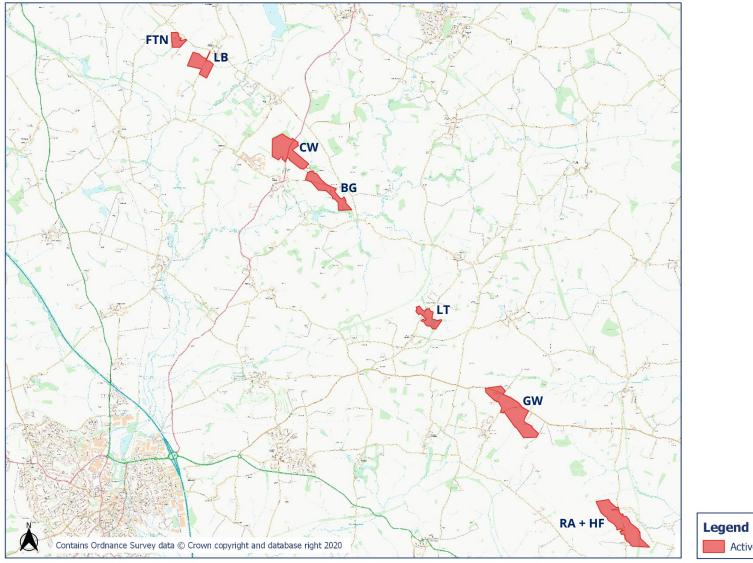
2.4.1 Table 6 provides a summary of complaint information related to noise and vibration received during the reporting period, along with the findings of any investigation.

Complaint Reference Number	Worksite Reference	Description of Complaint	Results of Investigation	Actions Taken
HS2-23-44743-C	LB	Noise on a Sunday.	Noise was found to be due to a dozer on metal tracks.	Confirmed results of investigation to stakeholder. The site team will reduce the use of dozers during the weekend. Stakeholder was happy with the response.
HS2-23-44756-C	RA	Banging noise in evening.	It was found that the consents were all in place and that advance notification had been mailed to all residents in village. Extended working hours will be in place for a period of 7 months. Activities were completed and site had been left by 8pm on day in question.	Confirmed outcome to resident.

Table 6: Summary of Complaints

# **Appendix A Site Location**

## **HS2** Worksite Identification Plan - Overview

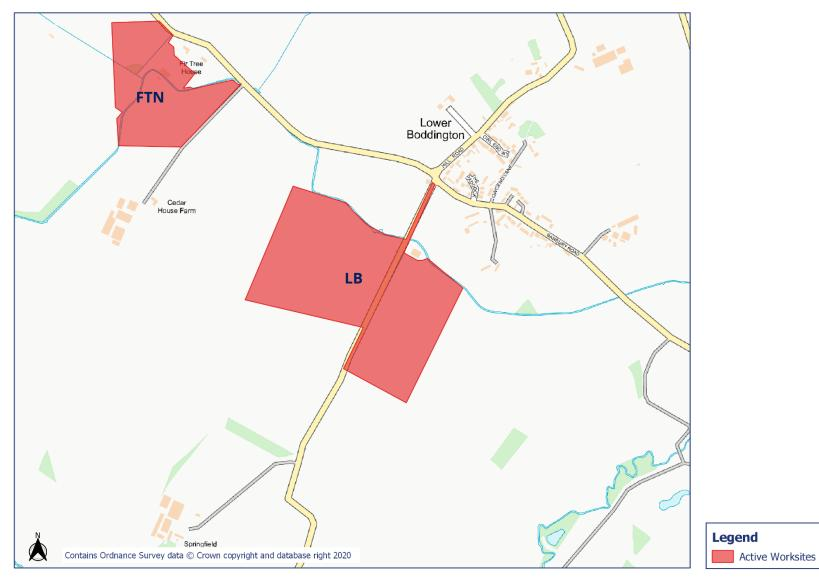






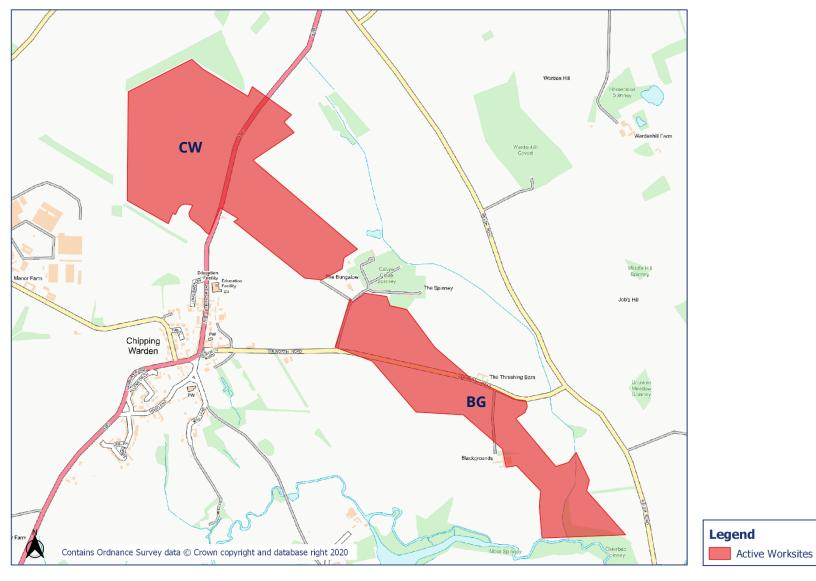
HS2

## Worksite Identification Plan - 1

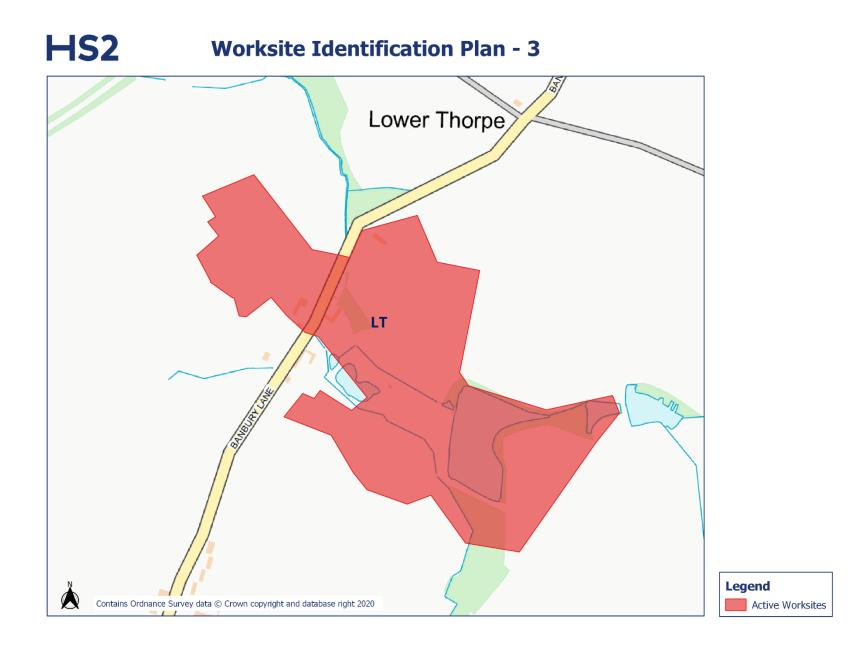




## **HS2** Worksite Identification Plan - 2

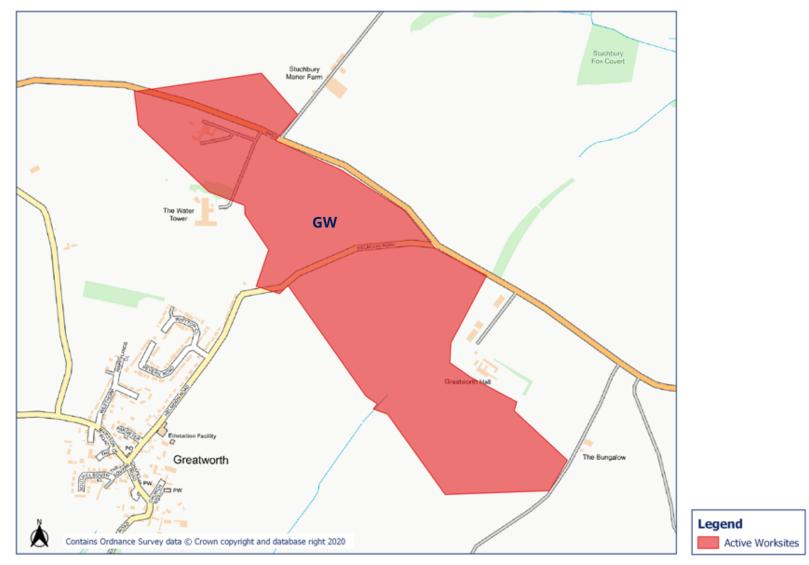


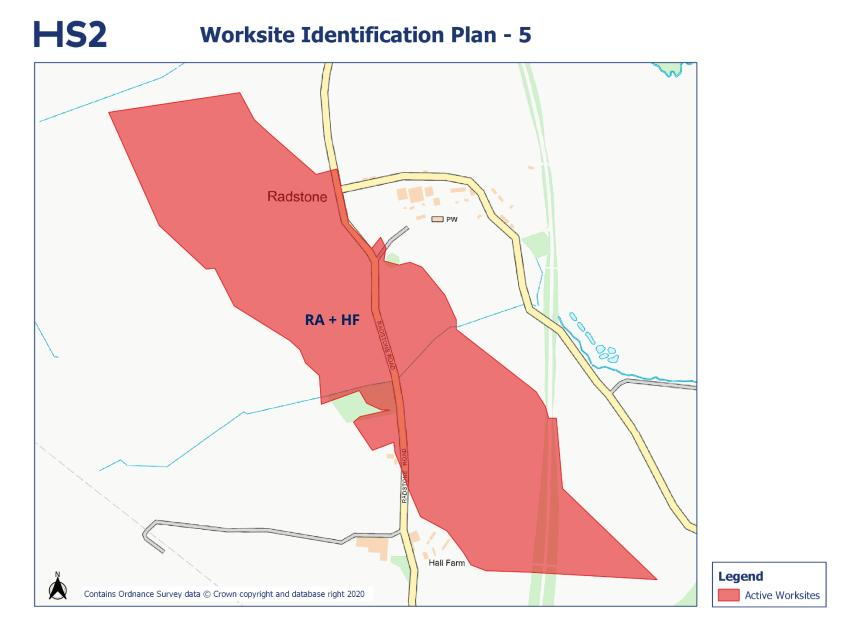




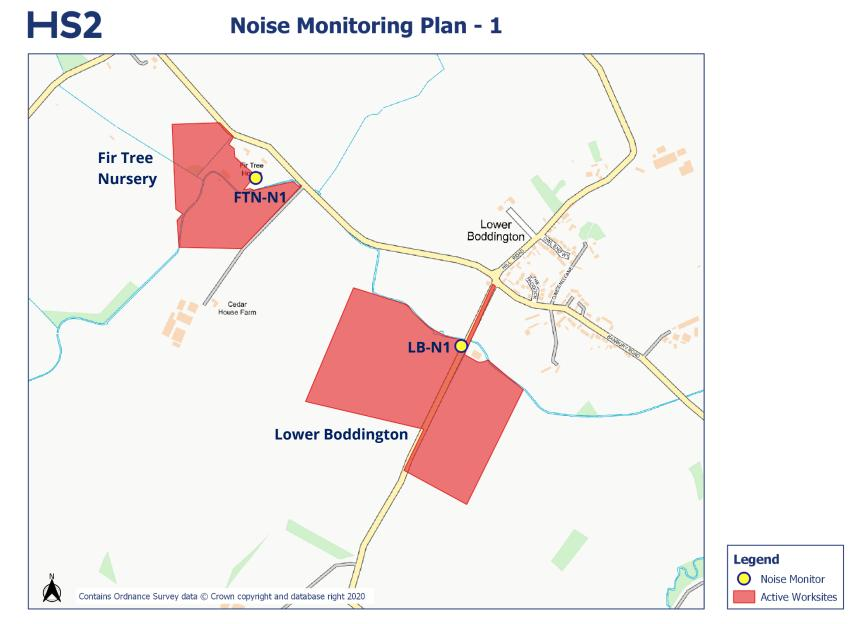


## **HS2** Worksite Identification Plan - 4

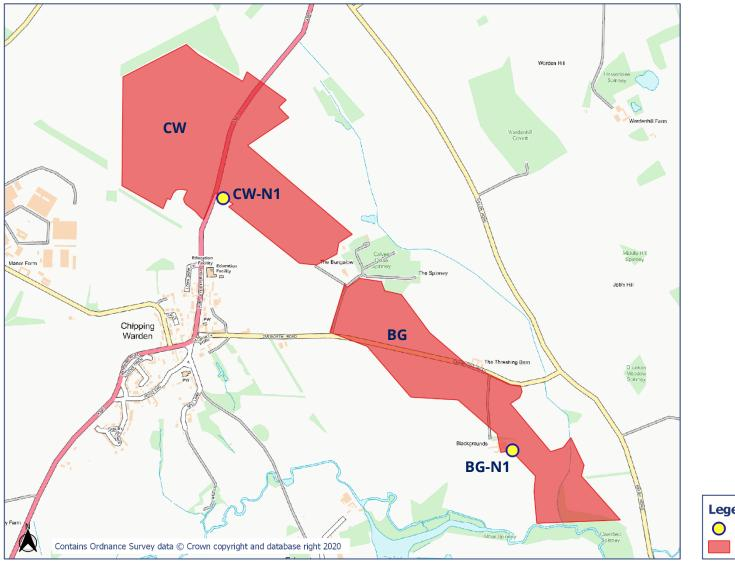




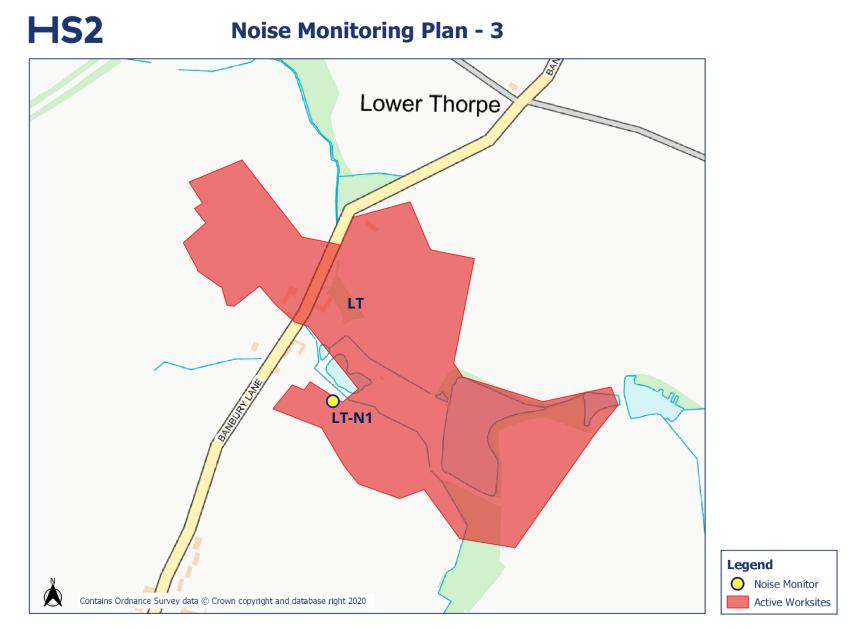
# **Appendix B Monitoring Locations**





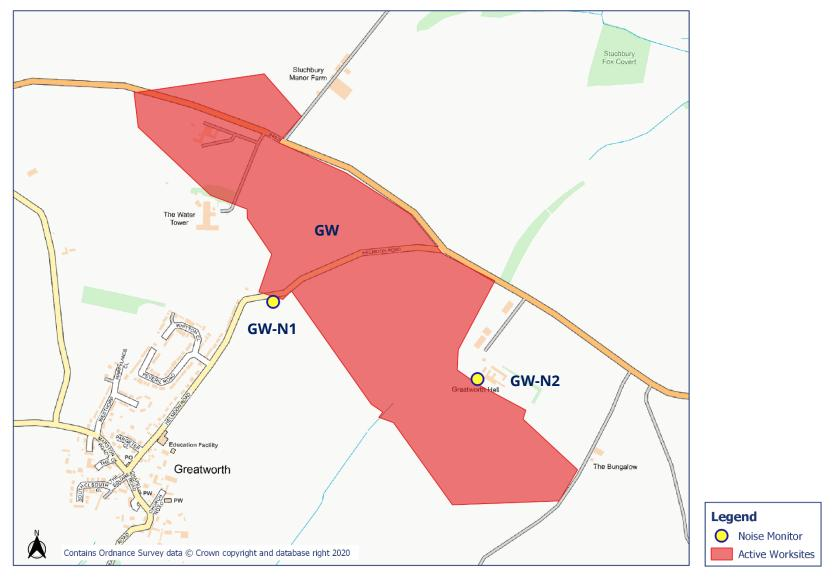




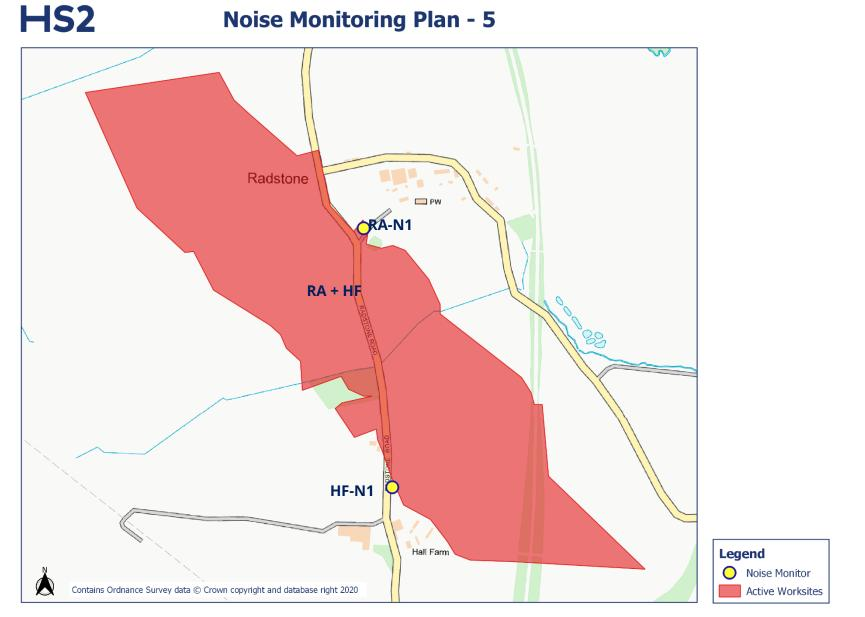




## HS2 Noise Monitoring Plan - 4





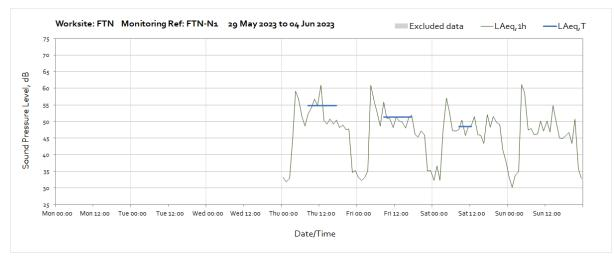




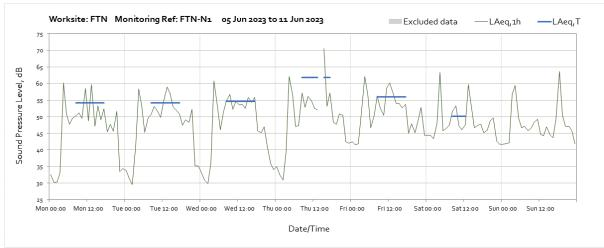
# **Appendix C Data**

### Noise

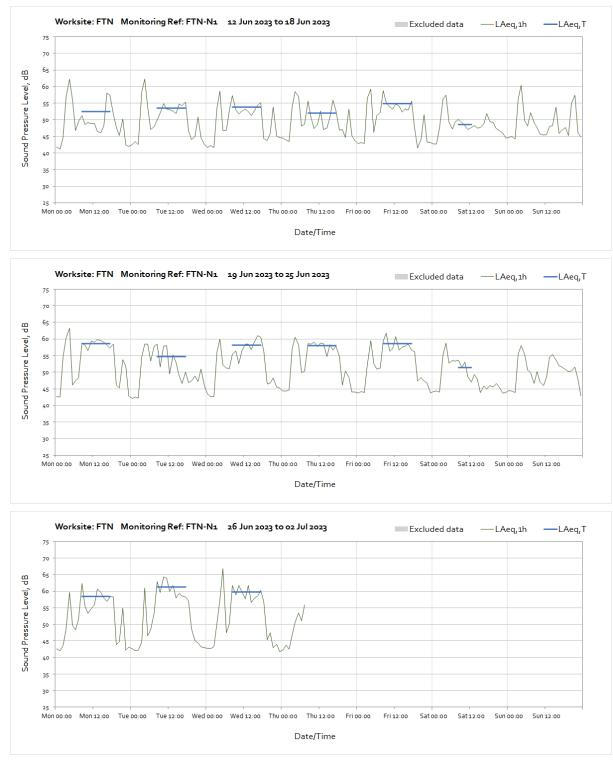
The following graphs show the hourly measured ambient noise level  $L_{Aeq,1h}$  and, where relevant, the averaged noise level  $L_{Aeq,T}$  values, where the time period T is as specified in Table 1 of HS2 Information Paper E23. Periods with adversely weather affected noise levels are greyed out and have been excluded from the calculation of the  $L_{Aeq,T}$  values in Table 3 of the main report.



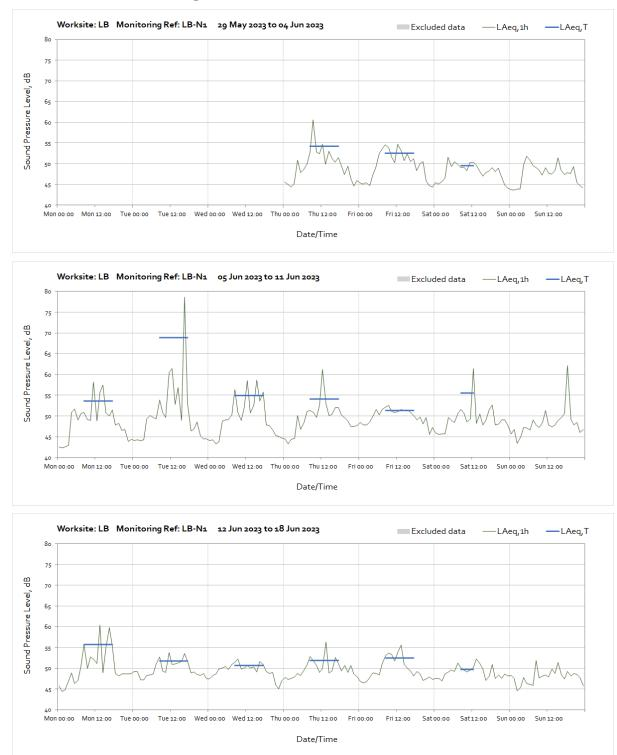
### Worksite: FTN – Monitoring Ref: FTN-N1



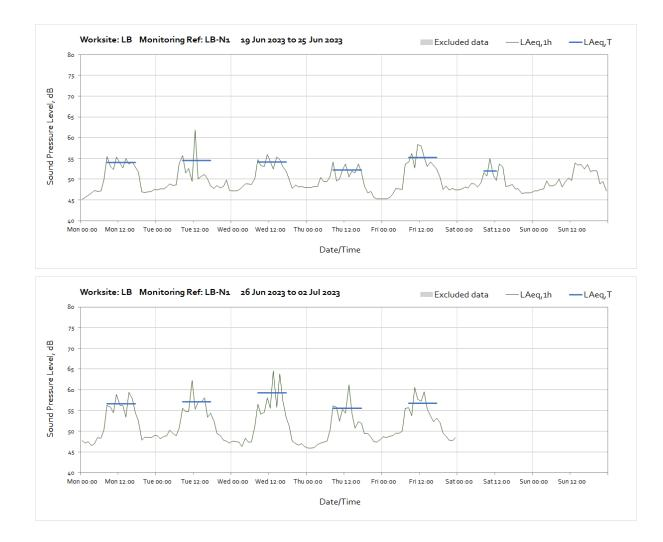
Note: Missing data from 14:00 to 15:00 on Thursday 8<sup>th</sup> June was due to a noise monitor exchange for calibration purposes.



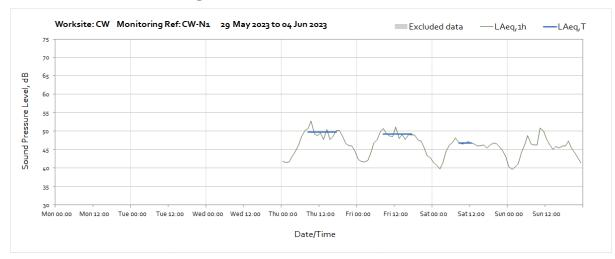
Note: Missing data from 08:00 on Thursday 29th June onwards was due to a communication error arising from a poor signal.

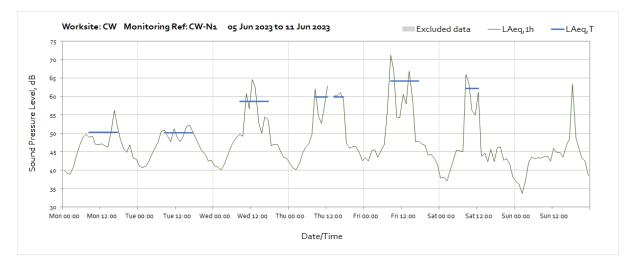


### Worksite: LB – Monitoring Ref: LB-N1

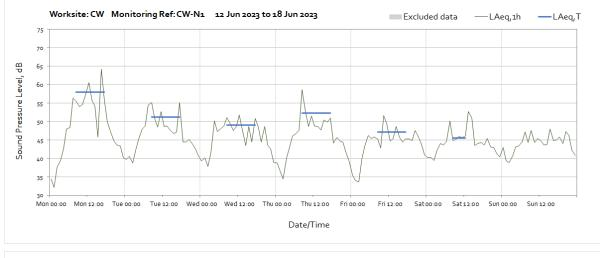


### Worksite: CW - Monitoring Ref: CW-N1

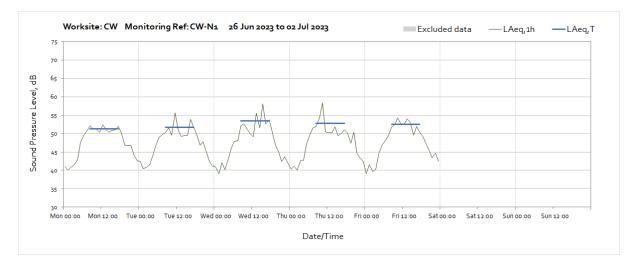




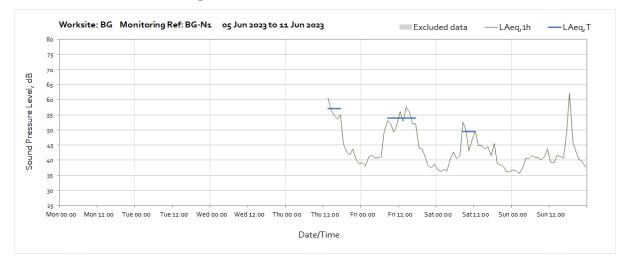
Note: Missing data from 13:00 to 14:00 on Thursday 8<sup>th</sup> June was due to a noise monitor exchange for calibration purposes.



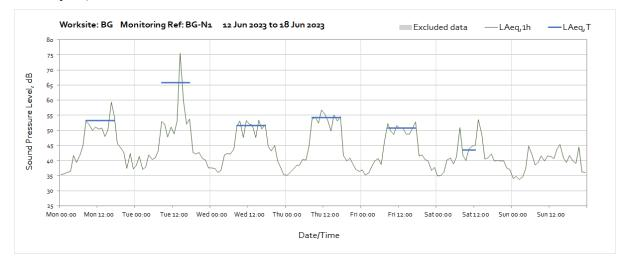


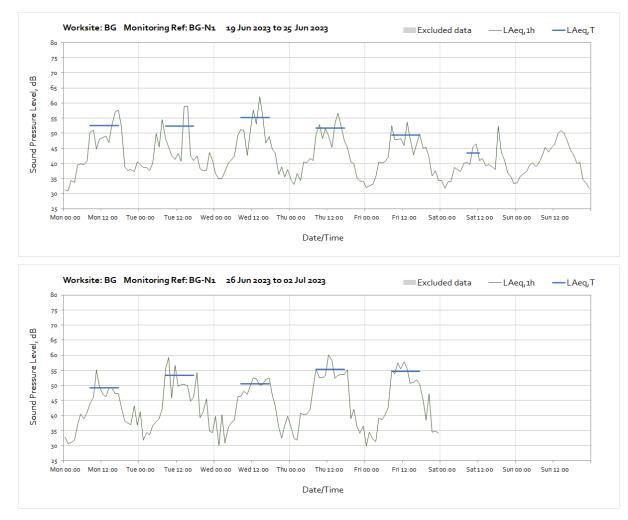


### Worksite: BG – Monitoring Ref: BG-N1

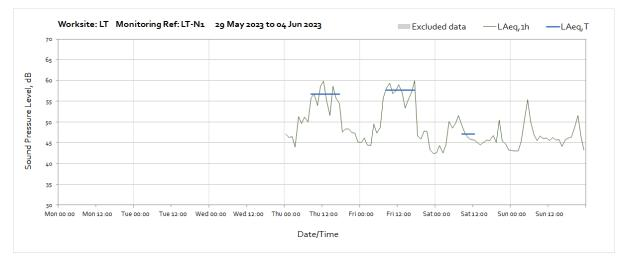


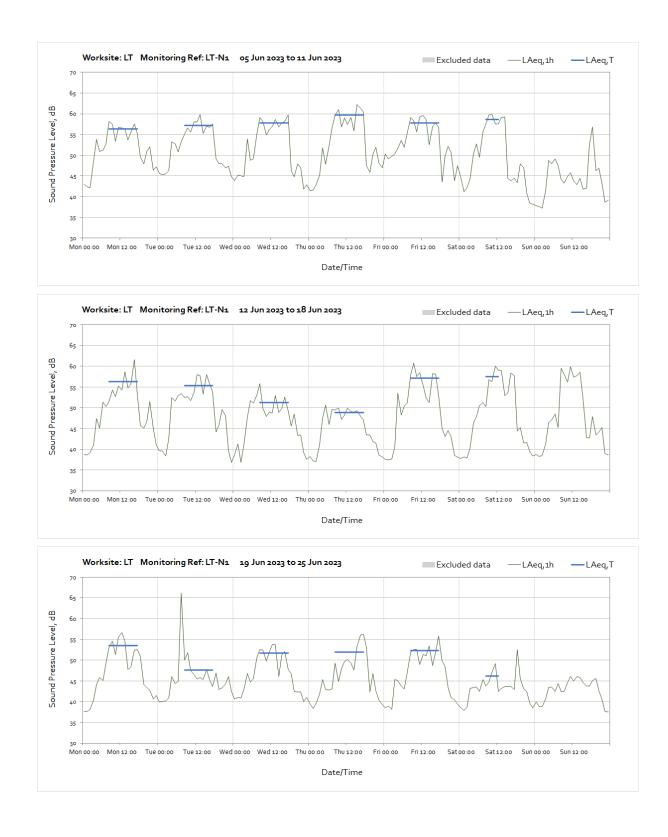
Note: Missing data for the beginning of the month was due to loss of power to the monitor caused by faulty batteries, improved replacement batteries have been installed and monitoring recommenced at 13:00 on Thursday 8<sup>th</sup> June.

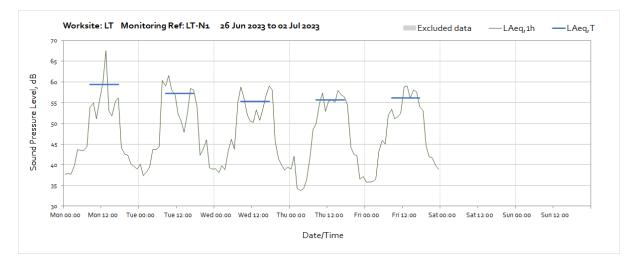




### Worksite: LT – Monitoring Ref: LT-N1

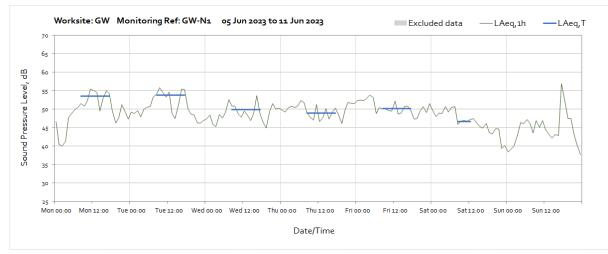


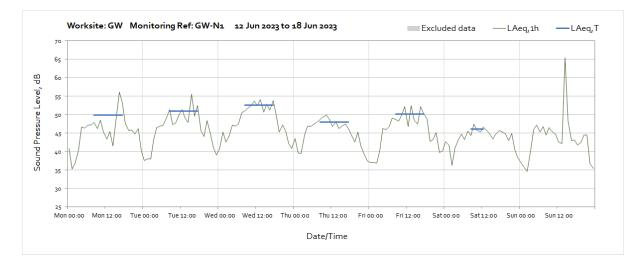




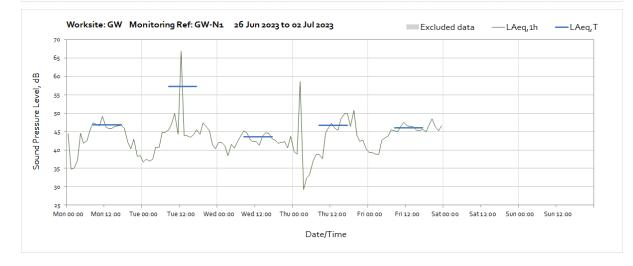
### Worksite: GW - Monitoring Ref: GW-N1





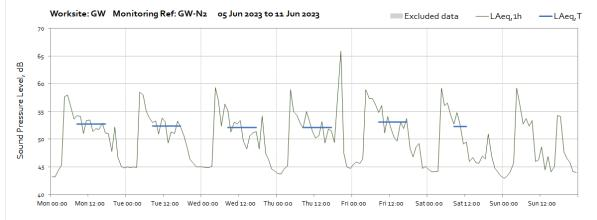








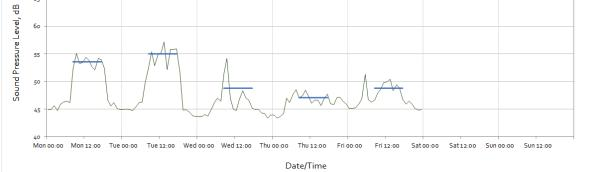
### Worksite: GW – Monitoring Ref: GW-N2



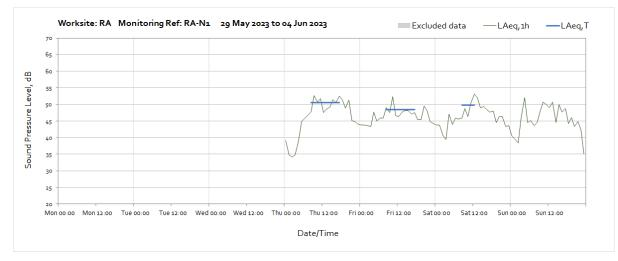
Date/Time

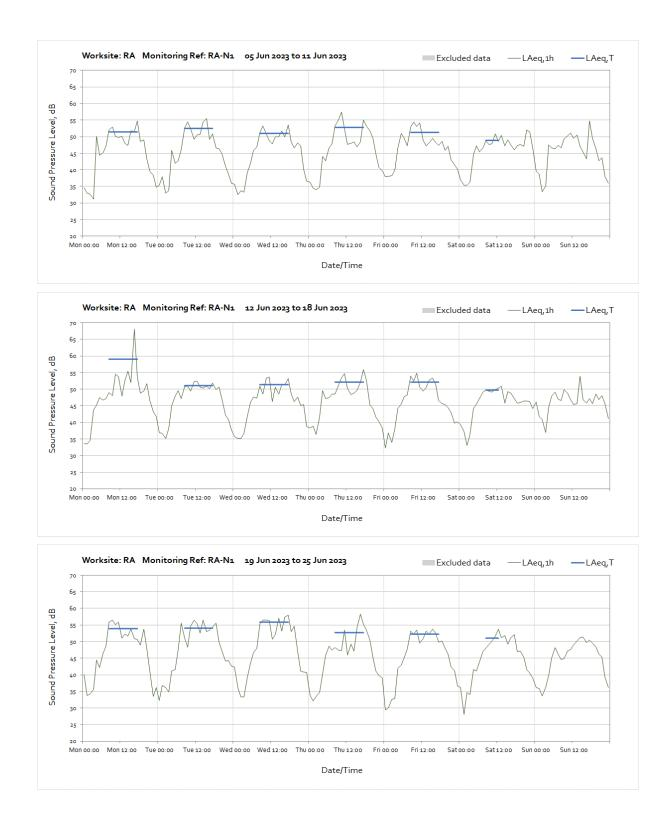


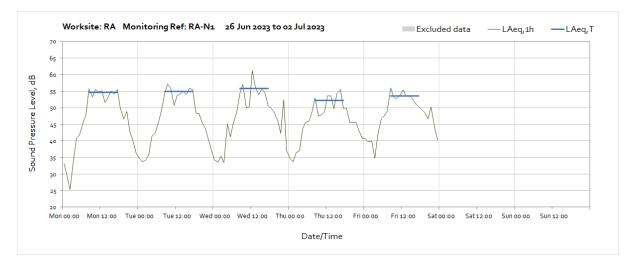




### Worksite: RA – Monitoring Ref: RA-N1







### Worksite: HF - Monitoring Ref: HF-N1

