

Department for Levelling Up, Housing & Communities

Proportion of land by land use type:

8.5%



Developed use

91.3%



0.2%

Vacant use

Proportion of land that is of developed use within:

6.7%



Land designated as Green Belt as at 31 March 2022

6.0%



National Flood Zone 3

(ignoring the presence of flood defences)

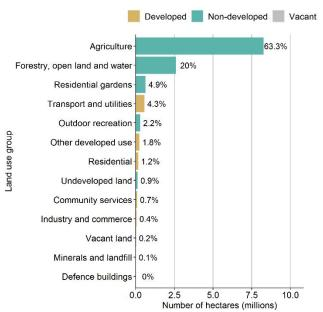
4.8%



Areas at high/medium Risk of Flooding from Rivers and Sea (RoFRS)

(after accounting for the presence and condition of flood defences)

Amount of land by land use group:



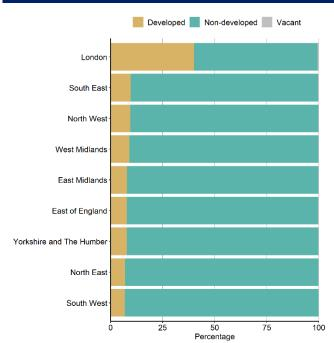
https://www.gov.uk/government/collections/land-use-in-england

Land Use Statistics:

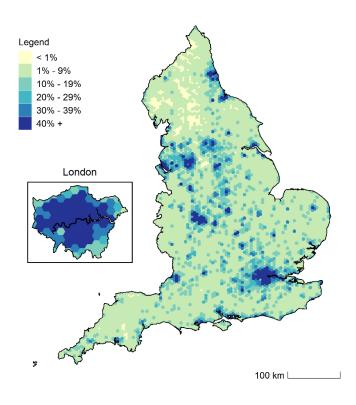
Land Use Stock: Factsheet

England: April 2020

Regional breakdown of land use by type:



Proportion of land that is of developed use:



Contact us: Planning.Statistics@levellingup.gov.uk