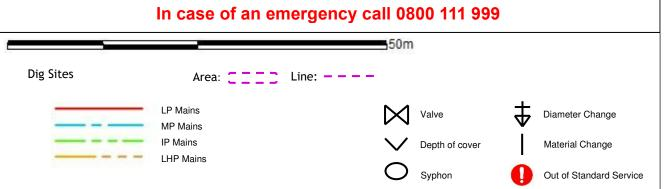


Scale: 1:500 (When plotted at A3)

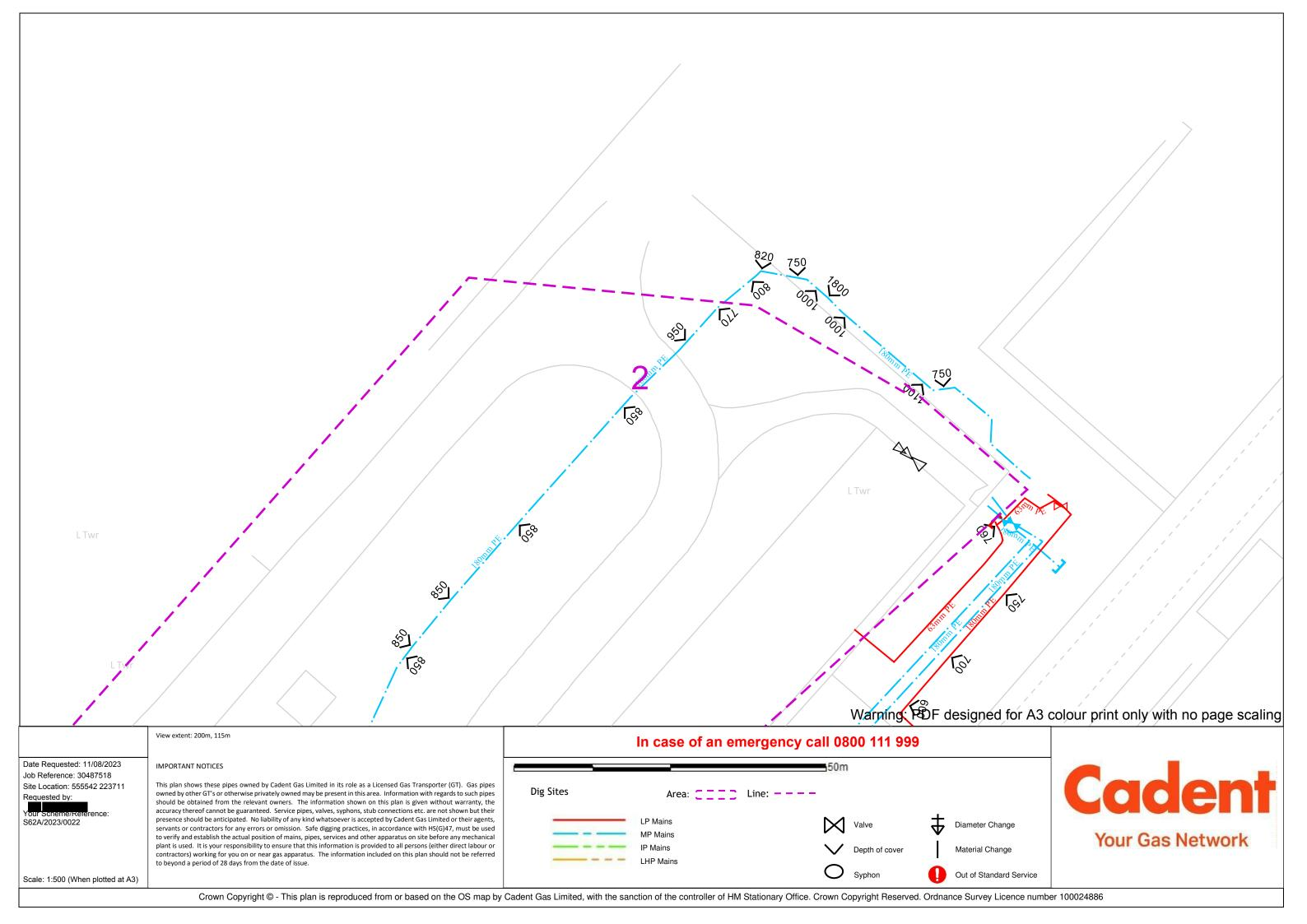
S62A/2023/0022


This plan shows these pipes owned by Cadent Gas Limited in its role as a Licensed Gas Transporter (GT). Gas pipes owned by other GT's or otherwise privately owned may be present in this area. Information with regards to such pipes should be obtained from the relevant owners. The information shown on this plan is given without warranty, the accuracy thereof cannot be guaranteed. Service pipes, valves, syphons, stub connections etc. are not shown but their presence should be anticipated. No liability of any kind whatsoever is accepted by Cadent Gas Limited or their agents, servants or contractors for any errors or omission. Safe digging practices, in accordance with HS(G)47, must be used to verify and establish the actual position of mains, pipes, services and other apparatus on site before any mechanical plant is used. It is your responsibility to ensure that this information is provided to all persons (either direct labour or contractors) working for you on or near gas apparatus. The information included on this plan should not be referred to beyond a period of 28 days from the date of issue.

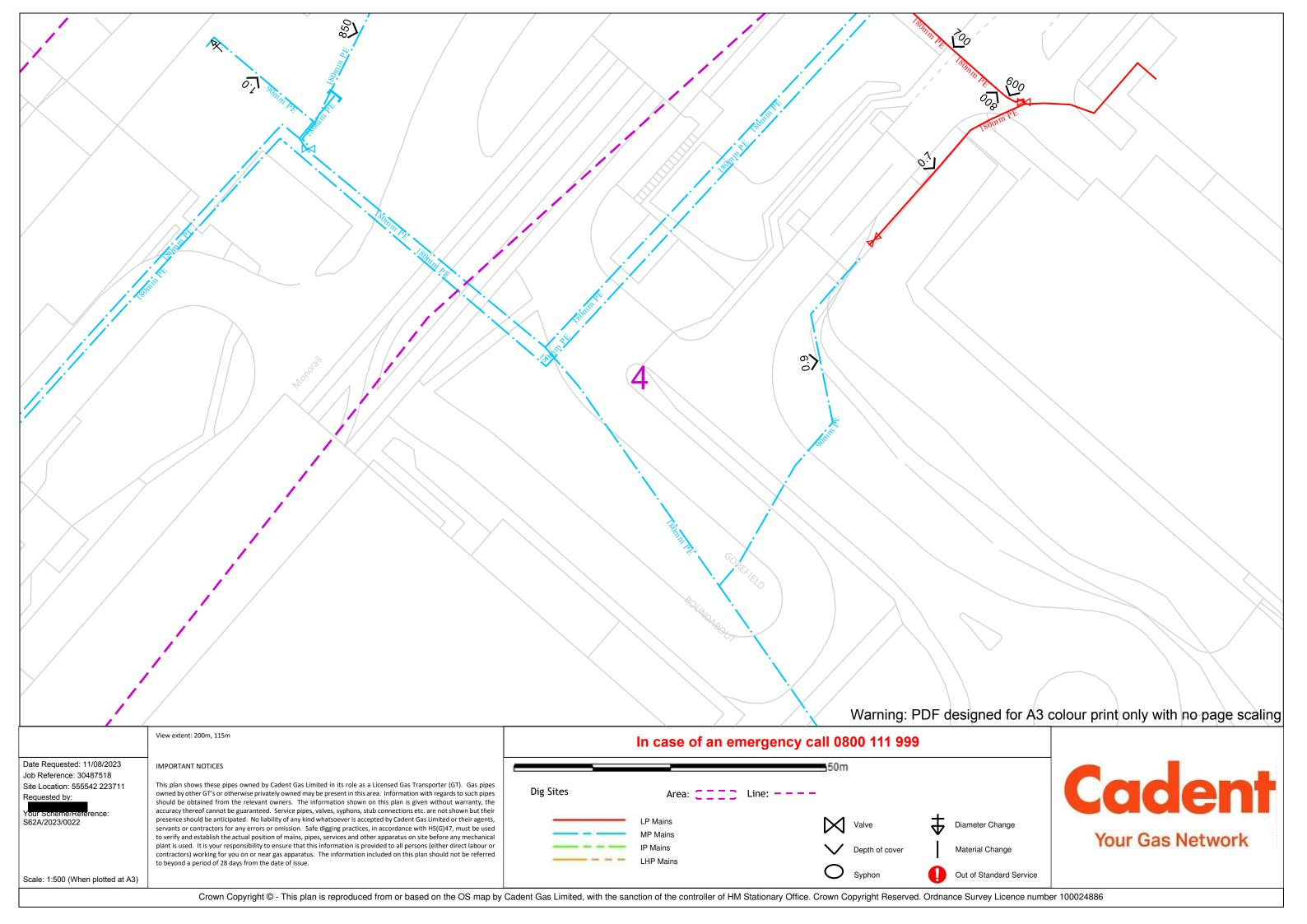


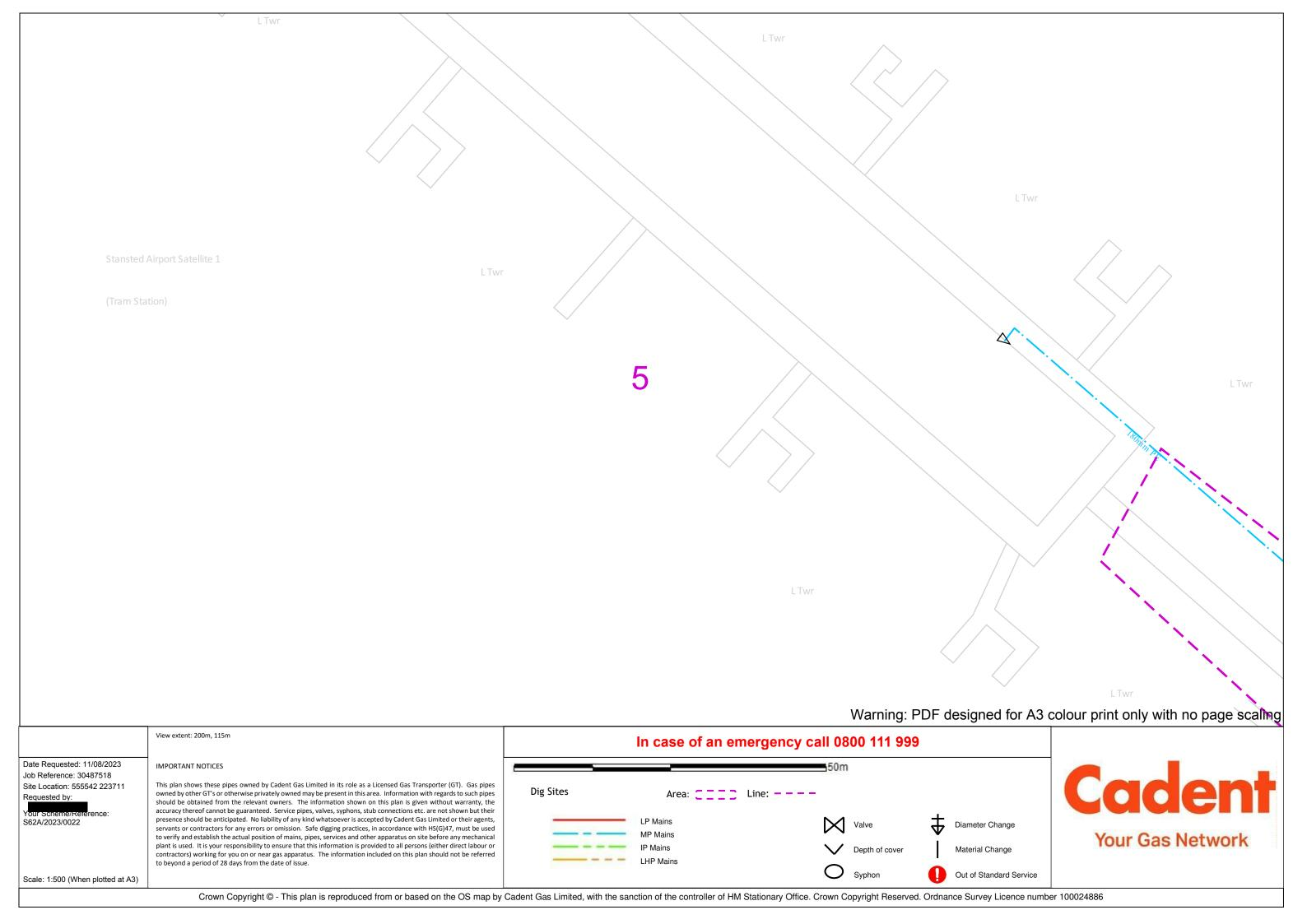


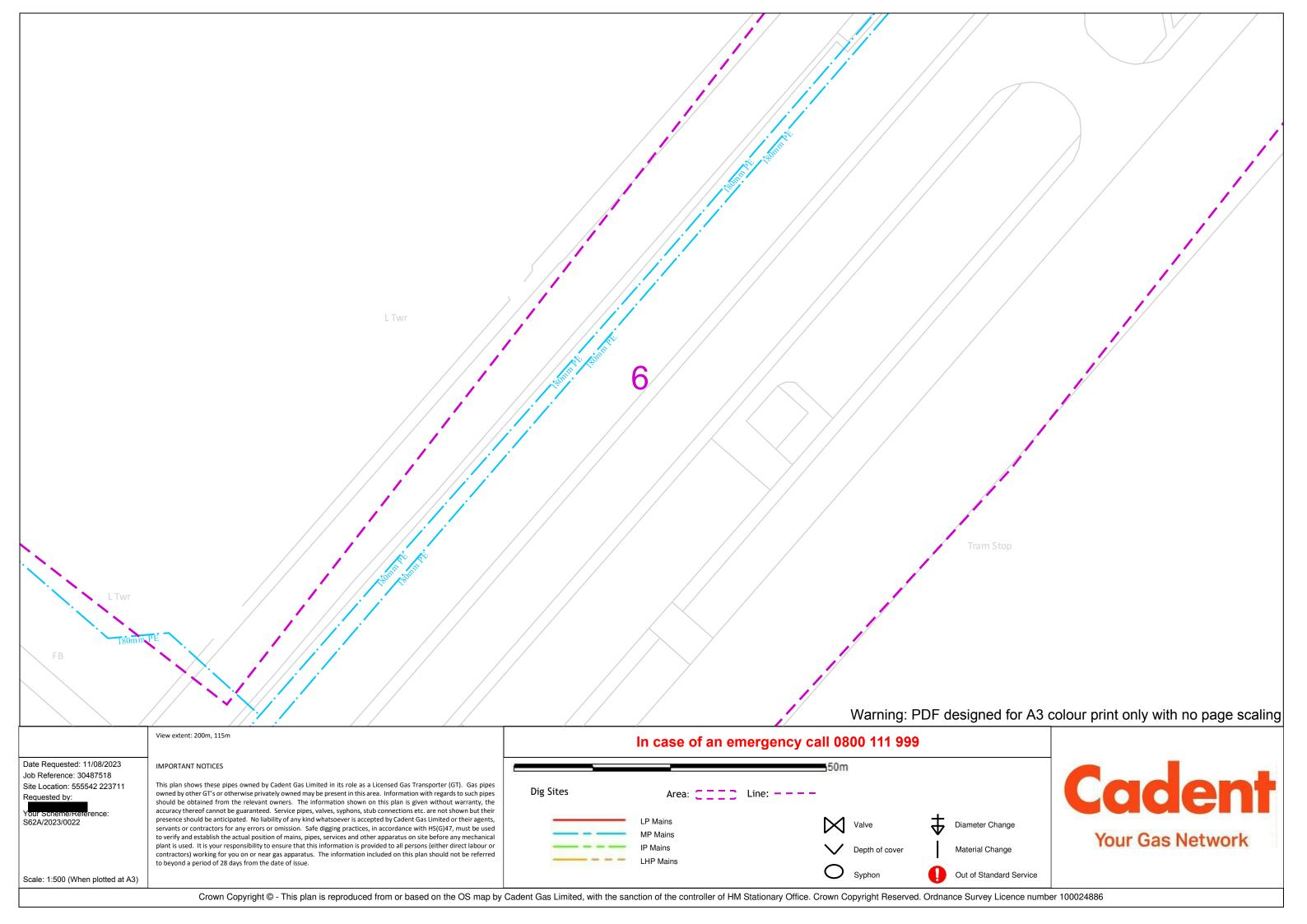
Crown Copyright © - This plan is reproduced from or based on the OS map by Cadent Gas Limited, with the sanction of the controller of HM Stationary Office. Crown Copyright Reserved. Ordnance Survey Licence number 100024886

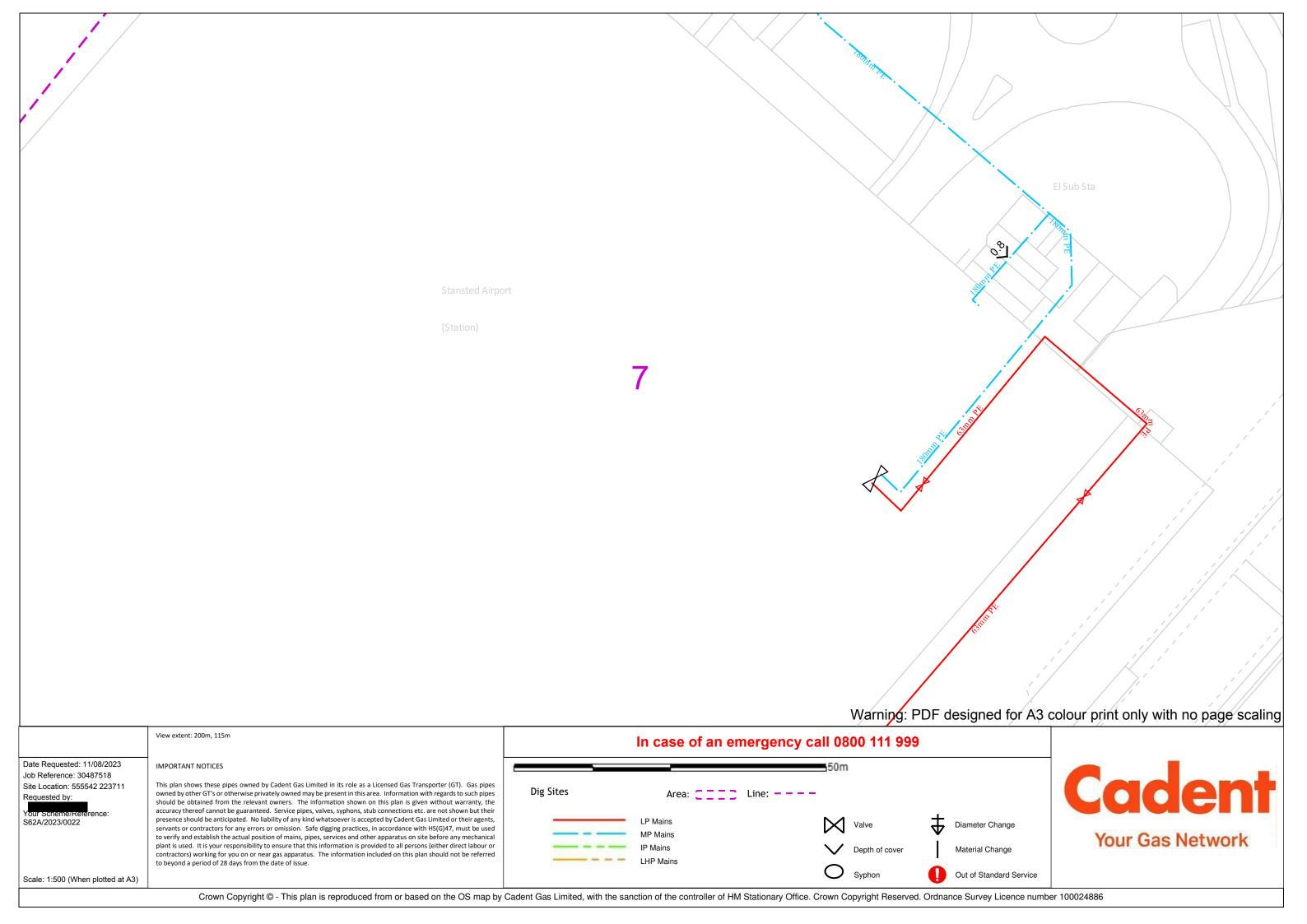












8 Warning: PDF designed for A3 colour print only with no page scaling View extent: 200m, 115m In case of an emergency call 0800 111 999 Date Requested: 11/08/2023 IMPORTANT NOTICES Cadent Job Reference: 30487518 Site Location: 555542 223711 This plan shows these pipes owned by Cadent Gas Limited in its role as a Licensed Gas Transporter (GT). Gas pipes Dig Sites Area: _ _ _ _ Line: - - - $owned\ by\ other\ GT's\ or\ otherwise\ privately\ owned\ may\ be\ present\ in\ this\ area.\ Information\ with\ regards\ to\ such\ pipes$ Requested by: should be obtained from the relevant owners. The information shown on this plan is given without warranty, the accuracy thereof cannot be guaranteed. Service pipes, valves, syphons, stub connections etc. are not shown but their presence should be anticipated. No liability of any kind whatsoever is accepted by Cadent Gas Limited or their agents, S62A/2023/0022 Diameter Change servants or contractors for any errors or omission. Safe digging practices, in accordance with HS(G)47, must be used Your Gas Network $to \ verify \ and \ establish \ the \ actual \ position \ of \ mains, \ pipes, \ services \ and \ other \ apparatus \ on \ site \ before \ any \ mechanical$ $plant\ is\ used.\ It\ is\ your\ responsibility\ to\ ensure\ that\ this\ information\ is\ provided\ to\ all\ persons\ (either\ direct\ labour\ or\ la$ Material Change contractors) working for you on or near gas apparatus. The information included on this plan should not be referred to beyond a period of 28 days from the date of issue. Out of Standard Service Scale: 1:500 (When plotted at A3) Crown Copyright © - This plan is reproduced from or based on the OS map by Cadent Gas Limited, with the sanction of the controller of HM Stationary Office. Crown Copyright Reserved. Ordnance Survey Licence number 100024886

