RECORD OF THE HABITATS REGULATIONS ASSESSMENT UNDERTAKEN UNDER REGULATION 5 OF THE OFFSHORE PETROLEUM ACTIVITIES (CONSERVATION of HABITATS) REGULATIONS 2001 (As Amended).

ENI UK Ltd Hewett Seismic Survey HRA

Issued May 2023 Rev 1.0

CONTENTS

1	INTRODUCTION	. 1
2	SURVEY DESCRIPTION	. 3
3	DESIGNATED SITES	6
	Qualifying features	. 6
	HARBOUR PORPOISE	. 6
	PREY SPECIES	10
	SANDBANKS WHICH ARE SLIGHTLY COVERED BY SEA WATER ALL THE TIME	11
	REEFS	
	INFORMATION SOURCES	
4	POTENTIAL IMPACTS	14
	MARINE MAMMALS	14
	Fatal effects	
	Physical injury Behavioural Change	
	Secondary Effects	
	Secondary effects	
5	NOISE MODELLING	
5		
	NOISE MODELLING SEISMIC AIRGUNS	
	NOISE MODELLING SUB-BOTTOM PROFILER	
6	EFFECTIVE DETERRENT RADIUS / RANGE	
6		
7	CONSERVATION OBJECTIVES	
	SOUTHERN NORTH SEA SAC	
	NORTH NORFOLK SANDBANKS AND SATURN REEF SAC CONSERVATION OBJECTIVES	
	HAISBOROUGH, HAMMOND AND WINTERTON SAC CONSERVATION OBJECTIVES	
8	IN-COMBINATION IMPACTS	
	RENEWABLE ENERGY ACTIVITY	
	CABLE LAYING ACTIVITY	
	Crosgan appraisal well Endurance Field Bunter Outcrop Survey	
	Sommerville and Anning Marine Survey	
	NW Bell ZX and Murdoch KM Survey	32
	Johnston Survey	
	Q43 Lodestone West 2023 - multi-client regional survey	
	SHIPPING	
	IN-COMBINATION CONCLUSION	
0	LIKELY SIGNIFICANT EFFECTS TEST	
9		
	HARBOUR PORPOISE	30

S	SANDBANKS WHICH ARE SLIGHTLY COVERED BY SEA WATER ALL THE TIME AND REEF	36
L	IKELY SIGNIFICANT EFFECTS TEST - CONCLUSIONS	37
10	APPROPRIATE ASSESSMENT	38
S	SOUTHERN NORTH SEA SAC (HARBOUR PORPOISE)	39
	Physical Injury	
	Disturbance	39
Т	HRESHOLD APPROACH	
	Daily Threshold	
	Seasonal Threshold Conclusion	
11	IN-COMBINATION ASSESSMENT	
	Construction pile-driving at Dogger Bank A and Dogger Bank offshore wind farms	
	Crosgan Appraisal Well NW Bell ZX and Murdoch KM Survey	
	BUNTER OUTCROP SEISMIC SURVEY	
C		
	Johnston Geophysical Survey Q43 Lodestone West 2023- multi-client regional survey	
	Sommerville and Anning Marine Survey	
lı	N-COMBINATION SCENARIOS	
lı	N-COMBINATION IMPACTS ON SOUTHERN NORTH SEA SAC: HARBOUR PORPOISE	50
Ν	OISE MODELLING	50
	Physical Injury	50
	Disturbance	51
l	N-COMBINATION THRESHOLD APPROACH	51
li	N-COMBINATION ASSESSMENT SOUTHERN NORTH SEA SAC CONCLUSIONS	53
12	MITIGATION	55
13	CONCLUSIONS	56
14	REFERENCES	57

TABLES

Table 1: Seismic survey parameters5
Table 2: Predicted extent of potential auditory injury (PTS) and disturbance from the proposed survey (Source ENI 2023). 18
Table 3: Precautionary Effective Deterrent Ranges (EDR) (Source: JNCC 2020)
Table 4: Estimated extent sound levels capable of causing displacement disturbance occur in order to impact on site integrity
Table 5: Offshore wind farms located within 26 km of the Southern North Sea SAC
Table 6: Estimated extent of seasonal disturbance on harbour porpoise from proposed Hewett survey within the SAC. 41
Table 7: Estimated extent of daily and seasonal disturbance on harbour porpoise from proposed pile- driving at Dogger Bank A offshore wind farm within the SAC (source DBWF 2022). 45
Table 8: Estimated extent of daily and seasonal disturbance on harbour porpoise from proposed pile-driving at Dogger Bank B offshore wind farm within the SAC (DBWF 2022).45
Table 10: Estimated extent of daily and seasonal disturbance on harbour porpoise from proposed NWBell ZX geophysical site survey within the SAC.46
Table 11: Estimated extent of daily and seasonal disturbance on harbour porpoise from proposedBunter Outcrop seismic survey within the SAC
Table 12: Estimated extent of daily and seasonal disturbance on harbour porpoise from proposedJohnston geophysical survey within the SAC
Table 13: Estimated extent of daily and seasonal disturbance on harbour porpoise from proposedSommerville and Anning Marine Survey within the SAC.49
Table 14: Realistic worst-case in-combination daily threshold (%). 53
Table 15: In-combination seasonal thresholds (%). 53

FIGURES

Figure 1: Location of the proposed Hewett seismic survey showing survey and greater working areas (ENI 2023).	
Figure 2: Existing oil and gas infrastructure within the Southern North Sea SAC	
Figure 3: Timeline of known activities within the 'summer' area of Southern North Sea SAC that could have an in-combination impact in summer 2023	

1 INTRODUCTION

- 1.1 Council Directive 92/43/EC on the conservation of natural habitats and of wild fauna and flora (the Habitats Directive) and Council Directive 2009/147/EC on the conservation of wild birds (the Birds Directive) aim to ensure the long-term survival of certain habitats and species by protecting them from the adverse effects of plans and projects.
- 1.2 The Habitats Directive provides for the designation of sites for the protection of habitats and species of European importance. These sites are called Special Areas of Conservation (SACs) Special Protection Areas (SPAs). Together, along with Ramsar sites they form part of a network of protected sites across Europe called Natura 2000.
- 1.3 The Offshore Petroleum Activities (Conservation of Habitats) Regulations 2001 (as amended) transpose the Directives into UK law for activities consented under the Petroleum Act 1998. The Offshore Petroleum Activities (Conservation of Habitats) (Amendment) Regulations 2007 extend certain provisions of the 2001 regulations.
- 1.4 Since the departure of the UK from the EU the requirements under the Habitats Regulations remain largely unchanged with any amendments made under the Conservation of Habitats and Species Amendment (EU Exit) Regulations 2019. European sites, formerly Natura 2000 network, are now part of the UK's National Site Network.
- 1.5 Any plan or project, which either alone or in-combination with other plans or projects would be likely to have a significant effect on a qualifying site must be subject to an Appropriate Assessment to determine the implications for a site's integrity and conservation objectives. Such a plan or project may only be agreed after ascertaining that it will not adversely affect the integrity of a European Site unless there are imperative reasons of overriding public interest for carrying out the plan or project.
- 1.6 Regulation 5(1) of the 2001 Regulations provides that: The Secretary of State shall, before granting any Petroleum Act licence, any consent, any authorisation, or any approval, where he considers that anything that might be done or any activity which might be carried on pursuant to such a licence, consent, authorisation or approval is likely to have a significant effect on a relevant site, whether individually or in-combination with any other plan or project, including but not limited to any other relevant project, make an appropriate assessment of the implications for the site in view of the site's conservation objectives.
- 1.7 An application to undertake a Marine Survey by ENI UK Ltd (hereafter ENI) was submitted to the Department of Energy Strategy and Net Zero (DESNZ) in February 2023 (ENI 2023).

- 1.8 This is a record of the Appropriate Assessment in the form of a Habitats Regulations Assessment (HRA), undertaken by the Secretary of State for Department of Energy Strategy and Net Zero in respect of a proposed Hewett Seismic Survey that may cause a significant effect on the qualifying features of the Southern North Sea SAC.
- 1.9 The proposed survey relevant to this assessment is not directly connected with, or necessary to, the management of any National sites but may affect them. The purpose of this HRA is to determine whether the proposed surveys will adversely affect the integrity of any National Site Network designated site.

2 SURVEY DESCRIPTION

- 2.1 The following is a brief summary of the proposed survey, further details may be found within the application submitted in February (ENI 2023).
- 2.2 The survey aims to investigate the seabed and sub-seabed features in order to gather data to inform potential future carbon storage. In particular to identify and map any potential hydrocarbon leakage pathways. The proposed survey is located in UKCS Block 48/28, 48/29, 48/30, 52/4 and 52/5; approximately 17.5 km northeast of the Norfolk coastline.
- 2.3 The survey entails the use of the following noise generating equipment.
 - A 585 cu.in seismic airgun,
 - Sub-bottom profiler,
 - Multi-beam echo-sounder,
 - Side-scan sonar
- 2.4 The operations are scheduled to commence on 20 June 2023, at the earliest, and will last for up to 130 days, completing on, or before, 31 October 2023.
- 2.5 The seismic survey will cover a survey area of about 670 km² and use six 2,500 m streamers with a maximum airgun source volume of 585 cu.in. The streamers will operate at a depth of 5 6 m and the survey will have a shot point interval of five minutes constituting a maximum of 1,667 shot points (SP) per km² (c.32,500 SP/day) (ENI 2023).
- 2.6 Taking into account the highest possible source volume (585 cu.in.), the single pulse SEL of the seismic survey is 212 dB re 1 μPa2s, with a peak sound pressure level of 247 dB re 1 μPa (ENI 2023).
- 2.7 Where the survey is undertaken near to existing infrastructure an Ocean Bottom Node survey will be used as a contingency and will use Ocean Bottom Recorders placed on the seabed. The survey will cover an area of approximately 500 m² under each existing platforms (four in total), with an average of 200-250 nodes, separated by 50 m. The survey will use the same source volume used for the seismic survey (ENI 2023).

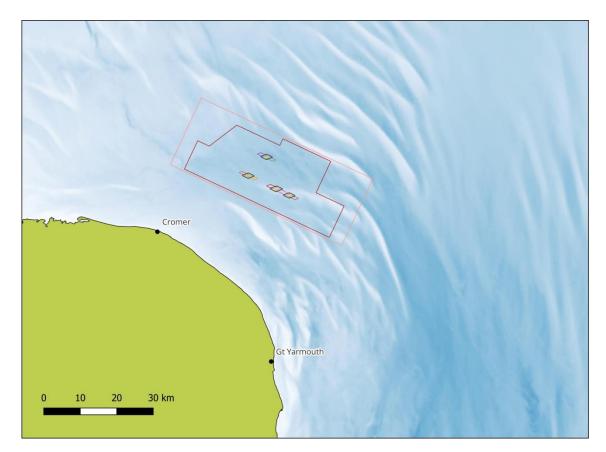


Figure 1: Location of the proposed Hewett seismic survey showing survey and greater working areas (ENI 2023).

2.8 Details of the seismic airgun sound sources from the equipment to be used are presented in Table 1 (ENI 2023).

Array Parameter	Airguns	Multi-beam Echosounder	Sub-bottom profiler	
Duration (days)	Up to 130 days	Up to 130 days	Up to 130 days	
Total volume (cu. ln). 585		n/a	n/a	
Sound pressure (dB re 1 µPa (0-p))	247	240	247	
Sound exposure level – (dB re 1 µPa²s)	212	-	-	
Frequency (kHz)	-	200 – 700	100	
Source point interval (min)	5	-	-	
Towed depth (m)	5 - 6	-	-	
Vessel speed (knots) 4.5		4.5	4.5	

Table 1: Seismic survey parameters.

2.9 The proposed seismic survey will be undertaken along predetermined lines. There is no detail on the proposed survey methods within the application.

3 DESIGNATED SITES

- 3.1 The proposed survey is being undertaken in waters within or adjacent to a number of designated sites and it is recognised that potential impacts that could cause a likely significant effect could occur to a number of qualifying species both within and outwith designated sites.
- 3.2 Based on the information presented within the application, including the results from the noise modelling undertaken in support of the application, Three SACs have been identified as having qualifying features at risk of a likely significant effect from the proposed survey (Figure 1).
- 3.3 The qualifying sites and features relevant to this HRA are:
 - Southern North Sea SAC (Harbour porpoise).
 - North Norfolk Sandbanks and Saturn Reef SAC (Sandbanks which are slightly covered by sea water all the time, Reef).
 - Haisborough, Hammond and Winterton SAC (Sandbanks which are slightly covered by sea water all the time, Reef).

Qualifying features

- 3.4 Based on the information presented within the application and advice received from consultation (JNCC 2023) it has been determined that the HRA should consider alone and in-combination the potential direct and indirect impacts on:
 - Harbour porpoise,
 - Sandbanks which are slightly covered by sea water all the time,
 - Reef.

Harbour porpoise

- 3.5 The harbour porpoise (*phocoena phocoena*) is a qualifying species for the:
 - Southern North Sea SAC.
- 3.6 The harbour porpoise is the smallest and most abundant cetacean species in UK waters. They occur widely across shelf waters predominantly either individually or in small groups but larger aggregations have been reported (Defra 2015), with group sizes varying with season (Clark 2005). Harbour porpoise have a very broad distribution occurring predominantly over the continental shelf. Higher densities occur in areas of up-wellings and strong tidal currents and in water depths of predominantly between 20 and 40 m (Clark 2005, Whaley 2004). Their

distribution may also be strongly correlated with seabed type, with areas of sandy gravel being preferred and this may be linked to prey availability (Clark 2005).

- 3.7 Harbour porpoise occur widely across the North Sea. Data from the three Small Cetacean Abundance in the North Sea (SCANS) surveys indicate that that there may have been a southward shift in the distribution of harbour porpoise in the North Sea. In the early 1990's harbour porpoise were widespread but appear to have occurred predominantly around eastern Scotland and the northern North Sea to the southern North Sea (Hammond *et al.* 2013). Since the 1990's harbour porpoise continue to be widespread across the North Sea but densities have increased in the southern and central North Sea. The cause of this apparent change in the distribution of harbour porpoises across the North Sea is unclear but may be related to changes in prey availability (IAMMWG *et al.* 2015).
- 3.8 Following the completion of the most recent SCANS survey (SCANS III), the latest estimated harbour porpoise populations within the whole of the SCANS survey area is 424,245 (CV 313,151 596,827). Since 1994 the population of harbour porpoises within the SCANS surveyed area has remained relatively stable (Hammond *et al.* 1995, Hammond 2006, Hammond *et al.* 2017, Hammond *et al.* 2021).
- 3.9 There are three Management Units identified for harbour porpoise in the north-east Atlantic, of which, the Southern North Sea SAC lies within the North Sea Management Unit. The harbour porpoise population within the North Sea Management Unit was originally estimated to be 227,298 (176,360 292,948) (IAMMWG 2015). This estimated population of harbour porpoise is recognised to have been derived from data collected in 2005 and 2016 during a single month and that the harbour porpoise population within the SAC will vary across seasons and years. The population estimated from the Joint Cetacean Protocol (JCP), where abundance and distribution data from multiple sources collected over a period of time have been integrated was 333,808 individuals (JNCC 2017a). The most recent population estimate for the North Sea Management Unit is 346,601 individuals and this figure has been used for this assessment (IAMMWG 2022).
- 3.10 The SAC selection assessment document estimates that the site holds 18,500 harbour porpoise (98% C.I. 11,864 28,899) (JNCC 2017b; 2019a), which was, at the time the estimate was made, 8.1% of the North Sea Management Unit population (Hammond *et al.* 2013, IAMMWG 2015).
- 3.11 Harbour porpoise densities vary seasonally and across the Southern North Sea SAC (Evans and Teilmann 2009). Site-specific surveys undertaken by wind farm developers have shown considerable variation in the spatial and temporal distribution of harbour porpoises across years (e.g. Forewind 2013, SMart Wind 2017). Typically, peak abundance has been reported to occur between May and July at sites across the Dogger Bank area and between September and April

at sites further south (e.g. Forewind 2014, SMart Wind 2015, EAOWL 2015). Lowest reported abundance across nearly all wind farm surveyed areas occurs between November and February, although the poorer survey conditions that occur predominantly during the winter months may be a contributing factor in the lower number of harbour porpoise recorded during this period.

- 3.12 Based on data in the JCP database highest densities in the central and northern area of the SAC occur during the summer period with modelled harbour porpoise densities greater than 3.0 per km² occurring widely. During the winter period the distribution of harbour porpoise in the southern North Sea changes, with reduced densities over the central and northern area but an increase in densities in nearshore waters and the southern part of the SAC (Heinänen and Skov 2015).
- 3.13 Surveys undertaken across the southern North Sea, including areas within and encompassing the SAC, have reported lower densities of harbour porpoise than that estimated from JCP data. Densities reported from SCANS III surveys are from between 0.888 ind./km² in SCANS block O and 0.607 ind./km² in SCANS block L (Hammond *et al.* 2017, 2021). Similarly, data obtained across the Dogger Bank area including the Southern North Sea SAC, in 2011 recorded a density of 1.88 ind./km² (Gilles *et al.* 2012). Data obtained from surveys undertaken at offshore wind farms located within or adjacent to the SAC indicate densities vary across the site and across seasons. Mean densities reported from surveys undertaken by offshore wind farm developers range from 0.11 ind./km² at Triton Knoll offshore wind farm including a 1 km buffer to 2.87 ind./km² within the Hornsea subzone 3 wind farm area plus a 4 km buffer (TKOWFL 2011, SMart Wind 2017).
- 3.14 Tagging studies undertaken in Denmark indicate that harbour porpoises are highly mobile and range widely in the North Sea, with individuals tagged in the Skagerrak travelling up to 100 km per day, with a mean distance of 24.5 km per day (Sveegaard 2011). Individuals tagged in Danish waters were recorded off the east coasts of England and Scotland (Sveegaard 2011).
- 3.15 Harbour porpoise swimming speeds vary with the highest recorded swimming speeds being 4.3 m/s (Otani *et al.* 2000). Mean recorded speeds are typically around 1 m/s (Otani *et al.* 2000, Kastelein *et al.* 2018). When disturbed by noise harbour porpoise can increase swimming speeds with increasing sound levels. Studies using playback experiments of pile-driving sounds have reported increases in swimming speed from an average of 1.2 m/s to 2.0 m/s at sound levels of 154 dB re 1 µPa that were sustained for at least 30 minutes (Kastelein *et al.* 2018).
- 3.16 Although harbour porpoises may dive to depths of up to 226 m and remain submerged for up to five minutes, they more frequently undertake relatively shallow dives of a short duration, with a mean depth of 14 m and duration of 44 seconds (Santos and Pierce 2003, Otani *et al.* 1998,

2000). Studies undertaken on 14 tagged harbour porpoise in Danish and adjacent waters reported that on average harbour porpoise spend 55% of the time in the upper 2 m of the surface waters. The most frequent dive depths were between 14 m and 32 m, with the maximum depth dived of 132 m. The number of dives per hour increased from an average of 29 dives hr⁻¹ between April and August to 43 dives hr⁻¹ in October and November when it was presumed that higher levels of foraging activity occurred to compensate for the higher energy requirements required during the cooler winter period (Teilmann *et al.* 2007).

- 3.17 Harbour porpoise use echolocation to detect and track individual prey and are opportunistic feeders, foraging close to the seabed or near the sea surface, preying on a wide range of fish species including, herring (*Clupea harengus*), whiting (*Merlandius merlangus*), Gadoids spp. sprats (*Sprattus sprattus*), gobi (*Pomatoschistus minutus*) and sandeels (*Ammodytes* spp.), and their prey will vary during and between seasons (DeRuiter 2008, Santos and Pierce 2003, IAMMWG *et al.* 2015). The prey of harbour porpoise may change over time with a reported long-term shift in prey from clupeid species to sandeels and gadoid species (IAMMWG *et al.* 2015), indicating that harbour porpoise may be opportunistic feeders capable of feeding on a variety of species.
- 3.18 Studies undertaken in Denmark indicate that their local distribution may be correlated with prey availability (Sveegaard 2011). Due to the relatively high metabolic rate of harbour porpoise and the relatively small size of their predominant prey it has been suggested that harbour porpoise require a reliable source of food and frequent food consumption in order to maintain their body weight, with increased consumption in cooler environments (Kastelein *et al.* 1997, Wisniewska *et al.* 2016; 2018).
- 3.19 Harbour porpoise have a maximum life expectancy of 24 years, with an average life expectancy of around 12 years in UK waters (Lockyer 2003, Learmouth *et al.* 2014). Females become sexually mature at between three and five years old (Lockyer 2003, Learmouth *et al.* 2014). Breeding is thought to occur primarily during the summer months between May and September, particularly in August, with calving 10 months later. Calves are nursed for eight to ten months but may remain with the mother until a new calf is born (Defra 2015, Lockyer 2003, Weir *et al.* 2007).
- 3.20 The range at which marine mammals, including harbour porpoise, may be able to detect sound arising from offshore activities depends on the hearing ability of the species and the frequency of the sound. Other factors that can affect the potential impact include ambient background noise, which can vary depending on water depth, seabed topography and sediment type. Natural

conditions such as weather and sea state and existing sources of human produced sound can also reduce the auditory range.

- 3.21 Porpoises are generally considered to be 'high frequency' or 'very high frequency' specialists with a relatively poor ability to detect lower frequency sounds (Southall *et al.* 2007, 2019). Studies undertaken on captive harbour porpoises indicate that porpoises have a functional hearing range of between 250 Hz and 180 kHz with their best hearing between 16 to 140 kHz and their maximum sensitivity between 100 and 140 kHz. It is within the frequency range of 130 to 140 kHz that harbour porpoise echolocate (Miller and Wahlberg 2013).
- 3.22 Their ability to detect sound below 16 kHz or above 140 kHz falls sharply (Kastelein *et al.* 2012, 2015, Southall *et al.* 2007). Harbour porpoise are therefore most sensitive to sound sources between 16 to 140 kHz and, although potentially audible, they are unlikely to be sensitive to sound either above or below those frequencies.
- 3.23 Harbour porpoise use echolocation to communicate and detect prey. Reported sound levels produced range from between 166 to 194 re: 1 μPa (rms SPL) and 178 and 205 dB re. 1 μPa (peak peak SPL), with a mean level of 191 dB re. 1 μPa (peak peak SPL) and within the peak frequency range of 110 to 150 kHz (Villadsgaard, *et al.* 2007, Miller and Wahlberg 2013, MMO 2015).

Prey species

- 3.24 Fish are not qualifying species for the Southern North Sea SAC. However, potential impacts on fish that are prey for harbour porpoise could affect the integrity of the site by reducing their prey base. Harbour porpoise prey on a variety of fish species that could be impacted by the proposed survey including gobies, Sandeel Spp., whiting, herring and sprat (JNCC and NE 2019).
- 3.25 Sandeels are one of the most abundant fish in the North Sea occurring widely over suitable sandy substrates where, once the larvae have settled, they remain in the area (Heath *et al.* 2011). Although widespread, sandeel distribution is highly substrate specific as they depend on seabed habitat comprising a high proportion of medium and coarse sands (particle size 0.25 <2 mm) with low silt content (Holland *et al.* 2005).
- 3.26 Between September and April sandeels remain largely buried in the seabed except when spawning during December and January and when feeding during the late spring and summer (Greenstreet *et al.* 2006, Van der Kooij *et al.* 2008).
- 3.27 Within the Southern North Sea SAC sandeels occur across the site with their main spawning area over the Dogger Bank and a wider nursery area across most of the SAC (Judd *et al.* 2011).

- 3.28 Fish hearing is based on detecting particle motion directly stimulating the inner ear. However, those with swim bladders are also able to detect pressure waves and can detect a wider range of frequencies and sounds of lower intensity than fishes without swim bladders (Popper 2003). Fish with swim bladders that possess a coupling mechanism between the swim bladder and the auditory system, e.g. herring and sprats, are recognised to be hearing specialists. Fish that have swim bladders but lack a mechanised coupling mechanism or do not have swim bladders, e.g. sandeel spp. are considered hearing generalists and have a relatively lower sensitivity to sound than fish that have swim bladders and a coupling mechanism.
- 3.29 Studies on the behaviour of fish from noise, largely using play-back experiments, have reported a range of behavioural responses including avoidance behaviour, changes in swimming speed and direction (e.g. Hawkins 2014, Mueller-Blenkle *et al.* 2010) and reduced antipredator responses (Everley *et al.* 2016).
- 3.30 Sandeels are not considered to have sensitive hearing (Popper *et al.* 2014). Studies undertaken using airguns indicate that sandeels have distinct but weak reactions to seismic airguns with initial startle responses reducing in frequency with on-going noise, and no increased mortality detected (Hassel *et al.* 2004).
- 3.31 There are limited studies assessing potential impacts on eggs and larvae. Results indicate that there is potential for increase in mortality when larvae are exposed to an airgun sound source with peak sound pressure levels of 220-242 dB re 1 µPa² (unknown measure), but only within 5 m of the airgun (Popper *et al.* 2014).

Sandbanks which are slightly covered by sea water all the time

- 3.32 Sandbanks which are slightly covered by sea water all the time is a qualifying feature for the:
 - North Norfolk Sandbanks and Saturn Reef SAC,
 - Haisborough, Hammond and Winterton SAC
- 3.33 The North Norfolk Sandbanks and Saturn Reef SAC was formally classified as a SAC on 29 September 2017 on account of its Sandbanks which are slightly covered by sea water all the time [Habitat code 1110] and Reefs [Habitat code 1170] (Natura 2000 2012). The basis for the classification is set out in a Natura 2000 Standard Data Form (JNCC 2010). The site covers an area of 3,603 km².
- 3.34 The Haisborough, Hammond and Winterton SAC is designated for Annex I Sandbanks which are slightly covered by seawater all the time and Annex I Reefs (*Sabellaria spinulosa*). The SAC covers an area of 1,467 km².

- 3.35 Sandbanks which are slightly covered by seawater all the time are an Annex I habitat under the Habitats Directive and are described as Sublittoral sandbanks, permanently submerged. Water depth is seldom more than 20 m below Chart Datum. They occur widely in UK coastal and offshore waters. Annex I Sandbanks are defined by their physiographic nature rather than by a specific biological community (JNCC 2013). The North Norfolk Sandbanks are the most extensive example of the offshore linear ridge sandbank type in UK waters. The SAC has within its boundaries a series of sandbanks including Leman, Ower, Inner, Well, Broken, Swarte and Indefatigable banks. They extend from between 40 km and 110 km off the coast of Norfolk in water depths of up to 40 m.
- 3.36 Within the site there are four main biotopes circalittoral coarse sediment biotopes, circalittoral coarse sand biotopes, circalittoral sand biotope and circlittoral mixed sediment biotope (JNCC 2013). The communities have low sensitivity to smothering and abrasion or disturbance to the seabed surface. However, they are highly sensitive to changes to different types of sediment and the physical loss of suitable habitat (Tillin *et al.* 2019).
- 3.37 The Haisborough, Hammond and Winterton SAC is designated for Annex I Sandbanks which are slightly covered by seawater all the time and Annex I Reefs (*Sabellaria spinulosa*). The SAC covers an area of 1,467 km².

Reefs

3.38 Reefs are an Annex I habitat under the Habitats Directive and are described as *rocky marine* habitats or biological concretions that rise from the seabed. They are generally subtidal but may extend as an unbroken transition into the intertidal zone, where they are exposed to the air at low tide. Two main types of reef are recognised: those where animal and plant communities develop on rock or stable boulders and cobbles, and those where structure is created by the animals themselves (biogenic reefs) (JNCC 2014). It is biogenic reef habitat formed by the tubeworm *Sabellaria spinulosa* that occurs within both the North Norfolk Sandbanks and Saturn Reef SAC and Haisborough, Hammond and Winterton SAC.

Information Sources

- 3.39 This HRA draws on a number of information sources relating to the proposed project and the site designation which should be read in conjunction with this report including:
 - ENI (2023). Hewett Survey. Environmental Assessment Justification Report.
 - Natura 2000 Standard Data Form. Site: UK0030395. Southern North Sea. JNCC (2019b).

- Guidance for assessing the significance of noise disturbance against Conservation Objectives of harbour porpoise SACs. (England, Wales & Northern Ireland). JNCC (2020).
- Harbour Porpoise (*Phocoena phocoena*) possible Special Area of Conservation: Southern North Sea. Conservation Objectives and Advice on Activities. JNCC and NE (2019).
- 3.40 References to technical papers and other documents are given in the text as necessary.

4 POTENTIAL IMPACTS

- 4.1 The potential sound sources arising from the proposed surveys that could impact on harbour porpoise are the seismic airguns and the use of sub-bottom profilers (Table 1). The physical presence of the vessel could also impact on harbour porpoise. No other sources of potential impact that could affect qualifying habitats or species have been identified.
- 4.2 The airguns used in seismic surveys are pneumatically-driven impulsive transducers that generate high intensity, low frequency, short duration sound pulses at regular intervals of typically between every 10 to 15 seconds. The seismic source geometry is designed to focus the output from the array vertically downwards minimising any horizontally propagating sounds (OGP/IAGC 2004). The level of sound generated by an airgun array depends on various factors including gun volume, array design, the number of airguns, spacing and air pressure. Field measurements of the sound emitted by airgun arrays used by the oil and gas industry show that levels of source intensity expressed as peak SPL range from 235 to 259 dB re 1µPa- m (Richardson *et al.* 1995, OSPAR 2009). The frequency range of emitted energy is typically in the 5 Hz to 500 Hz range and strongest from 10 to 120 Hz, but with some energy in the 500 Hz to 1 kHz range (Richardson *et al.* 1995, Hermannsen *et al.* 2015).
- 4.3 Sub-bottom profilers typically produce sound source levels of between 196 and 225 dB re 1 μPa 1 m (rms SPL) and at frequencies ranging from between 0.5 and 300 kHz and are therefore audible to harbour porpoise (BOEM 2016, King 2013, Danson 2005).
- 4.4 The applicant has identified potential impacts from multi-beam echosounder. Noise modelling undertaken in support of the application has indicated that there is potential for both PTS and disturbance to arise (ENI 2023). Typically multi-beam echosounders used in the North Sea operate at frequencies above which marine mammals can hear and are not subject to assessment. However, on the basis of the information provided in the application the potential impacts from multi-beam echosounder have been considered within this assessment.

Marine Mammals

- 4.5 There is a substantial volume of literature describing the potential effects of sound on marine mammals, and summarised in e.g. Thomsen *et al.* (2006), Southall *et al.* (2007) and OSPAR (2009).
- 4.6 There are four main types of potential effect from noise that are recognised within the marine environment:
 - Fatal effects caused by significant levels of noise in close proximity to the receptor.

- *Physical injury*, specifically hearing impairment, which can be permanent or temporary. These effects can impact on the ability of marine mammals to communicate, forage or avoid predators.
- *Behavioural effects* such as avoidance, resulting in displacement from suitable feeding or breeding areas, and changes in travelling routes.
- Secondary impacts caused by the direct effects of noise on potential prey causing a reduction in prey availability.
- 4.7 The range at which marine mammals may be able to detect sound arising from offshore activities depends on the hearing ability of the species and the frequency of the sound with harbour porpoise more sensitive to relatively high frequencies compared with many other marine mammals. Other factors which may affect the potential impact of sound on marine mammals includes ambient background noise, which can vary depending on water depth, seabed topography and sediment type. Natural conditions such as weather and sea state and other existing sources of human produced sound, e.g. shipping, can also reduce the auditory range.

Fatal effects

4.8 If source peak pressure levels from the proposed operations are high enough there is the potential for a lethal effect on marine mammals. Studies suggest that potentially lethal effects can occur to marine mammals when the peak pressure level is greater than 246 or 252 dB re. 1 μPa (Parvin *et al.* 2007). Damage to soft organs and tissues can occur when the peak pressure level is greater than 220 dB re. 1 μPa.

Physical injury

4.9 Underwater sound has the potential to cause hearing damage in marine mammals, either permanently or temporarily. The potential for either of these conditions to occur is dependent on the hearing bandwidth of the animal, the duty cycle of the sound source and duration of the exposure (Southall *et al.* 2019, OSPAR 2009).

Behavioural Change

- 4.10 Potential changes in behaviour may occur depending on the sound source levels and the species' and individuals' sensitivities. Behavioural changes can include changes in swimming direction, diving duration, avoidance of an area and reduced communication.
- 4.11 Masking effects may also cause changes in the behaviour as the level of sound may impair the detection of echolocation clicks and other sounds that species use to communicate or detect prey, thus causing them to alter their behaviour.

Secondary Effects

4.12 There is potential for impacts on prey species to affect harbour porpoise, in particular possible impacts of noise on fish species.

Sandbanks and Reef

4.13 There is potential for temporary physical impact on the sandbank and reef habitats to arise from the deployment of nodes on the seabed. An area of approximately 500 m² could be temporally impacted at each of the four platform locations, two of which are within the Haisborough, Hammond and Winterton SAC.

5 NOISE MODELLING

5.1 To assess the potential environmental impacts from the proposed survey the applicant has undertaken noise modelling for the seismic airguns, sub-bottom profiler and multi-beam echosounder (ENI 2023).

Noise modelling seismic airguns

- 5.2 Results from the modelling indicate the extent at which the onset of a Permanent Threshold Shift (PTS) or disturbance could occur from the airguns during the proposed survey on marine mammals. The modelling indicates that there is a risk of PTS to harbour porpoise from the airgun array to be used during the seismic survey within 65 m of the sound source, based on the cumulative SEL metric (Table 2) (ENI 2023).
- 5.3 Modelling undertaken to assess behavioural impacts indicate strong behavioural change out to 1.5 km (based on a disturbance threshold of 160 dB re 1 μPa rms) and mild behavioural change out to 31 km (based on a disturbance threshold of 140 dB re 1 μPa rms) (ENI 2023). On this basis there is potential of behavioural effects, e.g. displacement and disturbance to a harbour porpoise within an area of between 7.1 km² and 3,109 km² (Table 2).
- 5.4 Injury to fish is predicted to arise from between 207 m and 213 m from the use of airguns. There are no data available to assess the potential area of disturbance to fish species.

Noise modelling sub-bottom profiler

- 5.5 Results from the modelling indicate the extent at which the onset of a Permanent Threshold Shift (PTS) or disturbance could occur from the sub-bottom profiler during the proposed survey on marine mammals. The modelling indicates that there is a risk of PTS to harbour porpoise from the sub-bottom profiler within 346 m of the sound source, based on the SPL 0-p metric (Table 2) (ENI 2023).
- 5.6 Modelling undertaken to assess behavioural impacts indicate behavioural response out to 1.2 km (It is not stated what threshold has been used to assess the disturbance range). On this basis there is potential of behavioural effects, within an area of 4.5 km² (Table 2).
- 5.7 No noise modelling has been undertaken to determine the potential extent injury to fish could arise from the use of a sub-bottom profiler. For the purposes of this assessment the potential impacts on fish from the sub-bottom profiler is based on the results from modelling undertaken for the seismic airguns (See Para. 5.4).

Noise modelling multi-beam echosounder

- 5.8 Results from the modelling indicate the extent at which the onset of a Permanent Threshold Shift (PTS) or disturbance could occur from the multi-bean echosounder during the proposed survey on marine mammals. The modelling indicates that there is a risk of PTS to harbour porpoise from the multi-beam echosounder within 224 m of the sound source, based on the SPL 0-p metric (Table 2) (ENI 2023).
- 5.9 Modelling undertaken to assess behavioural impacts indicate behavioural response out to 1.1 km (It is not stated what threshold has been used to assess the disturbance range). On this basis there is potential of behavioural effects, within an area of 3.8 km² (Table 2).
- 5.10 No noise modelling has been undertaken to determine the potential extent injury to fish could arise from the use of a multi-beam echosounder. For the purposes of this assessment the potential impacts on fish from the multi-beam echosounder is based on the results from modelling undertaken for the seismic airguns (See Para. 5.4).

	PTS		Strong Disturbance		Mild Disturbance	
Survey	Distance (m)	Area (km²)	Distance (km)	Area (km²)	Distance (km)	Area (km²)
Seismic survey (cumulative SEL)	65	0.01	1.5	7.10	31	3,11
Sub-bottom profiler (SPL 0-p)	346	0.38	1.2	4.50	1.2	4.50
Multi-beam echosounder (SPL 0-p)	224	0.16	1.1	3.80	1.1	3.80

Table 2: Predicted extent of potential auditory injury (PTS) and disturbance from the proposed survey (Source ENI 2023).

6 EFFECTIVE DETERRENT RADIUS / RANGE

- 6.1 The Effective Deterrent Radius / Range (EDR) has been proposed by the Statutory Nature Conservation Bodies (SNCBs) as a means to measure potential impacts on harbour porpoise within the SAC (JNCC 2017d,e; 2020). The EDR is an empirically derived generic distance within which deterrence, i.e. displacement, of harbour porpoise is predicted to occur. The EDR are based on published studies that have monitored the effects on harbour porpoise from various activities and reflects the overall loss of habitat if all animals vacate the area (e.g. Defra 2015). It is an area of displacement as opposed to disturbance, which may be greater.
- 6.2 The published precautionary EDR are presented in Table 3 (JNCC 2020). Relevant to this assessment are the 12 km EDR for the seismic survey and a 5 km EDR for the sub-bottom profiler and multi-beam echosounder.

Activity	Effective Deterrent Range (km)
Monopile	26
Unexploded Ordnance	26
Pin-pile ¹	15
Monopile with noise abatement	15
Conductor piling	15
Seismic survey	12
High Resolution Geophysical Surveys	5

Table 3: Precautionary Effective Deterrent Ranges (EDR) (Source: JNCC 2020).

¹ Pin-piles are 'smaller diameter piles that secure jacket structures' although there is no definition on what diameter a pin-pile should be in published guidance (JNCC 2020).

6.3 The SNCBs recognise that future data may require the suitability of the EDR to be reconsidered if it is found to be inappropriate (JNCC 2020).

7 CONSERVATION OBJECTIVES

- 7.1 Conservation Objectives constitute a necessary reference for identifying site-based conservation measures and for carrying out HRAs of the implications of plans or projects (JNCC and NE 2019). They outline the desired state for any European site, in terms of the features for which it has been designated. If these features are being managed in a way which maintains their nature conservation value, they are assessed as being in a 'favourable condition'. An adverse effect on the integrity of a site is likely to be one which prevents the site from making the same contribution to favourable conservation status for the relevant feature as it did at the time of its designation (English Nature 1997).
- 7.2 The purpose of an Appropriate Assessment is to determine whether a plan or project adversely affects a site's integrity. The critical consideration in relation to site integrity is whether the plan or project affecting a site, either individually or in-combination, affects the site's ability to achieve its conservation objectives and favourable conservation status.

Southern North Sea SAC

- 7.3 The Southern North Sea SAC was designated as a SAC in 2019. The site covers an area of 36,951 km² and is designated for harbour porpoise.
- 7.4 Harbour porpoise are also protected throughout European waters under the provisions of Annex IV and Article 12 of the Habitats Directive, which are outwith the scope of this assessment. Harbour porpoise in UK waters are considered part of a wider European population and the mobile nature of this species means that the concept of a 'site population' is not thought to be appropriate for this species. Site based conservation measures therefore aim to complement wider ranging measures that are in place for the harbour porpoise (JNCC and NE 2019).
- 7.5 The Conservation Objectives for harbour porpoise are designed to ensure that human activities do not, in the context of maintaining site integrity:
 - kill, or injure harbour porpoise (directly or indirectly),
 - prevent their use of significant parts of the site (disturbance / displacement),
 - significantly damage relevant habitats, or
 - significantly reduce the availability of prey.

Southern North Sea SAC Conservation Objectives:

To ensure that the integrity of the site is maintained and that it makes the best possible contribution to maintaining Favourable Conservation Status for Harbour Porpoise in UK waters.

In the context of natural change, this will be achieved by ensuring that:

- 1. Harbour porpoise is a viable component of the site,
- 2. There is no significant disturbance of the species, and
- 3. The condition of supporting habitats and processes, and the availability of prey is maintained.

Source: JNCC and NE 2019

- 7.6 Harbour porpoises are considered to be a 'viable component' of the site if they are able to survive and live successfully within it. The first Conservation Objective aims to minimise the risk from activities that cause unacceptable levels of impact on harbour porpoise using the site, specifically those that could impact on the Favourable Conservation Status of harbour porpoise (JNCC and NE 2016, 2019).
- 7.7 The 'integrity of the site' is not defined in the Conservation Objectives. However, EU and UK Government guidance defines the integrity of a site as "the coherence of the site's ecological structure and function, across its whole area, or the habitats, complex of habitats and/or populations of species for which the site is or will be classified" (EC 2000, Defra 2012). Therefore, the integrity of the site applies to the whole of the site and it is the potential impacts across the whole of the site that are required to be appropriately assessed. Pressures that would affect site integrity include:
 - killing or injuring harbour porpoise (directly or indirectly),
 - preventing their use of significant parts of the site (disturbance / displacement),
 - significantly damaging relevant habitats,
 - significantly reducing the availability of prey. (JNCC and NE 2019).
- 7.8 The second Conservation Objective states that there should be '...no significant disturbance of the species' and that 'Disturbance is considered significant if it leads to the exclusion of harbour porpoise from a significant portion of the site' (JNCC and NE 2019).

- 7.9 *Supporting habitats and processes'* relate to the seabed and water column along with the harbour porpoise prey.
- 7.10 JNCC advise that it is not appropriate to use the site population estimates in any assessments of effects of plans or projects (i.e. Habitats Regulation Assessments), as it is necessary to take into consideration population estimates at the Management Unit level to account for daily and seasonal movements of the animals (JNCC 2017d; JNCC and NE 2019).
- 7.11 There are no formal thresholds at which impacts on site integrity are considered to be adverse. However, a threshold of 1.7% of the relevant harbour porpoise population above which a population decline is inevitable has been agreed with Parties to the Agreement on the Conservation of Small Cetaceans of the Baltic and North Seas (ASCOBANS), with an intermediate precautionary objective of reducing the impact to less than 1% of the population (Defra 2003, ASCOBANS 2015). This threshold relates to impacts from fisheries by-catch on harbour porpoise where the impact on the harbour porpoise is permanent, i.e. up to 1.7% of the population may be caught as by-catch before a population decline is inevitable. An equivalent level of impact from disturbance, which is temporary and non-lethal, on a population will have a lower level of impact on the population compared to that from a fisheries by-catch.
- 7.12 The lack of agreed population thresholds either at the Management Unit level or site level, below which evidence demonstrates there would not be an adverse effect, does not prevent objective judgements to be made on site integrity.
- 7.13 Draft thresholds to assess and manage the effects of noise on site integrity have been proposed by the JNCC and NE (JNCC 2017d,e; JNCC and NE 2019, JNCC 2020). The proposed approach is not based on a population level impact but is instead based on a temporal and spatial level where a proportion of the area within the SAC may be affected over a period of time.
- 7.14 The JNCC and NE advice is that 'noise disturbance within the site should not exclude harbour porpoise from more than 20% of the site on any given day. Over a season, the advice is that an average loss of access to more than 10% of the SAC should be considered significant, recognising that within the SAC the abundance of harbour porpoise per unit habitat is generally higher than the equivalent sized habitat in the rest of the relevant Management Unit. Management of temporary habitat 'loss' to below defined area/time thresholds is therefore designed to ensure that it continues to contribute in the best possible way to the maintenance of the species at FCS.' (JNCC 2020).
- 7.15 The potential extent of noise causing disturbance that would meet these proposed thresholds and therefore impact on the integrity of the site are presented in Table 4. The results indicate that should the impact occur wholly inside the SAC that, within the 'summer' area a sound source

April - September 'winter' area

October - March

alone or in-combination causing disturbance for one day over an area of 7,390 km² would risk impacting site integrity. This is equivalent to a circular radius of noise out to 41.5 km. To exceed the threshold for the 'winter' area, noise in any one day should not extend over an area of more than 2,537 km²; equivalent to a circular radius of 28.4 km.

7.16 Over the course of a season the total extent of potential disturbance on average per day should, in the 'summer' area, not extend over an area of more than 3,695 km²; equivalent to a radius of noise of 29.3 km and in the 'winter' area should not extend over an area of more than 1,269 km², equivalent to a radius of 20.1 km.

		1 day th	reshold	Seasonal threshold	
Site	Area (km²)	20% of area (km²)	Distance to threshold (km)	10% of area (km²)	Distance to threshold (km)
Southern North Sea SAC	36,951	7,390	48.5	3,695	34.3
'summer' area	27,028	5,406	41.5	2,701	29.3

Table 4: Estimated extent sound levels capable of causing displacement disturbance occur in order to impact on site integrity.

The 'Distance to threshold' presumes sound propagation is circular in shape, i.e. the distance is the equivalent to a radius of circular noise.

28.4

1,270

20.1

2,539

12,696

- 7.17 Unlike the daily threshold, the area of the SAC that can be affected over the course of a season is an average over the season. The seasonal average is calculated by summing the proportion of the site impacted (for the relevant season) over the number of days the impact will occur and then averaging across the total number of days within that season, i.e. 183 days in the summer period and 182 days in the winter period. This provides a seasonal average spatial effect.
- 7.18 This assessment is based on both the potential impact on the North Sea Management Unit population using both the ASCOBANS thresholds and the proposed SNCB threshold approach.
- 7.19 In order to undertake any meaningful assessment using the threshold approach accurate information on the timing, duration and extent of activities being undertaken is required. Where this information is lacking or where speculative 'worst-case' scenarios are used there is little or no confidence that the results will bear any resemblance to the true extent of impact within the SAC on any single day or across the course of a season. The threshold approach proposed by the SNCBs has not been agreed with the competent authorities. However, the thresholds have been noted within the assessment as a high-level management tool to limit the spatial distribution

of noise from offshore activities within a large offshore SAC, such as the Southern North Sea SAC.

7.20 The HRA has been carried out in light of best scientific knowledge with reference to the Conservation Objectives of the SAC and the potential impacts on the integrity of the site (EC 2010).

North Norfolk Sandbanks and Saturn Reef SAC Conservation Objectives

7.21 The following Conservation Objectives have been produced by the JNCC for North Norfolk Sandbanks and Saturn Reef SAC (JNCC 2017f).

North Norfolk Sandbanks and Saturn Reef SAC Conservation Objectives:

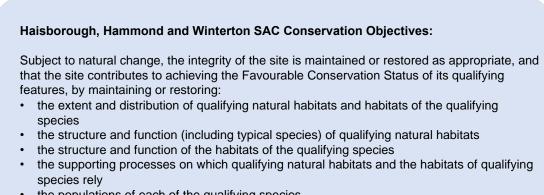
For the features to be in favourable condition thus ensuring the integrity of the site in the long term and contribution to Favourable Conservation Status of Annex I Sandbanks which are slightly covered by sea water all of the time and Annex I reefs. This contribution would be achieved by maintaining or restoring, subject to natural change:

- The extent and distribution of the qualifying habitats in the site;
- The structure and function of the qualifying habitats in the site; and
- The supporting processes on which the qualifying habitats rely.
- 7.22 Supplementary advice on the Conservation Objectives of the site relating to Annex 1 sandbanks slightly covered by seawater all the time states that:
- 7.23 A restore objective is advised for extent and distribution of the sandbank feature. This objective is based on expert judgment; specifically, our understanding of the feature's sensitivity to pressures which can be exerted by ongoing activities i.e. those associated with the oil and gas industry and cabling. Our confidence in this objective would be improved with longer-term monitoring and access to better information on the activities taking place within the site. Activities must look to minimise, as far as is practicable, changes in substratum and the biological assemblages within the site to minimise further impact on feature extent and distribution (JNCC 2017g).
- 7.24 The JNCC consider the entire site to represent an integrated sandbank system, with the qualifying feature occupying the entire site (JNCC 2017g).

- 7.25 Supplementary advice on the Conservation Objectives of the site relating to Annex 1 Reef *Sabellaria spinulosa* biogenic reef states that:
- 7.26 JNCC understands that the site has been subjected to activities that have resulted in a change to the extent and distribution of the feature within the site. Installation and/or removal of infrastructure may have a continuing effect on extent and distribution of the biogenic reef within the site. As such, JNCC advise a restore objective which is based on expert judgment; specifically, our understanding of the feature's sensitivity to pressures which can be exerted by ongoing activities i.e. those associated with the oil and gas industry and demersal fishing. Our confidence in this objective would be improved with longer-term monitoring and access to better information on the activities taking place within the site. Activities must look to minimise, as far as is practicable, damaging the established i.e. high confidence reef within the site. (JNCC 2017g).

Haisborough, Hammond and Winterton SAC Conservation Objectives

7.27 The following Conservation Objectives have been produced by the JNCC for Haisborough, Hammond and Winterton SAC (NE 2023).



the populations of each of the qualifying species
the distribution of qualifying species within the site

- Source NE 2023
- 7.28 Supplementary advice on the Conservation Objectives of the site relating to Annex 1 sandbanks slightly covered by seawater all the time states that the target is to restore the total extent and spatial distribution of subtidal sandbanks to ensure no loss of integrity, while allowing for natural change and succession. The target has been set using expert judgement based on knowledge of the sensitivity of the feature to activities that are occurring / have occurred on the site (NE 2023).

7.29 Supplementary advice on the Conservation Objectives of the site relating to Annex 1 Reef – Sabellaria spinulosa biogenic reef states that the target is to restore the total extent and spatial distribution and types of reef (and each of its subfeatures). The target has been set using expert judgement based on knowledge of the sensitivity of the feature to activities that are occurring / have occurred on the site (NE 2023).

8 IN-COMBINATION IMPACTS

- 8.1 Under the Habitats Regulations, it is necessary to consider the in-combination effects of plans or projects on European Sites. These refer to effects, which may or may not interact with each other, but which could affect the same receptor or interest feature (i.e. a habitat or species for which a European site is designated).
- 8.2 The in-combination assessment includes plans or projects that are:
 - Under construction,
 - Permitted application(s), but not yet implemented,
 - Submitted application(s), not yet determined,
 - Projects identified in the relevant Development Plan (and emerging Development Plans),
 - Sites identified in other policy documents, as development reasonably likely to come forward.
- 8.3 Potential in-combination impacts relating to noise within the Southern North Sea SAC are presented for each sector in further detail below.

Renewable energy activity

- 8.4 A source of potentially significant in-combination underwater noise impact is from pile driving activity occurring during the construction of offshore renewable developments, particularly offshore wind farms.
- 8.5 There are 24 UK offshore wind farms that are either operating or applications have been submitted and that lie wholly within the Southern North Sea SAC or are within 26 km of the boundary. (This is identified by the JNCC as an area that harbour porpoises may be displaced from by noise arising from pile-driving activities (JNCC 2017d, JNCC 2020)). A further six wind farms are currently in pre-application phase. (Table 5).
- 8.6 During the period of the proposed survey the following wind farm related activities could be undertaken that could cause an in-combination impact:
 - Dogger Bank A offshore wind farm could be installing turbine foundations and therefore carrying out pile-driving.
 - Dogger Bank B could commence pile-driving in August 2023 (Gov 2023). This is after the completion of the proposed Hewett survey and therefore not cause a daily in-combination impact but could cause an in-combination impact based on a seasonal threshold assessment.

8.7 All other wind farms are either operating, consented but not started offshore construction or have submitted applications and are awaiting determination and no other activities have been identified as having potential for causing an in-combination impact.

Wind farm	Status				
Round 1					
Scroby Sands	Operating				
Round 2/2.5					
Dudgeon	Operating				
Galloper	Operating				
Greater Gabbard	Operating				
Gunfleet Sands II	Operating				
Humber Gateway	Operating				
Thanet	Operating				
Triton Knoll	Operating				
Westermost Rough	Operating				
Round 3					
Dogger Bank A	Offshore construction started				
Dogger Bank B	Onshore construction started				
Dogger Bank C	Onshore construction started				
Sofia	Consented				
East Anglia One	Operating				
East Anglia One North	Consented				
East Anglia Two	Consented				
East Anglia Three	Consented				
Hornsea Project One	Operating				
Hornsea Project Two	Offshore construction started				
Hornsea Project Three	Consented				
Hornsea Project Four	Application submitted				
Norfolk Vanguard	Consented				
Norfolk Boreas	Consented				
'Round 3+'					
Dogger Bank D	Pre-application				
Extension Projects					
Dudgeon and Sheringham Shoal Extensions	Application submitted				
Five Estuaries	Pre-application				
North Falls	Pre-application				
Round 4					
Dogger Bank South: West	Pre-application				
Dogger Bank South: East	Pre-application				
Outer Dowsing	Pre-application				

Table 5: Offshore wind farms located within 26 km of the Southern North Sea SAC.

Cable laying activity

- 8.8 The NeuConnect Project includes the installation, operation and maintenance of a 1400 MW electricity interconnector between the electricity networks of Great Britain (GB) and Germany. Two High-Voltage Direct Current submarine cables will be installed in a single cable bundle, which will also contain a fibre optic control and communication cable.
- 8.9 The proposed works include the use of a sub-bottom profiler and has therefore been identified in the Southern North Sea Noise Register (Gov 2023). The information to inform the HRA does not include any reference to noise impacts within the SAC from a sub-bottom profiler (NeuConnect 2021). Furthermore, the HRA undertaken requires within it a licence condition that the sub bottom profiler survey work will not be carried out in the Southern North Sea SAC during the wintering period between the months of 1 October to 31 March inclusive (MMO 2021). No such condition has been included for impacts in the summer period between April and September. There is no evidence within the HRA documentation that there will be any use of a sub-bottom profiler within the summer area of the Southern North Sea SAC during the summer period. Consequently, it is concluded that there will be no in-combination impact resulting from activities associated with the NeuConnect Project.

Aggregate extraction and dredging activity

- 8.10 Existing localised aggregate dredging occurs primarily in the southern half of the SAC, along the east coast. In 2019 there were 29 aggregate production areas and five Exploration and Option areas covering an area of 579.2 km². Five of the aggregate areas occur in the 'summer' area of SAC covering 77.7 km² and the rest occur in the 'winter' area of the SAC and cover an area 533.8 km², with some sites occurring in both the 'winter' and 'summer' areas.
- 8.11 Studies have indicated that harbour porpoise may be displaced by dredging operations within 600 m of the activities (Diederichs *et al.* 2010). Noise modelling previously undertaken for aggregate assessments have predicted significant levels of avoidance at ranges of 500 m from suction dredging (Parvin *et al* 2008 (referenced in Hanson Aggregates Marine Ltd 2013)).
- 8.12 On a precautionary assumption that there is a level of behavioural displacement out to 600 m, there is potential for an area of 1.13 km² to be affected at each active dredging location. There are currently three aggregate production areas in the 'summer' area and 26 in the 'winter' area. Although the level of dredging activity within each of the active licence areas is unknown, as a worst-case scenario, with dredging occurring within each dredging area, porpoise may be displaced from an area of 3.39 km² in the 'summer' area and 29.38 km² in the 'winter' area.

Therefore, a very small proportion (0.01% of the summer area and 0.2% of the summer area) of the SAC may be impacted by noise arising from dredging activities.

Oil and gas activity

8.13 There is a long history of oil and gas activities within the boundaries of the Southern North Sea SAC. Since 1965, when the first well was spudded (first drilled), there has been extensive oil and gas development with a total of 117 installations installed within the SAC. The vast majority (94%) of all the installations within the boundary of SAC are located in the 'summer' area of the site (Figure 2) (OGA NDR 2020).

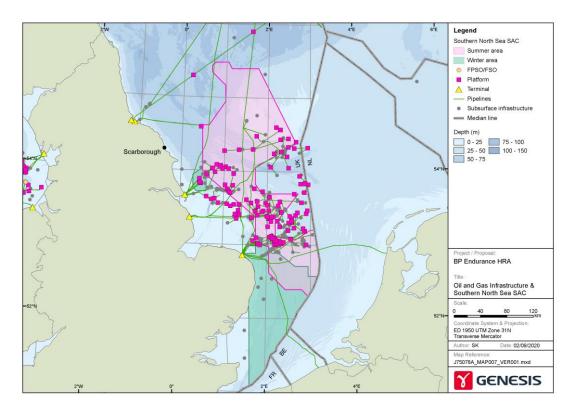


Figure 2: Existing oil and gas infrastructure within the Southern North Sea SAC.

- 8.14 Seismic surveys have regularly been undertaken within the SAC over the last 50 years, with a total of 23 2D or 3D seismic surveys carried out within the SAC over a ten year period up to 2017. The majority of surveys during this period took place in the northern half of the SAC, where the most recent oil and gas activity has occurred.
- 8.15 OPRED are aware of planned oil and gas related activities within the SAC during the period the proposed survey will be undertaken. These include:

- Crosgan drilling appraisal well,
- Endurance Field Bunter Outcrop survey,
- Somerville and Anning Marine Survey
- Murdoch KM and NW Bell ZX Survey,
- Johnston site survey,
- Q43 Lodestone West 2023- multi-client regional survey,

Crosgan appraisal well

- 8.16 One-Dyas submitted an application (GS/1499/0) to carry out a marine survey on 26 January 2023. The application is for the drilling of an appraisal well with the earliest start date of 1 February 2023 and latest end date 31 December 2023 (ONE-Dyas 2023a).
- 8.17 The Crosgan well is an appraisal well which will be drilled over a period of 75 days. The well is planned to be drilled in a maximum of five sections after the 30" conductor has been installed. Once the 30" section is drilled a 30" conductor will be pilled in place to a depth of run at ±70 m (230 ft) measured depth and cemented in place. Piling of the conductor will be undertaken using a hammer and is expected to last up to eight hours (ONE-Dyas 2023b).
- 8.18 In addition to the above drilling activity, a Vertical Seismic Profile (VSP) survey will be undertaken to acquire data on the well, which will involve the use of a seismic array from the jack-up rig into the wellbore. The VSP operation is expected to take no more than 24 hours to complete and will involve a four-gun array. The total time of the VSP operations, including deployment of equipment, is one day. (ONE-Dyas 2023b).
- 8.19 An HRA has been undertaken for this application (OPRED 2023a)

Endurance Field Bunter Outcrop Survey

- 8.20 BP have submitted an application to undertake seismic survey at the Endurance reservoir site (Licence application number GS/1500) (BP 2023a,b). The purpose of the survey is to acquire 3D imaging of the Endurance structure in support of the Northern Endurance Partnership carbon capture, utilisation and storage project. The survey will acquire data that could not be acquired during a previous seismic survey of the area (GS/1332) undertaken in 2022.
- 8.21 The proposed survey area will cover an area of approximately 10 km² and will intersect with UKCS blocks 43/27 and 43/28. The survey area lies wholly within the Southern North Sea SAC The survey greater working area is approximately 233 km² in area and intersects with UKCS blocks 43/22, 43/23, 43/27 and 43/28.

- 8.22 The proposed activities are to be undertaken over a period of 20 days from 23 March 2023. However, licence allows for activities to be undertaken up to 31 May 2023. Consequently, there is potential for both daily and seasonal in-combination impacts.
- 8.23 An HRA has been undertaken for this application (OPRED 2023b).

Sommerville and Anning Marine Survey

- 8.24 Hartshead Resources Limited have applied to undertake a marine survey to check for potential obstructions and debris at proposed jack-up rig locations within the Somerville and Anning fields. At each field, the survey will be undertaken over an area of 1 km², with an option to infill along the tie-in line between the two locations. The survey is located in UKCS Block 49/17, with the greater working area extending into Blocks 49/11, 49/12, 49/16 and 49/17; an area of 13.5 km by 8 km (HRL 2023b)
- 8.25 The survey entails the use of a 2D High Resolution (2DHR) seismic airgun and a sub bottom profiler. Along with a multi beam echo-sounder, sidescan sonar.
- 8.26 The operations are scheduled to commence on 10th April 2023, at the earliest, and will last for up to 10 days. To account for potential scheduling, operational and weather delays, the marine survey consent has been requested until 31st May 2023 (HRL 2023a).
- 8.27 In addition to undertaking seismic geophysical survey a total of 27 grab samples may be obtained within the North Norfolk Sandbanks and Saturn Reef SAC.
- 8.28 An HRA has been undertaken for this application (OPRED 2023c).

NW Bell ZX and Murdoch KM Survey

- 8.29 Harbour Energy propose to conduct a geophysical site survey at NW Bell ZX and Murdoch KM in Blocks 49/22 and 49/23 (NW Bell) and Blocks 44/22 and 44/23 (Murdoch KM) (Harbour Energy 2023a). The NW Bell ZX lies within the Southern North Sea SAC and the Murdoch KM lies 5.9 km outwith the SAC. Consequently, only activities associated with the NW Bell ZX could impact on the Southern North Sea SAC.
- 8.30 The proposed survey activities will comprise of Sub-bottom Profiling, Multibeam Echosounder, Side Scan Sonar, Echo-sounder Survey and passive magnetometer. The purpose of the planned geophysical survey is to gather data on the seabed bathymetry and conduct debris clearance at NW Bell ZX and Murdoch KM (Harbour Energy 2023a).
- 8.31 The proposed activities were to be undertaken over a period of two days from 9 March 2023. However, licence allows for activities to be undertaken up to 31 May 2023. Consequently, there is potential for both daily and seasonal in-combination impacts from activities at NW Bell ZX.

Johnston Survey

- 8.32 Harbour Energy propose to conduct a site survey at the Johnston field located in Block 43/27 (Harbour Energy 2023b). The survey will be across two locations, Johnston E&A well area and Johnston J4 and J5 wells area, within Block 43/27.
- 8.33 The survey activities will comprise of a 2D Ultra High Resolution Seismic Survey, Sub-bottom Profiling, Multibeam Echo Sounder, Side Scan Sonar and Echo Sounder Survey. The purpose of the planned geophysical survey is to gather data on the seabed and environmental conditions of the Johnston field, and the mapping of shallow hazards (Harbour Energy 2023b).
- 8.34 The proposed activities were to be undertaken over a period of two days from 15 March 2023.However, licence allows for activities to be undertaken up to 31 May 2023. Consequently, there is potential for both daily and seasonal in-combination impacts.

Q43 Lodestone West 2023 - multi-client regional survey

- 8.35 CGG have submitted an application to undertake a regional multi-client three-dimensional geological survey at the Lodestone survey area within the United Kingdom Continental Shelf (UKCS) Quadrants 42, 43 and 44 in the southern North Sea and overlaps the Southern North Sea SAC (CGG 2023).
- 8.36 The proposed survey operations will be undertaken using a single source (and recording) vessel and are planned to take place between June and December 2023. The survey is expected to take up to 114 days to complete during which airguns will be active/fired on 71 days.
- 8.37 There is no potential for an in-combination daily impact. There is potential for in-combination seasonal impact. However, no information is presented within the application suitable to undertake an in-combination assessment. There is limited noise modelling and no assessment using the SNCB threshold approach. Consequently, at this stage it is not possible to include the potential seasonal in-combination impacts from this survey within this assessment.
- 8.38 The proposed survey will be subject to an assessment under the Habitats regulations prior to any consent decision.

Shipping

8.39 Impacts from shipping on harbour porpoise within the SAC have been identified as arising from shipping noise and collision impacts. Shipping noise is the predominant anthropogenic source of noise within the marine environment and is reported to have a negative effect on harbour porpoise within the SAC when vessel traffic exceeds 80 vessels per day (JNCC 2017c). Shipping has been on-going in the southern North Sea for many hundreds of years and the area is

important for shipping, with relatively high numbers of vessels occurring within it. Based on vessel track lines, in 2015 a total of 269,018 vessels track lines were recorded transiting across the SAC; an average of 737 vessels per day (MMO 2017a).

8.40 The level of vessel activity across the 'summer' and 'winter' areas of the SAC differs. There is relatively widespread vessel activity in low densities across the 'summer' area, with 76% of the quadrants having less than seven vessels per week and 17% having less than one vessel per week. Compared with the 'winter' area of the SAC where 14% of the quadrants had, on average, less than seven vessels per week and only 1% had less than one vessel per week. In contrast 11% of the 'winter' area had more than 70 vessels per week compared with none in the 'summer' area. The areas with relatively higher levels of shipping (>24 vessels per day), occur over 4% of the 'winter' area. Therefore, the 'winter' area has relatively localised, higher density, areas of vessel traffic compared with the 'summer' area that has widespread but low density vessel traffic.

Fishing activity

- 8.41 Fishing occurs widely across the southern North Sea and has also been on-going in the area for many hundreds of years. The majority of current fish landings are obtained from areas adjacent to the SAC but there is widespread fishing activity in the southern half and north-eastern edge of the SAC and relatively moderate to high levels of fishing activity along the western edge of the central part of the SAC (MMO 2017b).
- 8.42 There is a high risk of an impact from bycatch associated with the fishing industry to harbour porpoise across the North Sea, i.e. there is good evidence of a significant impact. There is a medium risk of an impact from removal of prey (JNCC and NE 2019).
- 8.43 The bycatch of harbour porpoise in fishing gear is reported to be one of the most significant anthropogenic pressures impacting on the harbour porpoise population (JNCC and NE 2019). It is estimated that between 1,235 and 1,990 harbour porpoise die each year in the North Sea due to bycatch, predominantly in gill nets (2017a 2016, Mitchell *et al.* 2018, OSPAR 2017). This is approximately 0.6% of the North Sea Management Unit population.

In-combination conclusion

- 8.44 Following consideration of all known developments that could cause a likely significant effect, OPRED considers that there are plans or projects likely to cause an in-combination likely significant effect. The activities likely to cause an in-combination impact considered within this HRA are:
 - Construction pile-driving at Dogger Bank A offshore wind farm,

- Construction pile-driving at Dogger Bank B offshore wind farm,
- Crosgan Appraisal Well,
- Endurance Field Bunter Outcrop survey,
- Somerville and Anning Marine Survey
- Johnston site geophysical survey,
- NW Bell ZX and Murdoch KM geophysical survey,
- Q43 Lodestone West 2023- multi-client regional survey,
- 8.45 On-going routine activities such as shipping, that could contribute to impacts on qualifying species, will also be being undertaken for the duration of the proposed surveys.

9 LIKELY SIGNIFICANT EFFECTS TEST

- 9.1 Regulation 5 of the 2001 Regulations requires the Competent Authority to consider whether a development will have a likely significant effect on a European site, either alone or in combination with other plans or projects. A likely significant effect is, in this context, any effect that may be reasonably predicted as a consequence of a plan or project that may affect the Conservation Objectives of the features for which the site was designated but excluding trivial or inconsequential effects. An Appropriate Assessment is required if a plan or project is likely to have a significant effect on a European site, either alone or in combination with other plans or projects. A judgement of likely significant effect in no way pre-supposes a judgement of adverse effect on site integrity.
- 9.2 There are no recognised criteria as to what can be considered to be trivial or inconsequential impacts. Where predicted impacts are relatively very small compared to either the population of the management unit or the area of the site or the duration of the impact, it was determined that the impact would not cause a likely significant effect.
- 9.3 This section addresses this first step of the HRA, for which OPRED has considered the potential impacts of the survey both alone and in combination with other plans and projects on each of the interest features of the relevant European sites to determine whether or not there will be a likely significant effect.

Harbour porpoise

- 9.4 Harbour porpoise are a qualifying species for the Southern North Sea SAC.
- 9.5 Within the Southern North Sea SAC harbour porpoise are known to occur throughout the site, with particular concentrations in the northern 'summer' area over which the proposed surveys overlap. Noise modelling undertaken indicates that there is potential for auditory injury to occur within 65 m of the sound source and 'mild' disturbance or displacement out to 31 km (Table 2).
- 9.6 Based on the predicted extent of potential impacts, it is concluded that there is potential for a likely significant effect on harbour porpoise from the proposed survey within or adjacent to the Southern North Sea SAC; the potential impacts on harbour porpoise are therefore considered further in the Appropriate Assessment.

Sandbanks which are slightly covered by sea water all the time and Reef

9.7 The total area of seabed predicted to be impacted by the temporary location of ocean bottom nodes is 165 m²; at each of the four platforms and along with the connecting cables a total area

of 500 m² of seabed could be impacted at each platform (ENI 2023). Two platforms are located within the Haisborough, Hammond and Winterton SAC and therefore impacting 1,000 m² of seabed. The placement of ocean bottom nodes will cause a temporary impact on 0.07% of the SAC sandbank habitat.

- 9.8 None of the four platforms subject to this survey are located within the North Norfolk Sandbanks and Saturn Reef SAC and therefore there will be no physical impact on the habitat within the site.
- 9.9 Based on the predicted extent and temporary nature of potential impacts, it is concluded that there is no potential for a likely significant effect on qualifying features in either the Haisborough, Hammond and Winterton SAC or the North Norfolk Sandbanks and Saturn Reef SAC from the proposed survey and therefore no further assessment is required.

Likely significant effects test - conclusions

- 9.10 Based on the information presented within the application relating to the proposed activities and the advice received during consultation, it is concluded that it is not possible to exclude a likely significant effect on the following designated sites and qualifying species:
 - Southern North Sea SAC: Harbour porpoise.
- 9.11 For all other designated sites and associated qualifying habitats or species it is concluded that there will not be a likely significant effect from the proposed surveys either alone or in-combination with other plans or projects.

10 APPROPRIATE ASSESSMENT

- 10.1 An Appropriate Assessment is triggered when the competent authority, in this case the Secretary of State, determines that a plan or project is likely to have a significant effect on a European site. Guidance issued by the European Commission states that the purpose of an Appropriate Assessment is to determine whether adverse effects on the integrity of the site can be ruled out as a result of the plan or project, either alone or in-combination with other plans and projects, in view of the site's conservation objectives (EC 2000).
- 10.2 The following sections assess whether there will be an adverse effect on any of the European sites identified as having qualifying species for which no likely significant effect could not be ruled out from the project alone and in-combination.
- 10.3 A dual approach based on outputs from noise modelling where available and supported by the use of an EDR has been used in order to determine whether an adverse effect on the integrity of the Southern North Sea SAC will occur.
- 10.4 The assessment of the potential impacts from the survey is based on the results from noise modelling undertaken by the applicant. This approach takes into account project specific factors that can affect the level of sound produced and its propagation within the water column. From this it is possible to estimate the number of harbour porpoise that may be affected and the overall duration of the potential impacts. Based on the study published by ASCOBANS (2015) an annual reduction in the population of 1.7% could cause a population level decline (Para. 7.11). However, a similar level of impact from disturbance is predicted to not cause a population level of decline.
- 10.5 A second approach to the assessment has also been undertaken based on recommendations by the JNCC. This approach is based on the use of a generic EDR for noise producing activities irrespective of their location and source level noise. Following published evidence and JNCC guidance, for the purposes of this assessment a 12 km EDR has been used for the seismic survey and 5 km for the sub-bottom profiler. The extent and duration of the survey is then measured against thresholds above which an adverse effect on site integrity could arise, as described in Section 6.
- 10.6 There are three sources of noise arising from the proposed survey that could impact on harbour porpoise. For the purposes of this assessment the worst-case scenario has been used. That is the noise source predicted to have the largest area of impact based on the noise modelling results is used for assessment (See Table 2).

Southern North Sea SAC (Harbour porpoise)

Physical Injury

- 10.7 Noise modelling undertaken for the survey indicates that noise arising from the sub-bottom profiler has potential to cause the largest area of impact. Based on the 0-p SPL threshold, there is potential for sound levels to cause the onset of PTS to harbour porpoise out to 346 m (ENI 2023).
- 10.8 The peak harbour porpoise density across the SAC is estimated to be >3 per km² (Heinänen and Skov 2015). Based on this peak density and the worst-case scenario of PTS occurring out to 346 m of the survey, less than one harbour porpoise could be affected at the start of the seismic survey.
- 10.9 The North Sea Management Unit harbour porpoise population is 346,601 individuals and therefore the worst-case scenario of one harbour porpoise being impacted is <0.0001% of the Management Unit population.
- 10.10 The estimated area of potential impact from PTS is within 500 m of the sound source. Harbour porpoise will avoid the area of potential injury and move away from the survey vessel as it approaches. Consequently, apart from when the operations initially commence, there is a very low risk of physical injury to any harbour porpoise.

Disturbance

- 10.11 Results from the noise modelling indicate that the largest area of potential disturbance could arise from the use of seismic airguns with an estimated radius of between 1.5 km and 31 km, depending on the threshold used (Table 2). Assuming a circular area of impact, disturbance could occur across an area of between 7.1 km² and 3,109 km². Assuming that disturbance occurs entirely within the SAC, then between 0.03% and 11.5% of the summer area of the SAC could be affected by the proposed seismic survey at any one time.
- 10.12 Based on a peak site density of 3.0 ind./km² between 21 and 9,327 harbour porpoise could be either significantly or mildly disturbed by the survey. This is equivalent to between 0.002% and 2.69% of the North Sea Management Unit harbour porpoise population being disturbed.
- 10.13 The potential area of disturbance caused by noise arising from either the sub-bottom profiler or multi-beam echosounder are estimated to be between 1.1 km and 1.2 km and therefore considerably smaller than that predicted from the airgun.
- 10.14 A survey vessel will transit across an area and over the duration of a survey the total number of harbour porpoises disturbed will be greater. The applicant has confirmed that the survey vessel will be travelling at 4.0 (7.4 km/h) (ENI 2023). As the vessel undertakes a survey, disturbance in

any area will last less than two hours in any one location. The disturbance effects are therefore transient and once the vessel has moved away from an area there is, in effect, no disturbance on those porpoises previously impacted.

10.15 Studies undertaken in the Danish sector of the Central North Sea reported disturbance out to 12 km from a 3,570 cu. in. airgun, although the duration of the disturbance is not reported (Sarnocińska *et al.* 2020). Similar studies undertaken in the Moray Firth using a 470 cu in airgun with source levels estimated to be 242–253 dB re 1 μPa @ 1 m (peak to peak), reported a decrease in the relative densities of harbour porpoises within 10 km of the airgun and an increase in densities at greater distances. However, porpoises continued to occur at sites within the impacted area during the seismic survey and there was a decline in the level of displacement over the ten day period that surveys were undertaken, indicating an increasing level of acclimation during the surveys. Once the surveys had ceased the number of detections returned to baseline levels within a day (Thompson *et al.* 2013, Pirotta *et al.* 2014). Therefore, any displacement effects caused by the proposed survey are predicted to be temporary, with porpoises returning to the area impacted within approximately 24 hrs.

Threshold Approach

- 10.16 The JNCC have advised that the assessment for harbour porpoise within the SAC should be undertaken by the threshold approach, whereby disturbance should not exceed 20% of the SAC 'summer' or 'winter' areas an any one day and on average 10% of an area over the course of a single season (see Section 7).
- 10.17 To calculate the extent of noise within the SAC using the threshold approach the extent of disturbance from a moving sound source over the course of 24 hrs and the season is required. In the absence of any information within the application this assessment is based on the use of a seismic airgun array for the duration of the survey. The EDR for such a survey is 12 km compared with 5 km for the use of a sub-bottom profiler (Table 3). Consequently, the worst-case scenario arises from the use of seismic airguns as opposed to either a sub-bottom profiler or multi-beam echosounder.

Daily Threshold

- 10.18 In order to calculate whether the daily threshold of 20% of the seasonal area is impacted an accurate estimate of the level of activity within the SAC is required.
- 10.19 The applicant has not undertaken an assessment based on the daily EDR threshold and it is not possible from the information presented within the application to calculate a daily area of impact within the SAC.

- 10.20 The applicant has calculated the total area of impact within the summer and winter areas of the SAC. As these areas will be undertaken over a period of days they are not considered to be representative of a daily area of impact required to undertake an assessment for the daily threshold. However, in the absence of any additional information these figures have been used for the purposes of this assessment.
- 10.21 Based on the information presented within the application the maximum area impacted over the duration of the survey is estimated to be 3,219 km², of which 1,237.5 km² is within the summer area of the SAC and 690.2 km² is within the winter area. This is equivalent to 4.6% of the 'summer' area and 5.4% of the winter area (ENI 2023).
- 10.22 The daily threshold will not be exceeded by the proposed seismic survey.

Seasonal Threshold

- 10.23 The proposed earliest start is 20 June 2023, with request for consent up to 31 October 2023. The survey is planned to be undertaken over a total duration of 130 days.
- 10.24 In order to assess the seasonal spatial overlap it is presumed that the survey will be undertaken throughout the summer period from 20 June to 30 September and for the duration of the winter period from 1 October to 31 October. Once started the survey will be undertaken for 24 hrs each day without a break.
- 10.25 Based on the maximum daily impact undertaken over a period of 102 days, the seasonal summer threshold would be 2.56% of the SAC and seasonal winter survey would be 0.92% therefore the seasonal thresholds will not be exceeded (Table 6).

SAC area	Area impacted per day (km²)	Daily Threshold (%)	Estimated duration of impact (days) *	Seasonal Threshold (%)
Seismic Survey				
'summer'	1,237.5	4.6	102	2.56
'winter'	690.2	5.4	31	0.92

Table 6: Estimated extent of seasonal disturbance on harbour porpoise from proposedHewett survey within the SAC.

10.26 There is potential for the prey species of harbour porpoise to be impacted by the proposed surveys. Studies on the impacts to fish from seismic surveys indicate that any disturbance to fish is temporary and localised (Peña *et al.* 2013; Slotte *et al.* 2004; Wardle *et al.* 2001). Should fish be displaced, harbour porpoise will either relocate to areas where prey species are present or

remain until the seismic vessel has moved further away and the fish return to the area. Any potential impacts will be very localised and temporary and any effects will be inconsequential.

Conclusion

- 10.27 Results from noise modelling indicate that less than one harbour porpoise could be at risk of physical injury from noise arising from the proposed use of sub-bottom profiler. Mitigation discussed in Section 12 would reduce the risk to porpoise within 500 m of the sound source.
- 10.28 There is a risk of harbour porpoise being displaced or disturbed by the proposed survey. Based on a range of potential disturbance up to 21 harbour porpoise could be significantly disturbed or displaced at any one time; this is 0.002% of the North Sea Management Unit population and therefore below the predicted level of disturbance that could cause a population level effect. The potential for mild disturbance is significantly greater with an estimated 9,327 harbour porpoise at risk of disturbance. This is 2.69% of North Sea Management Unit population and although greater than disturbance that could cause a population level effect, this impact is based on a mild disturbance threshold predicted to cause a population level effect, this impact is based on a mild disturbance threshold predicted to cause little or no displacement and mild behavioural response. Consequently, the impacts on harbour porpoise are not considered to cause an adverse effect and the disturbance will be of short duration as the vessel transits through the Survey Area. Once the vessel has passed, any changes in behaviour due to disturbance will cease quickly after the vessel has moved away and any porpoises that may have been displaced are predicted to return to the area within 24 hrs.
- 10.29 The results from the threshold approach indicate that up to 4.6% of the 'summer' area and 5.4% of the winter area may be impacted and up to 2.56% and 0.92% of the seasonal thresholds. The daily and seasonal thresholds are not exceeded from the use of seismic airguns. The impacts are smaller for the use of sub-bottom profiler or multi-beam echosounder.
- 10.30 The proposed surveys will not affect the supporting habitats and will have a temporary and localised impact on the supporting prey species, e.g. fish. Once the proposed survey has moved away or ceased there will be no effect on the distribution, abundance and population dynamics of the species.
- 10.31 Based on the best available information and supported by results from noise modelling and the threshold approach, OPRED is satisfied that the proposed survey alone will not have an adverse effect upon the integrity of the Southern North Sea SAC with respect to harbour porpoise.

11 IN-COMBINATION ASSESSMENT

- 11.1 There is potential for in-combination impacts to arise due to noise from other known or planned activities and the proposed seismic survey.
- 11.2 Projects identified as having potential to cause an in-combination impact are listed below. It is anticipated that the work will be undertaken from June through to end of October. Projects listed in italics have completed their activities and therefore do not contribute to the daily impact but do contribute to the seasonal impact.
 - Dogger Bank A offshore wind farm: pile-driving,
 - Dogger Bank B offshore wind farm: pile-driving,
 - Crosgan Appraisal Well,
 - NW Bell ZX and Murdoch KM geophysical site survey,
 - Endurance Field Bunter Outcrop survey,
 - Johnston geophysical site survey,
 - Somerville and Anning Marine Survey,
 - Q43 Lodestone West 2023- multi-client regional survey.

Construction pile-driving at Dogger Bank A and Dogger Bank offshore wind farms

- 11.3 Offshore construction at the Dogger Bank A Offshore wind farm commenced in 2022 and offshore construction at Dogger Bank B will commence in August 2023. Pile driving could occur at both offshore wind farms during 2023. However, there will be no concurrent pile-driving of monopiles across each of the wind farms (DBWF 2022).
- 11.4 For the purposes of this assessment noise modelling undertaken by Dogger Bank Wind Farm for the Dogger Bank A and B offshore wind farms has been used. The modelling is based on the installation of 95 wind turbines at each of the wind farms. Each turbine will have 10 m diameter monopile driven into the seabed using a 4,000 kJ hammer (DBWF 2021).
- 11.5 The results from the modelling indicate that the onset of PTS could occur out to 1,400 m and encompass an area of 4 km². Levels of noise predicted to cause disturbance could occur out to 19 km and cover an area of 890 km² (DBWF 2021).
- 11.6 Based on the results from noise modelling and a peak density of 0.71 ind./km² recorded across the Dogger Bank Zone (Forewind 2014), an estimated three harbour porpoise are at risk of PTS

from the pile-driving and 632 harbour porpoise may be disturbed or displaced by activities at either Dogger Bank A or Dogger Bank B.

- 11.7 Based on the threshold approach with an EDR of 26 km the results of the assessment indicate a maximum area of impact within the SAC from a single pile-driving event of 2,124 km², impacting 7.9% of the 'summer' area of the SAC. However, the worst-case scenario could theoretically be three monopiles being installed per day, each 5 km apart and pin-piling offshore platform foundations at either Dogger Bank A or Dogger Bank B. In this, unlikely scenario the maximum area impacted each day could be 10.47% of the SAC (Table 7).
- 11.8 Similarly the seasonal average ranges from between 0.20 and 6.49% depending on the scenario (Table 7).
- 11.9 For Dogger Bank B the scenarios are similar, although the daily and seasonal impacts are larger, with between 7.09% and 12.0% of the SAC summer area impacted daily and average across the season of between 5.25% and 7.03% (Table 8).
- 11.10 The installation of the pin-piles for the offshore platforms at both Dogger Bank A and Dogger Bank B was undertaken in February 2023 (DBWF 2023a, b). Consequently, the worst case scenarios where concurrent monopile and pin-pile activity could be undertaken will not occur over the summer period.
- 11.11 Note that Dogger Bank B is not due to commence pile-driving for foundations until approximately 10 August 2023 and following completion of foundation installations at Dogger Bank A. Consequently, the worst-case scenario for Dogger Bank B is not technically possible and has not been considered further in this assessment.
- 11.12 The worst-case scenario used for this assessment is based on Dogger Bank A installing three monopiles per day. However, it is noted that to date of the 25 turbine foundations so far installed at Dogger Bank A, no more than one has been installed over any 24 hr period (DBWF 2023c). A realistic worst case scenario is no more than one turbine installed per day at either Dogger Bank A or Dogger Bank B.

SAC area	Area of SAC impacted per day (km²)	Daily Threshold (%)	Estimated duration of impact (days)	Seasonal Threshold (%)	
Pile driving Dogger	Bank A: Single mond	opile/day			
'summer'	2,124	7.9	152	5.25 ¹	
Pile driving Dogger Bank A: Three monopiles/day					
'summer'	2,539	9.40	152	6.43 ¹	
Pile driving Dogger Bank A: Single piling of monopile and piling of offshore platform pin-piles					
'summer'	2,830	10.47	4	0.20	
Pile driving Dogger Bank A: Three monopiles/day and piling of offshore platform pin-piles					
'summer'	3,246	10.47	152	6.49	

Table 7: Estimated extent of daily and seasonal disturbance on harbour porpoise from proposed pile-driving at Dogger Bank A offshore wind farm within the SAC (source DBWF 2022).

1 = Average area of impact over 152 days.

Table 8: Estimated extent of daily and seasonal disturbance on harbour porpoise from proposed pile-driving at Dogger Bank B offshore wind farm within the SAC (DBWF 2022).

SAC area	Area of SAC impacted per day (km²)	Daily Threshold (%)			
-Pile driving Doggel	r Bank B: Single mon	opile/day			
'summer'	2,124	7.9	152	5.25 ¹	
-Pile driving Doggel	r Bank B: Three mon	opiles/day			
'summer'	2,539	9.4	9.4 152		
Pile driving Dogger Bank B: Single piling of monopile and piling of offshore platform pin-piles					
'summer'	2,830	10.47	4	0.21	
Pile driving Dogger Bank B: Three monopiles/day and piling of offshore platform pin-piles					
'summer'	3,246	12.01	152	7.03 ¹	

1 = Average area of impact over 152 days.

11.13 There will be no impact on the winter area of the SAC from either project.

Crosgan Appraisal Well

- 11.14 An application to undertake drilling at the proposed Crosgan Appraisal Well stated that activities could commence in March or April 2023. Noise arising from conductor pile-driving and the use of Vertical Seismic Profiler (VSP) could cause disturbance (ONE-Dyas 2023a).
- 11.15 One-Dyas have confirmed that the works were completed before the end of March 2023 and therefore did not contribute to any of the daily or seasonal thresholds during the summer period.
- 11.16 There will be no impact on the winter area of the SAC.

NW Bell ZX and Murdoch KM Survey

- 11.17 Harbour Energy propose to conduct a geophysical site survey, including the use of a sub-bottom profiler at NW Bell ZX and Murdoch KM (Harbour Energy 2023a).
- 11.18 The proposed activities are to be undertaken over a period of two days between 9 March and 31 May 2023.
- 11.19 The results from the noise modelling undertaken by the applicant indicate that the onset of PTS could within 15 m from the sound source and encompass an area of 0.0007 km². Levels of noise predicted to cause disturbance could occur out to 590 m (based on a disturbance threshold of 160 dB) and cover an area of 1.1 km² (Harbour Energy 2023a).
- 11.20 Based on the results from noise modelling and a peak density of 3.0 ind./km², less than one harbour porpoise is estimated to be at risk of PTS from the geophysical survey and three harbour porpoise may be disturbed or displaced.
- 11.21 The applicant has not undertaken an assessment based on the SNCB threshold approach.
- 11.22 Using the recommended 5 km EDR for the use of geophysical surveys it is estimated that the maximum daily area impacted would be 80.3 km²¹. This would impact on 0.3% of the 'summer' area of the SAC. The total duration of activities within the SAC will be one day. Consequently the proposed geophysical survey will contribute 0.002% of the seasonal threshold (Table 9).

Table 9: Estimated extent of daily and seasonal disturbance on harbour porpoise from proposed NW Bell ZX geophysical site survey within the SAC.

SAC area	Area of SAC impacted per day (km²)	Daily Threshold (%)	Estimated duration of impact (days)	Seasonal Threshold (%)
'summer'	80.3	0.3	1	0.002

¹ Calculated based on a 5 km EDR and the total area to be surveyed at NW Bell being 1.8 km².

Bunter Outcrop seismic survey

- 11.23 An application to undertake the Bunter Outcrop seismic survey advised that it could commence on 23 March 2023 and be completed no later than 31 May 2023 (BP 2023).
- 11.24 The results from the noise modelling undertaken by the applicant indicate that the onset of PTS could occur out to 150 m and encompass an area of 0.07 km². Levels of noise predicted to cause disturbance could occur out to 6.7 km and cover an area of 188 km² (BP 2023).
- 11.25 Based on the results from noise modelling and a peak density of 3.0 ind./km² less than one harbour porpoise is estimated to be at risk of PTS from the seismic survey and 564 harbour porpoise may be disturbed or displaced.
- 11.26 Based on the SNCB threshold approach with an EDR of 12 km the results of the assessment indicate a maximum area of impact within the SAC over the course of a single day being 651 km², impacting 2.4% of the 'summer' area of the SAC. The total duration of activities will be seven days. Consequently the proposed seismic survey will contribute 0.09% of the seasonal threshold (Table 10).
- 11.27 There will be no impact on the winter area of the SAC.
- 11.28 The survey was completed in April 2023.

Table 10: Estimated extent of daily and seasonal disturbance on harbour porpoise from proposed Bunter Outcrop seismic survey within the SAC.

SAC area	Area of SAC impacted per day (km²)	Daily Threshold (%)		
'summer'	651	2.4	7	0.09

Johnston Geophysical Survey

- 11.29 Harbour Energy propose to conduct a site survey using geophysical equipment including a subbottom profiler at the Johnston field.
- 11.30 The proposed activities are to be undertaken over a period of two days between 15 March and 31 May 2023.
- 11.31 The results from the noise modelling undertaken by the applicant indicate that the onset of PTS could occur out to 73 m from the sound source and encompass an area of 0.017 km². Levels of noise predicted to cause disturbance could occur out to 470 m (based on a disturbance threshold of 160 dB) and cover an area of 0.7 km² (Harbour Energy 2023b).

- 11.32 Based on the results from noise modelling and a peak density of 3.0 ind./km², less than one harbour porpoise is estimated to be at risk of PTS from the geophysical survey and two harbour porpoise may be disturbed or displaced.
- 11.33 The applicant has not undertaken an assessment based on the SNCB threshold approach.
- 11.34 Using the recommended 5 km EDR for the use of geophysical surveys and the largest of the two survey areas is 0.9 km long. It is estimated that the maximum daily area impacted would be 118.8 km²¹. Consequently the proposed survey could impact on 0.4% of the SAC summer area over the course of one day. The total duration of activities will be two days. Consequently, the proposed geophysical survey will contribute 0.004% of the seasonal threshold (Table 11).
- 11.35 There will be no impact on the winter area of the SAC.

Table 11: Estimated extent of daily and seasonal disturbance on harbour porpoise from proposed Johnston geophysical survey within the SAC.

SAC area	Area of SAC impacted per day (km²)	Daily Threshold Estimated (%) duration of impact (days)		Seasonal Threshold (%)
'summer'	119	0.4	0.4 2	

Q43 Lodestone West 2023- multi-client regional survey

- 11.36 The proposed survey will be undertaken between June and December 2023. The survey is expected to take up to 114 days to complete during which airguns will be active/fired on 71 days (CGG 2023).
- 11.37 The assessment concludes that the level of noise arising from the seismic survey is below the level at which the onset of PTS is predicted to occur in harbour porpoise.
- 11.38 The assessment does not use noise modelling to quantify the number of harbour porpoise that could be disturbed from the seismic survey. However, based on a deterrent radius of 12 km the assessment estimates a total of 402 harbour porpoise could be disturbed by the survey.
- 11.39 The assessment has not been undertaken using the threshold approach. The proportion of the summer area impacted daily or seasonally are not available.
- 11.40 This survey will be subject to an assessment under the Habitat Regulations prior to consent decision is made.

¹ Calculated based on a square area of impact of 10.9 km (5km + 5km + 0.9km).

Sommerville and Anning Marine Survey

- 11.41 Hartshead Resources Limited have applied to undertake a marine survey within the Somerville and Anning fields.
- 11.42 The survey entails the use of a 2D High Resolution (2DHR) seismic airgun and a sub bottom profiler. Along with a multi beam echo-sounder, sidescan sonar.
- 11.43 The operations are to be undertaken over a period of ten days between 10 April and 31 May 2023 (HRL 2023a).
- 11.44 Results from noise modelling undertaken by the applicant indicate that.
- 11.45 The results from the noise modelling undertaken by the applicant indicate that the onset of PTS could occur out to 2,100 m from the sub-bottom profiler and encompass an area of 13.18 km². Consequently, up to 42 harbour porpoise could be at risk of physical injury from noise arising from the proposed use of sub-bottom profiler based on a peak density of 3.0 ind./km².
- 11.46 No noise modelling to assess the potential impacts of disturbance has been undertaken by the applicant. A fixed 12 km radius of noise was used, equivalent to the EDR for seismic airguns. Based on a peak density of 3.0 ind./km², 1,356 harbour porpoise could be at risk of disturbance from the geophysical survey.
- 11.47 The applicant has not undertaken an assessment based on the SNCB threshold approach.
- 11.48 The results from the threshold approach undertaken by OPRED indicate that up to 3.2% of the 'summer' area may be impacted for a period of ten days and the survey could contribute up to 0.17% of the seasonal threshold (Table 12).
- 11.49 There will be no impact on the winter area of the SAC.

 Table 12: Estimated extent of daily and seasonal disturbance on harbour porpoise from

 proposed Sommerville and Anning Marine Survey within the SAC.

SAC area	Area of SAC impacted per day (km²)	Daily Threshold Estimated (%) duration of impact (days)		Seasonal Threshold (%)
'summer'	880	3.2	10	0.17

- 11.50 The survey will have been completed before the start of the Hewett seismic survey.
- 11.51 There will be no impact on the winter area of the SAC.

In-combination scenarios

- 11.52 The in-combination assessment has been undertaken using outputs from both noise modelling and the threshold approach where available. Due to the number of current and planned activities being undertaken within or adjacent to the SAC and the level of uncertainty surrounding them, there are a number of potential in-combination scenarios. This section assesses the potential levels of in-combination impact that could arise.
- 11.53 The timelines for each of the activities identified as having the potential to cause an incombination impact are presented in Figure 3.

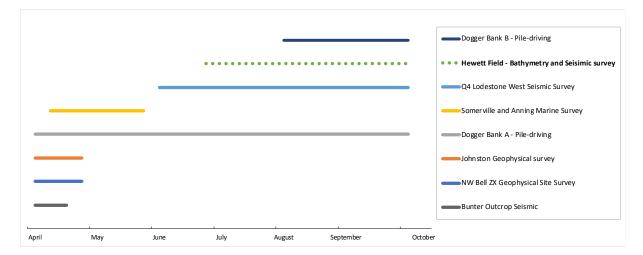


Figure 3: Timeline of known activities within the 'summer' area of Southern North Sea SAC that could have an in-combination impact in summer 2023.

Note Dogger Bank A and Dogger Bank B monopile pile-driving will not occur concurrently.

11.54 Aside from the Hewett Field bathymetric and seismic survey, noise from other activities from October onwards are not predicted to impact on the 'winter' area of the Southern North Sea SAC.

In-combination Impacts on Southern North Sea SAC: Harbour porpoise.

Noise modelling

11.55 This section assesses the potential in-combination impacts based on the results from noise modelling undertaken for each of the applications.

Physical Injury

11.56 The results from noise modelling indicate that less than one harbour porpoise could be at risk from the onset of PTS arising from the use of a sub-bottom profiler.

- 11.57 An estimated 42 harbour porpoise could be impacted from the proposed use of a sub-bottom profiler at the Somerville and Anning fields. All other uses of either sub-bottom profiler or seismic airguns to be undertaken in summer 2023 indicate less that one harbour porpoise to be at risk of PTS. Although, these are effectively zero as the physical presence of the vessels is predicted to ensure that no harbour porpoise are within the range at which the onset of PTS is predicted to arise from these activities aside from the Somerville and Anning surveys.
- 11.58 In-combination impacts could arise from pile-driving at Dogger Bank A and Dogger Bank B where an estimated three harbour porpoise could be impacted at both wind farms.
- 11.59 The potential in-combination impact of approximately 48 harbour porpoise is equivalent to 0.014% of the North Sea Management Unit population.

Disturbance

- 11.60 The total number of harbour porpoise estimated to be disturbed by the proposed survey is between 21 and 9,327 individuals.
- 11.61 The only activities being undertaken at the same time as the Hewett surveys are pile-driving at either Dogger Bank A or Dogger Bank B offshore wind farms and the proposed Q43 Lodestone West seismic survey. All other activities will have been completed prior to the start of the Hewett surveys and therefore not contribute to the disturbance totals.
- 11.62 At Dogger Bank A and Dogger Bank B an estimated 632 harbour could be disturbed or displaced by each project due to pile-driving . The Q43 Lodestone west seismic survey could also disturb up to 402 harbour porpoise based on a generic 12 km deterrent radius and stationary vessel.
- 11.63 During the period the proposed Hewett surveys will be undertaken from June onwards, between 1,055 to 10,361 individuals could be disturbed by activities in the Southern North Sea SAC, equivalent to between 0.3% and 2.99% of the North Sea Management Unit Population. Displacement, based on the higher disturbance threshold, indicates 0.3% of the population could be impacted. If displaced, harbour porpoise will be able to relocate elsewhere and evidence from studies indicate that they will return to the area within 24 hrs of the noise ceasing.

In-combination threshold approach

11.64 There is always a level of uncertainty over the timing of activities that could impact on harbour porpoise within the Southern North Sea SAC. This uncertainty over the timings can cause overly precautionary assessments as activities that are unlikely to occur or have been completed, included in the assessment, conflating the daily and seasonal totals.

11.65 For the purposes of this in-combination assessment all potential activities are predicted to occur, potentially on the one day. This gives to rise a highly precautionary and unrealistic in-combination total. However, there is a relatively high degree of certainty that the proposed survey could occur on the same days as construction pile-driving is being undertaken at Dogger Bank A. There is less certainty over the proposed Q43 Lodestone West seismic survey and greater uncertainty over the precise timing of Dogger Bank B pile-driving. Delays in the commencement of these activities reduce the risk of daily and seasonal thresholds being exceeded. Other activities that contribute to the seasonal threshold have a high level certainty, in that they have either completed activities or have commenced them.

'Potential worst-case (June - September)'. This scenario is based on:

- The maximum area of impact from pile-driving at the Dogger Bank A offshore wind farm installing three foundations in one 24 hr period.
- The lack of any threshold assessment within the Q43 Lodestone West Seismic means it cannot be used for this assessment. However, the application will be subject to an assessment under the Habitats Regulations where the in-combination impacts will be considered.
- 11.66 These scenarios are the potential worst-case in that, for them to arise, the maximum area of potential impact from all the projects must occur on the same day. The probability of this occurring is considered to be small.
- 11.67 Based on the potential worst-case (June September) scenario the daily threshold is not exceeded during June and July but could be exceeded in August and September (Table 13). This would increase in the event that the Q43 Lodestone West seismic survey is undertaken over the same period.
- 11.68 Under worst-case in-combination scenarios the seasonal threshold is not exceeded (Table 14). This does not include the Q43 Lodestone West seismic which would increase the seasonal total. However, currently there is not enough information to undertake an assessment of this project, which will be subject to its own assessments prior to any consenting decision. Conversely, in the event that activities are delayed, the in-combination seasonal threshold during the summer period of 2023 may be reduced.

Activity	April	Мау	June	July	Aug	Sept
Bunter Outcrop survey	2.4	2.4	-	-	-	-
NW Bell ZX geophysical survey	0.3	0.3	-	-	-	-
Johnstone geophysical survey	0.4	0.4	-	-	-	-
Somerville and Anning Survey	3.2	3.2				
Dogger Bank A - Pile-driving	7.9 ¹	9.4	9.4	9.4	9.4	9.4
Hewett bathymetric and seismic	-	-	4.6	4.6	4.6	4.6
Q43 Lodestone West seismic	-	-	tbc	tbc	tbc	tbc
Dogger Bank B – Pile-driving	-	-	-	-	9.4	9.4
Total %	15.2	15.7	14.0+	14.0+	14.0+	14.0+

Table 13: Realistic worst-case in-combination daily threshold (%).

tbc = to be confirmed. No information available on daily threshold.

1 – no more than one foundation was installed during any 24 hr period during April 2023 (DBWF 2023c)

2 – Pile-driving at Dogger Bank B wind farm will not occur on the same day as pile-driving at Dogger Bank A. There is no in-combination daily threshold affect.

Activity	Summer seasonal threshold (%)
Activity	Potential worst-case
Bunter Outcrop survey	0.09
Somerville and Anning surveys	0.17
Dogger Bank A - Pile-driving	6.4
Johnstone geophysical survey	0.004
NW Bell ZX geophysical survey	0.002
Hewett Field bathymetric and seismic	2.56
Q43 Lodestone West seismic	unknown
Dogger Bank B - Pile-driving	Included in Dogger Bank A
Total %	9.22 +

Table 14: In-combination seasonal thresholds (%).

11.69 Based on the information available there are no known activities occurring within the 'winter area' of the SAC during the winter period that could cause an in-combination impact.

In-combination assessment Southern North Sea SAC conclusions

11.70 Results from noise modelling indicate that up to 1,055 to 10,361 harbour porpoise could be disturbed at any one time by all proposed activities planned for June to September. Based on significant disturbance threshold where displacement is predicted to occur an estimated 0.3% of the North Sea Management Unit population could be affected and therefore below the level of 1.7% at which a population level effect might be predicted to occur. Based on a threshold that could cause a mild disturbance effect up to 2.99% of the North Sea Management Unit Population

could be impacted. However, the impacts from mild disturbance are not predicted to have the same effect on harbour porpoise as might be predicted to occur from significant disturbance.

- 11.71 The results from the threshold approach indicate that neither the daily nor the seasonal average thresholds during either the summer or winter periods would not be exceeded under a potential worst-case scenario between June and September and October. The potential impacts from the proposed Lodestone survey are currently unknown and will be subject to an assessment under the Habitat Regulations prior to any consent decision being made.
- 11.72 Based on the best available information and supported by results from noise modelling and the threshold approach, OPRED is satisfied that activities associated with the proposed Hewett survey, in-combination with other plans or projects will not have an adverse effect upon the integrity of the Southern North Sea SAC with respect to harbour porpoise.

12 MITIGATION

- 12.1 The following section presents a summary of the planned mitigation submitted by the Applicant that will reduce the risk of an adverse effect occurring.
- 12.2 The applicant has committed to following the JNCC guidelines for *minimising the risk of injury to marine mammals from geophysical surveys* based on the use of 160 cu.in. airgun array (JNCC 2017c, ENI 2023). This will include:
 - A minimum of 20 minutes soft-start undertaken every time the airguns are switched on.
 - Use of JNCC accredited marine mammal observers (MMOs) to conduct watches for marine animals during daylight hours with good visibility. MMOs will monitor during the pre-source start search and soft start phase as a minimum.
 - A proven PAM system to be utilised to conduct acoustic monitoring for marine mammals during periods of low visibility. PAM will be undertaken during the pre-source start search and soft start phase during poor visibility periods as a minimum.
 - Observations will be undertaken for at least 30 minutes prior to the soft-start and there will be a minimum of a 20 minute delay from the time of the last marine mammal detection within the 500 m mitigation zone and the commencement of the soft-start.

13 CONCLUSIONS

- 13.1 The Secretary of State has carefully considered all of the information available in order to undertake a Habitats Regulations Assessment. He considers the proposed Hewett Field survey to have the potential to cause a Likely Significant Effect alone and in-combination with other plans or projects on the qualifying species of the Southern North Sea SAC.
- 13.2 The Secretary of State has undertaken an Appropriate Assessment in respect of the site's Conservation Objectives to determine whether the project, either alone or in-combination with other plans or projects, will result in an adverse effect on integrity.
- 13.3 The Secretary of State has undertaken a robust assessment using all of the information available to him.
- 13.4 Having considered all of the information available to him the Secretary of State has concluded that the proposed Hewett Field marine survey will not have an adverse effect on the integrity of any European designated site either alone or in-combination with other plans or projects.
- 13.5 There will be no adverse effect in the winter area, during the winter period alone or incombination.

Author: Philip Bloor

Date: 10 May 2023

14 REFERENCES

ASCOBANS (2015). Recommendations of ASCOBANS on the Requirements of Legislation to Address Monitoring and Mitigation of Small Cetacean Bycatch. October 2015.

BOEM (2016). Characteristics of sounds emitted during high-resolution marine geophysical surveys U.S. OCS Study BOEM 2016-044 NUWC-NPT Technical Report 12,203

BP (2023a). Application GS/1500/0 (Version 1) Application to carry out a Marine Survey. 31 January 2023.

BP (2023b). Bunter Outcrop 3DHR Seismic Survey. Northern Endurance Partnership.

CGG (2023). Environmental Assessment Justification and EPS Risk Assessment for Lodestone Seismic Survey. Fugro.

Clark, N. (2005). *The Spatial and Temporal Distribution of the Harbour Porpoise (P. phocoena) in the Southern Outer Moray Firth, NE Scotland.* Unpublished Master of Science Thesis. University of Bangor.

Danson, E. (2005). *Geotechnical and geophysical investigations for offshore and nearshore developments*. Written and produced by Technical Committee 1, International Society for Soil Mechanics and Geotechnical Engineering, September 2005.

DBWF (2021). Dogger Bank A & B Non-Material Change application for increase in pin-pile and monopile hammer energy: Environmental report. LF500013-CST-RHD-REP-0002 / LF600013-CST-RHD-REP-0002. Dogger Bank Wind Farm December 2021.

DBWF (2022). Dogger Bank Offshore Wind Farm Dogger Bank A & B Site Integrity Plan for the Southern North Sea SAC. Dogger Bank Windfarm. 14 December 2022.

DBWF (2023a). Weekly Notice of Operations (WNoO) Dogger Bank A Offshore Windfarm Construction Operations Issue Date: 10th April 2023 LF500013-CST-DOG-NOT-0006 Weekly Notice of Operations – Rev 056.

DBWF (2023b) Weekly Notice of Operations (WNoO) Dogger Bank B Offshore Windfarm Construction Operations Issue Date: 17th April 2023 LF600013-CST-DOG-NOT-0002 Weekly Notice of Operations – Rev 001.

DBWF (2023c) Weekly Notice of Operations (WNoO) Dogger Bank A Offshore Windfarm Construction Operations Issue Date: 08th May 2023 LF500013-CST-DOG-NOT-0006 Weekly Notice of Operations – Rev 060

Defra (2003). *UK small cetacean bycatch response strategy*. Department for Environment, Food and Rural Affairs. March 2003

Defra (2012). The Habitats and Wild Birds Directives in England and its seas. Core guidance for developers, regulators & land/marine managers. December 2012.

Defra (2015). An analysis of potential broad-scale impacts on harbour porpoise from proposed pile driving activities in the North Sea. Report of an expert group convened under the Habitats and Wild Birds Directives – Marine Evidence Group.

Diederichs, A., Brandt, M., and Nehls, G. (2010). Does sand extraction near Sylt affect harbour porpoises? *Wadden Sea Ecosystem*, 26:199–203.

DeRuiter, S.L. (2008). *Echolocation-based foraging by harbor porpoises and sperm whales, including effects of noise and acoustic propagation*. PhD Thesis. Massachusetts Institute of Technology and the Woods Hole Oceanographic Institution. September 2008.

EAOWL (2015). *East Anglia Three offshore wind farm. Environmental Statement.* Scottish Power Renewables, Vattenfall.

EC (2000). *Managing Natura 2000 sites: The provisions of Article 6 of the 'Habitats' Directive 92/43/CEE.* Luxembourg: Office for Official Publications of the European Communities, 2000 ISBN 92-828-9048-1.

EC (2010). Wind Energy Developments and Natura 2000 sites. Guidance Document. European Commission 2010.

English Nature (1997). Habitats Regulations Guidance Note, HRGN 1.

ENI (2023). *Hewett Survey. Environmental Assessment Justification Report.* P2574_R6000_Rev0 | 21 February 2023.

Evans, P.G.H. and Teilmann, J. (editors). (2009). Report of ASCOBANS/HELCOM Small Cetacean Population Structure Workshop. ASCOBANS/UNEP Secretariat, Bonn, Germany. 140pp.

Everley, K.A., Radfod, A.N., Simpson, S.D. (2016). Pile-Driving Noise Impairs Antipredator Behavior of the European Sea Bass *Decentrarchus labrax*. In: Popper A.N., Hawkins, A.D. (eds). *The effects of noise on aquatic life, II*. Springer Science Business Media, New York. pp. 273 – 279.

Forewind (2013). Dogger Bank: Creyke Beck offshore wind farm Environmental Statement. Forewind.

Forewind (2014). Dogger Bank: Teesside A & B offshore wind farm Environmental Statement. Forewind

Gilles, A., Peschko, V., Scheidat, M. and Siebert, U. (2012). *Survey for small cetaceans over the Dogger Bank and adjacent areas in summer 2011*. 19th ASCOBANS Advisory Committee Meeting, 20-22 March 2012. AC19/Doc.5-08 (P).

Gov (2023). SNS SAC Activity Tracker. Available at: https://assets.publishing.service.gov.uk/government/uploads/system/uploads/attachment_data/file/107 1253/SNS_Activity_Tracker__webpage_version_.xlsx.

Greenstreet, S., Armstrong, E., Mosegaard, H., Jensen, H., Gibb, I., Fraser, H., Scott, B., Holland, G. and Sharples, J. (2006). Variation in the abundance of sandeels *Ammodytes marinus* off southeast Scotland: an evaluation of area-closure fisheries management and stock abundance assessment methods. *ICES Journal of Marine Science* 63: 1530-1550.

Hammond, P. S. (2006). *Small Cetaceans in the European Atlantic and North Sea (SCANS II).* LIFE Project No. 04NAT/GB/000245.

Hammond, P.S., Benke, H., Borchers D.L., Buckland S.T., Collet A., Hiede-Jørgensen, M.P., Heimlich-Boran, S., Hiby, A.R., Leopold, M.F. and Øien, N. (1995). *Distribution and abundance of the harbour porpoise and other small cetaceans in the North Sea and adjacent waters*-Final report. Life 92-2/UK/027.

Hammond, P.S., Macleod, K., Berggren, P., Borchers, D.L., Burt, M.L., Cañadas, A., Desportes, G., Donovan, G.P., Gilles, A., Gillespie, D., Gordon, J., Hiby, L., Kuklik, I., Leaper, R., Lehnert, K., Leopold, M., Lovell, P., Øien, N., Paxton, C.G.M., Ridoux, V., Rogan, E., Samarra, F., Scheidat, M., Sequeira, M., Siebert, U., Skov, H., Swift, R., Tasker, M.L., Teilmann, J., Van Canneyt, O. & Vázquez, J.A. (2013). Cetacean abundance and distribution in European Atlantic shelf waters to inform conservation and management. *Biological Conservation* 164: 107-122.

Hammond, P.S., Lacey, C., Gilles, A., Viquerat, S., Börjesson, P., Herr, H., Macleod, K., Ridoux, V., Santos, M.B., Scheidat, M., Teilmann, J., Vingada, J. and Øien, N. (2017). *Estimates of cetacean abundance in European Atlantic waters in summer 2016 from the SCANS-III aerial and shipboard surveys*. University of St Andrews.

Hammond, P.S., Lacey, C., Gilles, A., Viquerat, S., Boerjesson, P., Herr, H., Macleod, K., Ridoux, V., Santos, M.B., Scheidat, M., Teilmann, J., Vingada, J. and Øien, N. (2021). *Estimates of cetacean*

abundance in European Atlantic waters in summer 2016 from the SCANS-III aerial and shipboard surveys. June 2021. University of St Andrews.

Hanson Aggregates Marine Ltd. (2013). Licence Renewal Environmental Statement for Area 401/2. Volume 1: Environmental Statement. July 2013.

Harbour Energy (2023a). NW Bell ZX & Murdoch KM Survey Permit Application (SA/1699) Environmental Assessment Justification. Harbour Energy.

Harbour Energy (2023b). Johnston Survey Permit Application (SA/1698) Environmental Assessment Justification. Harbour Energy.

Hassel, A., Knutsen, T., Dalen, J., Skaar, K., Løkkeborg, S., Østensen, Ø., Fonn, M. and Haugland, E.K. (2004). Influence of seismic shooting on the lesser sandeel (*Ammodytes marinus*). *ICES Journal of Marine Science* 61 (7), pp.1165-1173.

Hawkins, A.D., Roberts, L., and Cheesman, S. (2014). Responses of free-living coastal pelagic fish to impulsive sounds. *Journal of the Acoustical Society of America* 135: 3101 - 3116. PMID: 24926505.

Heath, M.R., Rasmussen, J., Bailey, M.C., Dunn, J., Fraser, J., Gallego, A., Hay, S.J., Inglis, M. and Robinson, S. (2011). Larval mortality rates and population dynamics of Lesser Sandeel (Ammodytes marinus) in the northwestern North Sea. *Journal of Marine Systems* 93, pp. 47-57.

Heinänen, S. and Skov, H. (2015). *The identification of discrete and persistent areas of relatively high harbour porpoise density in the wider UK marine area*. JNCC Report No.544 JNCC, Peterborough.

Hermannsen, L., Tougaard, J., Beedholm, K., Nabe-Nielsen, J. and Madsen, P.T. (2015). Characteristics and Propagation of Airgun Pulses in Shallow Water with Implications for Effects on Small Marine Mammals. *PLoS ONE* 10(7): e0133436. doi:10.1371/journal.pone.0133436.

Holland, G.J., Greenstreet, S.P.R., Gibb, I.M., Fraser, H.M. and Robertson, M.R. (2005). Identifying sandeel *Ammodytes marinus* sediment habitat preferences in the marine environment. *Mar. Ecol. Prog. Ser.* 303, 269–282.

HRL (2023a) Somerville & Anning Marine Survey EAJ Document. Hartshead Resources Ltd. March 2023.

HRL (2023b). Somerville & Anning Marine Survey EAJ Document. Hartshead Resources Ltd. Updated April 2023.

IAMMWG (2015). *Management Units for cetaceans in UK waters (January 2015).* JNCC Report No. 547, JNCC, Peterborough.

IAMMWG (2022). Updated abundance estimates for cetacean Management Units in UK waters. JNCC Report No. 680 (Revised March 2022), JNCC Peterborough, ISSN 0963-8091.

IAMMWG, Camphuysen, C.J. and Siemensma, M.L. (2015). *A Conservation Literature Review for the Harbour Porpoise (Phocoena phocoena).* JNCC Report No. 566, Peterborough. 96pp.

ICES (2016). Working Group on Bycatch of Protected Species (WGBYC), 1–5 February 2016, ICES HQ, Copenhagen, Denmark. ICES CM 2016/ACOM:27. 82 pp.

JNCC (2010). Offshore Special Area of Conservation: North Norfolk Sandbanks and Saturn Reef SAC Selection Assessment Version 5.0 (20 August 2010).

JNCC (2013). Article 17 UK Habitats Directive Report. Supporting documentation for the Third Report by the United Kingdom under Article 17. H1110 - Sandbanks which are slightly covered by sea water all the time. http://jncc.defra.gov.uk/pdf/Article17Consult_20131010/H1110_OFFSHORE.pdf.

JNCC (2014). *Habitat account - Marine, coastal and halophytic habitats 1170 Reefs.* <u>http://jncc.defra.gov.uk/ProtectedSites/SACselection/habitat.asp?FeatureIntCode=H1170</u>.

JNCC (2017a). Species abbreviations and Management Units (MU) abundance values, in "Instructions.doc". Available from: <u>http://jncc.defra.gov.uk/page-7201</u>.

JNCC (2017b). SAC Selection Assessment: Southern North Sea. January 2017. Joint Nature Conservation Committee, UK. Available from: <u>http://jncc.defra.gov.uk/page-7243</u>.

JNCC (2017c). JNCC guidelines for minimising the risk of injury to marine mammals from geophysical surveys. Joint Nature Conservation Committee, Aberdeen. April 2017.

JNCC (2017d). A potential approach to assessing the significance of disturbance against conservation objectives of the harbour porpoise cSACs. Version 3.0. Discussion document 14/02/2017. Workshop Noise management in harbour porpoise cSACs. The Dome Room, New Register House, 3 West Register Street, Edinburgh, Scotland EH1 3YT. 27th February 2017.

JNCC (2017e). Noise assessment and management in harbour porpoise SACs. Briefing note: Use of thresholds to assess and manage the effects of noise on site integrity. Workshop Noise management in harbour porpoise cSACs. The Dome Room, New Register House, 3 West Register Street, Edinburgh, Scotland EH1 3YT. 27th February 2017.

JNCC (2017f). Conservation objectives for North Norfolk Sandbanks and Saturn Reef Special Area of Conservation. Joint Nature Conservation Committee. December 2017.

JNCC (2017g). Supplementary Advice on Conservation Objectives for North Norfolk Sandbanks and Saturn Reef Special Area of Conservation. Joint Nature Conservation Committee. December 2017.

JNCC (2019a). Southern North Sea MPA. <u>http://jncc.defra.gov.uk/page-7243</u>.

JNCC (2019b). *Natura 2000 – Standard data form UK0030395. Southern North Sea.* Joint Nature Conservation Committee 26 March 2019.

JNCC (2020). Guidance for assessing the significance of noise disturbance against Conservation Objectives of harbour porpoise SACs (England, Wales & Northern Ireland). JNCC Report No. 654,

JNCC (2023). Email to BEIS dated 30 March 2023.

JNCC and NE (2016). *Harbour Porpoise* (*Phocoena phocoena*) possible Special Area of Conservation: Southern North Sea. Draft Conservation Objectives and Advice on Activities. January 2016. Joint Nature Conservation Committee and Natural England.

JNCC and NE (2019). *Harbour Porpoise* (<u>Phocoena phocoena</u>) Special Area of Conservation: Southern North Sea Conservation Objectives and Advice on Operations. March 2019. Joint Nature Conservation Committee and Natural England.

Judd, A., Warr, K. and Pacitto, S. (2011). *Fisheries Sensitivity Maps in British Waters – Guidance for Pile-driving.* Cefas contract report <ME5403 Mod13>.

Kastelein, R.A., Hardeman, J. and Boer, H. (1997). *Food consumption and body weight of harbour porpoises* (*Phocoena phocoena*). In: The biology of the harbour porpoise (1997). Eds. Read, A.J., Wiepkema, P.R. and Nachtigall, P.E. pp.217-233. DeSpil Publishers, Woerden, The Netherlands, ISBN90-72743-07-5.

Kastelein, R. A., Gransier, R., Hoek, L. and Olthuis, J. (2012). Temporary threshold shifts and recovery in a harbor porpoise (*Phocoena phocoena*) after octave-band noise at 4 kHz. *Journal of the Acoustical Society of America*. 132(5): 3525–3537.

Kastelein, R.A., Van de Voorde, S. and Jennings, N. (2018). Swimming Speed of a Harbor Porpoise (*Phocoena phocoena*) During Playbacks of Offshore Pile Driving Sounds. *Aquatic Mammals* 2018, 44(1), 92-99, DOI 10.1578/AM.44.1.2018.92.

King, S. L. (2013). *Seismic survey licensing: sub-bottom profile surveys*. SMRU Marine Ltd report number SMRUL-DEC-2013-024. September 2013.

Learmonth, J.A, Murphy, S., Luque, P.L., Reid, R.J., Patterson, I.A.P., Brownlow, A., Ross, H.M., Barley, J.P., Santos, M.B., Pierce, G.J. (2014). Life history of harbour porpoises (*Phocoena phocoena*) in Scottish (UK) waters. *Marine Mammal Science* 30: 1427-1455.

Lockyer C. (2003). Harbour porpoises (*Phocoena phocoena*) in the North Atlantic: biological parameters. *NAMMCO Scientific Publications*, 5, 71–89.

Miller, L. A., and Wahlberg, M. (2013). Echolocation by the harbour porpoise: life in coastal waters. *Frontiers in Physiology*, 4, 52. <u>http://doi.org/10.3389/fphys.2013.00052</u>.

Mitchell, I., Macleod, K. and Pinn, E. (2018). Harbour Porpoise bycatch. UK Marine Online Assessment Tool, available at: <u>https://moat.cefas.co.uk/biodiversity-food-webs-and-marine-protected-areas/cetaceans/harbour-porpoise-bycatch/</u>.

MMO (2015). *Modelled mapping of continuous underwater noise generated by activities.* A report produced for the Marine Management Organisation, pp50. MMO Project No. 1097. ISBN 978-1-909452-87-9.

MMO (2017a). *Anonymised AIS derived track lines 2015*. <u>https://data.gov.uk/dataset/anonymised-ais-derived-track-lines-2015</u>. Marine Management Organisation.

MMO 2017b. <u>https://data.gov.uk/dataset/4bd80f1a-4ead-44c5-b3fa-975da1cb4d7d/fishing-activity-for-uk-vessels-15m-and-over-2016</u>.

MMO (2021). Habitats Regulations Assessment. NeuConnect: GB Offshore Scheme. MLA/2019/00488.

Mueller-Blenkle, C., McGregor, P. K., Gill, A. B., Andersson, M. H., Metcalfe, J., Bendall, V., Sigray, P., Wood, D. T. and Thomsen, F. (2010). *Effects of Pile-driving Noise on the Behaviour of Marine Fish*. COWRIE Ref: Fish 06-08, Technical Report.

Natura 2000 (2012). *Natura 2000 Standard Data Form.* http://natura2000.eea.europa.eu/natura2000/SDF.aspx?site=UK0030358 (Accessed April 2023).

NE (2023). Designated Sites View. https://designatedsites.naturalengland.org.uk/SiteSearch.aspx.

NeuConnect (2021) NeuConnect: Great Britain to Germany Interconnector GB Offshore Scheme Appendix 12-1. Habitat Regulations Assessment Report. NeuConnect Britain Limited October 2021.

OGA NDR (Oil and Gas Authority National Data Repository). https://ndr.ogauthority.co.uk/.

OGP and IAGC (2004). *Seismic surveys and marine mammals*. Joint OGP/IAGC position paper. Houston & London, 12pp.

One-Dyas (2023a). Application GS/1499/0 (Version 1) Application to carry out a Marine Survey. One-Dyas 26 January 2023.

ONE-Dyas (2023b). Environmental Assessment Justification DRA/975. ONE-Dyas UK.

OPRED (2023a). ONE-Dyas Crosgan Appraisal Well 42/15a HRA. OPRED. March 2023.

OPRED (2023b). BP Endurance Field Bunter Outcrop Survey 2023 HRA. OPRED. March 2023.

OPRED (2023c). Somerville and Anning fields Marine Survey HRA. OPRED April 2023.

OSPAR (2009) Overview of the impacts of anthropogenic underwater sound in the marine environment. OSPAR Convention for the Protection of the Marine Environment of the North-East Atlantic (www.ospar.org).

OSPAR (2017). Intermediate Assessment 2017: Harbour porpoise bycatch. https://oap.ospar.org/en/ospar-assessments/intermediate-assessment-2017/biodiversitystatus/marine-mammals/harbour-porpoise-bycatch/. Otani S., Naito Y., Kawamura A., Kawasaki M., Nishiwaki S., and Kato A. (1998) Diving behavior and performance of harbor porpoises, *Phocoena phocoena*, in Funka Bay, Hokkaido, Japan. *Marine Mammal Science*, 14, 209–220.

Otani S. Naito Y., Kato A. and Kawamura A. (2000). Diving behaviour and swimming speed of a free ranging harbor porpoise, *Phocoena phocoena*. *Marine Mammal Science*, 16, 811–814.

Parvin, S.J, Nedwell, J.R. and Harland. E. (2007). *Lethal and physical injury of marine mammals and requirements for Passive Acoustic Monitoring.* Subacoustech Report.

Parvin, S.J., Nedwell, J.R., Kynoch, J, Lovell, J., and Brooker, A.G. (2008). *Assessment of underwater noise from dredging operations on the Hastings shingle bank*. Report No. Subacoustech 758R0137. Subacoustech Ltd, Bishops Waltham, 81p.

Peña, H., Handegard, N.O. and Ona, E. (2013). Feeding herring schools do not react to seismic air gun surveys. *ICES Journal of Marine Science.*

Pirotta, E., Brookes, K.L., Graham, I.M. and Thompson, P.M. (2014). Variation in harbour porpoise activity in response to seismic survey noise. *Biological. Letters.* 10: 20131090. <u>http://dx.doi.org/10.1098/rsbl.2013.1090</u>.

Popper, A.N. (2003). Effects of anthropogenic sounds on fishes. *Fisheries 28*(10):24-31.

Popper, A. N. Hawkins, A. D., Fay, R. F., Mann, D. A., Bartol, S., Carlson, T. J., Coombs, S., Ellison, W. T., Gentry, R. L., Halvorsen, M. B., Løkkeborg, S., Rogers, P. H., Southall, B. L., Zeddies, D. G., and Tavolga, W. N. (2014). *Sound Exposure Guidelines for Fishes and Sea Turtles*: A Technical Report prepared by ANSI-Accredited Standards Committee S3/SC1 and registered with ANSI. ASA S3/SC1.4 TR-2014.

Richardson, W.J., Greene, C.R., Malme, C.I. and Thomson D.H. (1995). *Marine Mammals and Noise*. Academic Press, San Diego, 576pp.

Santos, M.B. and Pierce, G.J. (2003). The diet of harbor porpoise (*P. phocoena*) in the Northeast Atlantic. *Oceanography and Marine Biology: an Annual Review 2003*, 41, 355–390.

Sarnocińska, J., Teilmann, J, Balle, J.D., van Beest, F.M., Delefosse, M. and Tougaard, J. (2020) Harbor Porpoise (*Phocoena phocoena*) Reaction to a 3D Seismic Airgun Survey in the North Sea. *Front. Mar. Sci.* 6:824. doi: 10.3389/fmars.2019.00824.

Slotte, A., Hansen, K., Dalen, J. and One, E. (2004). Acoustic mapping of pelagic fish distribution and abundance in relation to a seismic shooting area off the Norwegian west coast. *Fish. Res.* 67: 143-150.

SMart Wind (2015). Hornsea offshore wind farm. Project two environmental statement.

SMart Wind (2017). Hornsea Project Three Offshore Wind Farm. Preliminary Environmental Information.

Southall, B., Bowles, A., Ellison, W., Finneran, J., Gentry, Ro., Greene Jr., C., Kastak, D., Ketten, D., Miller, J., Nachtigall, P., Richardson, W., Thomas, J. and Tyack, P. (2007). Marine Mammal Noise Exposure Criteria: Initial Scientific recommendations. *Aquatic Mammals*. 33(4), 411-521.

Southall, B.L., Finneran, J.J., Reichmuth, C., Nachtigall, P.E., Ketten, D.R., Bowles, A.E., Ellison, W.T., Nowacek, D.P. and Tyack, P.L. (2019). Marine mammal noise exposure criteria: Updated Scientific recommendations for residual hearing effects. *Aquatic Mammals* 2019, *45*(2), 125-232, DOI 10.1578/AM.45.2.2019.125.

Sveegaard, I. (2011). Spatial and temporal distribution of harbour porpoises in relation to their prey. Unpublished PhD Thesis, Aarhus University.

Teilmann, J., Larsen, F. and Desportes, G. (2007). Time allocation and diving behaviour of harbour porpoises (*Phocoena phocoena*) in Danish and adjacent waters. *J. Cetacean Res. Manage*. 9(3):201–210, 2007.

Thompson, P.M., Brookes, K.L., Graham, I.M., Barton, T.R., Needham, K., Bradbury, G. and Merchant, N.D. (2013). Short-term disturbance by a commercial two-dimensional seismic survey does not lead to long-term displacement of harbour porpoises. *Proc R Soc Lond B Biol SAC* 2013, 280:20132001.

Thomsen, F., Lüdemann, K., Kafemann, R. and Piper, W. (2006). *Effects of offshore wind farm noise on marine mammals and fish.* Cowrie Report.

Tillin, H.M., Tyler-Walters, H. & Garrard, S. L. (2019). Infralittoral mobile clean sand with sparse fauna. In Tyler-Walters H. and Hiscock K. (eds) *Marine Life Information Network: Biology and Sensitivity Key Information Reviews*, [on-line]. Plymouth: Marine Biological Association of the United Kingdom. Available from: <u>https://www.marlin.ac.uk/habitat/detail/262</u>.

TKOWFL (2011). Triton Knoll Offshore Wind Farm Environmental Statement. RWE npower renewables.

Van der Kooij, J., Scott, B.E. and Mackinson S. (2008). The effects of environmental factors on daytime sandeel distribution and abundance on the Dogger Bank. *Journal of Sea Research* 60: 201–209.

Villadsgaard A., Wahlberg M., Tougaard J. (2007). Echolocation signals of wild harbour porpoises, *Phocoena phocoena J. Exp. Biol.* 210 56–64.

Wardle, C.S., Carter, T.J., Urquart, G.G., Johnstone, A.D.F., Ziolkowski, A.M., Hampson, G. and Mackie, D. (2001). Effects of seismic airguns on marine fish. *Continental shelf research* 21: 1005 – 1027.

Weir, C.R., Stokin, K.A., and Pierce, G.J. (2007). Spatial and Temporal Trends in the Distribution of Harbour Porpoises, White-Beaked Dolphins and Minke Whales Off Aberdeenshire (UK), North-Western North Sea. J. Mar. Biol. Assoc. UK 87: 327-338.

Whaley, A.R. (2004). The distribution and relative abundance of the harbour porpoise (*P. phocoena L.*) in the southern outer Moray Firth, NE Scotland. Unpublished bachelor of Science thesis. School of Geography, Birkbeck College.

Wisniewska, D.M., Johnson, M., Teilmann, J., Rojano-Doñate, L., Shearer, J., Sveegaard, S., Miller, L.A., Siebert, U. and Madsen, P.T. (2016). Ultra-high foraging rates of harbor porpoises make them vulnerable to anthropogenic disturbance. *Current Biology* 26: 1441–1446, Elsevier Ltd.

Wisniewska, D.M., Johnson, M., Teilmann, J., Siebert, U., Galatius, A., Dietz, R. and Madsen, P.T. (2018). High rates of vessel noise disrupt foraging in wild harbour porpoises (*Phocena phocoena*). *Proc. R. Soc. B.* 285: 20172314. <u>http://dx.doi.org/10.1098/rspb.2017.2314</u>.