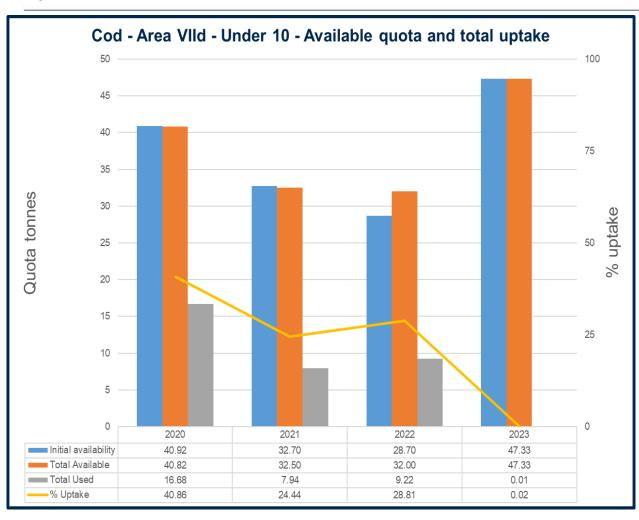


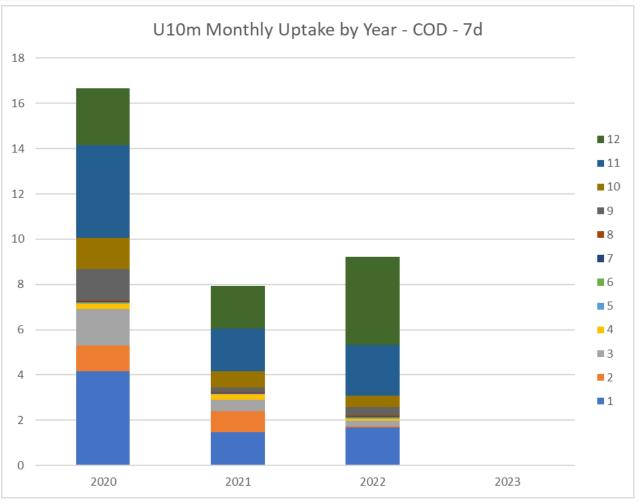
South 7d
Quota Presentation

**Katie James** 



## Cod 7d





...ambitious for our seas and coasts

#### **U10**:

\*Allocation\* = 47.33t

Catch limit = 1t

Current uptake = 0.008t

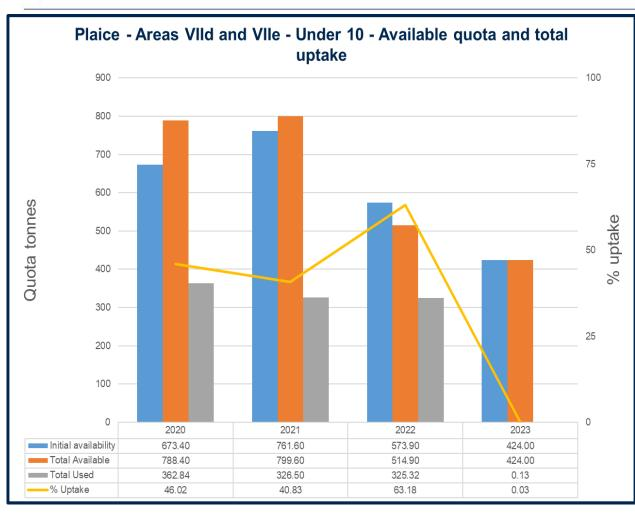
#### **O10**:

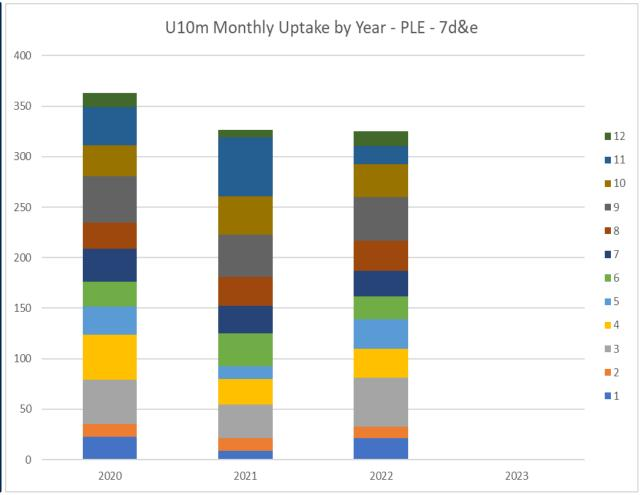
\*Allocation\* = 2.65t

Catch limit = 1t

Current uptake = 0t

## Plaice 7d & e





...ambitious for our seas and coasts

#### **U10**:

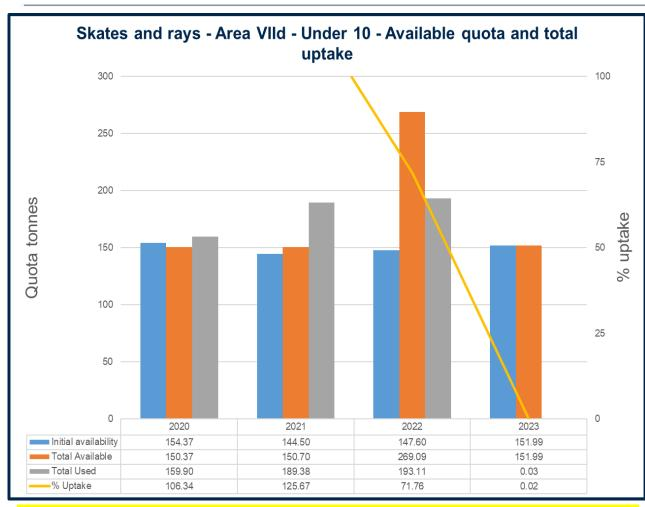
\*Allocation\* = 424t
Catch limit = 8t
Current uptake = 0.13t

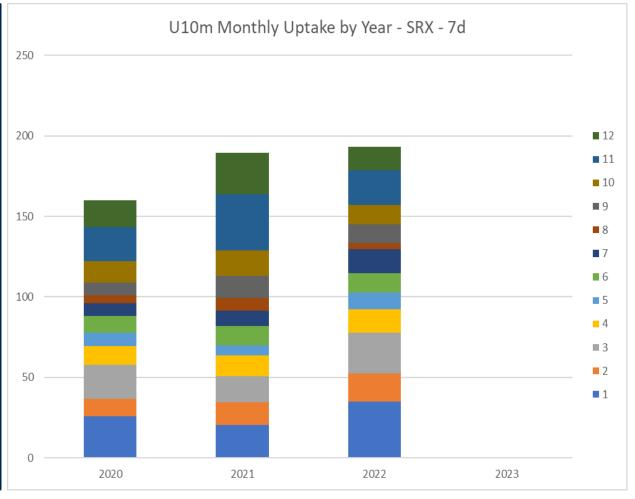
#### <u>O10:</u>

\*Allocation\* = 48.07t
Catch limit = 6t
Current uptake = 0t

# Skates and Rays 7d

\*Provisional Allocations based on SoS Determination\*





14t agreed in extra quota so far for 2023 (+ approx. 35t in Flex Stocks) = additional potential 49t on top of allocation hence 2t Catch limit start for 2023

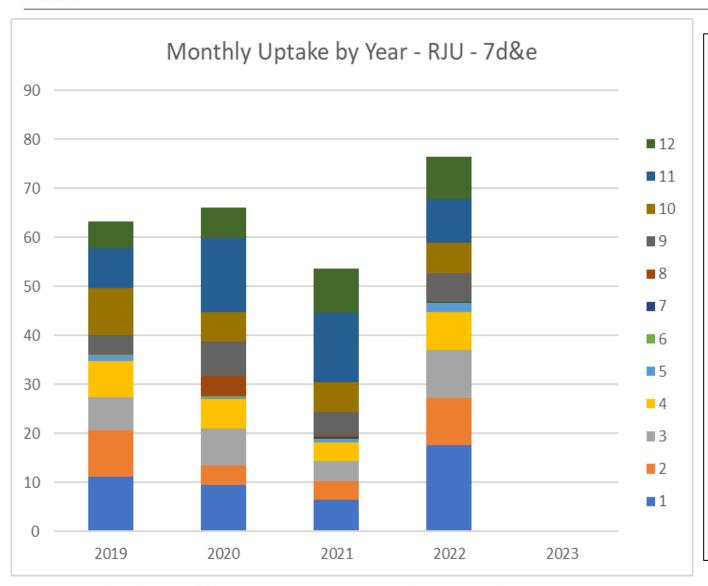
...ambitious for our seas and coasts

#### **U10**:

\*Allocation\* = 151.99t
Catch limit = 2t
Current uptake = 0.03t

#### **O10**:

\*Allocation\* = 19.31t
Catch limit = 2t
Current uptake = 0t



The UK and EU have agreed an increase in TAC for undulate ray in Area 7d/e for 2023

Increase from 75t in 2022

**UK 2023 allocation – 1051t** 

Undulate ray can now be targeted in 7d/e

Restrictions on the minimum and maximum landing sizes and the closed period (May-August) still apply.

The fishery will continue to be regulated via the UK licence schedule.

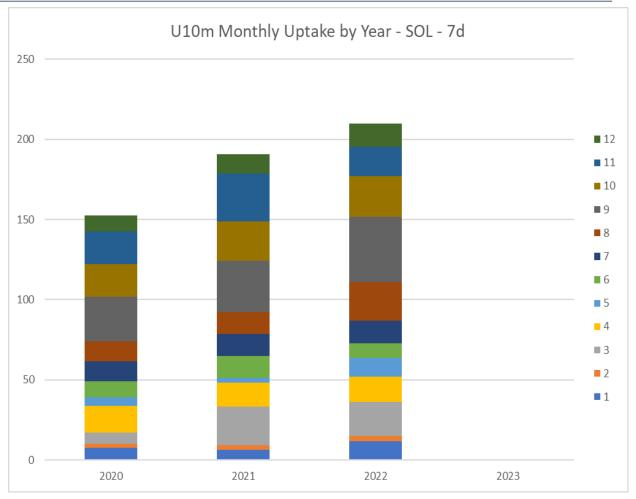
**Current Catch Limit – 200kg Per Trip** 

Current uptake – 0.02t

\*Provisional Allocations based on SoS Determination\*







...ambitious for our seas and coasts

#### **U10**:

Sole 7d

\*Allocation\* = 188.67t

Catch limit = 4t

Current uptake = 0.006t

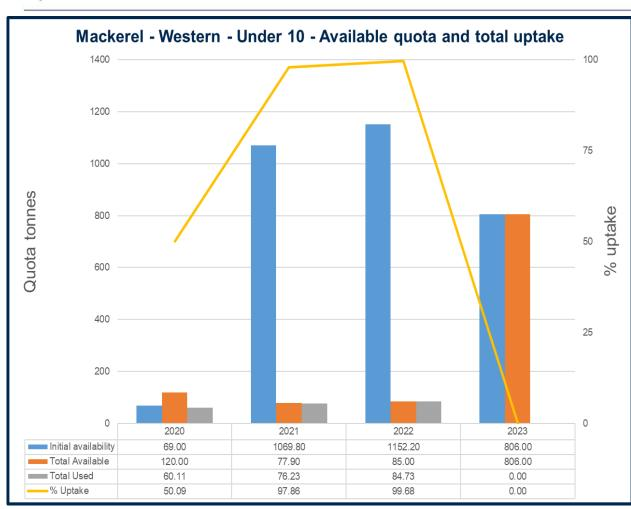
#### **O10**:

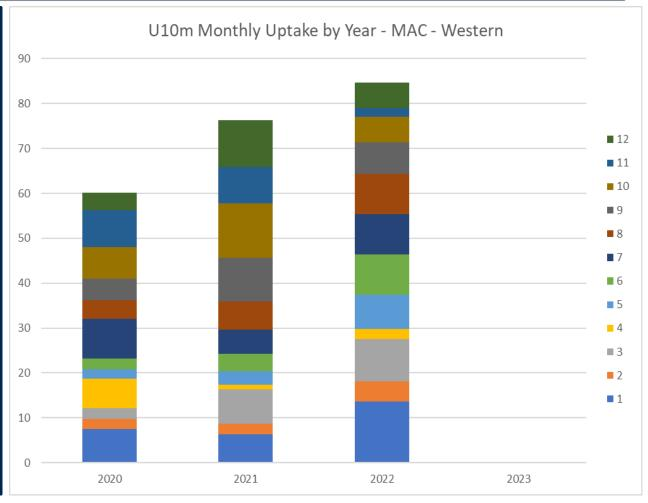
\*Allocation\* = 7.91t

Catch limit = 2t

Current uptake = 0t

## Mackerel Western





...ambitious for our seas and coasts

# U10: \*Allocation\* = 806t Catch limit = 10t

Current uptake = 0t

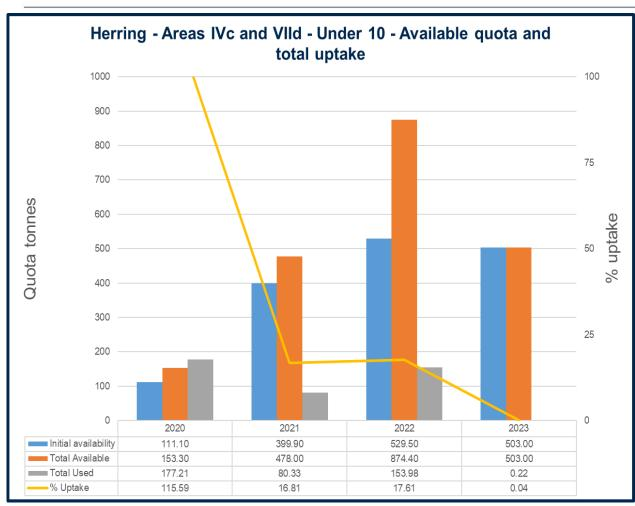
O10:

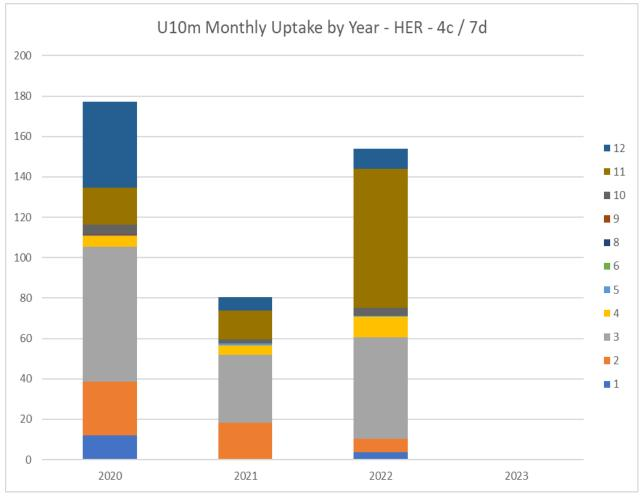
\*Allocation\* = 268.14t

Catch limit = 10t

Current uptake = 0t

# Herring 4c / 7d





...ambitious for our seas and coasts

#### **U10**:

\*Allocation\* = 503t
Catch limit = 50t
Current uptake = 0.22t

#### <u>O10:</u>

\*Allocation\* = 134.01t
Catch limit = 50t
Current uptake = 0t



Please remember you can get in touch with me regarding catch limits – Email, Text or Call....

# **Katie James:**

07747638655

inshorequotamanager@marinemanagement.org.uk





# **Useful Links**

**Uptake Statistics** 

https://www.gov.uk/government/statistical-data-sets/quota-use-statistics

#### **Catch limits**

Under-10m <a href="https://www.gov.uk/government/publications/current-catch-limits-10-metres-and-under-pool">https://www.gov.uk/government/publications/current-catch-limits-10-metres-and-under-pool</a>

Over-10m <a href="https://www.gov.uk/government/publications/current-catch-limits-over-10-metre-non-sector-pool">https://www.gov.uk/government/publications/current-catch-limits-over-10-metre-non-sector-pool</a>

### **Trading**

https://www.gov.uk/government/publications/fishing-quota-trading-andswaps

Catch limit consultation (front page of MMO website during last 7-10 days of each month)

https://www.gov.uk/government/organisations/marine-management-organisation

