

# Air Quality and Dust Monitoring Monthly Report - November 2022

Warwick District Council



High Speed Two (HS2) Limited has been tasked by the Department for Transport (DfT) with managing the delivery of a new national high speed rail network. It is a non-departmental public body wholly owned by the DfT.

High Speed Two (HS2) Limited, Two Snowhill Snow Hill Queensway Birmingham B4 6GA

Telephone: 08081 434 434

General email enquiries: HS2enquiries@hs2.org.uk

Website: www.gov.uk/hs2

A report prepared by EWCs and MWCCs on behalf of HS2 Ltd.

High Speed Two (HS2) Limited has actively considered the needs of blind and partially sighted people in accessing this document. The text will be made available in full on the HS2 website. The text may be freely downloaded and translated by individuals or organisations for conversion into other accessible formats. If you have other needs in this regard please contact High Speed Two (HS2) Limited.

© High Speed Two (HS2) Limited, 2021, except where otherwise stated.

Copyright in the typographical arrangement rests with High Speed Two (HS2) Limited.

This information is licensed under the Open Government Licence v2.0. To view this licence, visit www.nationalarchives.gov.uk/doc/open-governmentlicence/ version/2 **OGL** or write to the Information Policy Team, The National Archives, Kew, London TW9 4DU, or e-mail: psi@nationalarchives.gsi.gov.uk. Where we have identified any third-party copyright information you will need to obtain permission from the copyright holders concerned.



Printed in Great Britain on paper containing at least 75% recycled fibre.

### **Monthly Summary**

- 1.1.1 This Summary Report is published in fulfilment of commitments detailed in the High Speed Rail (London-West Midlands) Environmental Minimum Requirements, Annex 1: Code of Construction Practice, for the nominated undertaker to present the results of air quality and dust monitoring undertaken in Warwick District (WDC) during November 2022.
- 1.1.2 Figures 1 to Figure 3 in Appendix A indicates the current worksites together with the dust monitoring locations for November 2022.
- 1.1.3 This summary should be read in conjunction with the overview monitoring report monthly available from <a href="www.gov.uk/government/collections/monitoring-the-environmental-effects-of-hs2">www.gov.uk/government/collections/monitoring-the-environmental-effects-of-hs2</a>, which highlights: the applicable standards and guidance, as well as the air quality and dust monitoring methodologies to be implemented by nominated undertakers throughout construction.
- 1.1.4 The current worksites as presented in Appendix A, Figures 1 3, include:

#### The East Lodge Stoneleigh Park site (Sublot 2A2)

- · Topsoil stripping;
- Haul roads construction; and
- Earthworks cutting (transporting material to River Leam embankment via haul road).

#### **Burton Green Tunnel (Sublot 2B2)**

- Construction of the haul road and compound at the South Portal;
- Earthworks in the vicinity of Hodgetts Lane; and
- Removal of tree roots and vegetation from North Cromwell Lane to Waste Lane.

#### Welsh Road Underbridge Satellite Compound (Sublot 2AS)

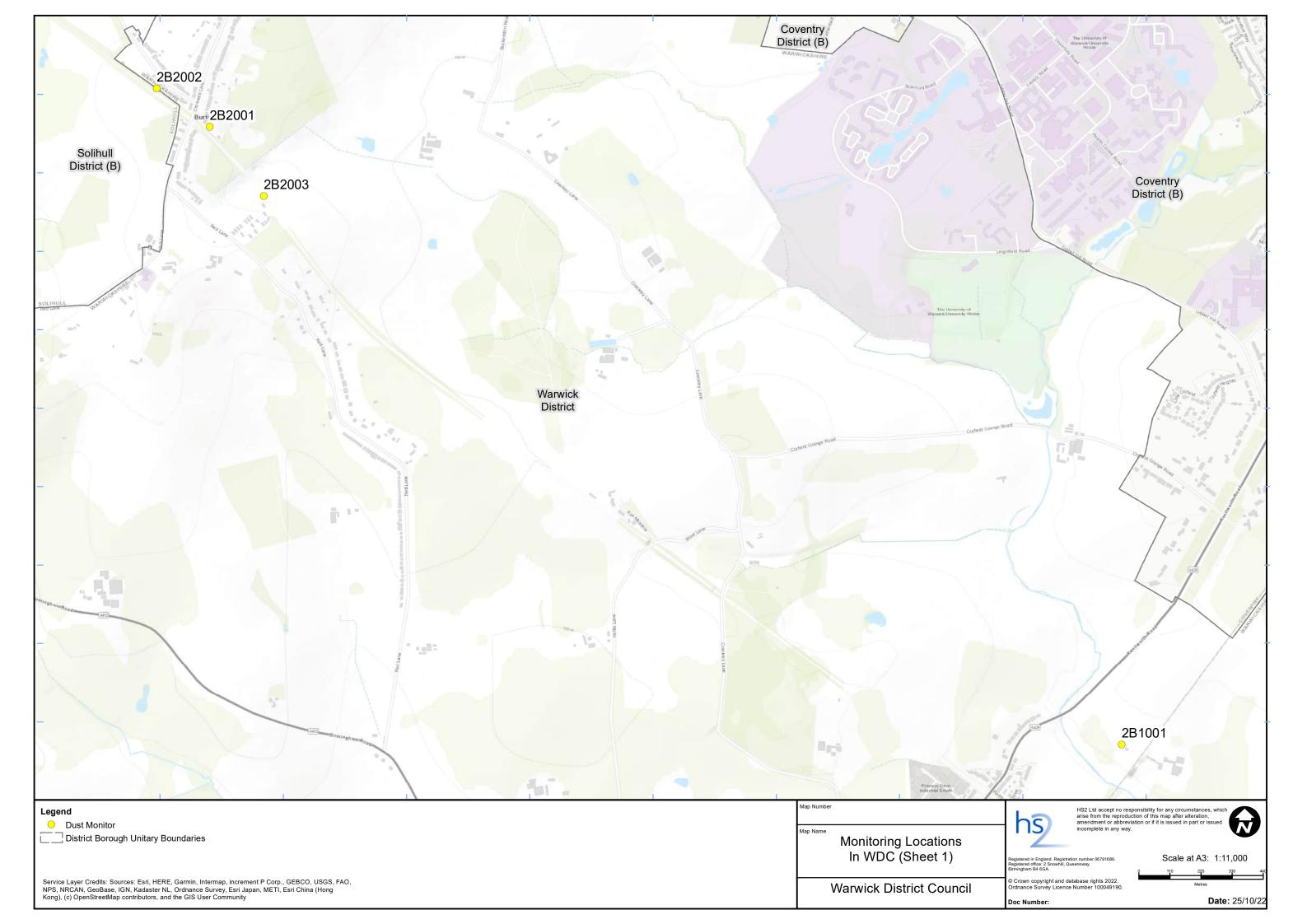
- · Compound extension;
- Crossing construction and road widening;
- Subsoil stockpile; and
- Earthworks cutting.

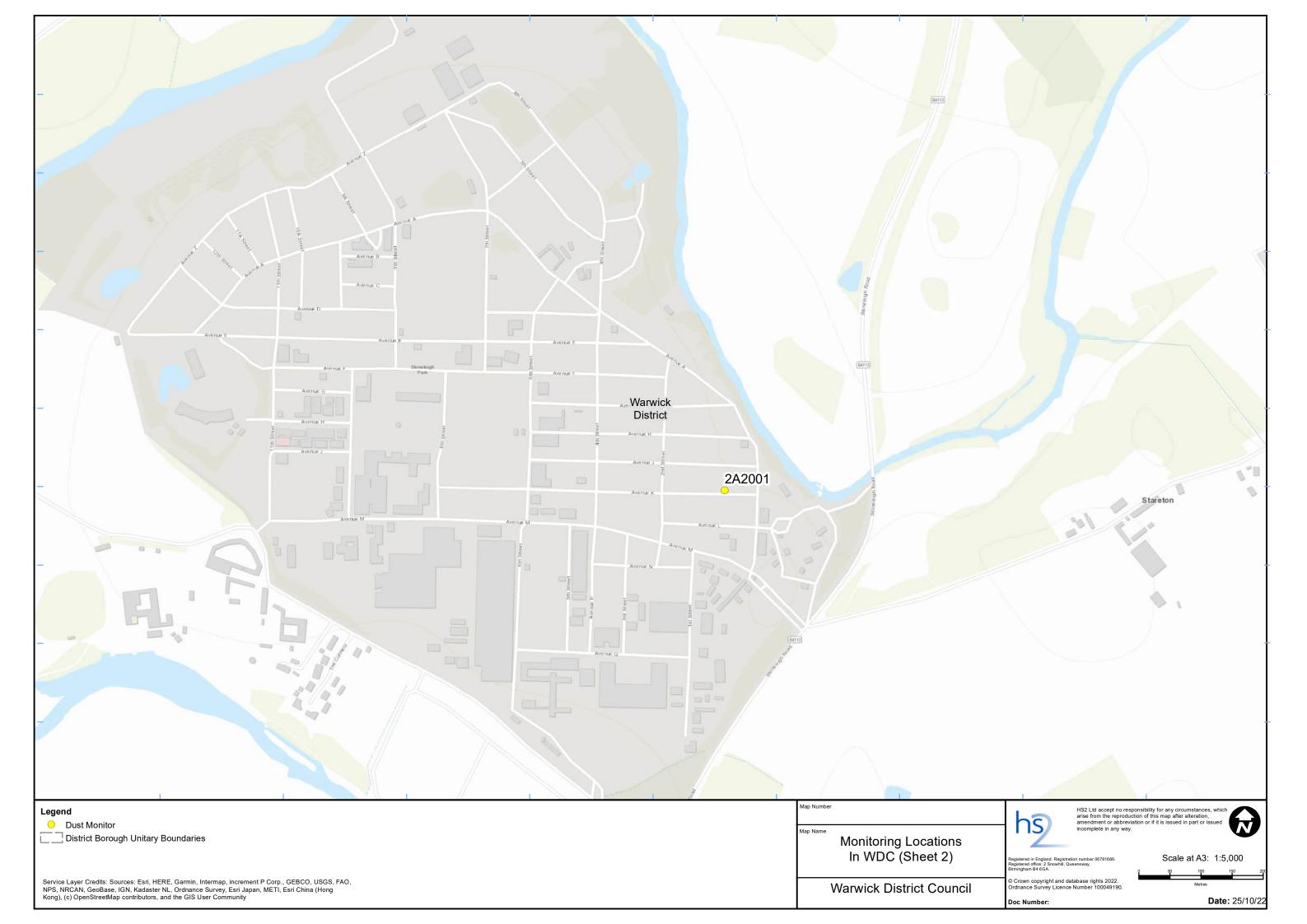
#### A429 Kenilworth Road Overbridge (Sublot 2B1)

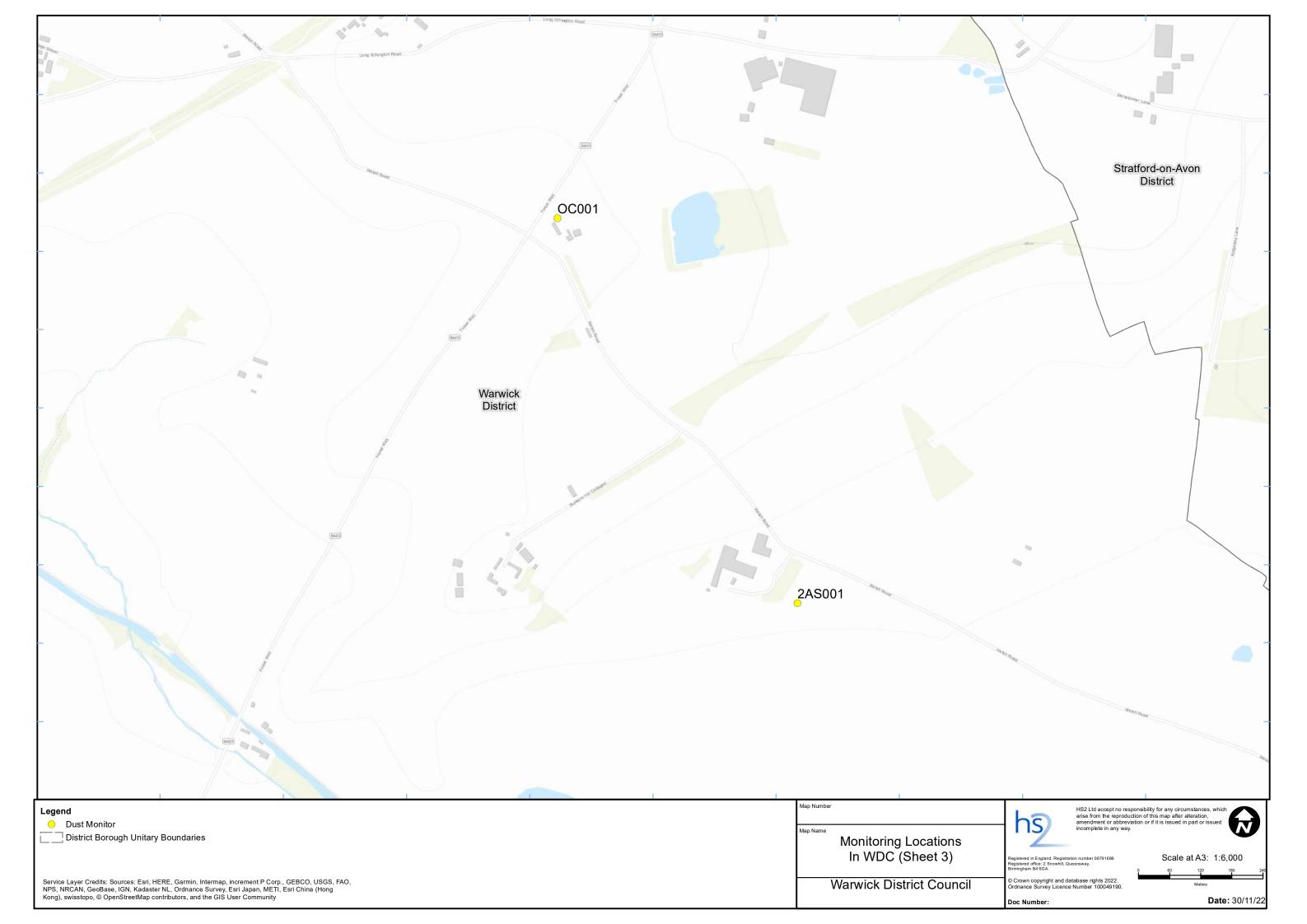
- Soil stripping;
- · Stockpiling; and
- Temporary drainage construction.
- 1.1.5 Eight (8) dust monitors are installed at worksites, where works are underway. These sites returned a low to medium dust risk rating.
- 1.1.6 Dust monitoring location and results are presented in Appendix B, Table 1, together with line charts of monthly data from the dust monitors presented in Figure 4. All continuous dust monitoring is undertaken using indicative monitors. Despite being Environment Agency (MCERTS) certified, indicative monitors carry a higher level of uncertainty than reference monitors, and therefore cannot be strictly compared with Air Quality Standards for human health and the environment. The purpose of the monitoring undertaken is to ensure the effectiveness of the on-site mitigations.
- 1.1.7 The trigger level for  $PM_{10}$  concentrations of 190  $\mu$ g/m³, over a 1-hour period, in accordance with the updated guidance document 'Guidance on Monitoring in the Vicinity of Demolition and Construction Sites (October 2018)' has been applied.
- 1.1.8 There was no (0) dust trigger alert recorded during the monitoring period (November 2022).
- 1.1.9 Data capture was below 90% at monitor 2B2002 due to power supply issues. The batteries have been replaced to prolong operational periods, and a long-term solution is currently being investigated. Monitor 2B2001 was decommissioned during the month due to changes in construction activities.
- 1.1.10 There were no (0) complaints received during this reporting period (November 2022).

## **Appendix A – Worksites and Monitoring Locations**

Figures 1 - 3: Worksites and Monitoring Locations within the WDC







## **Appendix B – Dust Monitoring Results**

Table 1: Dust Monitoring Locations and November 2022 Results

Monitoring site ID	Coordinates (X,Y)	Location description	Dust risk rating for site	Monitoring site active during period	Change to site since previous period report	Mean 1-hour PM <sub>10</sub> concentration (μg/m³)	Minimum 1- hour PM <sub>10</sub> concentration (μg/m³)	Maximum 1- hour PM <sub>10</sub> concentration (μg/m³)	Number of 1- hour periods exceeding trigger level of 190 µg/m³	Data capture (%)
2A2001	432798, 271434	East Lodge, Stoneleigh Park	М	Yes	Yes	5.5	0.1	38.8	0	97.5
2B2001	426960, 275882	Sublot 2B2, at nearest sensitive receptor on Cromwell Lane	М	Yes	No	1.5	0.1	41.0	0	47.1
2B2002	426772, 276017	Sublot 2B2, at nearest sensitive receptor on Hodgetts Lane	М	Yes	No	3.5	0.1	20.4	0	53.9
2B2003	427151, 275637	Sublot 2B2, at Broadwell Woods Caravan Park	М	Yes	No	10.7	1.0	90.5	0	100.0
2B1001	430183, 273698	Sublot 2B1, at Brookview Farm, Millburn Grange	М	Yes	No	4.5	0.1	33.3	0	83.2
2AS001	437574, 264500	Sublot 2AS, at Welsh Road Farm	М	Yes	No	3.4	0.1	17.3	0	96.8
OC001	437111, 265242	Springhill Cottages, Offchurch Cutting	М	Yes	No	6.7	0.1	29.0	0	99.9
CUB001	434 <sup>12</sup> 4, 270273	Sublot 2A2, at Furzon Hill Cottages	М	Yes	No	0.6	0.1	13.6	0	41.5

Figure 4: Construction dust 1-hour mean indicative PM<sub>10</sub> concentration for all dust monitors

