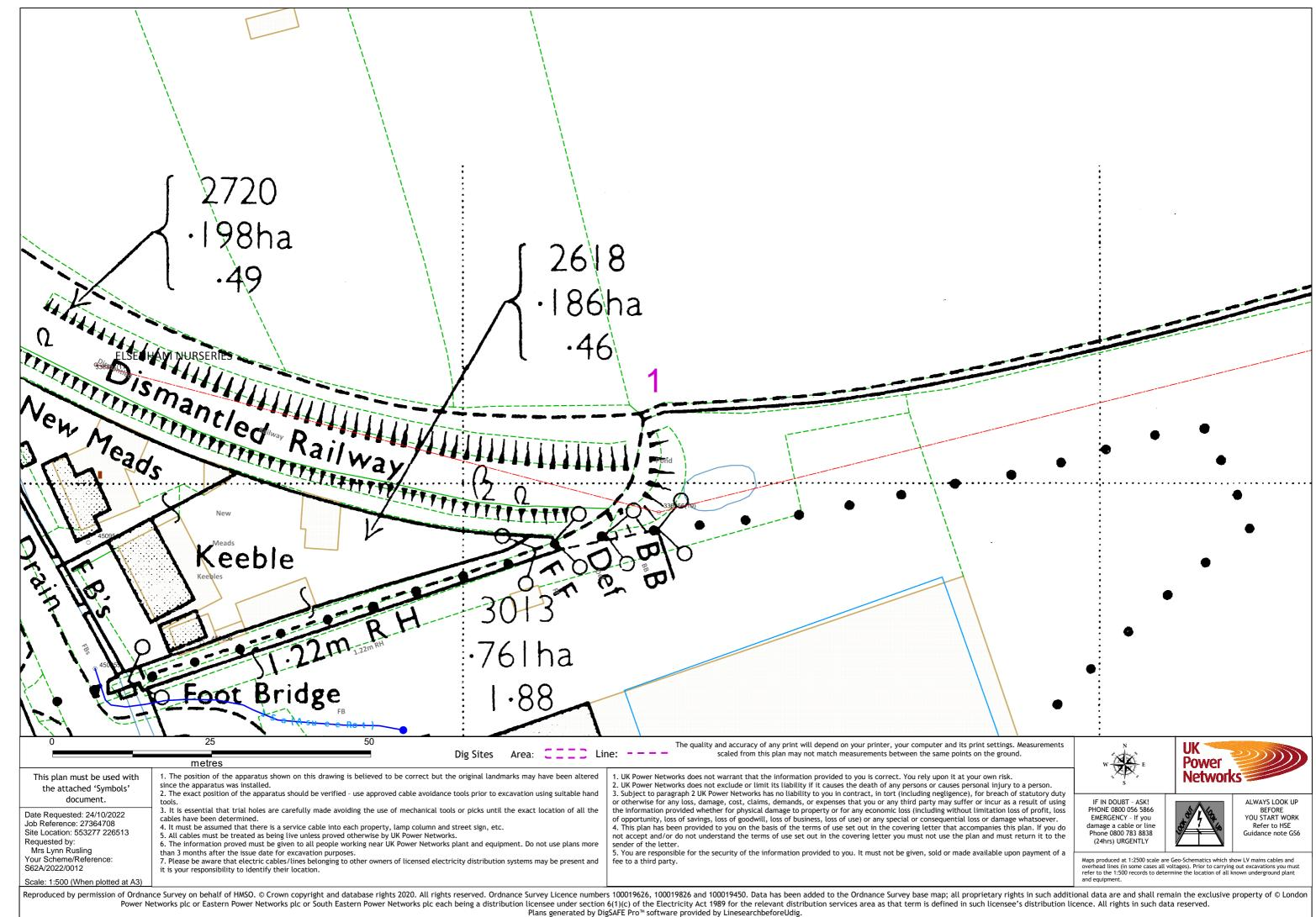
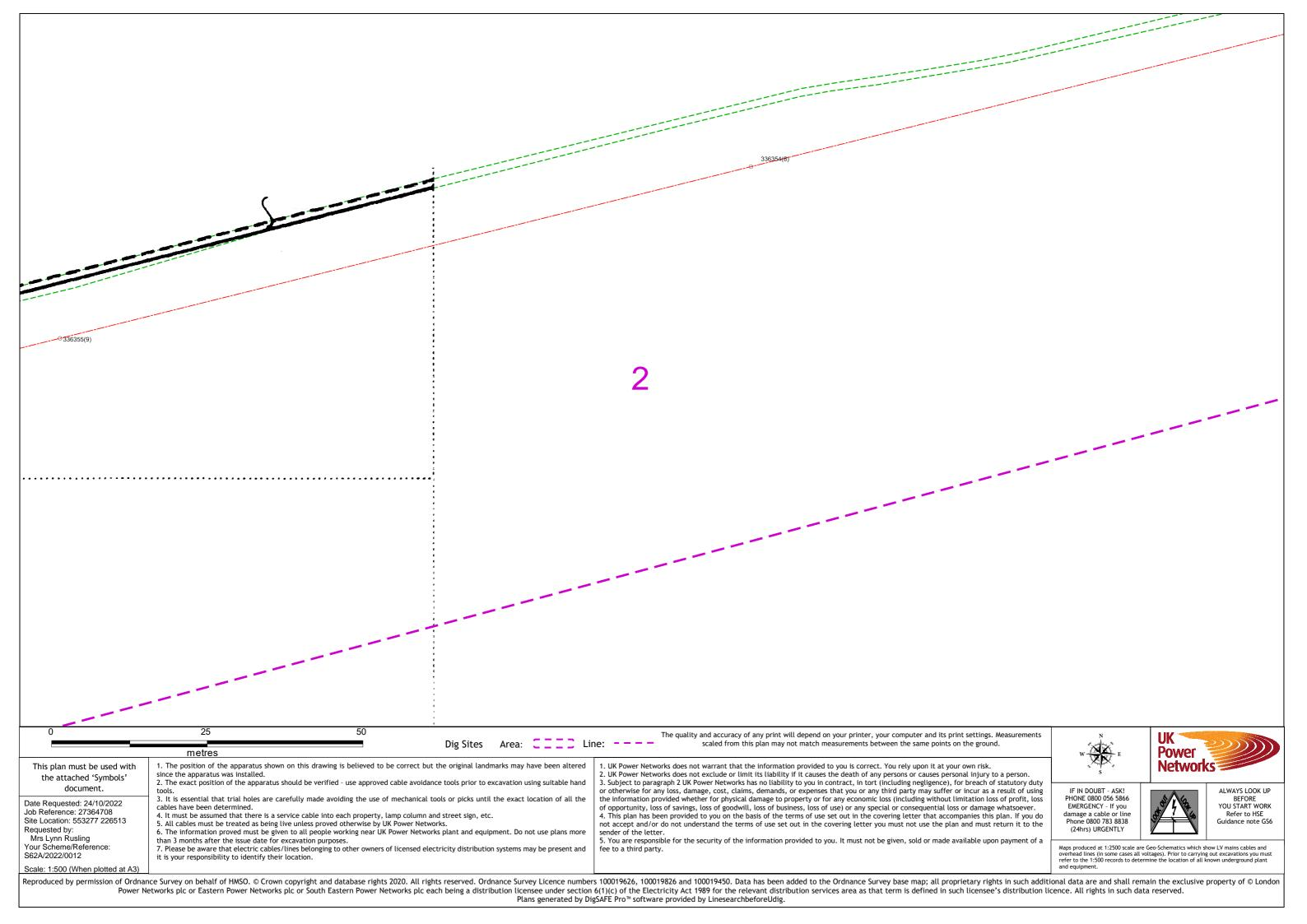



Power Networks plc or Eastern Power Networks plc or South Eastern Power Networks plc each being a distribution licensee under section 6(1)(c) of the Electricity Act 1989 for the relevant distribution services area as that term is defined in such licensee's distribution licensee. All rights in such data reserved. Plans generated by DigSAFE Pro™ software provided by LinesearchbeforeUdig.

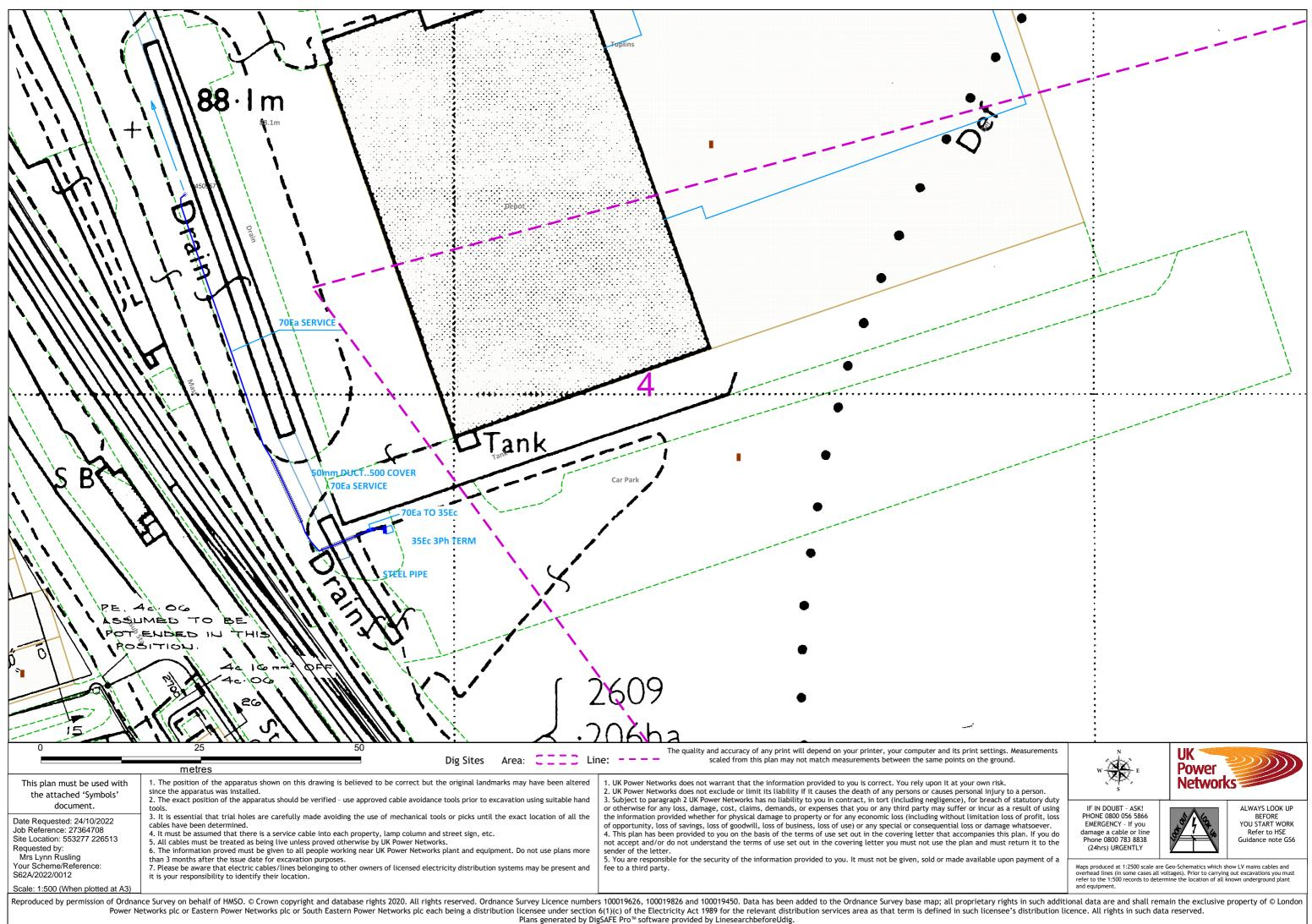




		3
0	25 50 Dig Sites Area: CIIC Line	The quality and accuracy of any print will depend on your printer, your computer and its print setti e: scaled from this plan may not match measurements between the same points on the g
This plan must be used with	metres         original landmarks may have been altered           1. The position of the apparatus shown on this drawing is believed to be correct but the original landmarks may have been altered	
This plan must be used with the attached 'Symbols' document. Date Requested: 24/10/2022 Job Reference: 27364708 Site Location: 553277 226513 Requested by: Mrs Lynn Rusling Your Scheme/Reference: S62A/2022/0012 Scale: 1:500 (When plotted at A3)	<ul> <li>since the apparatus was installed.</li> <li>2. The exact position of the apparatus should be verified - use approved cable avoidance tools prior to excavation using suitable hand tools.</li> <li>3. It is essential that trial holes are carefully made avoiding the use of mechanical tools or picks until the exact location of all the cables have been determined.</li> <li>4. It must be assumed that there is a service cable into each property, lamp column and street sign, etc.</li> <li>5. All cables must be treated as being live unless proved otherwise by UK Power Networks.</li> <li>6. The information proved must be given to all people working near UK Power Networks plant and equipment. Do not use plans more than 3 months after the issue date for excavation purposes.</li> <li>7. Please be aware that electric cables/lines belonging to other owners of licensed electricity distribution systems may be present and it is your responsibility to identify their location.</li> </ul>	1. UK Power Networks does not warrant that the information provided to you is correct. You rely upon it at your own r 2. UK Power Networks does not exclude or limit its liability if it causes the death of any persons or causes personal inj 3. Subject to paragraph 2 UK Power Networks has no liability to you in contract, in tort (including negligence), for brea or otherwise for any loss, damage, cost, claims, demands, or expenses that you or any third party may suffer or incur the information provided whether for physical damage to property or for any economic loss (including without limitatio of opportunity, loss of savings, loss of goodwill, loss of business, loss of use) or any special or consequential loss or dar 4. This plan has been provided to you on the basis of the terms of use set out in the covering letter that accompanies not accept and/or do not understand the terms of use set out in the covering letter. 5. You are responsible for the security of the information provided to you. It must not be given, sold or made available fee to a third party.
Reproduced by permission of Ordnam Power Ne	ce Survey on behalf of HMSO. © Crown copyright and database rights 2020. All rights reserved. Ordnance Survey Licence numbers tworks plc or Eastern Power Networks plc or South Eastern Power Networks plc each being a distribution licensee under section 6 Plans generated by Dig	100019626, 100019826 and 100019450. Data has been added to the Ordnance Survey base map; all proprietary 5(1)(c) of the Electricity Act 1989 for the relevant distribution services area as that term is defined in such licer SAFE Pro <sup>™</sup> software provided by LinesearchbeforeUdig.




y rights in such additional data are and shall remain the exclusive property of  $\mbox{\sc S}$  London ensee's distribution licence. All rights in such data reserved.




		1	
		4 1	
		1	
		1	
		c L	
		•	
		1	
		:	
		:	
		•	
		• •	
			_
			5
	• • • • • • • • • • • • • • • • • • • •	•	J
· · · ·			
	•		
		÷	
0	25 50		The quality and accuracy of any print will depend on your printer, your computer and its print setting
		Dig Sites Area:	ne: scaled from this plan may not match measurements between the same points on the grou
	metres		
This plan must be used with	1. The position of the apparatus shown on this drawing is believed to be correct bu	t the original landmarks may have been altered	1. UK Power Networks does not warrant that the information provided to you is correct. You rely upon it at your own risk.
the attached 'Symbols'	since the apparatus was installed.		2. UK Power Networks does not exclude or limit its liability if it causes the death of any persons or causes personal injury
document.	<ol><li>The exact position of the apparatus should be verified - use approved cable avoidatools.</li></ol>	nce tools prior to excavation using suitable hand	3. Subject to paragraph 2 UK Power Networks has no liability to you in contract, in tort (including negligence), for breach or otherwise for any loss, damage, cost, claims, demands, or expenses that you or any third party may suffer or incur as
	3. It is essential that trial holes are carefully made avoiding the use of mechanical	tools or picks until the exact location of all the	the information provided whether for physical damage to property or for any economic loss (including without limitation la
Date Requested: 24/10/2022 Job Reference: 27364708	cables have been determined.		of opportunity, loss of savings, loss of goodwill, loss of business, loss of use) or any special or consequential loss or damage
Site Location: 553277 226513	<ol> <li>It must be assumed that there is a service cable into each property, lamp column a</li> <li>All cables must be treated as being live unless proved otherwise by UK Power Netw</li> </ol>	ina street sign, etc. orks.	4. This plan has been provided to you on the basis of the terms of use set out in the covering letter that accompanies thin ot accept and/or do not understand the terms of use set out in the covering letter you must not use the plan and must
Requested by:	6. The information proved must be given to all people working near UK Power Netwo	rks plant and equipment. Do not use plans more	sender of the letter.
Mrs Lynn Rusling Your Scheme/Reference:	than 3 months after the issue date for excavation purposes.		5. You are responsible for the security of the information provided to you. It must not be given, sold or made available up
Your Scheme/Reference: S62A/2022/0012	<ol><li>Please be aware that electric cables/lines belonging to other owners of licensed ele it is your responsibility to identify their location.</li></ol>	ectricity distribution systems may be present and	fee to a third party.
Scale: 1:500 (When plotted at A3)	is a year responsibility to identify their totation.		

Scale: 1:500 (When plotted at A3)

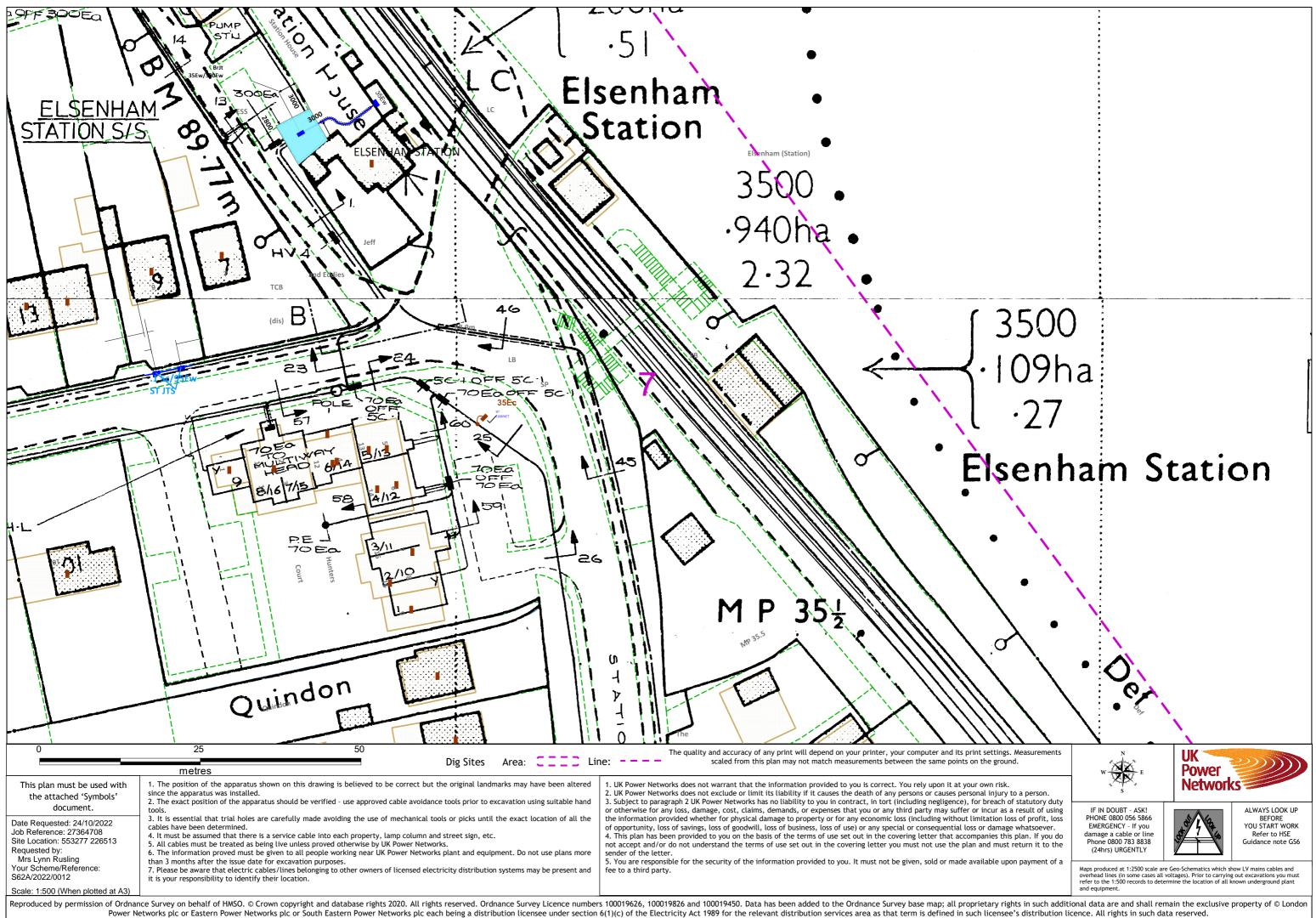
Reproduced by permission of Ordnance Survey on behalf of HMSO. © Crown copyright and database rights 2020. All rights reserved. Ordnance Survey Licence numbers 100019626, 100019826 and 100019450. Data has been added to the Ordnance Survey base map; all proprietary rights in such additional data are and shall remain the exclusive property of © London Power Networks plc or Eastern Power Networks plc or South Eastern Power Networks plc each being a distribution licensee under section 6(1)(c) of the Electricity Act 1989 for the relevant distribution services area as that term is defined in such licensee's distribution licence. All rights in such data reserved. Plans generated by DigSAFE Pro<sup>™</sup> software provided by LinesearchbeforeUdig.



0       25       50       Dig Sites       Area:       Correct Number of the apparatus shown on this drawing is believed to be correct but the original landmarks may have been altered since the apparatus shown on this drawing is believed to be correct but the original landmarks may have been altered since the apparatus should be verified - use approved cable avoidance tools prior to excavation using suitable hand tools.       1. UK Power Networks does not warrant that the information provided to you is correct. You rely upon it at your own is solute or init its liability if it causes the death of any persons or causes personal to be orderwise for any loss, damage, corest, claims, demands, or expenses that you or any third party may suffer or including negligence), for bre orderwise for any loss, damage, corest, claims, demands, or expenses that you or any third party may suffer or including negligence). For bre cause the eable since the cable into each property, lamp column and street sign, etc.       1. UK Power Networks does not warrant that the information provided to you is correct. You rely upon it at your own any third party may suffer or including negligence). For bre orderwise for any loss, damage, corest, claims, demands, or expenses that you or any third party may suffer or invise for any loss, damage, corest, claims, demands, or expenses that you or any there is a service cable into each property, lamp column and street sign, etc.         3. All cables must be treated as being live unless proved duterwise by UK Power Networks.       6. The information proved must be given to all people working near UK Power Networks plant and equipment. Do not use plans more for the security of the information provided to you. It must not be given, sold or made available for the issue set to us in the covering letter you use tout in the covering letters.         9.			6	
Dig Sites       Area:       C = = = 0       Intervalues of your your muter your empeted with the attached 'Symbols' document.         This plan must be used with the attached 'Symbols' document.       1. The position of the apparatus should be verified - use approved cable avoidance tools prior to excavation using suitable hand document.       1. UK Power Networks does not exclude or limit its liability of to causes the death of any persons or causes personal in tools.         Date Requested: 24/10/2022 Job Reference: 27364708 Site Location: 553277 226513 Requested by:       3. It is essential that trial holes are carefully made avoiding the use of mechanical tools or picks until the exact location of all the covering letter that accompanie 5. All cables must be treated as being live unless proved otherwise by UK Power Networks lant and equipment. Do not use plans more your on the covering letter you must not use the plan and the provided to you. It must not be given, sold or made available or the covering letter you must not use the plan and the provided to you. It must not be given, sold or made available or the covering letter you must not use the plan and the provided to you. It must not be given, sold or made available or the provided to you. It must not be given, sold or made available or the or any provided to you. It must not be given, sold or made available or the provided to you. It must not be given, sold or made available for the covering letter you.	0	25	50	
This plan must be used with the attached 'Symbols' document.1. The position of the apparatus shown on this drawing is believed to be correct but the original landmarks may have been altered ince the apparatus was installed.1. UK Power Networks does not warrant that the information provided to you is correct. You rely upon it at your own since the apparatus was installed.Date Requested: 24/10/2022 Job Reference: 27364708 Site Location: 553277 226513 Requested by: Mrs Lynn Rusling Your Scheme/Reference:1. UK Power Networks does not warrant that the information provided to you is correct. You rely upon it at your own since the apparatus was installed.0. The position of the apparatus shown on this drawing is believed to be correct but the original landmarks may have been altered ince the apparatus was installed.1. UK Power Networks does not warrant that the information provided to you is correct. You rely upon it at your own since the apparatus was installed.Date Requested: 24/10/2022 Job Reference: Or U Scheme/Reference:1. UK Power Networks does not warrant that the information provided to you is correct. You rely upon it at your own since the apparatus was installed.1. UK Power Networks does not warrant that the information provided to you is correct.1. UK Power Networks does not warrant that the information provided to you is correct.2. The exact position of the apparatus shown on this drawing is believed to be correct but the original landmarks may have been altered tools.3. Subject to paragraph 2 UK Power Networks does not warrant that the information provided to you is correct. You rely upon it at your own since the apparatus was installed.4. It must be assumed that trial holes are carefully made avoiding the use of mechanical tools or picks				
Scale: 1:500 (When plotted at A3)	the attached 'Symbols' document. Date Requested: 24/10/2022 Job Reference: 27364708 Site Location: 553277 226513 Requested by: Mrs Lynn Rusling Your Scheme/Reference: S62A/2022/0012	<ol> <li>The position of the apparatus shot since the apparatus was installed.</li> <li>The exact position of the apparatu tools.</li> <li>It is essential that trial holes are cables have been determined.</li> <li>It must be assumed that there is a</li> <li>All cables must be treated as being</li> <li>The information proved must be gi than 3 months after the issue date for 7. Please be aware that electric cables</li> </ol>	2. UK Power Networks does not exclude or limit its liability if it causes the death of any persons or causes per 3. Subject to paragraph 2 UK Power Networks has no liability to you in contract, in tort (including negligence), or otherwise for any loss, damage, cost, claims, demands, or expenses that you or any third party may suffer the information provided whether for physical damage to property or for any economic loss (including without to even cable into each property, lamp column and street sign, etc. te unless proved otherwise by UK Power Networks. to to all people working near UK Power Networks plant and equipment. Do not use plans more cavation purposes.	sonal ir for bre or incu limitat ss or da mpanie an and




rights in such additional data are and shall remain the exclusive property of  $\ensuremath{\mathbb{S}}$  London see's distribution licence. All rights in such data reserved.



Plans generated by DigSAFE Pro™ software provided by LinesearchbeforeUdig.

· · ·			
*	•		
•	· · · · · · · · · · · · · · · · · · ·		
25Ec 10 UNLES ALL SERVICE R	N THIS SHEET ARE DS OTHERWISE SHOWN DUTE'S ARE APPROX I SERVICE CARDS DE UNKNOWN		8
0	25	50	<b>T</b> I
	metres		ne: The quality and accuracy of any print will depend on your printer, your computer and its print sett scaled from this plan may not match measurements between the same points on the g
This plan must be used with the attached 'Symbols' document.	1. The position of the apparatus shown on this d since the apparatus was installed.	rawing is believed to be correct but the original landmarks may have been altered verified - use approved cable avoidance tools prior to excavation using suitable hand	1. UK Power Networks does not warrant that the information provided to you is correct. You rely upon it at your own 2. UK Power Networks does not exclude or limit its liability if it causes the death of any persons or causes personal in 3. Subject to paragraph 2 UK Power Networks has no liability to you in contract, in tort (including negligence), for bread or otherwise for any loss, damage, cost, claims, demands, or expenses that you or any third party may suffer or incu
Date Requested: 24/10/2022 Job Reference: 27364708 Site Location: 553277 226513 Requested by: Mrs Lynn Rusling Your Scheme/Reference:	<ol> <li>It is essential that trial holes are carefully ma cables have been determined.</li> <li>It must be assumed that there is a service cabl 5. All cables must be treated as being live unless 6. The information proved must be given to all pe than 3 months after the issue date for excavation</li> </ol>	eople working near UK Power Networks plant and equipment. Do not use plans more	the information provided whether for physical damage to property or for any economic loss (including without limitati of opportunity, loss of savings, loss of goodwill, loss of business, loss of use) or any special or consequential loss or da 4. This plan has been provided to you on the basis of the terms of use set out in the covering letter that accompanie not accept and/or do not understand the terms of use set out in the covering letter you must not use the plan and r sender of the letter. 5. You are responsible for the security of the information provided to you. It must not be given, sold or made availabl fee to a third party.
S62A/2022/0012	it is your responsibility to identify their location.		
		uth Eastern Power Networks plc each being a distribution licensee under section	L rs 100019626, 100019826 and 100019450. Data has been added to the Ordnance Survey base map; all proprietar ι 6(1)(c) of the Electricity Act 1989 for the relevant distribution services area as that term is defined in such lice igSAFE Pro™ software provided by LinesearchbeforeUdig.



y rights in such additional data are and shall remain the exclusive property of  $\mbox{\sc S}$  London ensee's distribution licence. All rights in such data reserved.

0	25 50 metres	) Dig Sites	Area: CIIC		uality and accuracy of any print will depend on your printer, your computer and its print settings scaled from this plan may not match measurements between the same points on the grour
This plan must be used with the attached 'Symbols' document.	<ol> <li>The position of the apparatus shown on this drawing is belie since the apparatus was installed.</li> <li>The exact position of the apparatus should be verified - use ap tools.</li> </ol>	oproved cable avoidance tools prior to e	xcavation using suitable har	<ul> <li>2. UK Power Networks doe</li> <li>3. Subject to paragraph 2 or otherwise for any loss,</li> </ul>	es not warrant that the information provided to you is correct. You rely upon it at your own risk. es not exclude or limit its liability if it causes the death of any persons or causes personal injury UK Power Networks has no liability to you in contract, in tort (including negligence), for breach or , damage, cost, claims, demands, or expenses that you or any third party may suffer or incur as
Date Requested: 24/10/2022 Job Reference: 27364708 Site Location: 553277 226513 Requested by: Mrs Lynn Rusling Your Scheme/Reference: S62A/2022/0012	<ol> <li>It is essential that trial holes are carefully made avoiding the cables have been determined.</li> <li>It must be assumed that there is a service cable into each pro</li> <li>All cables must be treated as being live unless proved otherwide.</li> <li>The information proved must be given to all people working of than 3 months after the issue date for excavation purposes.</li> <li>Please be aware that electric cables/lines belonging to other of it is your responsibility to identify their location.</li> </ol>	perty, lamp column and street sign, etc. ise by UK Power Networks. lear UK Power Networks plant and equip	oment. Do not use plans mo	of opportunity, loss of sav 4. This plan has been pro not accept and/or do not sender of the letter. 5. You are responsible for	whether for physical damage to property or for any economic loss (including without limitation lo vings, loss of goodwill, loss of business, loss of use) or any special or consequential loss or damage wided to you on the basis of the terms of use set out in the covering letter that accompanies this t understand the terms of use set out in the covering letter you must not use the plan and must r the security of the information provided to you. It must not be given, sold or made available up
Scale: 1:500 (When plotted at A3)					
					and 100019450. Data has been added to the Ordnance Survey base map; all proprietary rig

Power Networks plc or Eastern Power Networks plc or South Eastern Power Networks plc each being a distribution licensee under section 6(1)(c) of the Electricity Act 1989 for the relevant distribution services area as that term is defined in such license Plans generated by DigSAFE Pro Software provided by LinesearchbeforeUdig.


9

s. Measurements ind. to a person. of statutory duty a result of using	N W S IF IN DOUBT - ASK!	UK Power Network	ALWAYS LOOK UP
a result of using oss of profit, loss whatsoever. is plan. If you do return it to the on payment of a	IF IN DOUBI - ASK! PHONE 0800 056 5866 EMERGENCY - If you damage a cable or line Phone 0800 783 8838 (24hrs) URGENTLY Maps produced at 1:2500 scale ar overhead lines (in some cases all	e Geo-Schematics which s	BEFORE YOU START WORK Refer to HSE Guidance note GS6
ghts in such additi e's distribution lic	orefer to the 1500 records to det and equipment.	main the exclusive	known underground plant

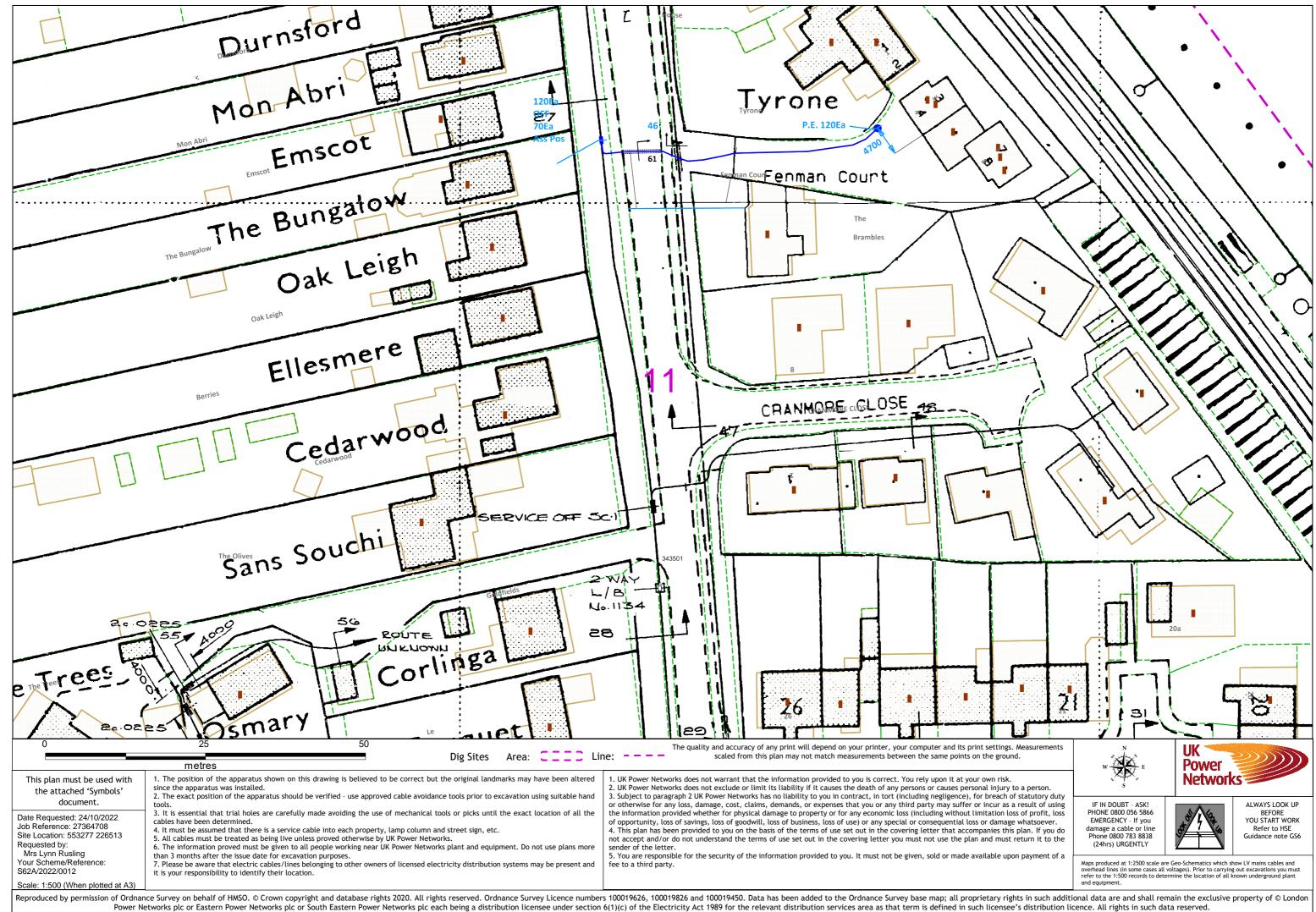
\_\_\_\_

/

		10
0	25 50	The quality and accuracy of any print will depend on your printer, your computer and its print setting
	metres Dig Sites Area: CCCC Lin	e: scaled from this plan may not match measurements between the same points on the gro
This plan must be used with the attached 'Symbols' document. Date Requested: 24/10/2022 Job Reference: 27364708 Site Location: 553277 226513 Requested by: Mrs Lynn Rusling Your Scheme/Reference: S62A/2022/0012 Scale: 1:500 (When plotted at A3)	<ol> <li>The exact position of the apparatus should be verified - use approved cable avoidance tools prior to excavation using suitable hand tools.</li> <li>It is essential that trial holes are carefully made avoiding the use of mechanical tools or picks until the exact location of all the cables have been determined.</li> <li>It must be assumed that there is a service cable into each property, lamp column and street sign, etc.</li> <li>All cables must be treated as being live unless proved otherwise by UK Power Networks.</li> <li>The information proved must be given to all people working near UK Power Networks plant and equipment. Do not use plans more</li> </ol>	<ol> <li>UK Power Networks does not warrant that the information provided to you is correct. You rely upon it at your own ris</li> <li>UK Power Networks does not exclude or limit its liability if it causes the death of any persons or causes personal injur</li> <li>Subject to paragraph 2 UK Power Networks has no liability to you in contract, in tort (including negligence), for breach or otherwise for any loss, damage, cost, claims, demands, or expenses that you or any third party may suffer or incur a the information provided whether for physical damage to property or for any economic loss (including without limitation of opportunity, loss of savings, loss of goodwill, loss of business, loss of use) or any special or consequential loss or dama 4. This plan has been provided to you on the basis of the terms of use set out in the covering letter that accompanies th not accept and/or do not understand the terms of use set out in the covering letter.</li> <li>You are responsible for the security of the information provided to you. It must not be given, sold or made available u fee to a third party.</li> </ol>
Reproduced by permission of Ordnau Power N	nce Survey on behalf of HMSO. © Crown copyright and database rights 2020. All rights reserved. Ordnance Survey Licence numbers etworks plc or Eastern Power Networks plc or South Eastern Power Networks plc each being a distribution licensee under section Plans generated by Dig	s 100019626, 100019826 and 100019450. Data has been added to the Ordnance Survey base map; all proprietary r 6(1)(c) of the Electricity Act 1989 for the relevant distribution services area as that term is defined in such licens SAFE Pro™ software provided by LinesearchbeforeUdig.



rights in such additional data are and shall remain the exclusive property of  $\ensuremath{\mathbb{S}}$  London see's distribution licence. All rights in such data reserved.



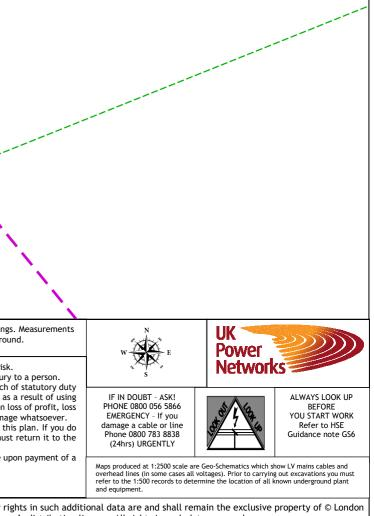
Plans generated by DigSAFE Pro™ software provided by LinesearchbeforeUdig.

•	· · · · · · · · · · · · · · · · · · ·	
		12
0	25 50 Dig Sites Area: CII Li	The quality and accuracy of any print will depend on your printer, your computer and its print settings scaled from this plan may not match measurements between the same points on the grou
This plan must be used with the attached 'Symbols'	metres           1. The position of the apparatus shown on this drawing is believed to be correct but the original landmarks may have been altered since the apparatus was installed.           2. The exact position of the apparatus should be verified - use approved cable avoidance tools prior to excavation using suitable hand	<ol> <li>UK Power Networks does not warrant that the information provided to you is correct. You rely upon it at your own risk</li> <li>UK Power Networks does not exclude or limit its liability if it causes the death of any persons or causes personal injury</li> <li>Subject to paragraph 2 UK Power Networks has no liability to you in contract, in tort (including negligence), for breach</li> </ol>
document. Date Requested: 24/10/2022 Job Reference: 27364708 Site Location: 553277 226513 Requested by: Mrs Lynn Rusling Your Scheme/Reference: S62A/2022/0012 Scale: 1:500 (When plotted at A3)	<ul> <li>tools.</li> <li>3. It is essential that trial holes are carefully made avoiding the use of mechanical tools or picks until the exact location of all the cables have been determined.</li> <li>4. It must be assumed that there is a service cable into each property, lamp column and street sign, etc.</li> <li>5. All cables must be treated as being live unless proved otherwise by UK Power Networks.</li> <li>6. The information proved must be given to all people working near UK Power Networks plant and equipment. Do not use plans more than 3 months after the issue date for excavation purposes.</li> <li>7. Please be aware that electric cables/lines belonging to other owners of licensed electricity distribution systems may be present and it is your responsibility to identify their location.</li> </ul>	or otherwise for any loss, damage, cost, claims, demands, or expenses that you or any third party may suffer or incur as the information provided whether for physical damage to property or for any economic loss (including without limitation l of opportunity, loss of savings, loss of goodwill, loss of business, loss of use) or any special or consequential loss or dama 4. This plan has been provided to you on the basis of the terms of use set out in the covering letter that accompanies th not accept and/or do not understand the terms of use set out in the covering letter you must not use the plan and mus sender of the letter. 5. You are responsible for the security of the information provided to you. It must not be given, sold or made available up fee to a third party.
Reproduced by permission of Ordnan	nce Survey on behalf of HMSO. © Crown copyright and database rights 2020. All rights reserved. Ordnance Survey Licence numbe letworks plc or Eastern Power Networks plc or South Eastern Power Networks plc each being a distribution licensee under section Plans generated by Di	rs 100019626, 100019826 and 100019450. Data has been added to the Ordnance Survey base map; all proprietary ri 6(1)(c) of the Electricity Act 1989 for the relevant distribution services area as that term is defined in such license gSAFE Pro™ software provided by LinesearchbeforeUdig.


W W E	UK Power	
s	Network	S
IF IN DOUBT - ASK! PHONE 0800 056 5866 EMERGENCY - If you damage a cable or line Phone 0800 783 8838 (24hrs) URGENTLY	and for the second	ALWAYS LOOK UP BEFORE YOU START WORK Refer to HSE Guidance note GS6
Maps produced at 1:2500 scale are	e Geo-Schematics which sh	Iow LV mains cables and
	PHONE 0800 056 5866 EMERGENCY - If you damage a cable or line Phone 0800 783 8838 (24hrs) URGENTLY Maps produced at 1:2500 scale ar	IF IN DOUBT - ASK! PHONE 0800 056 5866 EMERGENCY - If you damage a cable or line Phone 0800 783 8838

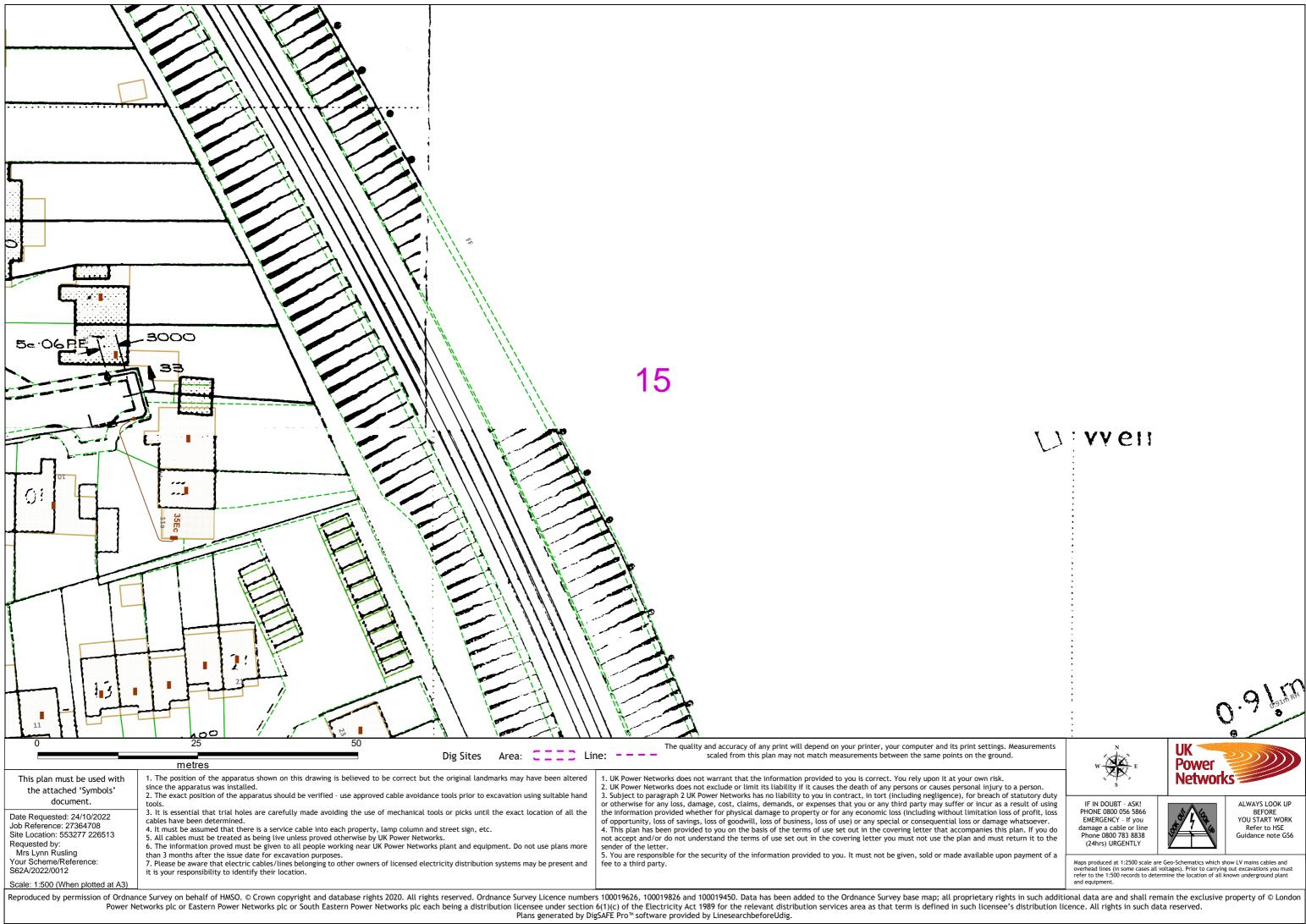
		13
0	25 50 Dig Sites Area: CCCC	Line: The quality and accuracy of any print will depend on your printer, your computer and its print setting scaled from this plan may not match measurements between the same points on the group of the same points on
This plan must be used with		1 LIK Power Networks does not warrant that the information provided to you is served. You solutions it at your sid
This plan must be used with the attached 'Symbols'	<ol> <li>The position of the apparatus shown on this drawing is believed to be correct but the original landmarks may have been alter since the apparatus was installed.</li> <li>The every original landmarks apparatus should be verified, use approved cable avoidance tools prior to every tools of the apparatus should be verified.</li> </ol>	2. UK Power Networks does not exclude or limit its liability if it causes the death of any persons or causes personal injur
document.	2. The exact position of the apparatus should be verified - use approved cable avoidance tools prior to excavation using suitable ha tools. 2. It is exceptial that trial hales are carefully made avoiding the use of mechanical tools or picks until the exact location of all the exact location.	or otherwise for any loss, damage, cost, claims, demands, or expenses that you or any third party may suffer or incur a
Date Requested: 24/10/2022	cables have been determined.	of opportunity, loss of savings, loss of goodwill, loss of business, loss of use) or any special or consequential loss or dama
Site Location: 553277 226513	<ol> <li>It must be assumed that there is a service cable into each property, lamp column and street sign, etc.</li> <li>All cables must be treated as being live unless proved otherwise by UK Power Networks.</li> </ol>	4. This plan has been provided to you on the basis of the terms of use set out in the covering letter that accompanies t
Requested by:	6. The information proved must be given to all people working near UK Power Networks plant and equipment. Do not use plans mo	re sender of the letter.
	than 3 months after the issue date for excavation purposes.	5. You are responsible for the security of the information provided to you. It must not be given, sold or made available u
S62A/2022/0012	7. Please be aware that electric cables/lines belonging to other owners of licensed electricity distribution systems may be present a it is your responsibility to identify their location.	ויש וכב ני מ נווויט שמונץ.
Scale: 1:500 (When plotted at A3)		
· · · · · · · · · · · · · · · · · · ·	→ ance Survey on behalf of HMSO. © Crown copyright and database rights 2020. All rights reserved. Ordnance Survey Licence nu	nbers 100019626, 100019826 and 100019450. Data has been added to the Ordnance Survey base map; all proprietary
Date Requested: 24/10/2022 Job Reference: 27364708 Site Location: 553277 226513 Requested by: Mrs Lynn Rusling Your Scheme/Reference: S62A/2022/0012 Scale: 1:500 (When plotted at A3)	<ul> <li>3. It is essential that trial holes are carefully made avoiding the use of mechanical tools or picks until the exact location of all t cables have been determined.</li> <li>4. It must be assumed that there is a service cable into each property, lamp column and street sign, etc.</li> <li>5. All cables must be treated as being live unless proved otherwise by UK Power Networks.</li> <li>6. The information proved must be given to all people working near UK Power Networks plant and equipment. Do not use plans me than 3 months after the issue date for excavation purposes.</li> <li>7. Please be aware that electric cables/lines belonging to other owners of licensed electricity distribution systems may be present a it is your responsibility to identify their location.</li> </ul>	<ul> <li>the information provided whether for physical damage to property or for any economic loss (including without limita of opportunity, loss of savings, loss of goodwill, loss of business, loss of use) or any special or consequential loss or 4. This plan has been provided to you on the basis of the terms of use set out in the covering letter that accompan not accept and/or do not understand the terms of use set out in the covering letter you must not use the plan and sender of the letter.</li> <li>5. You are responsible for the security of the information provided to you. It must not be given, sold or made availand fee to a third party.</li> </ul>

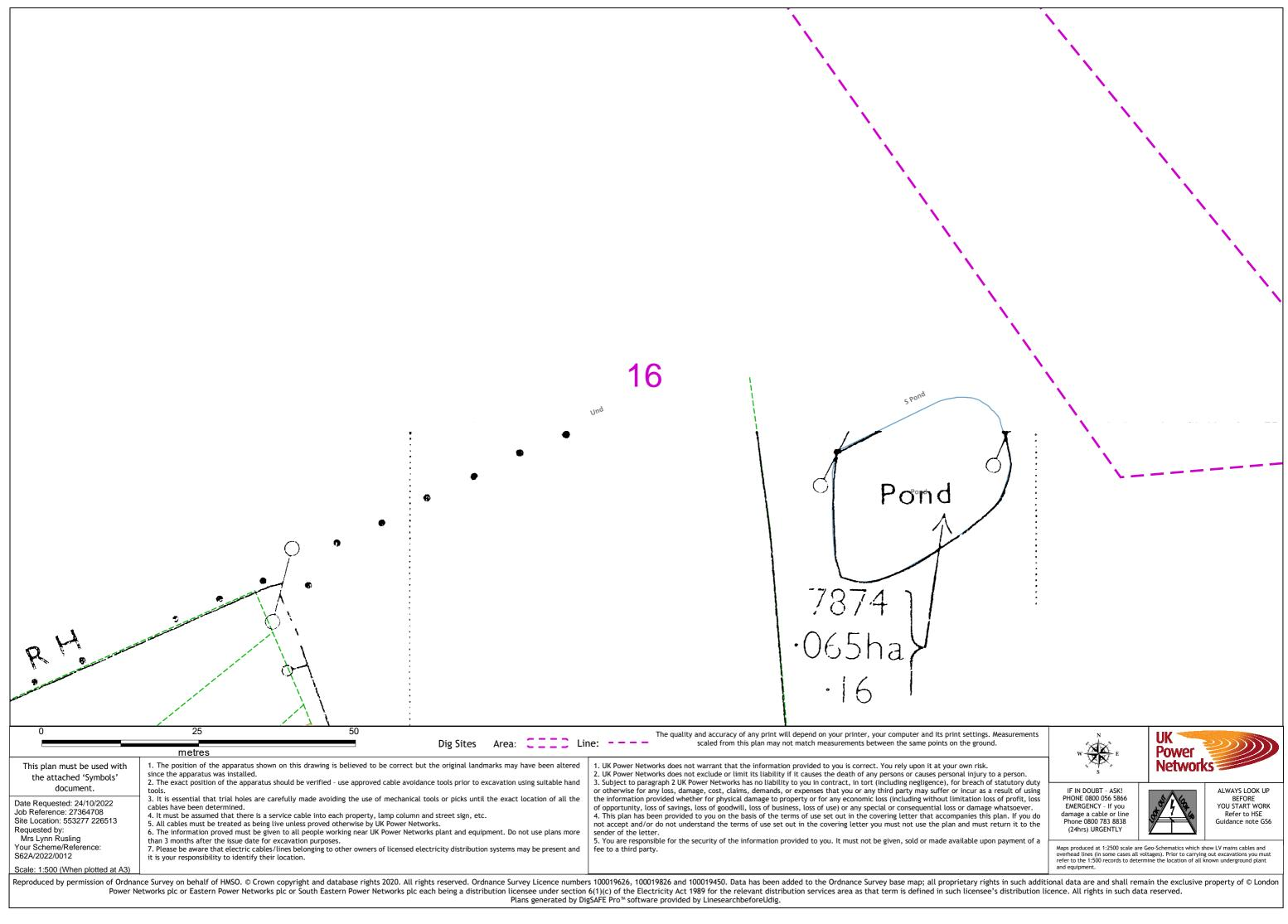
Reproduced by permission of Ordnance Survey on behalf of HMSO. © Crown copyright and database rights 2020. All rights reserved. Ordnance Survey Licence numbers 100019626, 100019826 and 100019450. Data has been added to the Ordnance Survey base map; all proprietary rights in such additional data are and shall remain the exclusive property of © London Power Networks plc or Eastern Power Networks plc or South Eastern Power Networks plc each being a distribution licensee under section 6(1)(c) of the Electricity Act 1989 for the relevant distribution services area as that term is defined in such licensee's distribution licence. All rights in such data reserved. Plans generated by DigSAFE Pro<sup>™</sup> software provided by LinesearchbeforeUdig.



					4		
0	25	50	Dig Sites Area: 🕻	Line:		print will depend on your printer, you n may not match measurements betwa	

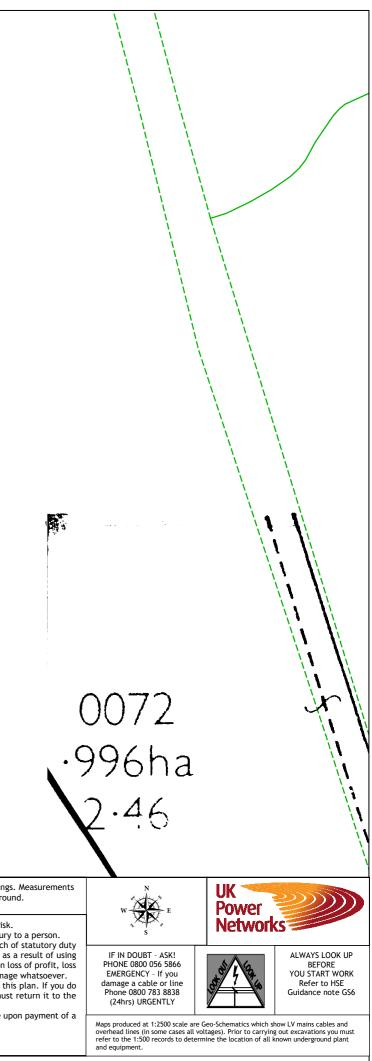






Dig Sites         Area:         Control is a control is plan may not match measurements between the same points on the group of the apparatus shown on this drawing is believed to be correct but the original landmarks may have been altered is ymbols' document.         I. UK Power Networks does not warrant that the information provided to you is correct. You rely upon it at your own risk.           Date Requested: 24/10/2022 Job Reference: 27364708 Site Location: 553277 28613 Requested by: Mrs Lynn Rusling Your Scheme/Reference: S62A/2022/2012         3. It is essential that there is a service cable into each property, lamp column and street sign, eac.         1. It must be assumed that there is a service cable into each property, lamp column and street sign, eac.         1. This plan has been provided to you. It must not be given, sold or made available up risk group is the covering letter rout use the plan and must.           Scale: 1:500 (When plotted at A3)         Requested at A3				
Dig Sites         Area:         Composition         Interposition         Site control of the paperatus shown on this drawing is believed to be correct but the original landmarks may have been altered by the attached 'Symbols' document.         I. We power Networks does not exclude or limit its liability if causes the death of any persons or causes personal injury 3. Subject to paragraph 2 UK Power Networks has no liability to you in contract, in tort (including negligence), for breach tools.           Date Requested: 24/10/2022 Job Reference: 27364708 Site Location: 553277 226513 Requested by:         1. Is essential that trial holes are carefully made avoiding the use of mechanical tools or picks until the exact location of the apparatus not be given to all popple working near UK Power Networks plant and equipment. Do not use plans more than 3 months after the issue date for excavation purposes.         1. UK Power Networks does not exclude or limit its liability if uses of submess, loss of goodwill, loss of business, loss of goodwill, loss of business, loss of use) or any special or consequential loss or damage of the covering letter that accompanies the plan and must the information provided to you. It must not be given, sold or made available up for the security of the information provided to you. It must not be given, sold or made available up for the aparty.           Wire Schwer Networks det at A3         1. Secure 2000 Site is a service cable into experiment of the plant and equipment. Do not use plans more than 3 months after the issue date for excavation purposes.         1. UK Power Networks plant and equipment and equipment. Do not use plans more than 3 months after the issue date for excavation purposes.         1. UK Power Networks does not exclude or the information provided to you. It must not be given, sold or made available up for				
Dig Sites         Area:         Control         Interpretation         State         Control         State				17
Dig Sites         Area:         Clip Sites         Area:         Clip Sites         Line:         Interpretation of the apparatus of the sparatus shown on this drawing is believed to be correct but the original landmarks may have been altered for any brint wind open of the sparatus shown on this drawing is believed to be correct but the original landmarks may have been altered for any brint wind open of the sparatus shown on this drawing is believed to be correct but the original landmarks may have been altered for any brint wind open of the sparatus shown on this drawing is believed to be correct but the original landmarks may have been altered for any brint wind open of the sparatus should be verified - use approved cable avoidance tools prior to excavation using suitable hand to be received for any brint wind open of the sparatus should be verified - use approved cable avoidance tools prior to excavation using suitable hand to be private the original landmarks may have been altered for any loss, damage, cost, claims, demands, or expenses that you or any third party may suffer or incur as a suffer or incur as to be for the sparatus should be verified - use approved cable avoidance tools or picks until the exact location of all the information provided whether for physical damage to property or for any economic loss (including methation loc of opportunity, loss of savings, loss of goodwill, loss of business, loss of use) or any special or consequential loss or damage to approven the covering letter that accompanies this tace ab being live unless proved otherwises by litt Power Networks plant and equipment. Do not use plans more than 3 months after the issue date for excavation purposes.         1. UK Power Networks date not understand the terms of use set out in the covering letter you must not use the plan and must the plan admust the information provided to you. It must not be given, sold or made available up to sold aread				
metres           This plan must be used with the attached 'Symbols' document.         1. The position of the apparatus shown on this drawing is believed to be correct but the original landmarks may have been altered to be apparatus was installed.         1. WF Power Networks does not exclude or limit its liability if it causes the death of any persons or causes personal injury 2. The exact position of the apparatus should be verified - use approved cable avoidance tools prior to excavation using suitable hand tools.         1. UK Power Networks does not exclude or limit its liability if it causes the death of any persons or causes personal injury 3. Subject to paragraph 2 UK Power Networks does not exclude or limit its liability or you in contract, in tort (including negligence), for breach or tools.           Date Requested: 24/10/2022 Job Reference: 27364708 Site Location: 553277 226513 Requested by: Mrs Lynn Rusling Your Scheme/Reference: S62A/2022/0012         1. tit must be assumed that there is a service cable into each property, lamp column and street sign, etc. 5. All cables must be treated as being live unless proved otherwise by UK Power Networks plant and equipment. Do not use plans more this your responsibility to identify their location.         5. You are responsible for the security of the information provided to you. It must not be given, sold or made available up 7. Please be aware that electric cables/lines belonging to other owners of licensed electricity distribution systems may be present and it is your responsibility to identify their location.         5. You are responsible for the security of the information provided to you. It must not be given, sold or made available up 7. Please be aware that electric cables/lines belonging to other owners of licensed electricity distribution systems may be present and it is your responsibility to identify their location. <th>0</th> <th></th> <th>Area:</th> <th></th>	0		Area:	
4. It must be assumed that there is a service cable into each property, lamp column and street sign, etc. Site Location: 553277 226513 Requested by: Mrs Lynn Rusling Your Scheme/Reference: S62A/2022/0012 Scale: 1:500 (When plotted at A3)	the attached 'Symbols' document. Date Requested: 24/10/2022	metres         1. The position of the apparatus shown on this drawing is believed to be correct but the original landmark since the apparatus was installed.         2. The exact position of the apparatus should be verified - use approved cable avoidance tools prior to excar tools.         3. It is essential that trial holes are carefully made avoiding the use of mechanical tools or picks until the cables have been determined.	ks may have been altered 1. 2. avation using suitable hand 3. or e exact location of all the of	. UK Power Networks does not warrant that the information provided to you is correct. You rely upon it at your own risk. . UK Power Networks does not exclude or limit its liability if it causes the death of any persons or causes personal injury . Subject to paragraph 2 UK Power Networks has no liability to you in contract, in tort (including negligence), for breach or r otherwise for any loss, damage, cost, claims, demands, or expenses that you or any third party may suffer or incur as he information provided whether for physical damage to property or for any economic loss (including without limitation lo f opportunity, loss of savings, loss of goodwill, loss of business, loss of use) or any special or consequential loss or damage
	Site Location: 553277 226513 Requested by: Mrs Lynn Rusling Your Scheme/Reference: S62A/2022/0012 Scale: 1:500 (When plotted at A3)	<ul> <li>4. It must be assumed that there is a service cable into each property, lamp column and street sign, etc.</li> <li>5. All cables must be treated as being live unless proved otherwise by UK Power Networks.</li> <li>6. The information proved must be given to all people working near UK Power Networks plant and equipment than 3 months after the issue date for excavation purposes.</li> <li>7. Please be aware that electric cables/lines belonging to other owners of licensed electricity distribution sy it is your responsibility to identify their location.</li> </ul>	ent. Do not use plans more set states and fe	. This plan has been provided to you on the basis of the terms of use set out in the covering letter that accompanies thi ot accept and/or do not understand the terms of use set out in the covering letter you must not use the plan and must ender of the letter. . You are responsible for the security of the information provided to you. It must not be given, sold or made available up ee to a third party.

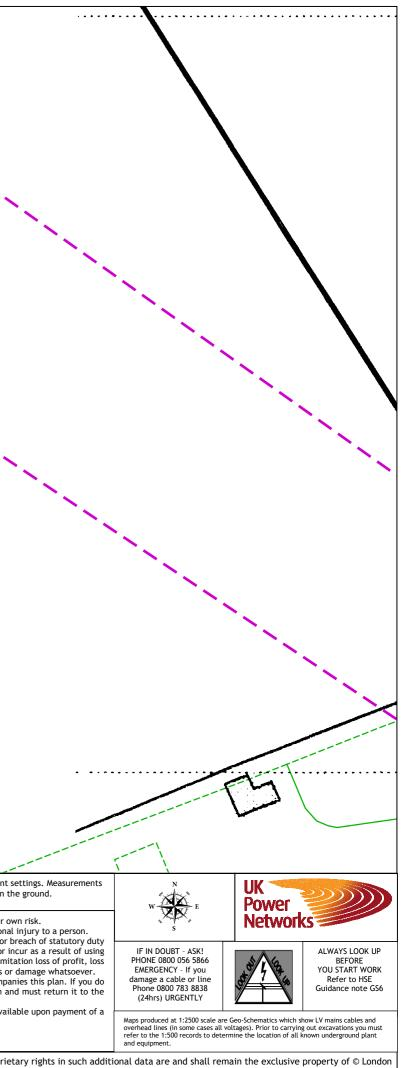
Reproduced by permission of Ordnance Survey on behalf of HMSO. © Crown copyright and database rights 2020. All rights reserved. Ordnance Survey Licence numbers 100019626, 10001



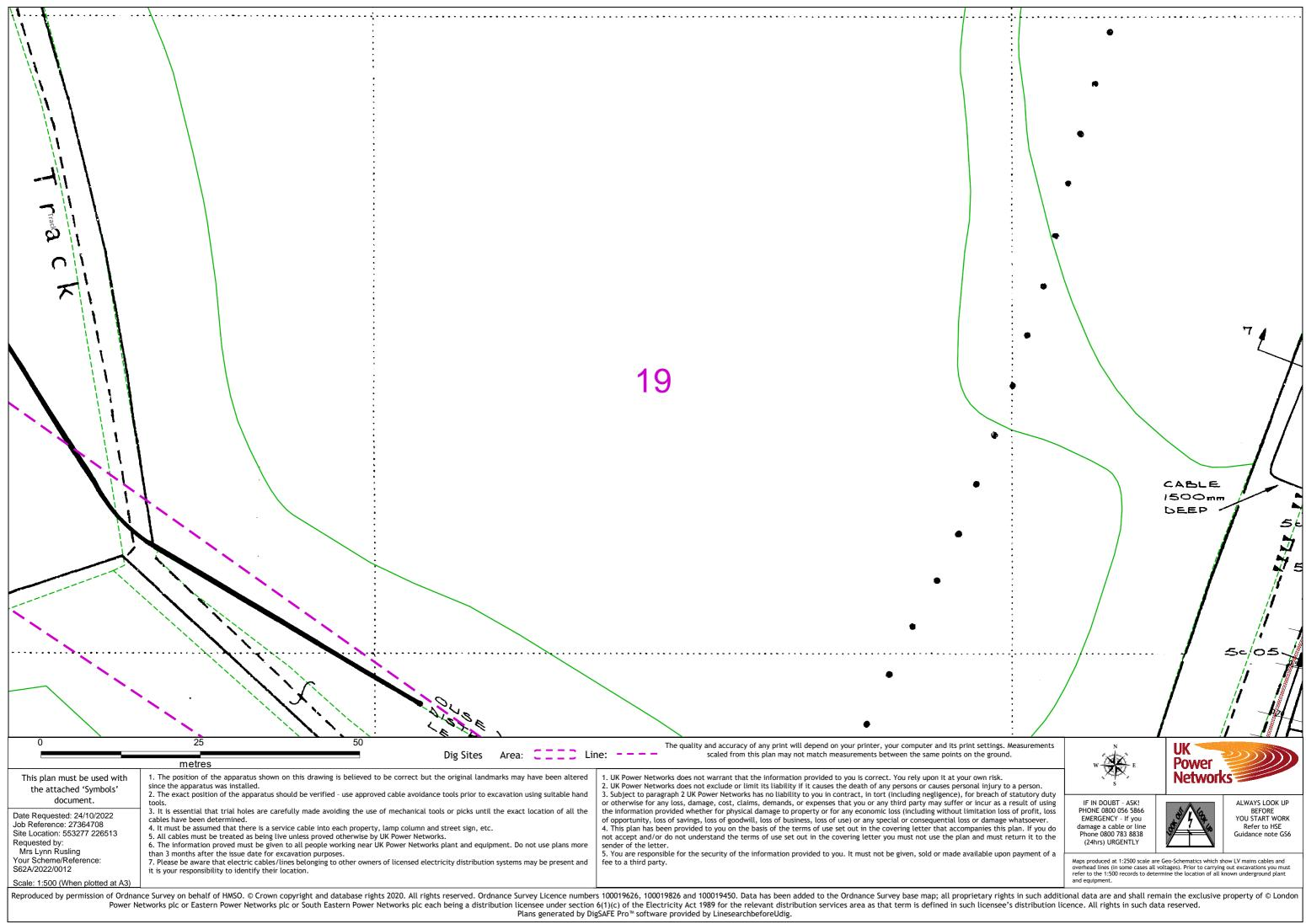
0	25 metres	50	Dig Sites Area	CIIC Li		he quality and accuracy of any print will depend on your printer, your computer and its print set scaled from this plan may not match measurements between the same points on the
This plan must be used with the attached 'Symbols' document.	<ol> <li>The position of the apparatus shown on this dra since the apparatus was installed.</li> <li>The exact position of the apparatus should be ve tools.</li> </ol>	rified - use approved cable avoida	nce tools prior to excavation	tools prior to excavation using suitable hand 3. or	<ol> <li>UK Power Network</li> <li>Subject to paragra or otherwise for any</li> </ol>	1. UK Power Networks does not warrant that the information provided to you is correct. You rely upon it at your own 2. UK Power Networks does not exclude or limit its liability if it causes the death of any persons or causes personal ir 3. Subject to paragraph 2 UK Power Networks has no liability to you in contract, in tort (including negligence), for bre or otherwise for any loss, damage, cost, claims, demands, or expenses that you or any third party may suffer or incu
Date Requested: 24/10/2022 Job Reference: 27364708 Site Location: 553277 226513 Requested by: Mrs Lynn Rusling Your Scheme/Reference: S62A/2022/0012	cables have been determined. 4. It must be assumed that there is a service cable 5. All cables must be treated as being live unless p 6. The information proved must be given to all pee than 3 months after the issue date for excavation p	into each property, lamp column a roved otherwise by UK Power Netw ple working near UK Power Netwo urposes.			of opportunity, loss of saving 4. This plan has been provide not accept and/or do not un sender of the letter.	whether for physical damage to property or for any economic loss (including without limitat vings, loss of goodwill, loss of business, loss of use) or any special or consequential loss or do wided to you on the basis of the terms of use set out in the covering letter that accompanie t understand the terms of use set out in the covering letter you must not use the plan and r the security of the information provided to you. It must not be given, sold or made availab
Scale: 1:500 (When plotted at A3)						
Reproduced by permission of Ordnance Survey on behalf of HMSO. © Crown copyright and database rights 2020. All rights reserved. Ordnance Survey Licence numbers 100019626, 100019826 and 100019450. Data has been added to the Ordnance Survey base map; all propri Power Networks plc or Eastern Power Networks plc or South Eastern Power Networks plc each being a distribution licensee under section 6(1)(c) of the Electricity Act 1989 for the relevant distribution services area as that term is defined in such						

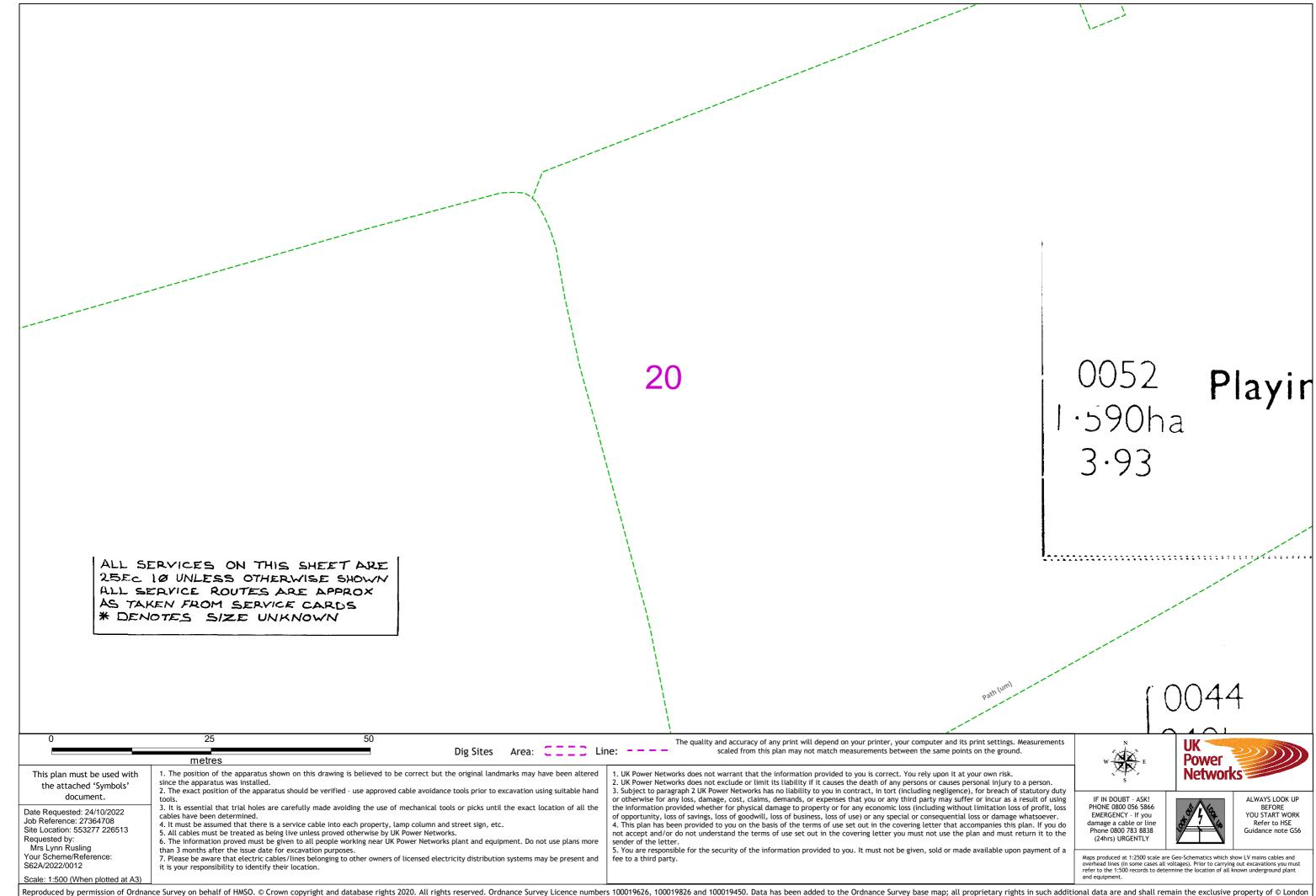
uced by permission of Ordnance Survey on behalf of HMSO. © Crown copyright and database rights 2020. All rights reserved. Ordnance Survey Licence numbers 100019626, 100019826 and 100019450. Data has been added to the Ordnance Survey base map; all proprietary Power Networks plc or Eastern Power Networks plc or South Eastern Power Networks plc each being a distribution licensee under section 6(1)(c) of the Electricity Act 1989 for the relevant distribution services area as that term is defined in such licensee Plans generated by DigSAFE Pro™ software provided by LinesearchbeforeUdig.

18

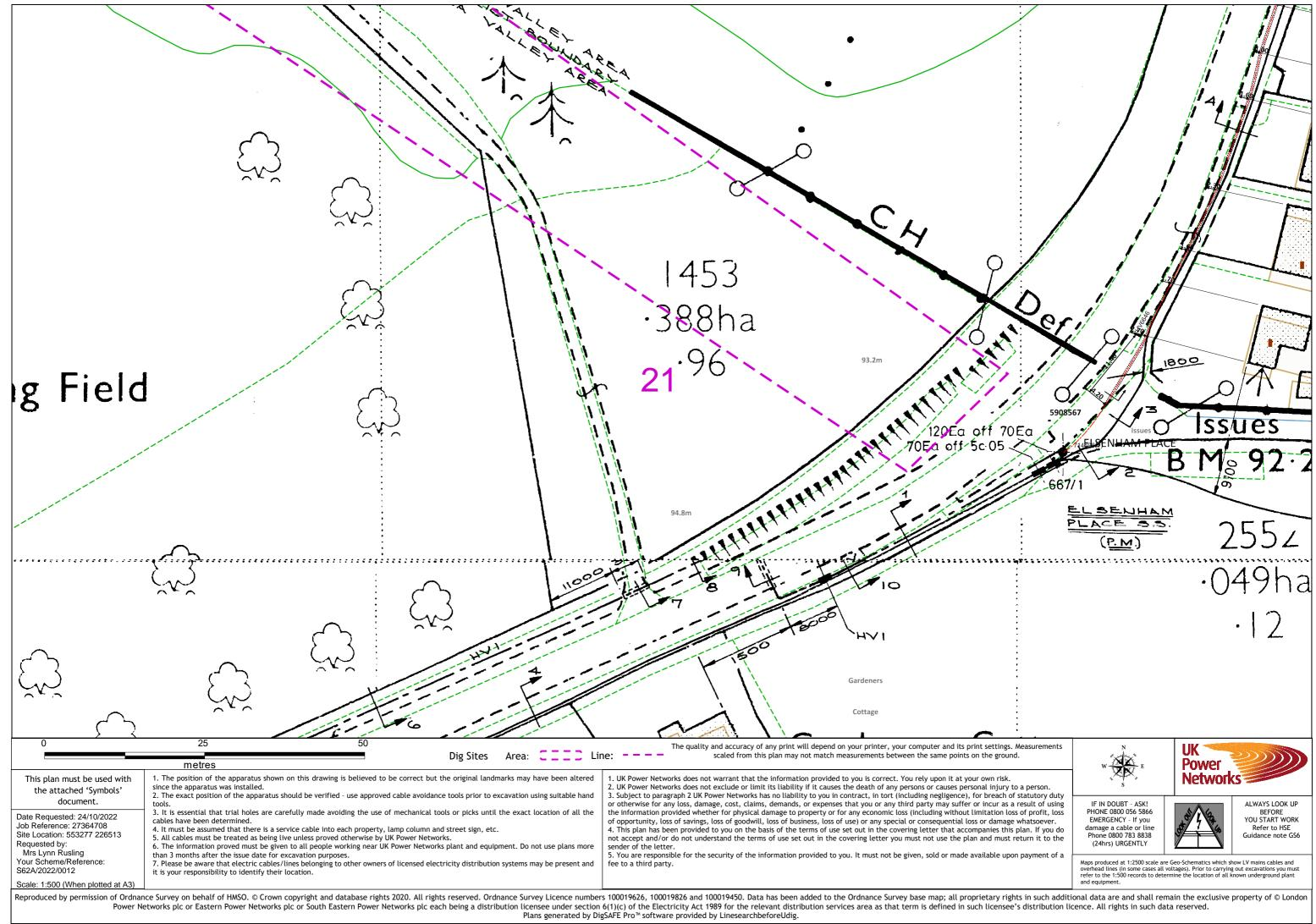


h licensee's distribution licence. All rights in such data reserved.

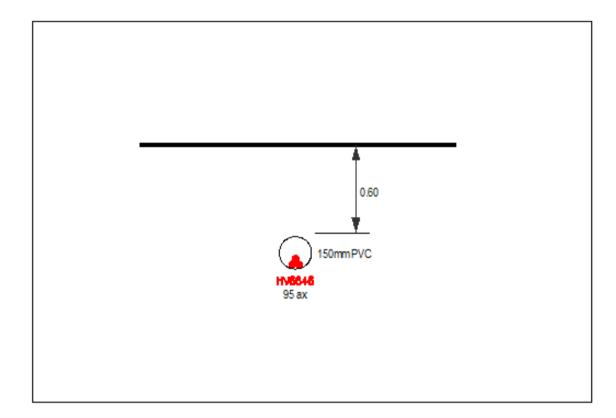


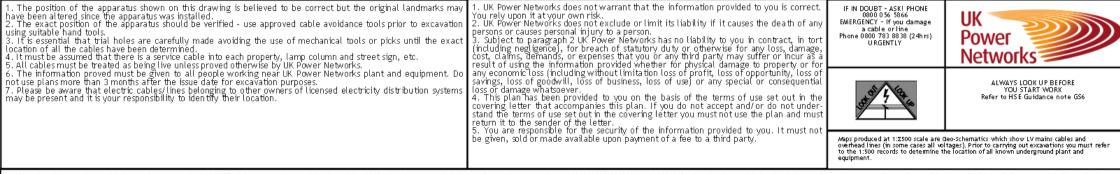


Power Networks plc or Eastern Power Networks plc or South Eastern Power Networks plc each being a distribution licensee under section 6(1)(c) of the Electricity Act 1989 for the relevant distribution services area as that term is defined in such licensee's distribution licensee. All rights in such data reserved. Plans generated by DigSAFE Pro™ software provided by LinesearchbeforeUdig.



## Cross Section: 5908567





Reproduced by permission of Ordnance Survey on behalf of HM6O. © Crown copyright and database rights 2017. All rights reserved. Ordnance Survey Licence numbers 100019626, 100019826 and 100019450. Data has been added to the Ordnance Survey base map; all proprietary rights in such additional data are and shall remain the exclusive property of © London Power Networks plc or Eastern Power Networks plc or South Eastern Power Networks plc ach being a distribution licensee under section 6(1)(c) of the Electricity Act 1989 for the relevant distribution services area as that term is defined in such licensee's distribution licensee. All rights in such data re-

served. Plans gen erated by DigSAFE Pro<sup>TH</sup>software provided by LinesearchbeforeUdig.





## **UK Power Networks Feedback Tool**

Please help UK Power Networks improve the accuracy of their network records and help make it safer for all those working around them in future.

All you need to do is:

- 1. Use your phone camera to scan the QR code:
- 2. Provide feedback on what you have found on site (good or bad)
- 3. Upload a photo if needed



Thank you for making the area a safer place to dig.

## **UK Power Networks, working with LSBUD**