How can we help?

If you work or live in the UK Power Networks area contact us or look on our website. We provide free information and advice about the precautions and safe working practices to be followed when working close to electrical equipment.


Further advice and guidance is available from the Health and Safety Executive (HSE):

HSG85 - Electricity at Work – Safe Working Practices GS6 - Avoiding Danger from Overhead Power Lines HSG47 - Avoiding Danger from Underground Services

What to do in an emergency

If a mains electricity cable is damaged:

- STOP WORK IMMEDIATELY
- Notify UK Power Networks: Dial 105
- If you damage a cable, stay calm, keep clear, and call for help
- Call the emergency services if anyone is injured or there is a fire. Anyone who has received an electric shock should go to hospital as damage may have occurred to the heart
- Always treat the cable(s) as live even if they are not sparking
- Never remove anything that is stuck or in contact with the cable
- Stay clear keep everyone away until assistance arrives



To request your FREE vehicle cab stickers visit www.ukpowernetworks.co.uk/ internet/en/safety/

If you are unsure who your network operator is then please visit **www.energynetworks.org**



You could be in danger when carrying out your everyday trades activities such as digging, construction and demolition.

Contact UK Power Networks or Line Search Before U Dig (LSBUD) in advance of the works to obtain relevant cable plans or to request disconnections. The cable plans will only show the indicative route and not the route into the property

Ensure the cable plans are shown to and understood by those on site BEFORE starting work

Confirm the cable location by using a Cable Avoidance Tool (CAT) before digging commences. Once found, mark cable positions with spray paint or similar

For cable plans visit www.linesearchbeforeudig.co.uk or www.ukpowernetworks.co.uk

Complete a risk assessment and ensure it covers electrical hazards

Use spades and shovels with insulated handles in preference to forks and picks

Look around for anything in the vicinity that would have an electricity service such as street lights, CCTV cameras, or meter boxes and identify where the cables are

Look for electrical wires, cables and equipment near to where you are going to work and check for warning signs and any other hazards

Contact UK Power Networks to agree a safe method of work if there is a cable encased in concrete, DO NOT BREAK OPEN

Make sure everyone on site is aware of the presence and location of electrical cables

Before demolishing a building make sure supplies are disconnected, preferably well clear of the work area. For guidance on how to arrange a disconnection visit www.ukpowernetworks.co.uk

NATIONAL POWER CUT HELPLINE



TELEPHONE CONTACTS LIST



Stop! Think before you dig!

#bebrightstaysafe



@UKPowerNetworks

f /ukpowernetworks

National power cut helpline

POWER CUT?

CALL 105

Or call us 24 hours a day on **0800 31 63 105**

For safety advice about overhead power lines, disconnections and general enquiries, go to: **www.ukpowernetworks.co.uk**

To request your FREE vehicle cab stickers visit www.ukpowernetworks.co.uk/internet/en/safety/

If you are unsure who your network operator is then please visit **www.energynetworks.org**

/// what3words



Scan the QR code on your phone to get the app

To report broken or damaged electrical equipment or in an emergency call 0800 31 63 105 or 105 and use what3words to help us locate you faster.





Joe Shawyer

From: Sent: To: Subject: Eclipse Enquiries <enquiries@eclipsepower.co.uk> 23 September 2021 15:01 Joe Shawyer RE: 29311JS - Elsenham, Bishop's Stortford CM22 6LX

Hello,

We can confirm we do not have anything in this area at present.

Thank you for your email.

Please do not hesitate to contact me with any queries

Victoria Coles Eclipse Power Office: +44 (0) 1234 486487 Mobile: +44 (0)



This e-mail is intended exclusively for the individual(s) to whom it is addressed and may contain information that is privileged, or confidential. If you are not the addressee, you must not read, use or disclose the contents of this e-mail. If you receive this e-mail in error, please notify <u>enquiries@eclipsepower.co.uk</u> giving the name of the sender and delete the e-mail immediately. Eclipse Power has taken every reasonable precaution to ensure that an attachment to this e-mail has been checked for any viruses. Eclipse Power cannot, however, accept liability for any damage sustained as a result of software viruses and would strongly advise that you carry out your own virus checks before opening any attachment.

From: Joe Shawyer <

Sent: 23 September 2021 14:27

To: osm.enquiries@atkinsglobal.com; plantenquiries@instalcom.co.uk; osp-team@uk.verizonbusiness.com; plantenquiries@catelecomuk.com; OPBuriedServicesEnquiries@networkrail.co.uk; plantenquiries@trafficmaster.co.uk; assetrecords@utilityassets.co.uk; NRSWA@sky.uk; mbnl.plant.enquiries@turntown.com; Eclipse Enquiries <enquiries@eclipsepower.co.uk> Subject: 29311JS - Elsenham, Bishop's Stortford CM22 6LX

Ref: 29311JS Site: Elsenham, Bishop's Stortford CM22 6LX *(site outlined red)* Easting/Northing: 553622,227045 Requests:

For your reference, we have provided a site plan. Please use both the grid reference/postcode & site plan when responding to our requests.

Utility Assets Ltd

Thank you for recently contacting Utility Assets plant record department. We will check whether we have any plant present at your site and contact you within 5 - 7 working days ONLY if we own any plant in the vicinity.

If we do not reply, we do not have any apparatus in the area of your works. However, PLEASE TAKE CARE when excavating around electricity cables in the event that not all cables present may be accurately shown. We recommend you use detecting equipment to map the site before excavating and fully comply with HSG47. DO NOT assume that a cable is dead if you don't have a record of its presence. The cable must be treated as live unless PROVEN DEAD by the cable owner. In case of emergency please contact your local electricity distribution company.

This is an automated reply from our dedicated asset records email address. If you receive further correspondence from us it will be from asset.manager@utilityassets.co.uk quoting a site reference number.

Asset Manager - Utility Assets Ltd

Joe Shawyer

From:	plantenquiryservice@gtc-uk.co.uk		
Sent:	07 October 2021 10:28		
То:	Joe Shawyer		
Subject:	GTC Plant Enquiry - Ref- 2084904		
Attachments:	2084904.png		

GTC Apparatus Not Found In Search Area

Our Plant Enquiry Service Ref: 2084904 Your Enquiry Ref: 29311

Dear Joe,

Thank you for your enquiry concerning apparatus in the vicinity of your proposed work. GTC can confirm that we have no apparatus in the vicinity but please note that other asset owners may have and ensure all utility owners have been consulted. For your records, the search area is shown in the attached map.

Please note our assets now include those owned and operated by:

- GTC Pipelines Limited
- Independent Pipelines Limited
- Quadrant Pipelines Limited
- Electricity Network Company Limited
- Independent Power Networks Limited
- Independent Water Networks Limited
- Open Fibre Networks Limited
- Independent Community Heating Limited

If you have any queries or require any further information please do not hesitate to contact us.

Your sincerely,

GTC Plant Enquiry Service.

GTC

Synergy House Woolpit Business Park Woolpit Bury St Edmunds Suffolk, IP30 9UP Tel: 01359 240363 plant.enquiries@gtc-uk.co.uk

NOTE:

This E-Mail originates from GTC, Synergy House, Woolpit Business Park, Woolpit, Bury St Edmunds, Suffolk, IP30 9UP

VAT Number: GB688 8971 40. Registered No: 029431.

DISCLAIMER

The information in this E-Mail and in any attachments is confidential and may be privileged. If you are not the

Joe Shawyer

From:	plantprotection@cadentgas.com
Sent:	21 September 2021 16:23
То:	Sales
Subject:	LSBUD Ref: 23333463 Your Ref: 29311 DBYD Initial Enquiry
Attachments:	23333463_CadentGas.pdf

Date: 21/09/2021 LinesearchbeforeUdig ref: 23333463 Your ref: 29311

Dear Sir/Madam,

Please submit a planned works enquiry for your project

We have received a notification from the LinesearchbeforeUdig (LSBUD) platform regarding your initial enquiry to undertake works. As this is an initial enquiry, we haven't undertaken an assessment into the impact and risk posed to our assets. We need more information from you to do so.

You must not start any work until we confirm it is safe to do so after submission of a planned works enquiry.

There are Cadent gas pipes in the area you're planning to work. These pipes may impact and possibly prevent your work for safety or legal reasons.

If your works are proposed to be undertaken in an easement, please note any auto-response from our enquiry system does not constitute written consent and formal, signed written consent which will only be provided following consultation with our plant protection team.

What you need to do

To help develop your initial enquiry into a planned works enquiry, please review our attached plans, which detail the Cadent gas assets in the area along with our key guidance document

Once you have a plan for review by our engineering teams, please submit a "Planned Works" enquiry via LSBUD. In the meantime, if you want to discuss specifics associated with your initial enquiry please contact us at or on 0800 688 588 quoting your reference at the top of this letter.

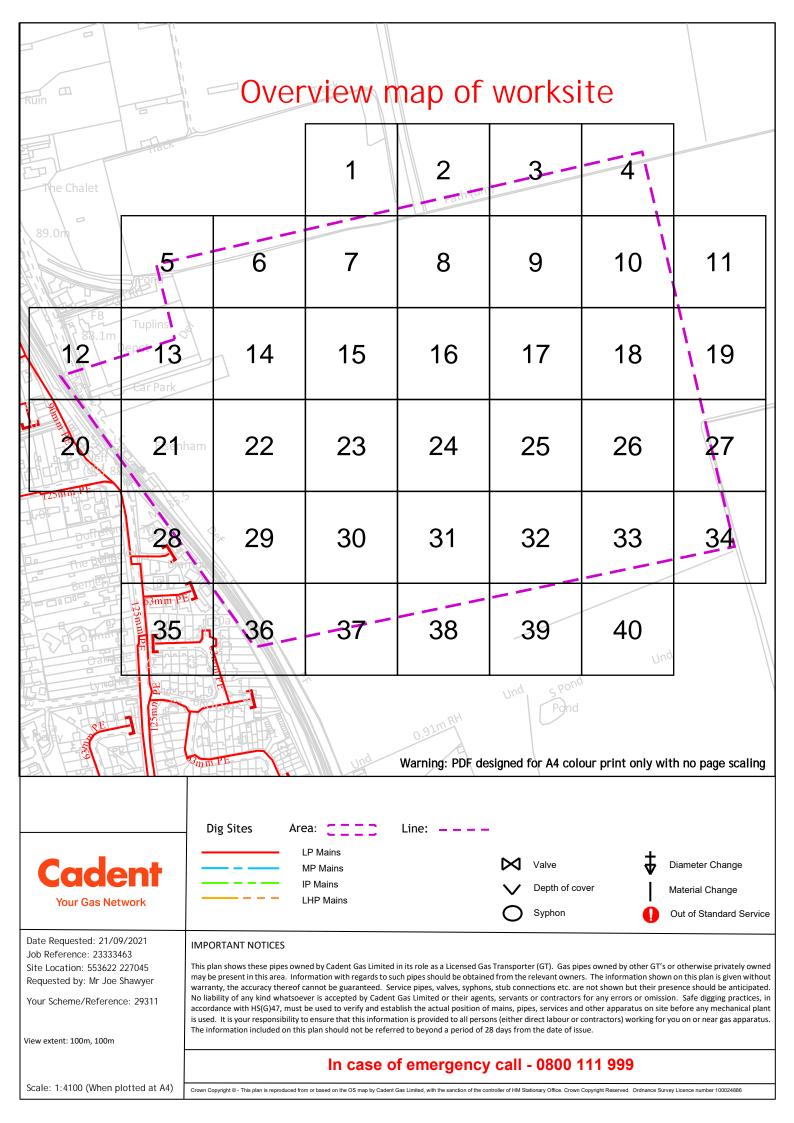
Your responsibilities and obligations

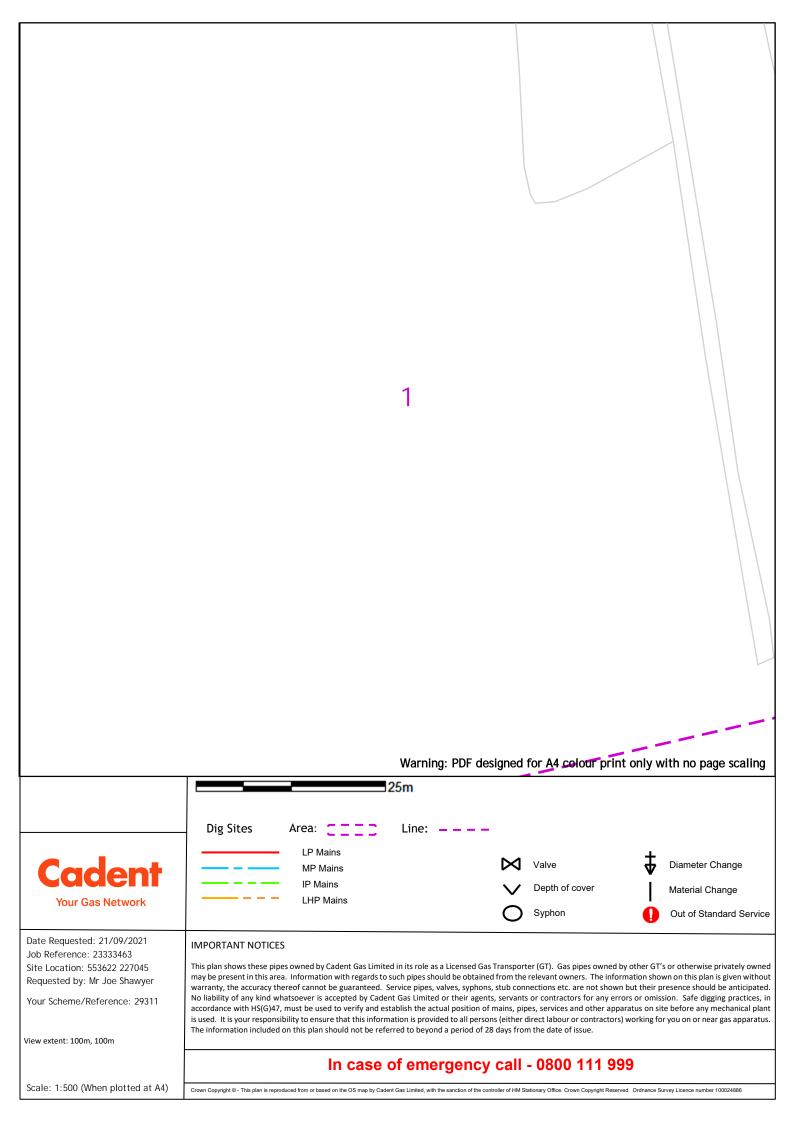
It is your responsibility to ensure that the information you have given us is accurate, therefore you must not undertake any works until a planned works enquiry has been submitted for assessment. You must also share all relevant documents, including the guidance notes, with anyone who carries out work on your behalf.


Cadent may have a Deed of Easement on the pipeline, which provides us with a right of access for a number of functions and prevents change to existing ground levels and storage of materials. It also prevents the erection of permanent/temporary buildings, or structures. If necessary Cadent will take action to legally enforce the terms of the easement.


This letter does not constitute any formal agreement or consent for any proposed development work either generally or related to Cadent's easements or other rights, or any planning or building regulations applications.


Cadent Gas Ltd or their agents, servants or contractors do not accept any liability for any losses arising under or in connection with this information. This limit on liability applies to all and any claims in contract, tort (including negligence), misrepresentation (excluding fraudulent misrepresentation), breach of statutory duty or otherwise. This limit on liability does not exclude or restrict liability where prohibited by the law nor does it supersede the express terms of any related agreements.

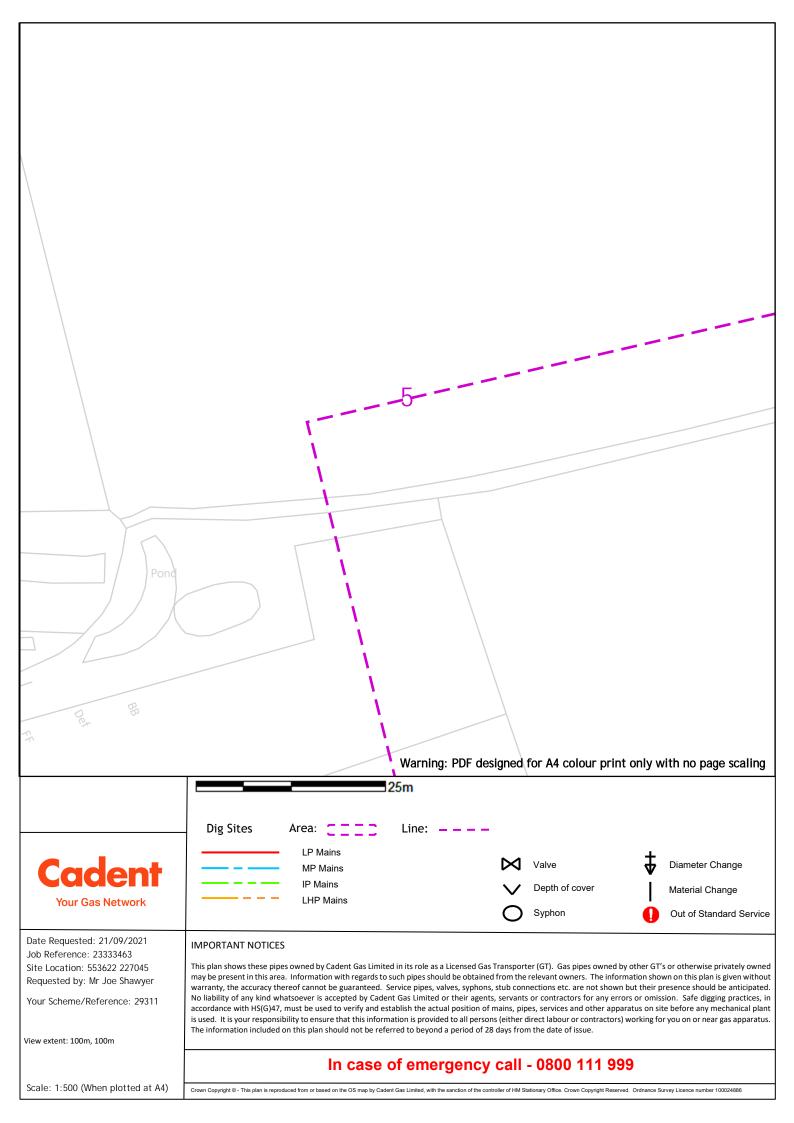








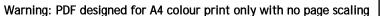








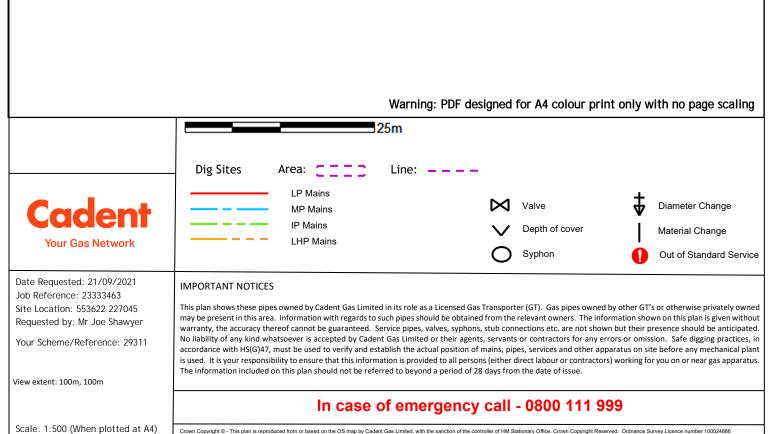




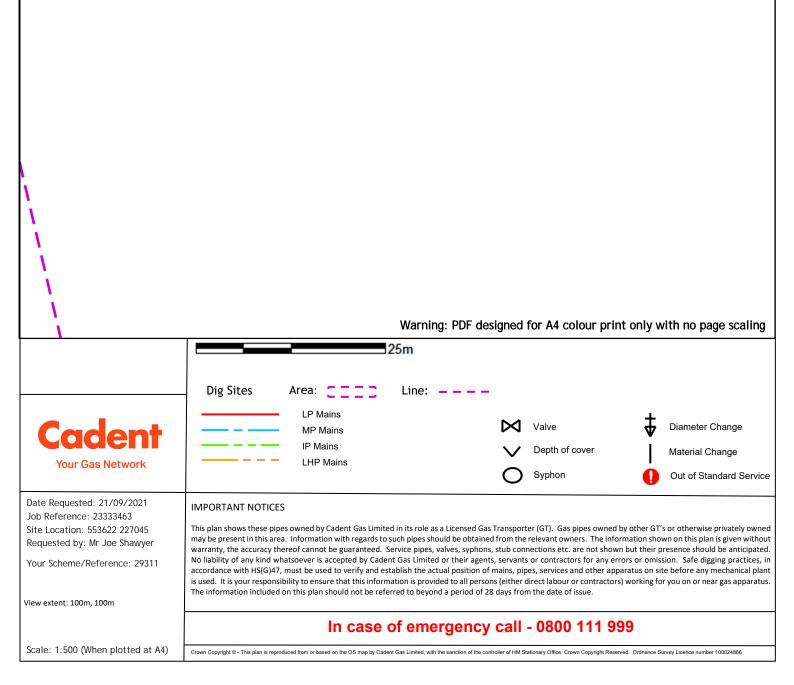
	warm	ig. FDI designed		It office w	nin no paye scanny	
	25m					
	Dig Sites Area:					
Cadent	LP Mains MP Mains	\bowtie	Valve	 ↓	Diameter Change	
	IP Mains	\checkmark	Depth of cover		Material Change	
Your Gas Network		0	Syphon	O	Out of Standard Service	
Date Requested: 21/09/2021 Job Reference: 23333463	IMPORTANT NOTICES					
Site Location: 553622 227045 Requested by: Mr Joe Shawyer	This plan shows these pipes owned by Cadent Gas Limited in its role as a Licensed Gas Transporter (GT). Gas pipes owned by other GT's or otherwise privately owned may be present in this area. Information with regards to such pipes should be obtained from the relevant owners. The information shown on this plan is given without warranty, the accuracy thereof cannot be guaranteed. Service pipes, valves, syphons, stub connections etc. are not shown but their presence should be anticipated.					
Your Scheme/Reference: 29311	No liability of any kind whatsoever is accepted by Cadent Gas Limited or their agents, servants or contractors for any errors or omission. Safe digging practices, in accordance with HS(G)47, must be used to verify and establish the actual position of mains, pipes, services and other apparatus on site before any mechanical plant is used. It is your responsibility to ensure that this information is provided to all persons (either direct labour or contractors) working for you on or near gas apparatus. The information included on this plan should not be referred to beyond a period of 28 days from the date of issue.					
View extent: 100m, 100m			in the date of issue.			
	In case of emergency call - 0800 111 999					
Scale: 1:500 (When plotted at A4)	Crown Copyright © - This plan is reproduced from or based on the OS map by Cadent Gas Limited, with the sanction of the controller of HM Stationary Office. Crown Copyright Reserved. Ordnance Survey Licence number 100024886					

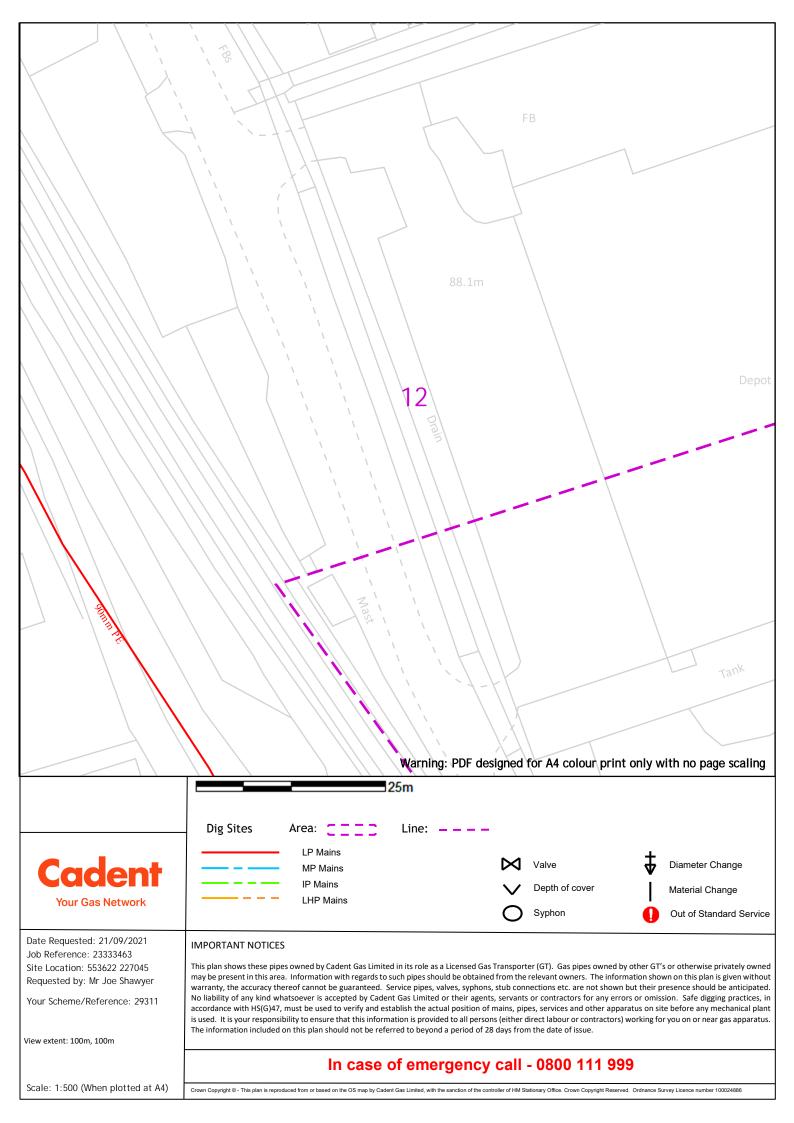


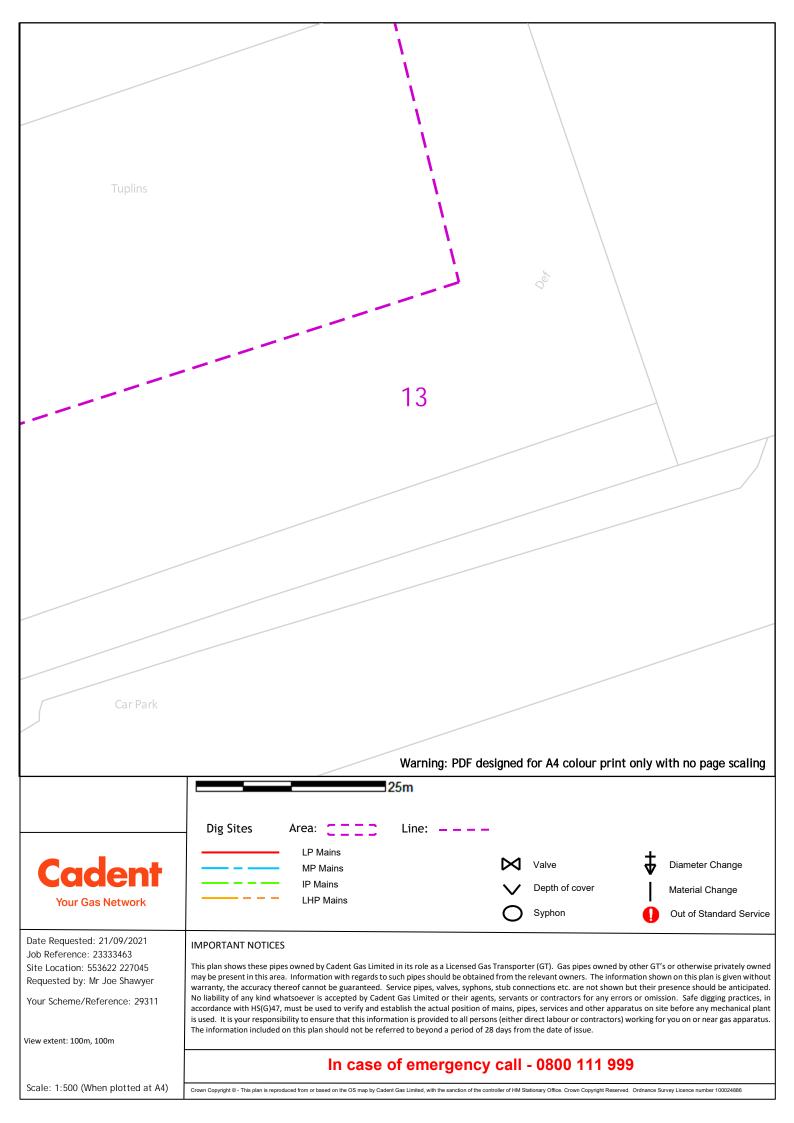
	Warni		only with no page scaling			
	25m					
	Dig Sites Area:					
Cadent	LP Mains	Valve	Diameter Change			
Your Gas Network	IP Mains	Depth of cover	Material Change			
Your Gas Network		O Syphon	Out of Standard Service			
Date Requested: 21/09/2021 Job Reference: 23333463	IMPORTANT NOTICES					
Site Location: 553622 227045 Requested by: Mr Joe Shawyer	This plan shows these pipes owned by Cadent Gas Limited in its role as a Licensed Gas Transporter (GT). Gas pipes owned by other GT's or otherwise privately owned may be present in this area. Information with regards to such pipes should be obtained from the relevant owners. The information shown on this plan is given without warranty, the accuracy thereof cannot be guaranteed. Service pipes, valves, syphons, stub connections etc. are not shown but their presence should be anticipated.					
Your Scheme/Reference: 29311	No liability of any kind whatsoever is accepted by Cadent Gas Limited or their agents, servants or contractors for any errors or omission. Safe digging practices, in accordance with HS(G)47, must be used to verify and establish the actual position of mains, pipes, services and other apparatus on site before any mechanical plant is used. It is your responsibility to ensure that this information is provided to all persons (either direct labour or contractors) working for you on or near gas apparatus. The information included on this plan should not be referred to beyond a period of 28 days from the date of issue.					
View extent: 100m, 100m	The mornation included on this plan should not be referred to beyon	nu a perioù or zo uays nom the uate or issue.				
	In case of emergency call - 0800 111 999					
Scale: 1:500 (When plotted at A4)	Crown Copyright © - This plan is reproduced from or based on the OS map by Cadent Gas Limited, with	n the sanction of the controller of HM Stationary Office. Crown Copyright Reserved.	Ordnance Survey Licence number 100024886			

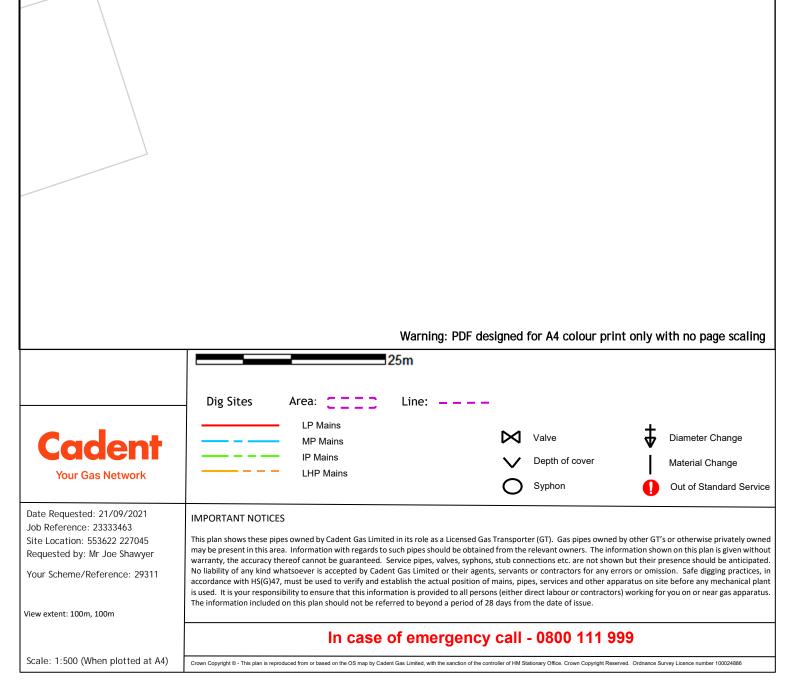


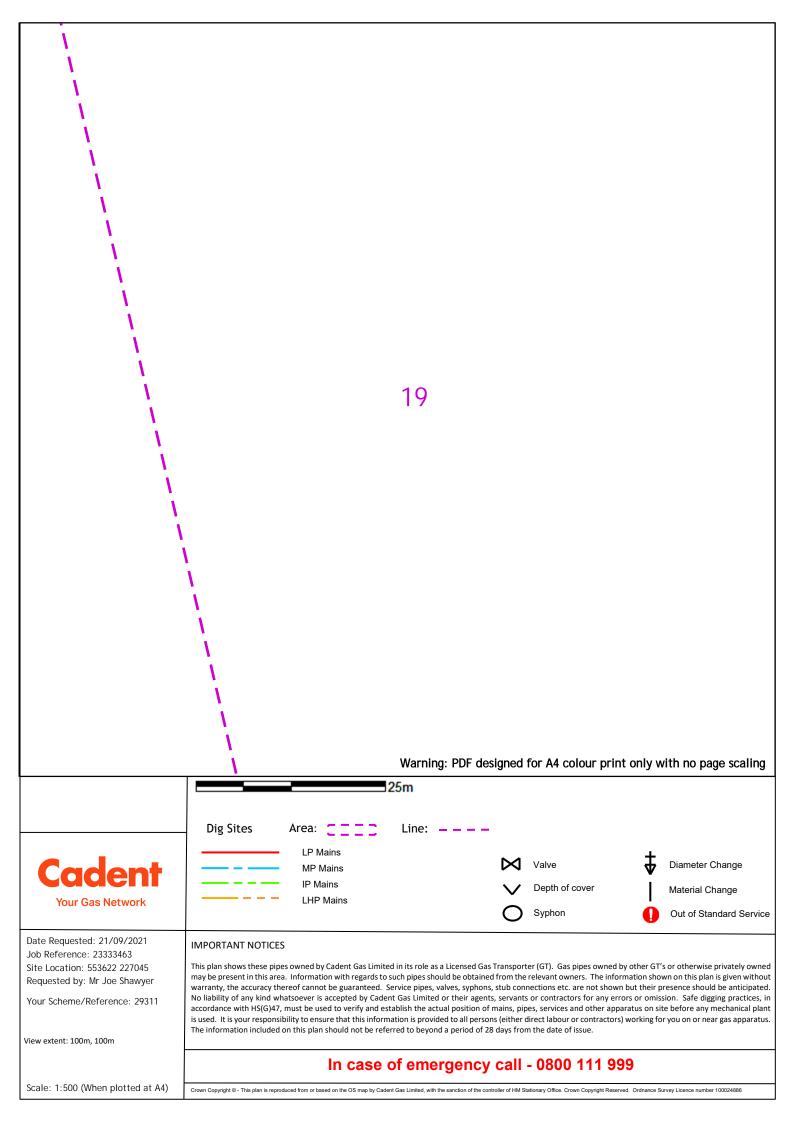
Crown Copyright @ - This plan is reproduced from or based on the OS map by Cadent Gas Limited, with the sanction of the controller of HM Stationary Office. Crown Copyright Reserved. Ordnance Survey Licence number 100024886

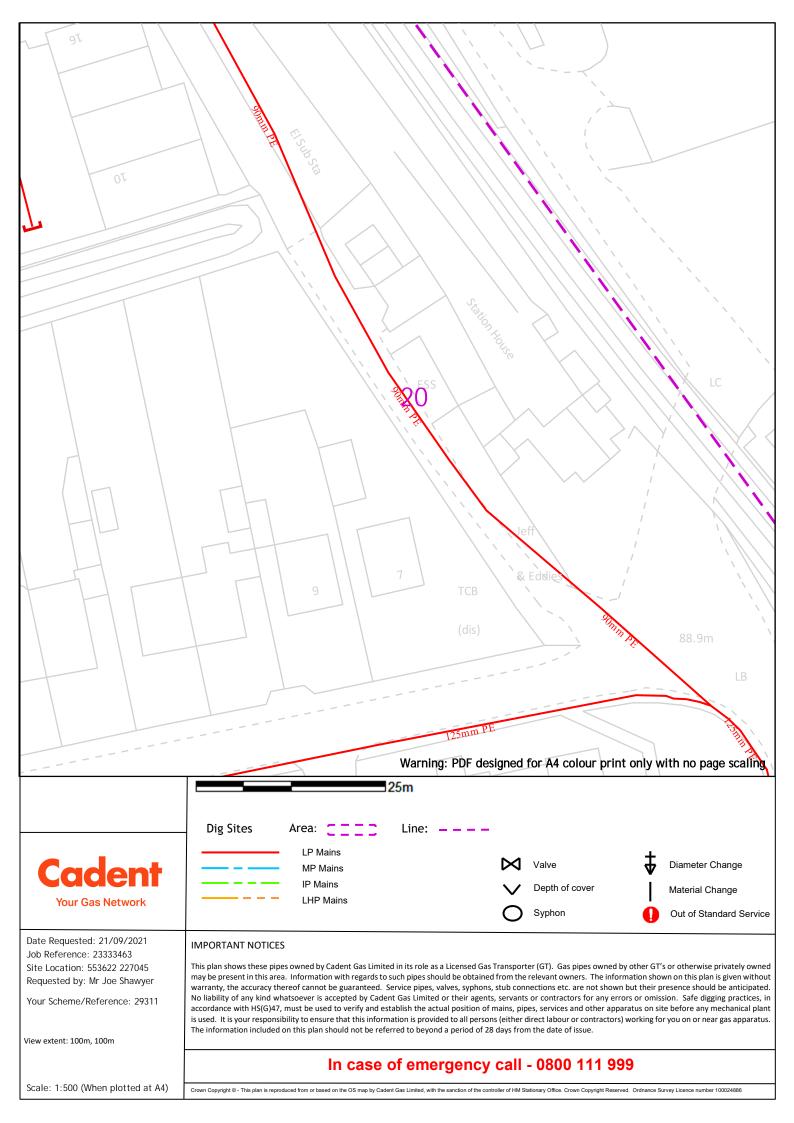


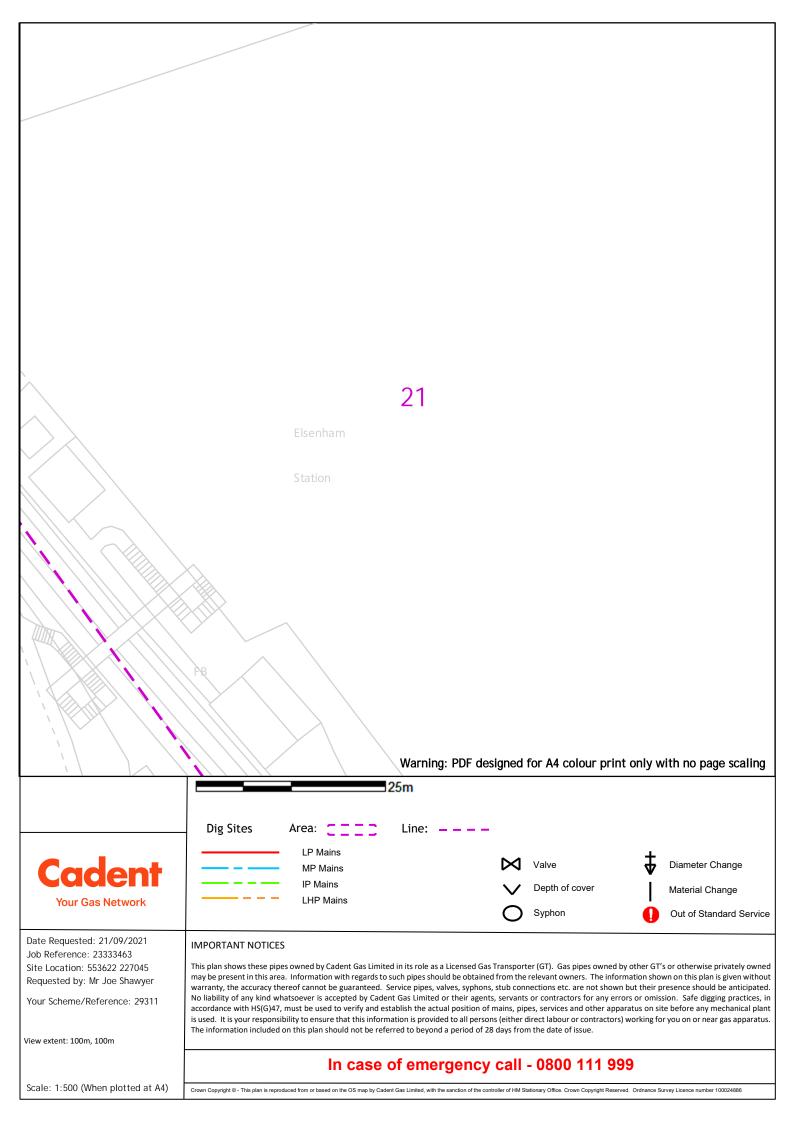


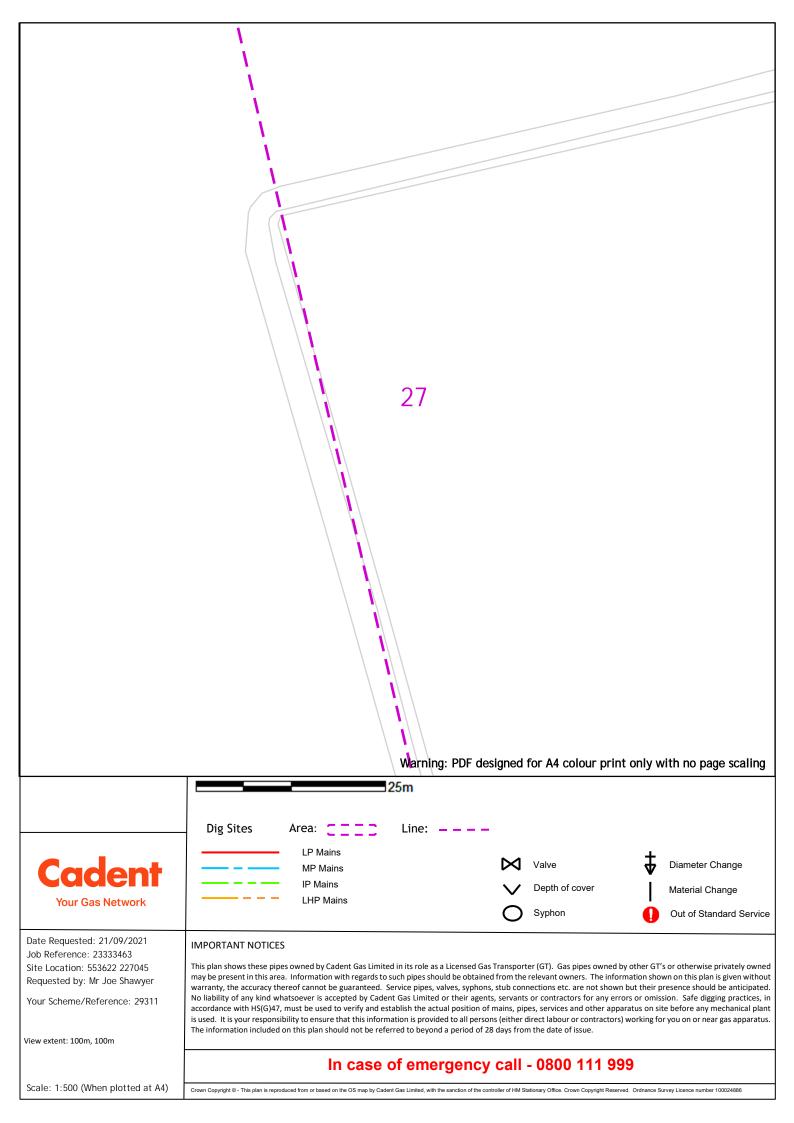


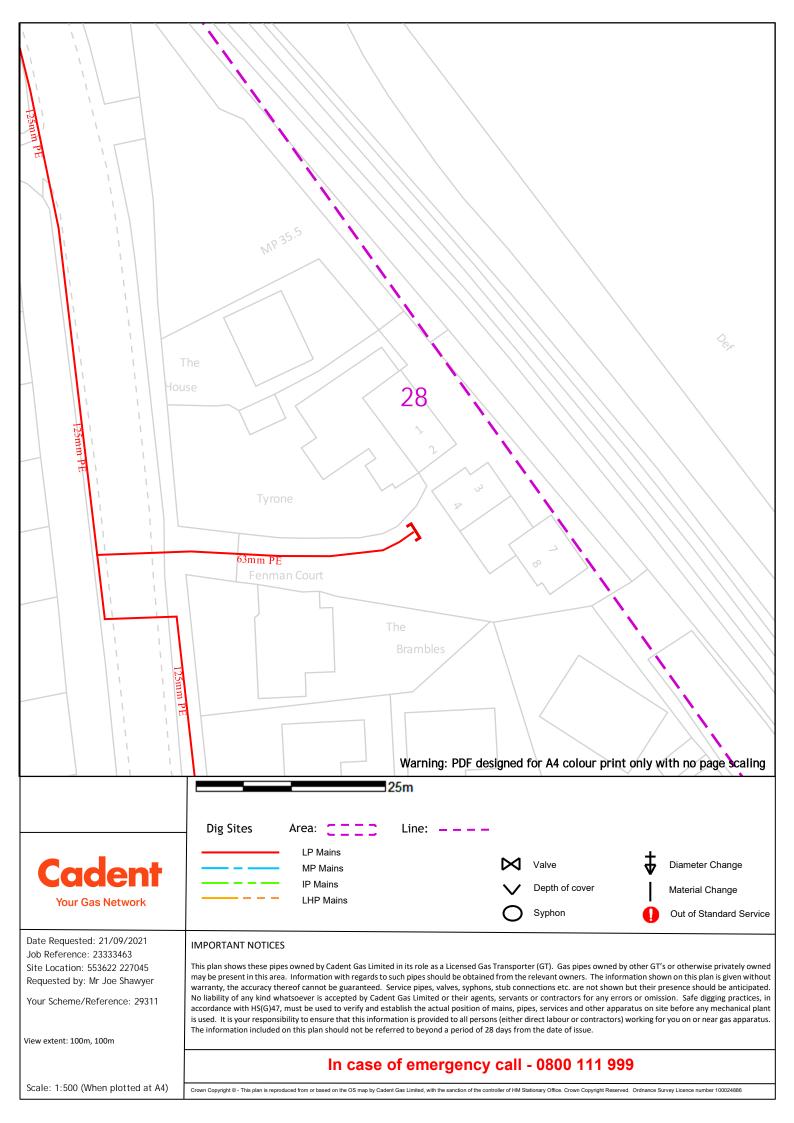


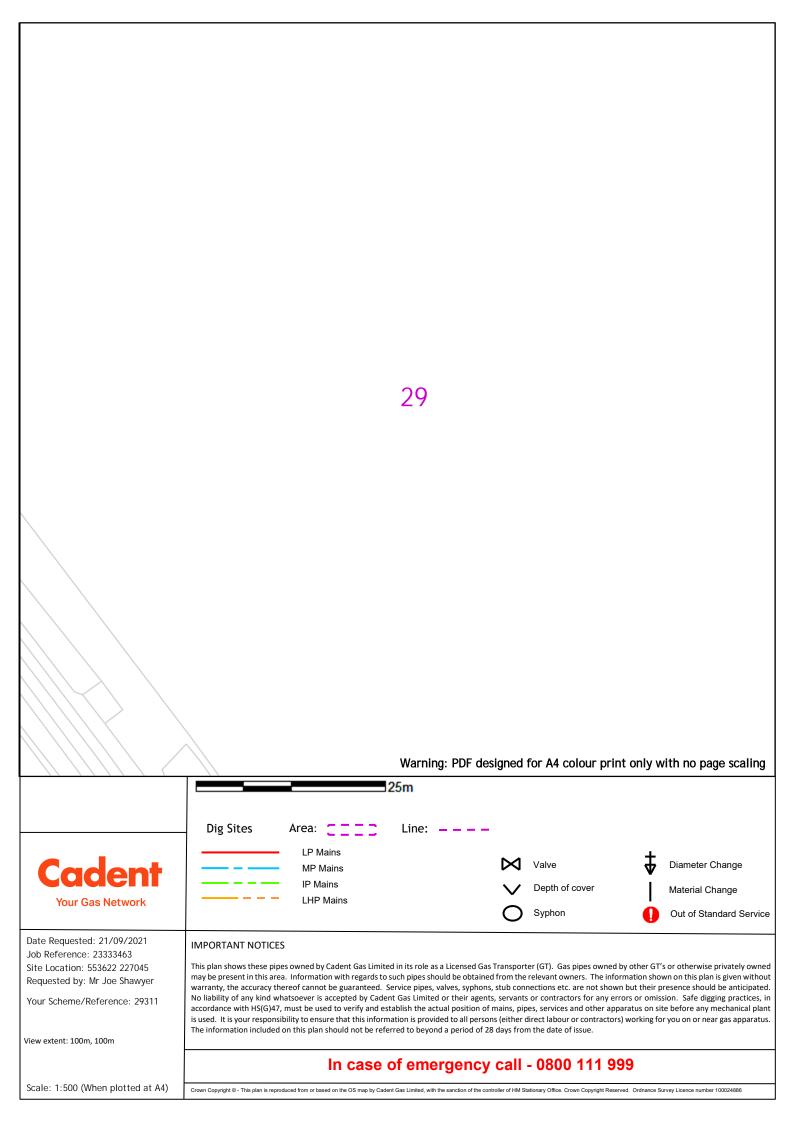








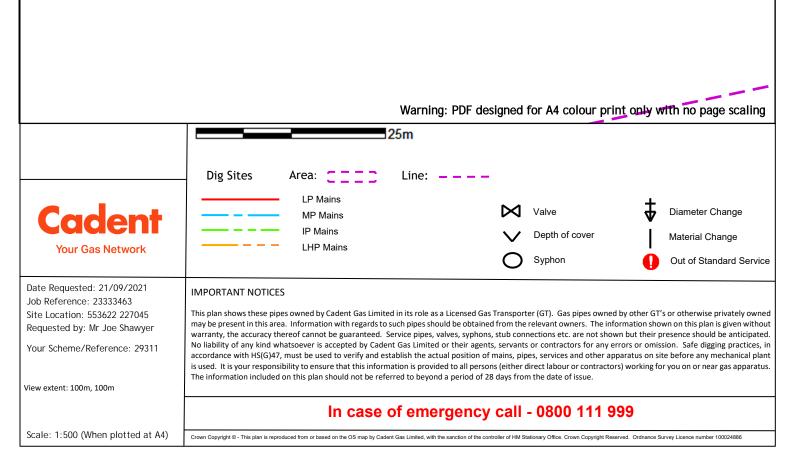


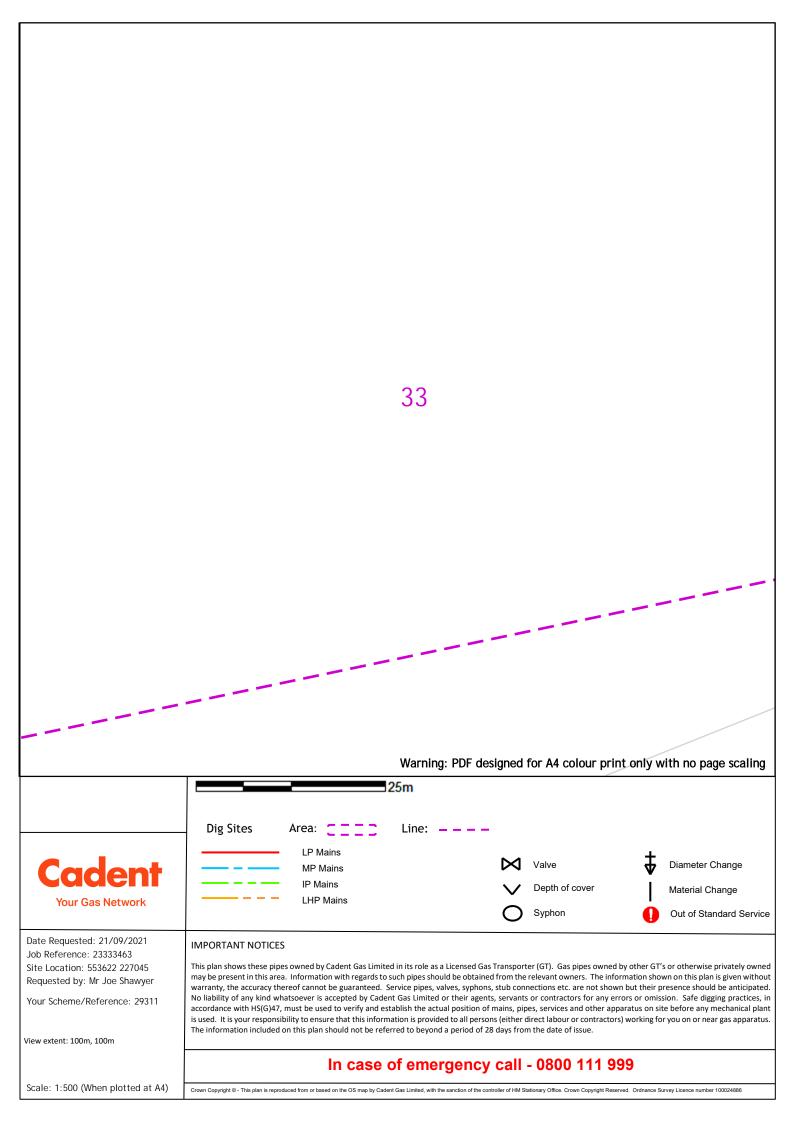


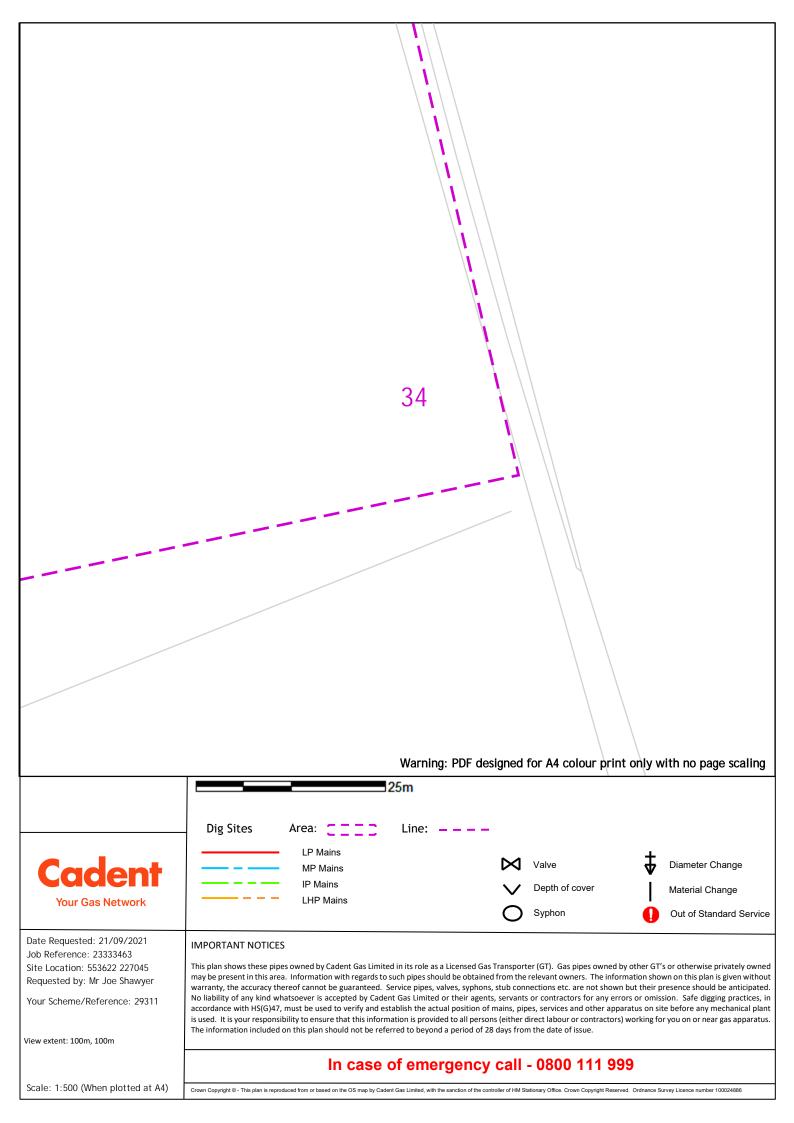
Warning: PDF designed for A4 colour print only with no page scaling 25m **Dig Sites** Area: Line: _ _ _ _ LP Mains Valve **Diameter Change** Caden MP Mains IP Mains Depth of cover Material Change LHP Mains Your Gas Network Syphon Out of Standard Service Π Date Requested: 21/09/2021 **IMPORTANT NOTICES** Job Reference: 23333463 This plan shows these pipes owned by Cadent Gas Limited in its role as a Licensed Gas Transporter (GT). Gas pipes owned by other GT's or otherwise privately owned Site Location: 553622 227045 may be present in this area. Information with regards to such pipes should be obtained from the relevant owners. The information shown on this plan is given without Requested by: Mr Joe Shawyer warranty, the accuracy thereof cannot be guaranteed. Service pipes, valves, syphons, stub connections etc. are not shown but their presence should be anticipated. No liability of any kind whatsoever is accepted by Cadent Gas Limited or their agents, servants or contractors for any errors or omission. Safe digging practices, in Your Scheme/Reference: 29311 accordance with HS(G)47, must be used to verify and establish the actual position of mains, pipes, services and other apparatus on site before any mechanical plant is used. It is your responsibility to ensure that this information is provided to all persons (either direct labour or contractors) working for you on or near gas apparatus. The information included on this plan should not be referred to beyond a period of 28 days from the date of issue. View extent: 100m, 100m In case of emergency call - 0800 111 999 Scale: 1:500 (When plotted at A4) Crown Copyright @ - This plan is reproduced from or based on the OS map by Cadent Gas Limited, with the sanction of the controller of HM Stationary Office. Crown Copyright Reserved. Ordnance Survey Licence number 100024886

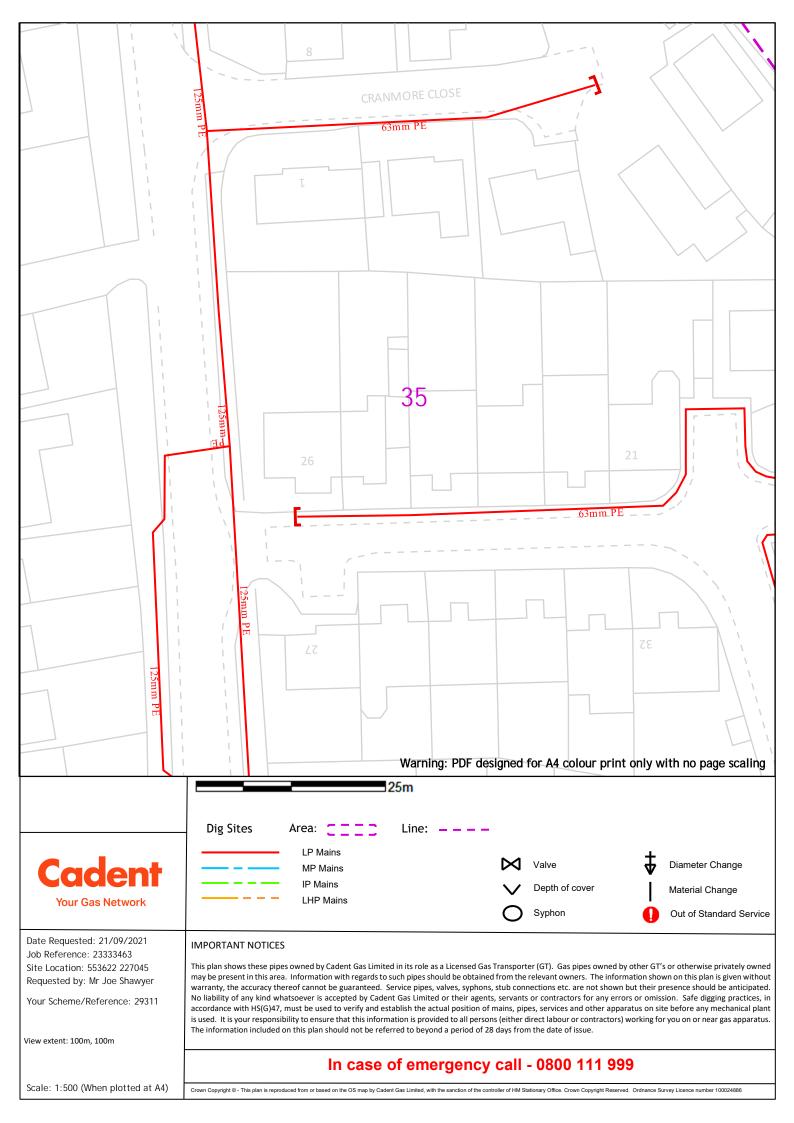
Warning: PDF designed for A4 colour print only with no page scaling 25m **Dig Sites** Area: Line: _ _ _ _ LP Mains Valve **Diameter Change** Caden MP Mains IP Mains Depth of cover Material Change LHP Mains Your Gas Network Syphon Out of Standard Service Π Date Requested: 21/09/2021 **IMPORTANT NOTICES** Job Reference: 23333463 This plan shows these pipes owned by Cadent Gas Limited in its role as a Licensed Gas Transporter (GT). Gas pipes owned by other GT's or otherwise privately owned Site Location: 553622 227045 may be present in this area. Information with regards to such pipes should be obtained from the relevant owners. The information shown on this plan is given without Requested by: Mr Joe Shawyer warranty, the accuracy thereof cannot be guaranteed. Service pipes, valves, syphons, stub connections etc. are not shown but their presence should be anticipated. No liability of any kind whatsoever is accepted by Cadent Gas Limited or their agents, servants or contractors for any errors or omission. Safe digging practices, in Your Scheme/Reference: 29311 accordance with HS(G)47, must be used to verify and establish the actual position of mains, pipes, services and other apparatus on site before any mechanical plant is used. It is your responsibility to ensure that this information is provided to all persons (either direct labour or contractors) working for you on or near gas apparatus. The information included on this plan should not be referred to beyond a period of 28 days from the date of issue. View extent: 100m, 100m In case of emergency call - 0800 111 999 Scale: 1:500 (When plotted at A4) Crown Copyright @ - This plan is reproduced from or based on the OS map by Cadent Gas Limited, with the sanction of the controller of HM Stationary Office. Crown Copyright Reserved. Ordnance Survey Licence number 100024886

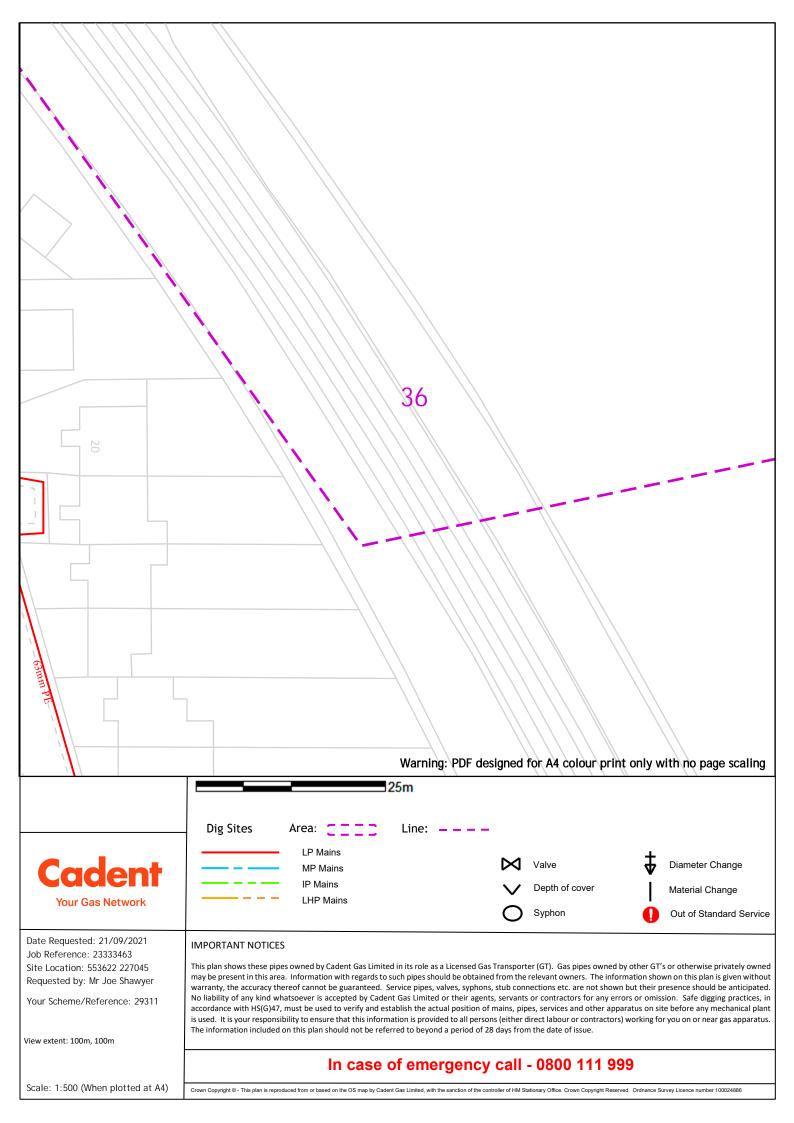
31




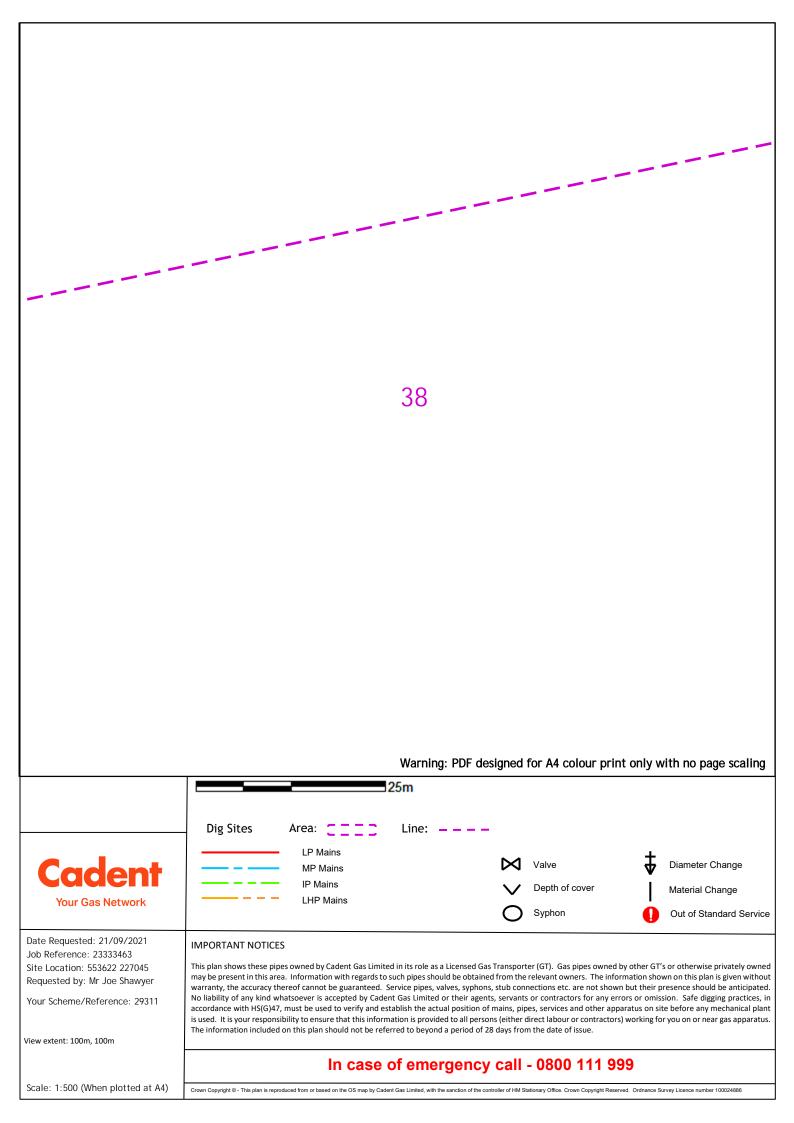




















Specification for Safe Working in the Vicinity of Cadent Assets

CAD/SP/SSW/22 August 2021





Contents

Cad	lent contact details	3
Step	p by Step Process	4
Introduction		6
1.	Scope	7
2.	Formal Consent	8
3.	Location of Gas Assets	11
4.	Temporary and Permanent Protective Measures	12
5. Gas	Working in the Vicinity of a High or Intermediate Pressure s Asset (Operating at Pressures Greater than 2 bar)	13
6. (Ope	Working in the Vicinity of a Medium Pressure Gas Asset erating at Pressures Greater than 75 mbar but not Exceeding 2 bar)	22
7. (Ope	Working in the Vicinity of a Low Pressure Gas Asset erating at Pressures up to 75 mbar)	34
8.	Working in the Vicinity of a Pressure Reduction Installation (PRI)	46
9.	Tree Planting	47
10.	Unidentified Exposed Pipes	
11.	Action in case of Damage to an Asset	
12.	References	50
13.	Glossary of Terms	51
Appendix A – Asset Location Markers		52

