

Job Reference: 26730192

Site Location: 545699 228538

Scale: 1:8969 (When plotted at A4)

Requested by: Mrs Lynn Rusling Your Scheme/Reference: UTT/22/2046/PINS

whole or in part without written consent of Gigaclear Ltd. The location of Gigaclear's apparatus is indicated on the plan for general guidance but the exact location may vary from that shown. Gigaclear Ltd cannot guarantee the accuracy of this document and Safe Digging Practices should always be used to identify the exact location of any utility's plant. Gigaclear Ltd accept no liability for any errors or omissions.

Gigaclear Route

In Emergency Call: 01865 59 11 21



.22m RH Warning: PDF designed for A4 colour print only with no page scaling The quality and accuracy of any print will depend on your printer, your computer and its print **■**50m Dig Sites Area: | _ _ _ | Line: settings. Measurements scaled from this plan may not match measurements between the same points on the ground. Date Requested: 26/08/2022 The information on this document is proprietary and shall not be used, copied, reproduced or disclosed in Job Reference: 26730192 whole or in part without written consent of Gigaclear Ltd. The location of Gigaclear's apparatus is indicated on Site Location: 545699 228538 the plan for general guidance but the exact location may vary from that shown. Gigaclear Ltd cannot guarantee Requested by: Gigaclear Ltd, Mrs Lynn Rusling Building 1, Wyndyke Furlong, the accuracy of this document and Safe Digging Practices should always be used to identify the exact location Your Scheme/Reference: Abingdon, UTT/22/2046/PINS of any utility's plant. Gigaclear Ltd accept no liability for any errors or omissions. **OX14 1UQ** T: 01865 59 11 21

CROWN COPYRIGHT © All Rights Reserved. Ordnance Survey Licence number: 0100031673

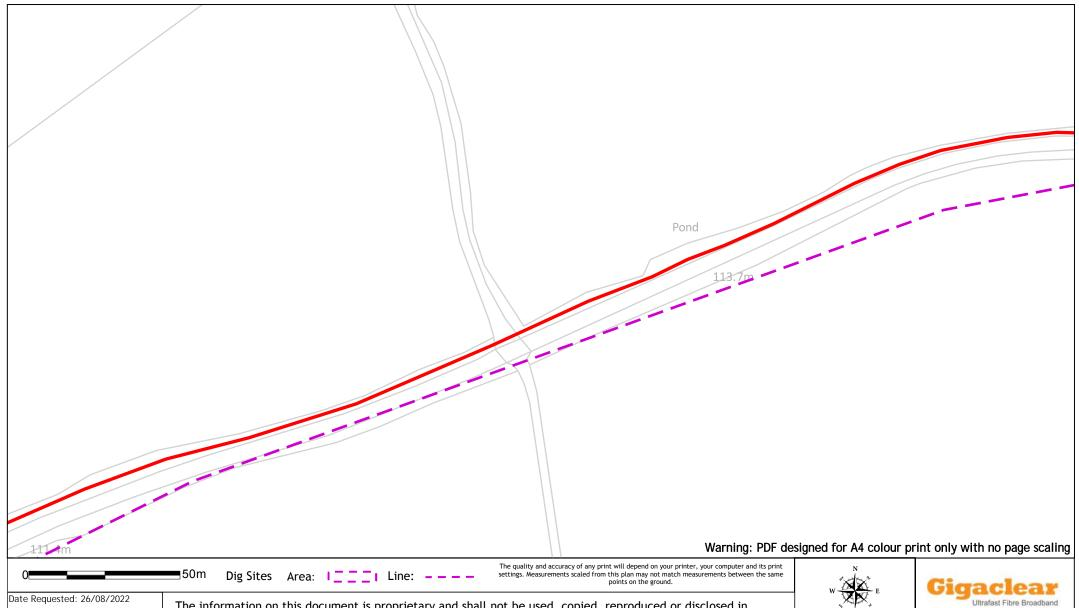
Warning: PDF designed for colour print only with no page scaling. This Information is given as a guide only and its accuracy cannot be guaranteed Plans generated by DigSAFE Pro™ software provided by LinesearchbeforeUdig.

In Emergency Call: 01865 59 11 21

Gigaclear Route

Scale: 1:1250 (When plotted at A4)

diversions@Gigaclear.com



Job Reference: 26730192 Site Location: 545699 228538

Requested by: Mrs Lynn Rusling Your Scheme/Reference: UTT/22/2046/PINS

Scale: 1:1250 (When plotted at A4)

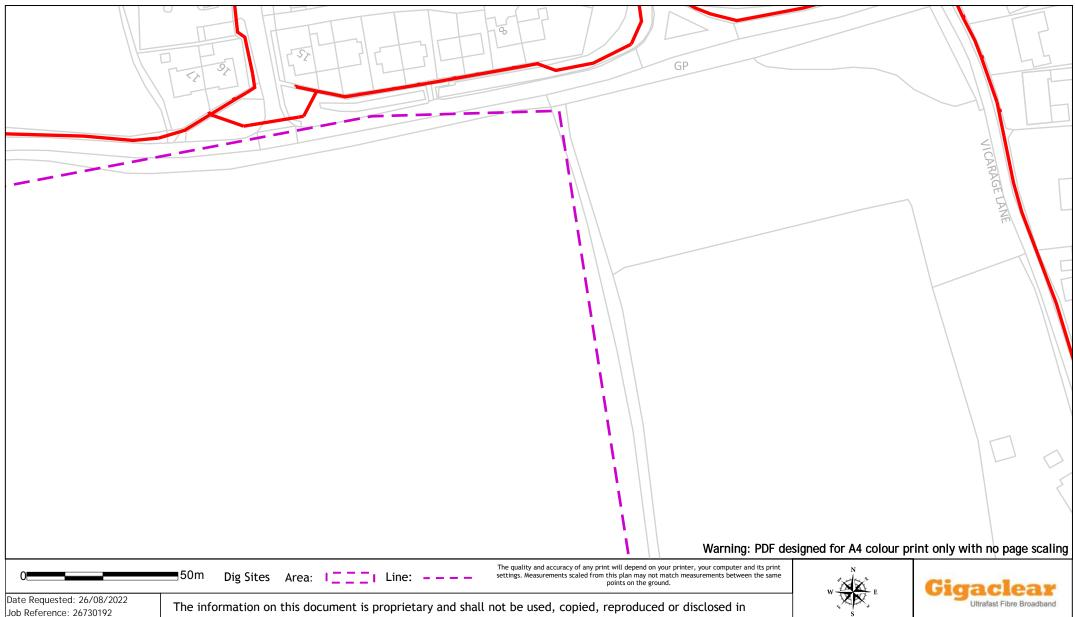
The information on this document is proprietary and shall not be used, copied, reproduced or disclosed in whole or in part without written consent of Gigaclear Ltd. The location of Gigaclear's apparatus is indicated on the plan for general guidance but the exact location may vary from that shown. Gigaclear Ltd cannot guarantee the accuracy of this document and Safe Digging Practices should always be used to identify the exact location of any utility's plant. Gigaclear Ltd accept no liability for any errors or omissions.

Gigaclear Route

In Emergency Call: 01865 59 11 21







Site Location: 545699 228538

Requested by: Mrs Lynn Rusling Your Scheme/Reference: UTT/22/2046/PINS

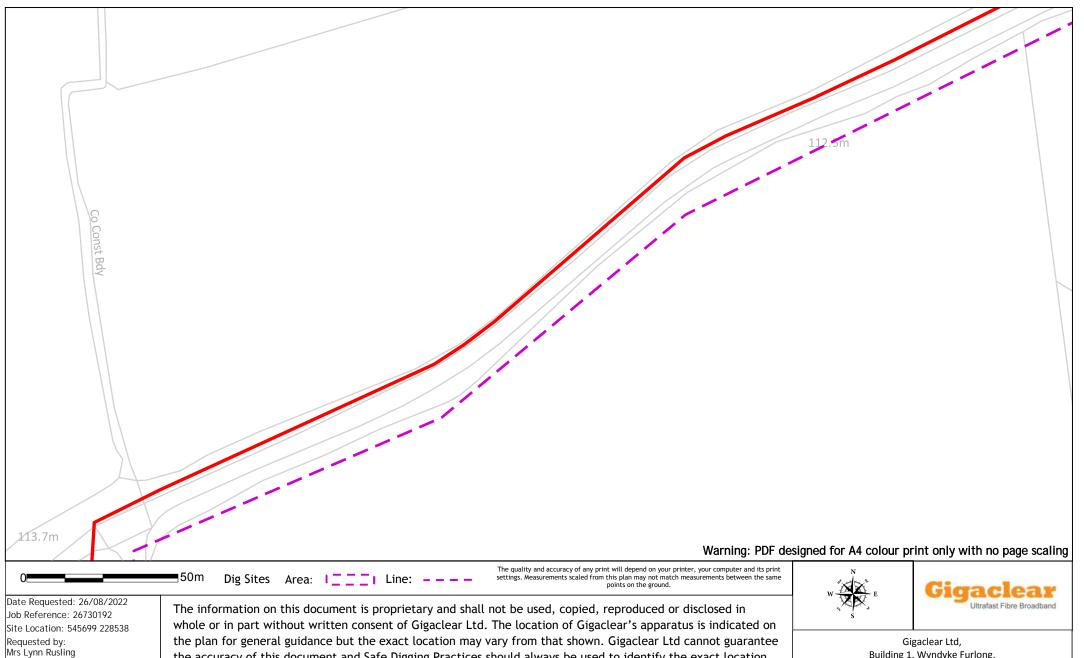
Scale: 1:1250 (When plotted at A4)

whole or in part without written consent of Gigaclear Ltd. The location of Gigaclear's apparatus is indicated on the plan for general guidance but the exact location may vary from that shown. Gigaclear Ltd cannot guarantee the accuracy of this document and Safe Digging Practices should always be used to identify the exact location of any utility's plant. Gigaclear Ltd accept no liability for any errors or omissions.

Gigaclear Route

In Emergency Call: 01865 59 11 21





Your Scheme/Reference:


UTT/22/2046/PINS

Scale: 1:1250 (When plotted at A4)


the accuracy of this document and Safe Digging Practices should always be used to identify the exact location of any utility's plant. Gigaclear Ltd accept no liability for any errors or omissions.

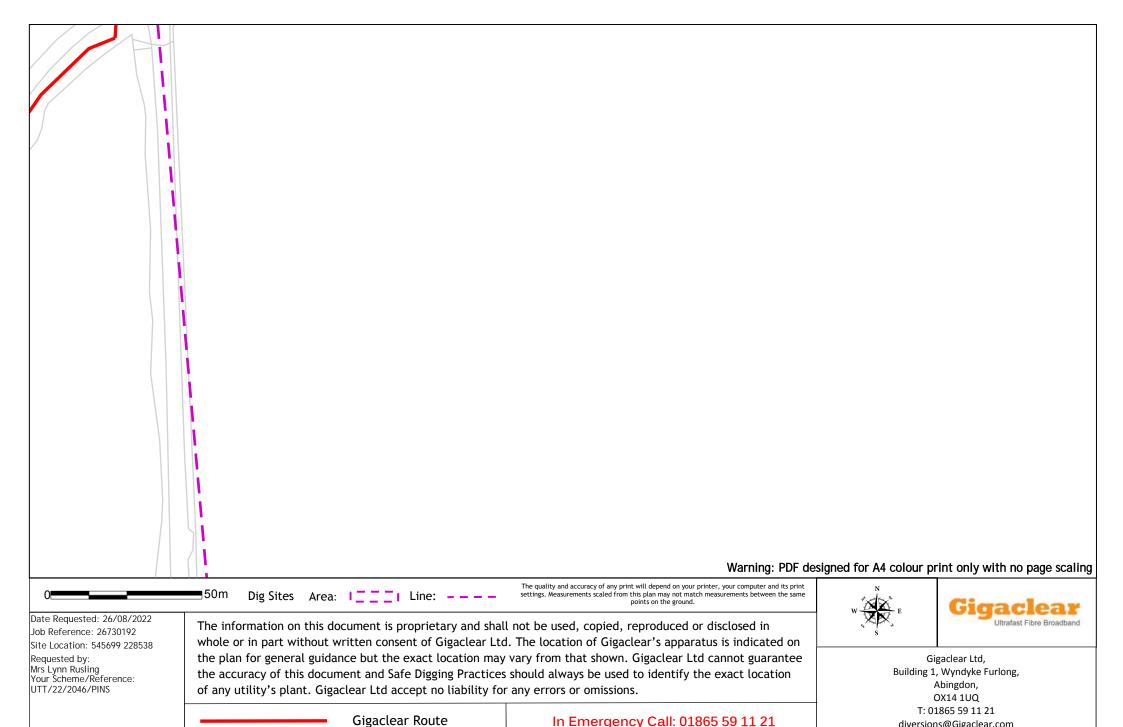
Gigaclear Route

In Emergency Call: 01865 59 11 21



CROWN COPYRIGHT © All Rights Reserved. Ordnance Survey Licence number: 0100031673
Warning: PDF designed for colour print only with no page scaling. This Information is given as a guide only and its accuracy cannot be guaranteed
Plans generated by DigSAFE Pro™ software provided by LinesearchbeforeUdig.






CROWN COPYRIGHT © All Rights Reserved. Ordnance Survey Licence number: 0100031673 Warning: PDF designed for colour print only with no page scaling. This Information is given as a guide only and its accuracy cannot be guaranteed

Plans generated by DigSAFE Pro™ software provided by LinesearchbeforeUdig.

Scale: 1:1250 (When plotted at A4)

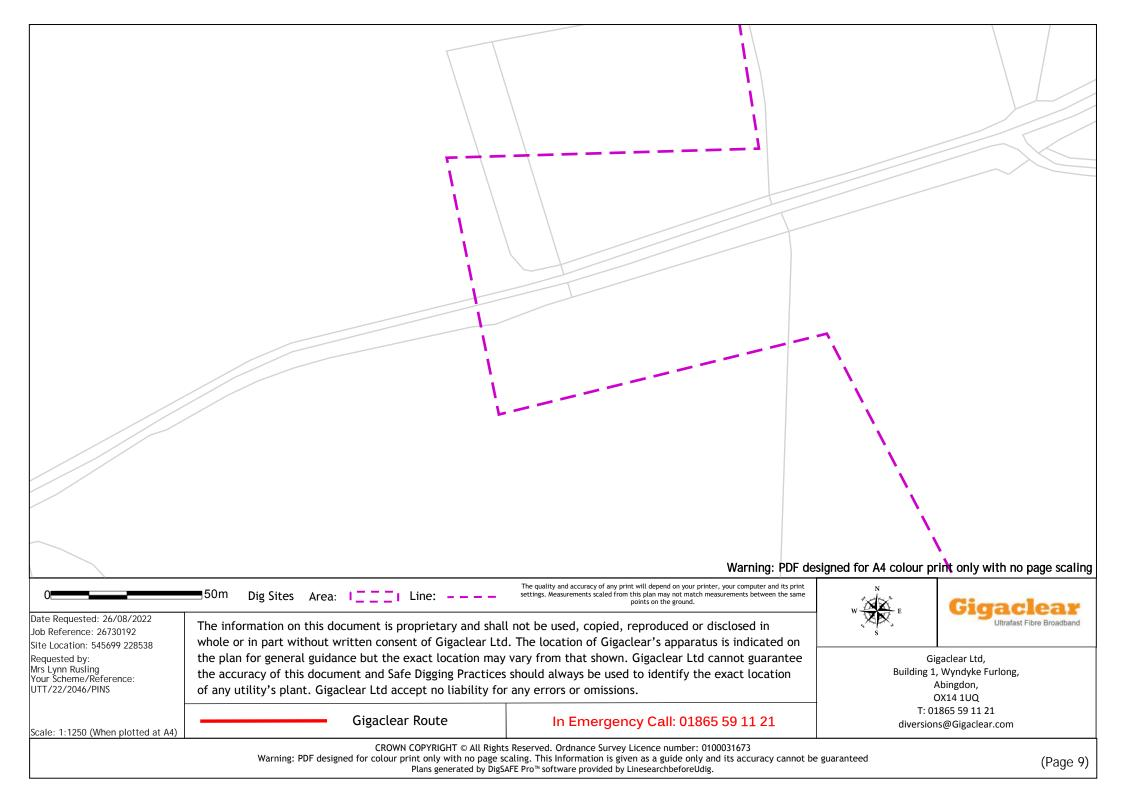
(Page 7)

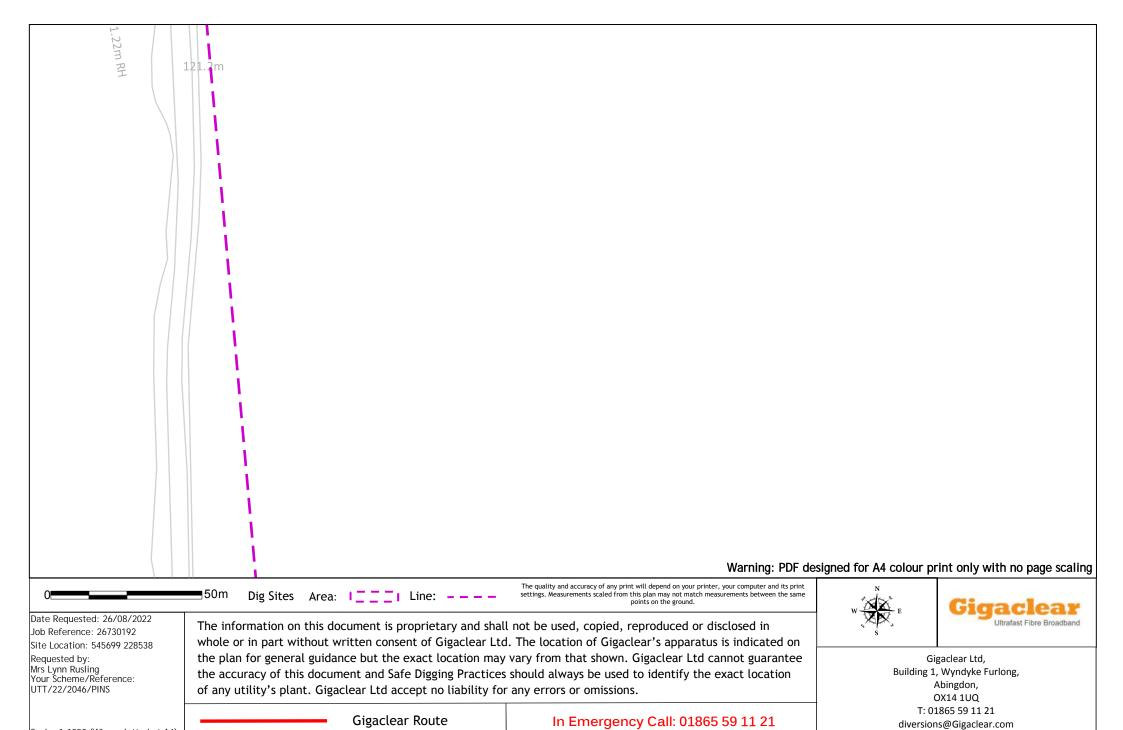
diversions@Gigaclear.com



CROWN COPYRIGHT © All Rights Reserved. Ordnance Survey Licence number: 0100031673


Warning: PDF designed for colour print only with no page scaling. This Information is given as a guide only and its accuracy cannot be guaranteed Plans generated by DigSAFE Pro™ software provided by LinesearchbeforeUdig.





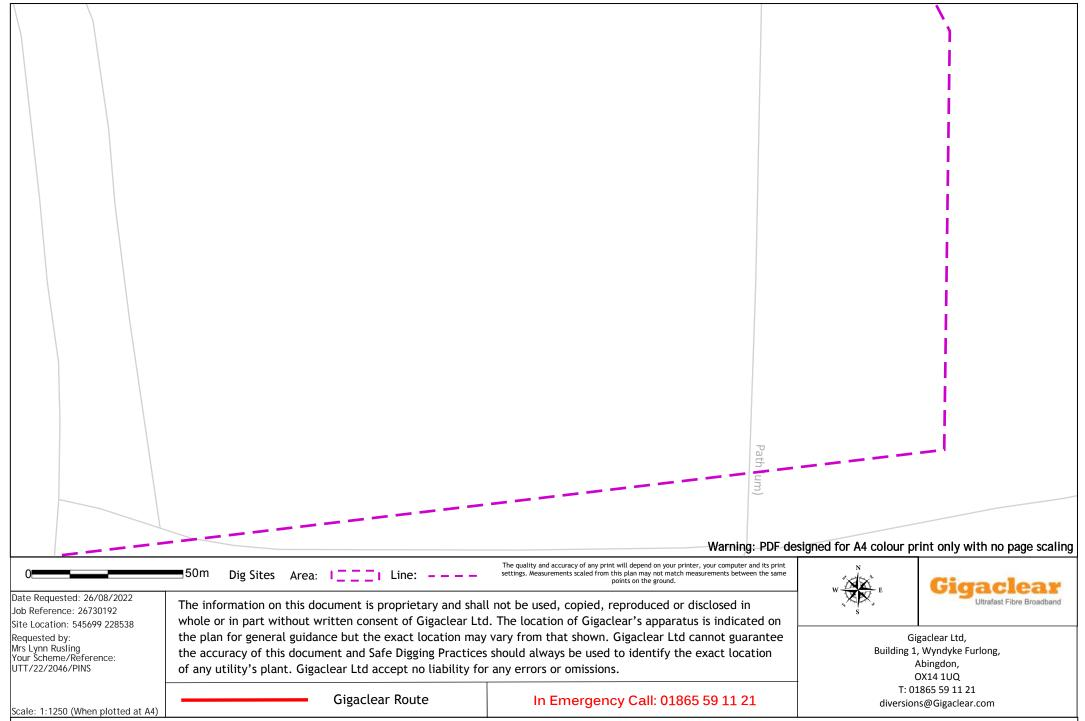
CROWN COPYRIGHT © All Rights Reserved. Ordnance Survey Licence number: 0100031673
Warning: PDF designed for colour print only with no page scaling. This Information is given as a guide only and its accuracy cannot be guaranteed
Plans generated by DigSAFE Pro™ software provided by LinesearchbeforeUdig.

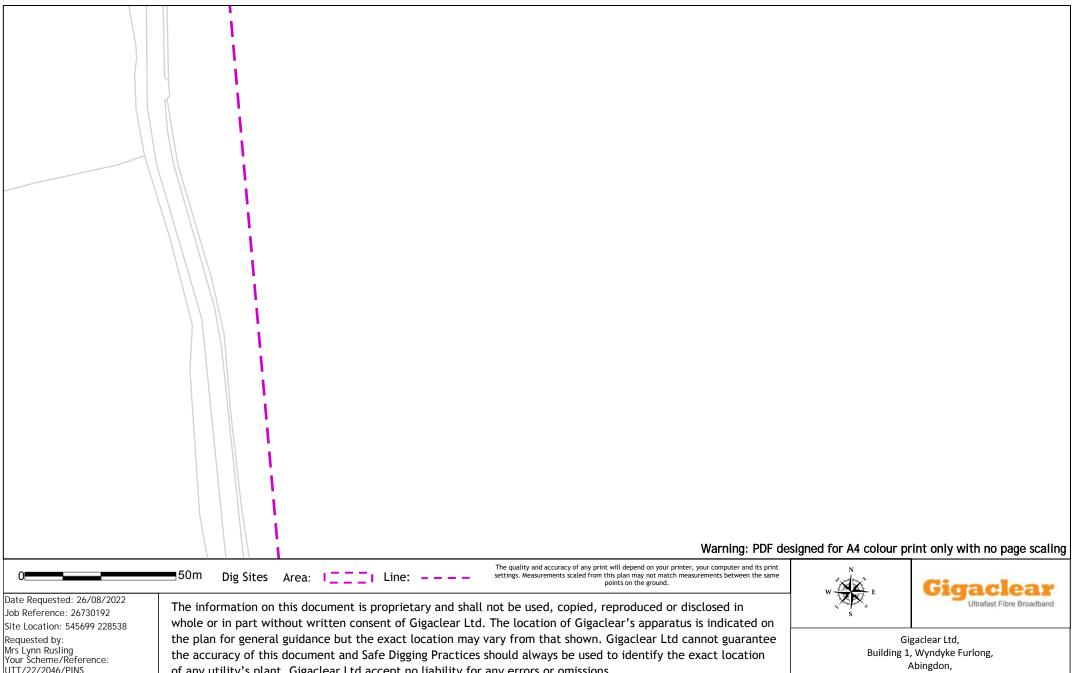
Scale: 1:1250 (When plotted at A4)



CROWN COPYRIGHT © All Rights Reserved. Ordnance Survey Licence number: 0100031673

Warning: PDF designed for colour print only with no page scaling. This Information is given as a guide only and its accuracy cannot be guaranteed Plans generated by DigSAFE Pro™ software provided by LinesearchbeforeUdig.





UTT/22/2046/PINS


Scale: 1:1250 (When plotted at A4)

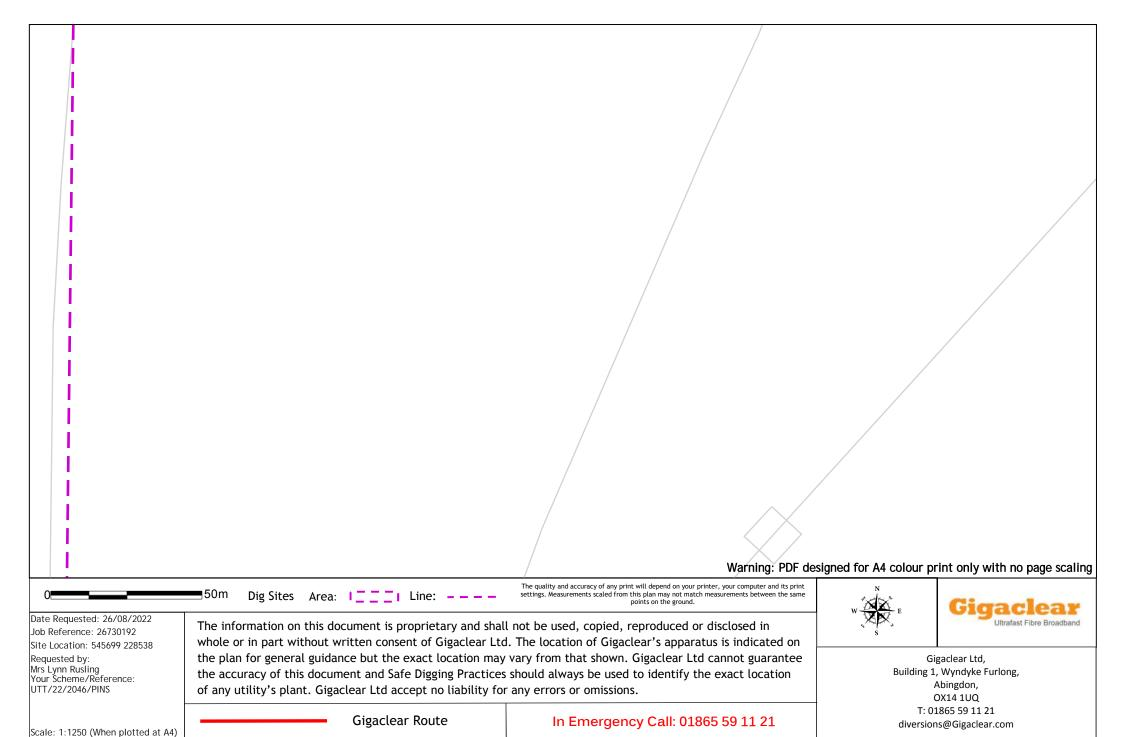
of any utility's plant. Gigaclear Ltd accept no liability for any errors or omissions.

Gigaclear Route

In Emergency Call: 01865 59 11 21

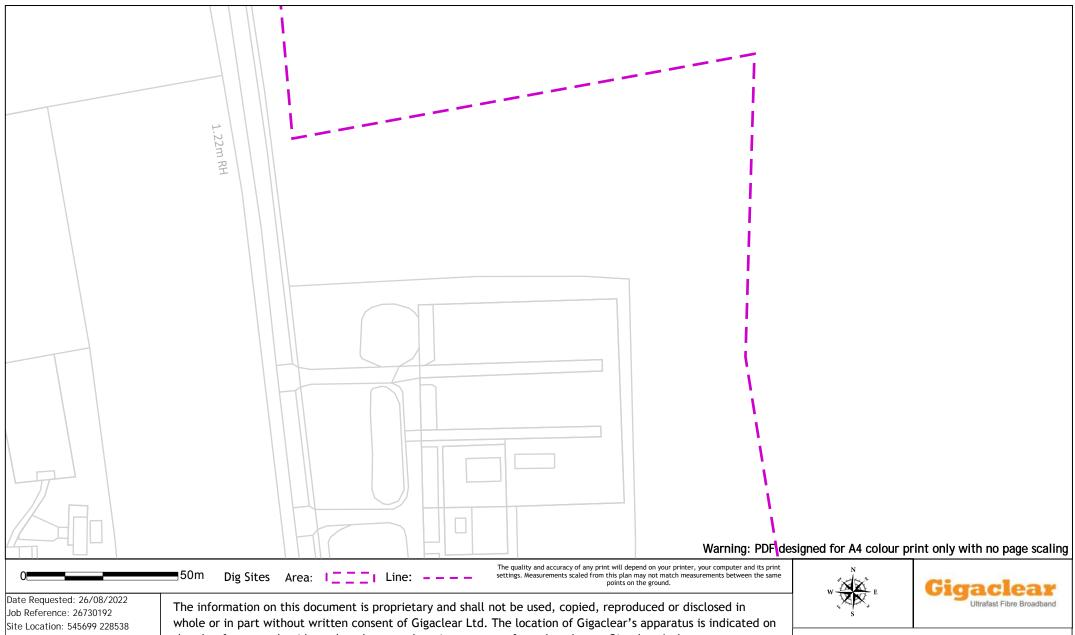
OX14 1UQ T: 01865 59 11 21 diversions@Gigaclear.com





CROWN COPYRIGHT © All Rights Reserved. Ordnance Survey Licence number: 0100031673

Warning: PDF designed for colour print only with no page scaling. This Information is given as a guide only and its accuracy cannot be guaranteed Plans generated by DigSAFE Pro™ software provided by LinesearchbeforeUdig.



Site Location: 545699 22853 Requested by:

Mrs Lynn Rusling Your Scheme/Reference: UTT/22/2046/PINS

Scale: 1:1250 (When plotted at A4)

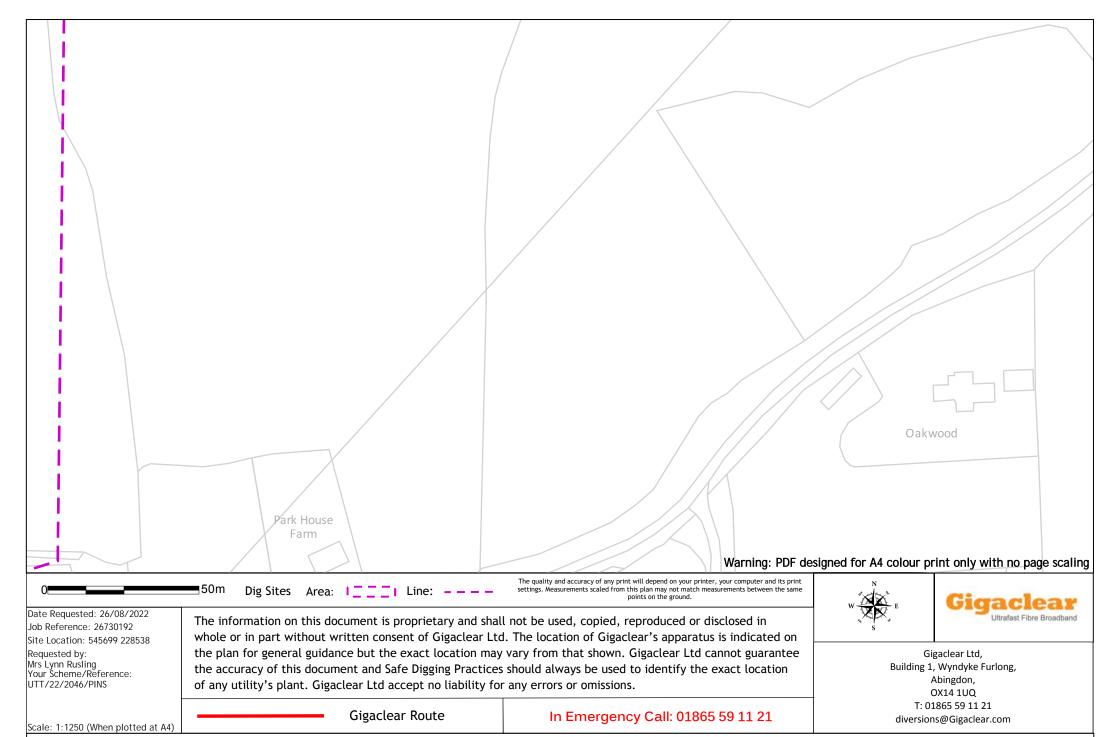
The information on this document is proprietary and shall not be used, copied, reproduced or disclosed in whole or in part without written consent of Gigaclear Ltd. The location of Gigaclear's apparatus is indicated on the plan for general guidance but the exact location may vary from that shown. Gigaclear Ltd cannot guarantee the accuracy of this document and Safe Digging Practices should always be used to identify the exact location of any utility's plant. Gigaclear Ltd accept no liability for any errors or omissions.

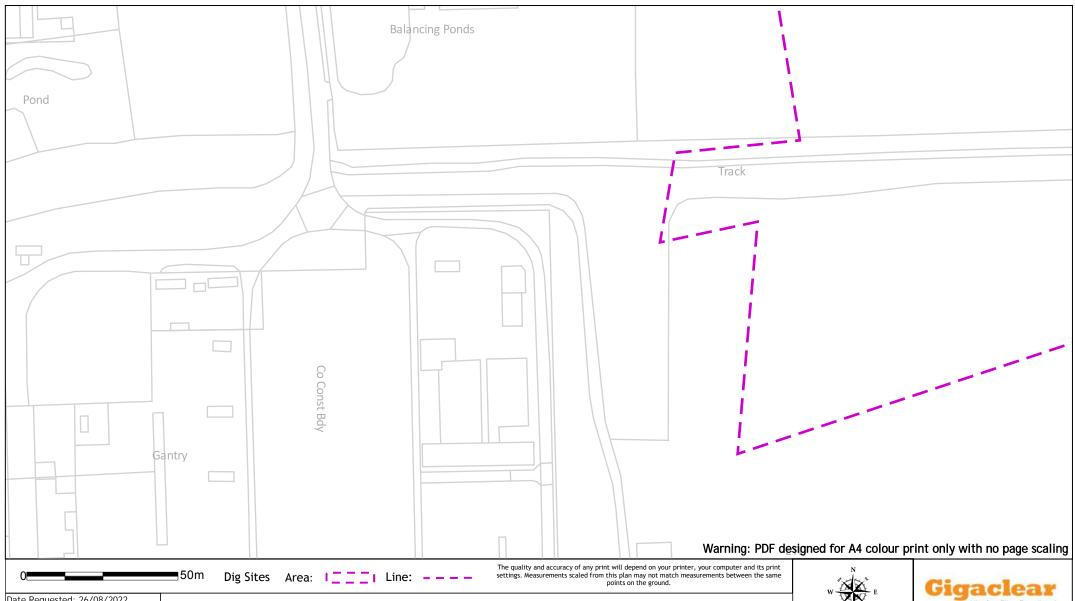
Gigaclear Route

In Emergency Call: 01865 59 11 21

Tower Warning: PDF designed for A4 colour print only with no page scaling The quality and accuracy of any print will depend on your printer, your computer and its print **■**50m Dig Sites Area: | _ _ _ | Line: - - - settings. Measurements scaled from this plan may not match measurements between the same points on the ground. Date Requested: 26/08/2022 The information on this document is proprietary and shall not be used, copied, reproduced or disclosed in Job Reference: 26730192 whole or in part without written consent of Gigaclear Ltd. The location of Gigaclear's apparatus is indicated on Site Location: 545699 228538 the plan for general guidance but the exact location may vary from that shown. Gigaclear Ltd cannot guarantee Requested by: Gigaclear Ltd. Mrs Lynn Rusling Building 1, Wyndyke Furlong, the accuracy of this document and Safe Digging Practices should always be used to identify the exact location Your Scheme/Reference: Abingdon, UTT/22/2046/PINS of any utility's plant. Gigaclear Ltd accept no liability for any errors or omissions. **OX14 1UQ** T: 01865 59 11 21 Gigaclear Route In Emergency Call: 01865 59 11 21 diversions@Gigaclear.com Scale: 1:1250 (When plotted at A4)

CROWN COPYRIGHT © All Rights Reserved. Ordnance Survey Licence number: 0100031673
Warning: PDF designed for colour print only with no page scaling. This Information is given as a guide only and its accuracy cannot be guaranteed
Plans generated by DigSAFE Pro™ software provided by LinesearchbeforeUdig.





Date Requested: 26/08/2022 Job Reference: 26730192 Site Location: 545699 228538

Requested by: Mrs Lynn Rusling Your Scheme/Reference: UTT/22/2046/PINS

Scale: 1:1250 (When plotted at A4)

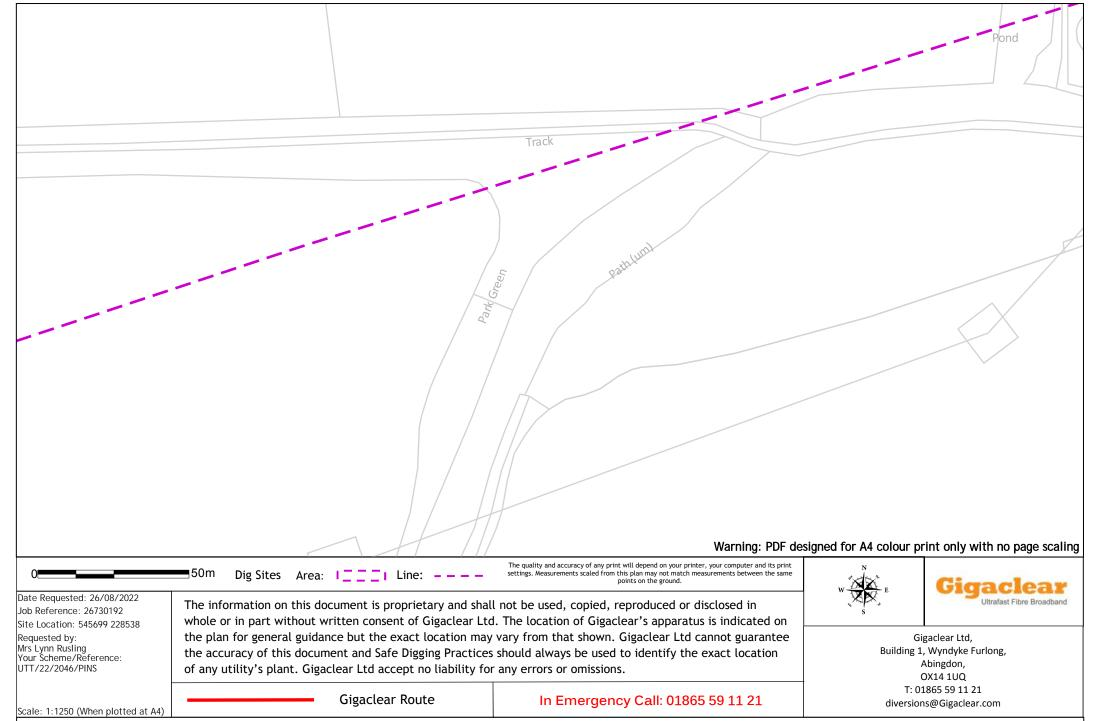
The information on this document is proprietary and shall not be used, copied, reproduced or disclosed in whole or in part without written consent of Gigaclear Ltd. The location of Gigaclear's apparatus is indicated on the plan for general guidance but the exact location may vary from that shown. Gigaclear Ltd cannot guarantee the accuracy of this document and Safe Digging Practices should always be used to identify the exact location of any utility's plant. Gigaclear Ltd accept no liability for any errors or omissions.

Gigaclear Route

In Emergency Call: 01865 59 11 21



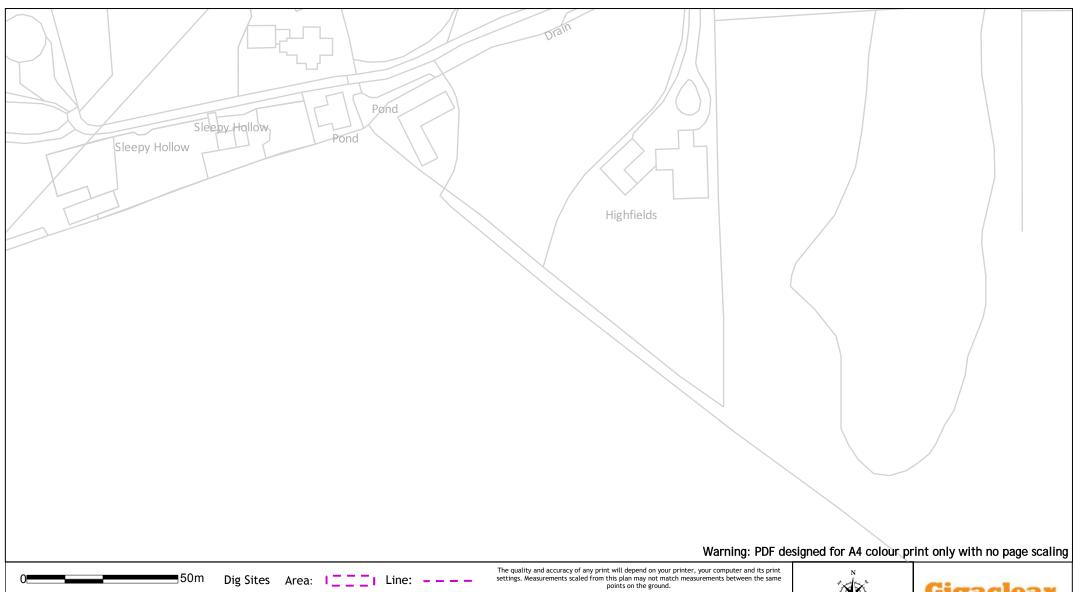




CROWN COPYRIGHT © All Rights Reserved. Ordnance Survey Licence number: 0100031673

Warning: PDF designed for colour print only with no page scaling. This Information is given as a guide only and its accuracy cannot be guaranteed

Plans generated by DigSAFE Pro™ software provided by LinesearchbeforeUdig.



Date Requested: 26/08/2022 Job Reference: 26730192 Site Location: 545699 228538

Requested by: Mrs Lynn Rusling Your Scheme/Reference: UTT/22/2046/PINS

Scale: 1:1250 (When plotted at A4)

The information on this document is proprietary and shall not be used, copied, reproduced or disclosed in whole or in part without written consent of Gigaclear Ltd. The location of Gigaclear's apparatus is indicated on the plan for general guidance but the exact location may vary from that shown. Gigaclear Ltd cannot guarantee the accuracy of this document and Safe Digging Practices should always be used to identify the exact location of any utility's plant. Gigaclear Ltd accept no liability for any errors or omissions.

Gigaclear Route

In Emergency Call: 01865 59 11 21



