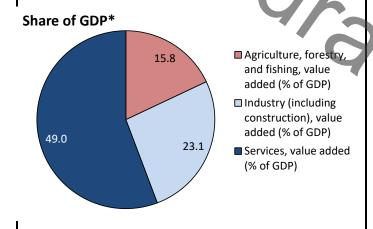
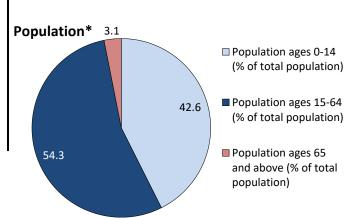
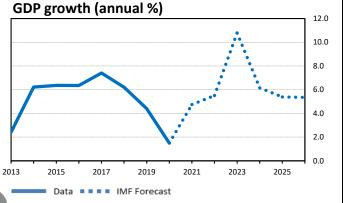
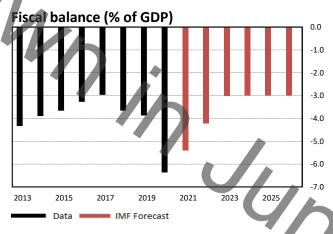


Due to the method of estimating value added, pie chart may not add up to 100%



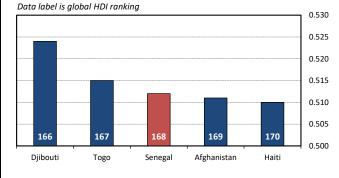


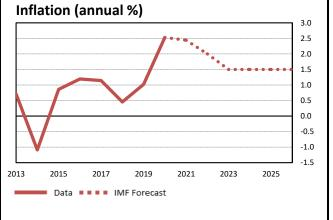


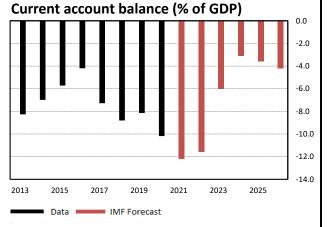




(1= highly developed, 0= undeveloped)

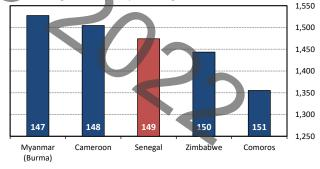








GDP per capita (\$US)



Factsheet updated October 2021. Next update April	Senegal Most o				ta refers to 2020 (*indicates the most recent available) (all forecasts from Oct 2021 IMF data)			
Macroeconomy		Population				Trade & Investment  † for latest statistics, see DIT factsheets  https://www.gov.uk/government/collections/trade-and-investment-factsheets		
Real annual GDP growth (%)	1.5	Population (millions)			16.74	Current account I	balance (% of GDP)	-10.2
GDP at Purchasing Power Parity (\$U\$ bn)	58.6	Population growth rate (% change)			2.747	Current account balance (\$US bn)		-2.5
GDP at Purchasing Power Parity per capita (\$)	3,502.5	Urban population (%)			48.1	Total exports of goods and services (\$US bn)		5.0
GDP at PPP as a share of world (%)	0.0	Development				Total imports of goods and services (\$US bn)		9.5
Government Finance		Human Capital Index score for 2020 (min 0, max 1)			0.42	Exports of goods to UK (£m)†		44
General government net debt (% of GDP)		Human Development Index (min 0, max 1)*			0.51	Imports of goods from UK (£m)†		249
General government gross debt (% of GDP)	68.7	Life expectancy at birth (years)*			67.9	Exports of services to UK (£m)†		14
Fiscal balance (% of GDP)	-6.4	Literacy rates (%)*			51.9	Imports of services from UK (£m)†		48
General government revenue (% of GDP)	20.0	Income inequality (equality 0, inequality 100)*			_	Exports + imports as share of GDP (%)		58.9
General government expenditure (% of GDP)	26.4	Internet users (% population)*			39.5	Inward direct investment flow (\$US bn)*		0.98
Current health expenditure (% of GDP)*	4.0	Net aid received per capita (\$US)*			88.6	Inward direct investment stocks (\$US bn)*		6.4
Public education expenditure (% of GDP)*	4.8	Infant mortality (per 1,000 live births)			32.7	Emissions & Environment		
Military expenditure (% of GDP)*	1.6	Fertility Rate*			4.56	CO <sub>2</sub> emissions pe	r capita (tonnes)*	0.6
Foreign Exchange reserves (\$US bn)*	-	Personal remittances, received (% of GDP)			10.28	Pump price for petrol (\$US per litre)*		1.14
Energy		Net ODA received (% of GNI)			6.37	Energy use per capita (kg of oil equivalent)*		-
Oil production (thousand barrels per day)	-	Poverty headcount ratio at \$1.90 per day*			-	Food imports (% share of goods imports)*		19.6
Gas production (bn cubic metres per year)	-	Poverty headcount ratio at \$3.20 per day*			<b>_</b>	Forest area (% of land area)*		41.9
Net energy imports (% of energy use)*	ı	QF				Agricultural land (% of land area)*		46.1
Forecast and comparison with other countries/territories								
		Value Gl			obal Ranking (1-185)		Comparator countries/torri	torios in 2020
Indicator	2020	2021 forecast	2026 forecast	2020	2021 forecast	2026 forecast	Comparator countries/terri	tories in 2020
Population (million)	16.7	17.2	19.7	68	67	62	Below Netherlands, Above Chad	UK rank is 21
Nominal GDP (\$US bn)	24.7	27.6	40.8	101	100	37	Below Cambodia, Above El Salvador	UK rank is 5
GDP/capita (\$US)	1,474	1,603	2,231	149	149	111	Below Lower middle income Economy Average (\$2555.38)	UK rank is 22
Real annual GDP growth (%)	1.5	4.7	5.4	23	72	20	Above Lower Middle Income Economy Average (-2.9%)	UK rank is 161
General government gross debt (% of GDP)	68.7	71.9	58.3			orld Economic Outlook	, World Bank WDI	
Fiscal balance (% of GDP)	-6.4	-5.4	-3.0	Balance of Payments and ON international number Development indicators.				ommonus alth
Annual inflation rate (%)	2.5	2.4	1.5	Factsheets for 185 countries and a detailed sources page can be found on the Economics Unit SharePoint (FCDO users only):  **Boundary Commonwealth				
Unemployment rate (%)	-	-	-	https://www.gov.uk/s	tovernment/collections/fco-economic-factsheets			
Compiled by the FCDO Economics and Evaluation Directorate using data from external sources. Contact Sophie. Appleyard@fco.gov.uk for more information about this factsheet.								