



National Gas Emergency Number: 0800 111 999*

Gas Emergency Number: 0800 40 40 90*

*Available 24 hours, 7 days/week. Calls may be recorded and monitored.

Asset Protection Gas Transmission National Grid Warwick CV34 6DA

Our Ref: 25862482 S62A/22/0000004

Tuesday, 07 June 2022

Lynn Rusling Council Offices London Road Saffron Walden Essex CB11 4ER

National Grid Gas - No Assets Affected Letter

Dear Sir/ Madam,

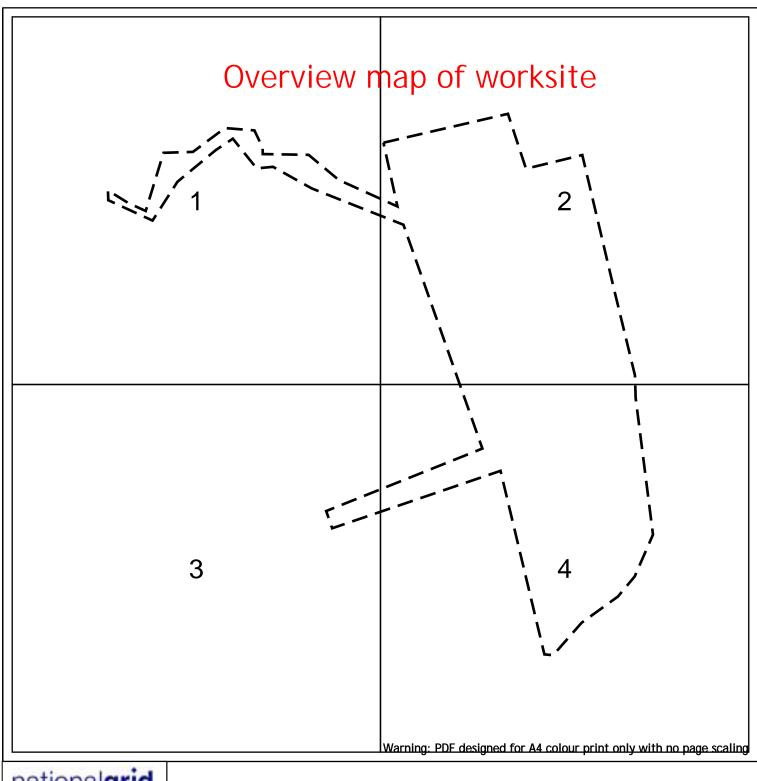
An assessment has been carried out with respect to National Grid Gas Transmission plc's apparatus and the proposed work location. Based on the location entered into the system for assessment the area has been found to not affect any of National Grid Gas Transmission plc's apparatus.

If you have any questions, or suspect for any reason that the above may be incorrect, please don't hesitate to contact us at the suspect for any reason that the above may be incorrect, please don't hesitate to contact us at the suspect for any reason that the above may be incorrect, please don't hesitate to contact us at the suspect for any reason that the above may be incorrect, please don't hesitate to contact us at the suspect for any reason that the above may be incorrect, please don't hesitate to contact us at the suspect for any reason that the above may be incorrect, please don't hesitate to contact us at the suspect for any reason that the above may be incorrect, please don't hesitate to contact us at the suspect for any reason that the above may be incorrect, please don't hesitate to contact us at the suspect for any reason that the above may be incorrect, please don't hesitate to contact us at the suspect for any reason that the suspe

Please note this response and any attached map(s) are valid for 28 days

Yours sincerely

Asset Protection Team



national**grid**

National Grid House Warwick Technology Park

Gallows Hill Warwick CV34 6DA

AssetProtection@NationalGrid.com

Date Requested: 07/06/2022 Job Reference: 25862482 Site Location: 556007 222827 Requested by: Mrs Lynn Rusling

Your Scheme/Reference: S62A/22/0000004

Line: _ _ _ _ Dig Sites Area: _

NHP Mains

IMPORTANT NOTICES

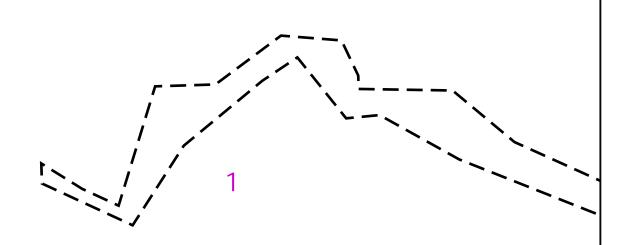
This plan shows those pipes owned by National Grid Limited in its role as a licensed Gas Transporter (GT). Gas pipes owned by other GTs, or otherwise privately owned, may be present in this area. Information with regards to such pipes should be obtained from the relevant owners. The information shown on this plan is given without warranty, the accuracy thereof cannot be guaranteed. Service pipes, valves, syphons, stub connections, etc., are not shown but their presence should be anticipated. No liability of any kind whatsoever is accepted by National Grid Limited or their agents, servants or contractors for any error or omission. Safe digging practices, in accordance with HS(G)47, must be used to verify and establish the actual position of mains, pipes, services and other apparatus on site before any mechanical plant is used. It is your responsibility to ensure that this information is provided to all persons (either direct labour or contractors) working for you on or near gas apparatus. The information included on this plan should not be referred to beyond a period of 28 days from the date of issue.

National Grid Gas Emergency Number: 0800 40 40 90

Available 24 hours, 7 days/week. Calls may be recorded and monitored

Scale: 1:5125 (When plotted at A4)

Crown Copyright @ - Reproduced by permission of Ordnance Survey on behalf of HMSO. And database right 2021. All rights reserved. Ordnance Survey Licence number 0100059731



Warning: PDF designed for A4 colour print only with no page scaling

national**grid**

National Grid House Warwick Technology Park Gallows Hill

Gallows Hill Warwick CV34 6DA

AssetProtection@NationalGrid.com

Date Requested: 07/06/2022 Job Reference: 25862482 Site Location: 556007 222827 Requested by: Mrs Lynn Rusling

Your Scheme/Reference: S62A/22/0000004

100m

Dig Sites Area: [] Line: - - -

NHP Mains

IMPORTANT NOTICES


This plan shows those pipes owned by National Grid Limited in its role as a licensed Gas Transporter (GT). Gas pipes owned by other GTs, or otherwise privately owned, may be present in this area. Information with regards to such pipes should be obtained from the relevant owners. The information shown on this plan is given without warranty, the accuracy thereof cannot be guaranteed. Service pipes, valves, syphons, stub connections, etc., are not shown but their presence should be anticipated. No liability of any kind whatsoever is accepted by National Grid Limited or their agents, servants or contractors for any error or omission. Safe digging practices, in accordance with HS(G)47, must be used to verify and establish the actual position of mains, pipes, services and other apparatus on site before any mechanical plant is used. It is your responsibility to ensure that this information is provided to all persons (either direct labour or contractors) working for you on or near gas apparatus. The information included on this plan should not be referred to beyond a period of 28 days from the date of issue.


National Grid Gas Emergency Number: 0800 40 40 90


Available 24 hours, 7 days/week. Calls may be recorded and monitored $\,$

Scale: 1:2500 (When plotted at A4)

Crown Copyright @ - Reproduced by permission of Ordnance Survey on behalf of HMSO. And database right 2021. All rights reserved. Ordnance Survey Licence number 0100059731







National Grid House Warwick Technology Park Gallows Hill Warwick CV34 6DA

AssetProtection@NationalGrid.com

Date Requested: 07/06/2022 Job Reference: 25862482 Site Location: 556007 222827 Requested by: Mrs Lynn Rusling

Your Scheme/Reference: S62A/22/0000004

NHP Mains

IMPORTANT NOTICES

This plan shows those pipes owned by National Grid Limited in its role as a licensed Gas Transporter (GT). Gas pipes owned by other GTs, or otherwise privately owned, may be present in this area. Information with regards to such pipes should be obtained from the relevant owners. The information shown on this plan is given without warranty, the accuracy thereof cannot be guaranteed. Service pipes, valves, syphons, stub connections, etc., are not shown but their presence should be anticipated. No liability of any kind whatsoever is accepted by National Grid Limited or their agents, servants or contractors for any error or omission. Safe digging practices, in accordance with HS(G)47, must be used to verify and establish the actual position of mains, pipes, services and other apparatus on site before any mechanical plant is used. It is your responsibility to ensure that this information is provided to all persons (either direct labour or contractors) working for you on or near gas apparatus. The information included on this plan should not be referred to beyond a period of 28 days from the date of issue.

National Grid Gas Emergency Number: 0800 40 40 90

Available 24 hours, 7 days/week. Calls may be recorded and monitored

Scale: 1:2500 (When plotted at A4)

Crown Copyright @ - Reproduced by permission of Ordnance Survey on behalf of HMSO. And database right 2021. All rights reserved. Ordnance Survey Licence number 0100059731

ENQUIRY SUMMARY

Received Date

07/06/2022 12:19

Work Start Date

08/06/2022

Your Reference

S62A/22/0000004

Location

Centre Point: 556007 222827

X Extent: Y Extent:

Postcode: CM226PT

Map Options

Paper Size: A4

Orientation: PORTRAIT

Scale: 1:2500

Real World Extents: 739m x 734m

Enquirer Details

Organisation Name: Uttlesford District Council

Contact Name: Lynn Rusling

Email Address: planning@uttlesford.gov.uk

Telephone: 01799 510605

Address: Council Offices London Road, Saffron Walden, Essex, CB11 4ER

Enquiry Type

Initial Enquiry

Activity Type

Planning Applications

Work Types

Solar Farm

Notes/Works Description (if supplied)

Site Contact Name (if supplied)

Site Contact Number (if supplied)