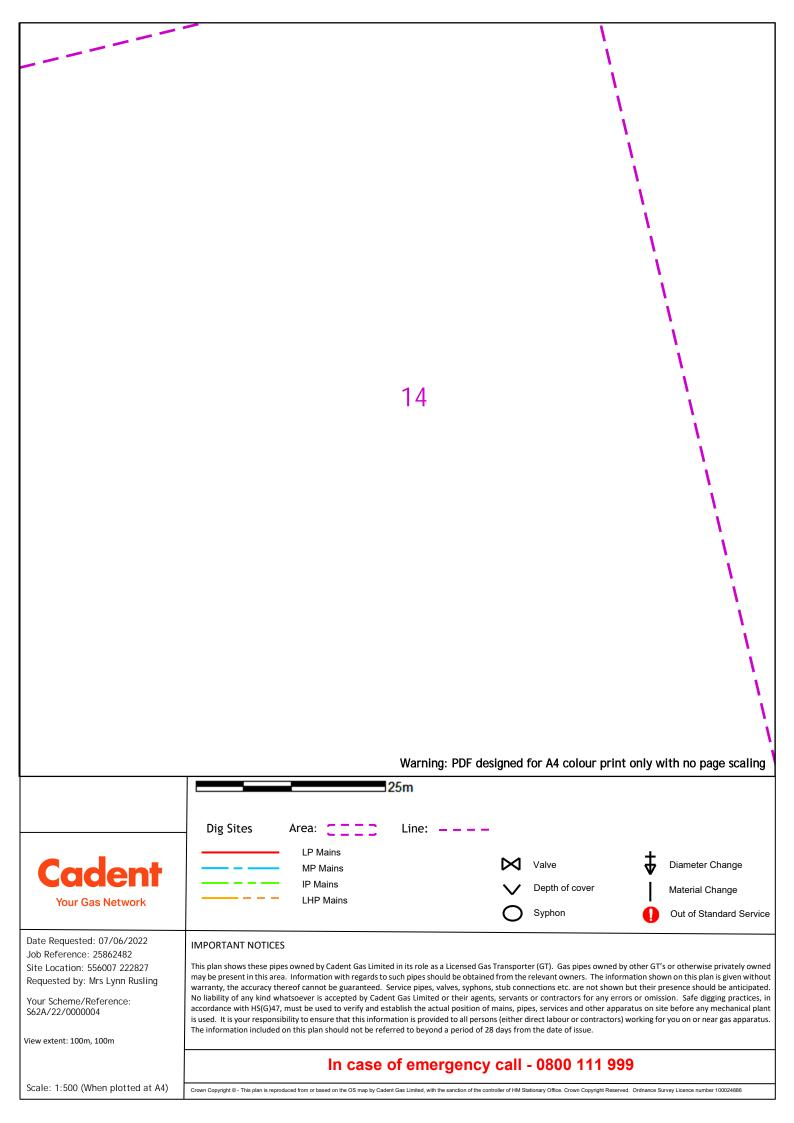


Warning: PDF designed for A4 colour print only with no page scaling 25m **Dig Sites** Area: Line: _ _ _ _ LP Mains Valve **Diameter Change** Cadent MP Mains IP Mains Depth of cover Material Change LHP Mains Your Gas Network Syphon Out of Standard Service Π Date Requested: 07/06/2022 **IMPORTANT NOTICES** Job Reference: 25862482 This plan shows these pipes owned by Cadent Gas Limited in its role as a Licensed Gas Transporter (GT). Gas pipes owned by other GT's or otherwise privately owned Site Location: 556007 222827 may be present in this area. Information with regards to such pipes should be obtained from the relevant owners. The information shown on this plan is given without Requested by: Mrs Lynn Rusling warranty, the accuracy thereof cannot be guaranteed. Service pipes, valves, syphons, stub connections etc. are not shown but their presence should be anticipated. No liability of any kind whatsoever is accepted by Cadent Gas Limited or their agents, servants or contractors for any errors or omission. Safe digging practices, in Your Scheme/Reference: accordance with HS(G)47, must be used to verify and establish the actual position of mains, pipes, services and other apparatus on site before any mechanical plant S62A/22/0000004 is used. It is your responsibility to ensure that this information is provided to all persons (either direct labour or contractors) working for you on or near gas apparatus. The information included on this plan should not be referred to beyond a period of 28 days from the date of issue. View extent: 100m, 100m In case of emergency call - 0800 111 999 Scale: 1:500 (When plotted at A4) Crown Copyright @ - This plan is reproduced from or based on the OS map by Cadent Gas Limited, with the sanction of the controller of HM Stationary Office. Crown Copyright Reserved. Ordnance Survey Licence number 100024886



Dig Sites Area: _____ Line: ____ LP Mains Valve MP Mains Valve Diameter Change

Warning: PDF designed for A4 colour print only with no page scaling

Depth of cover

Syphon

Material Change

Π

Out of Standard Service

IMPORTANT NOTICES

This plan shows these pipes owned by Cadent Gas Limited in its role as a Licensed Gas Transporter (GT). Gas pipes owned by other GT's or otherwise privately owned may be present in this area. Information with regards to such pipes should be obtained from the relevant owners. The information shown on this plan is given without warranty, the accuracy thereof cannot be guaranteed. Service pipes, valves, syphons, stub connections etc. are not shown but their presence should be anticipated. No liability of any kind whatsoever is accepted by Cadent Gas Limited or their agents, servants or contractors for any errors or omission. Safe digging practices, in accordance with HS(G)47, must be used to verify and establish the actual position of mains, pipes, services and other apparatus on site before any mechanical plant is used. It is your responsibility to ensure that this information is provided to all persons (either direct labour or contractors) working for you on or near gas apparatus. The information intig plan should not be referred to beyond a period of 28 days from the date of issue.

View extent: 100m, 100m

S62A/22/0000004

15

25m

IP Mains

LHP Mains

In case of emergency call - 0800 111 999

Scale: 1:500 (When plotted at A4)

Caden

Date Requested: 07/06/2022

Site Location: 556007 222827


Requested by: Mrs Lynn Rusling

Job Reference: 25862482

Your Scheme/Reference:

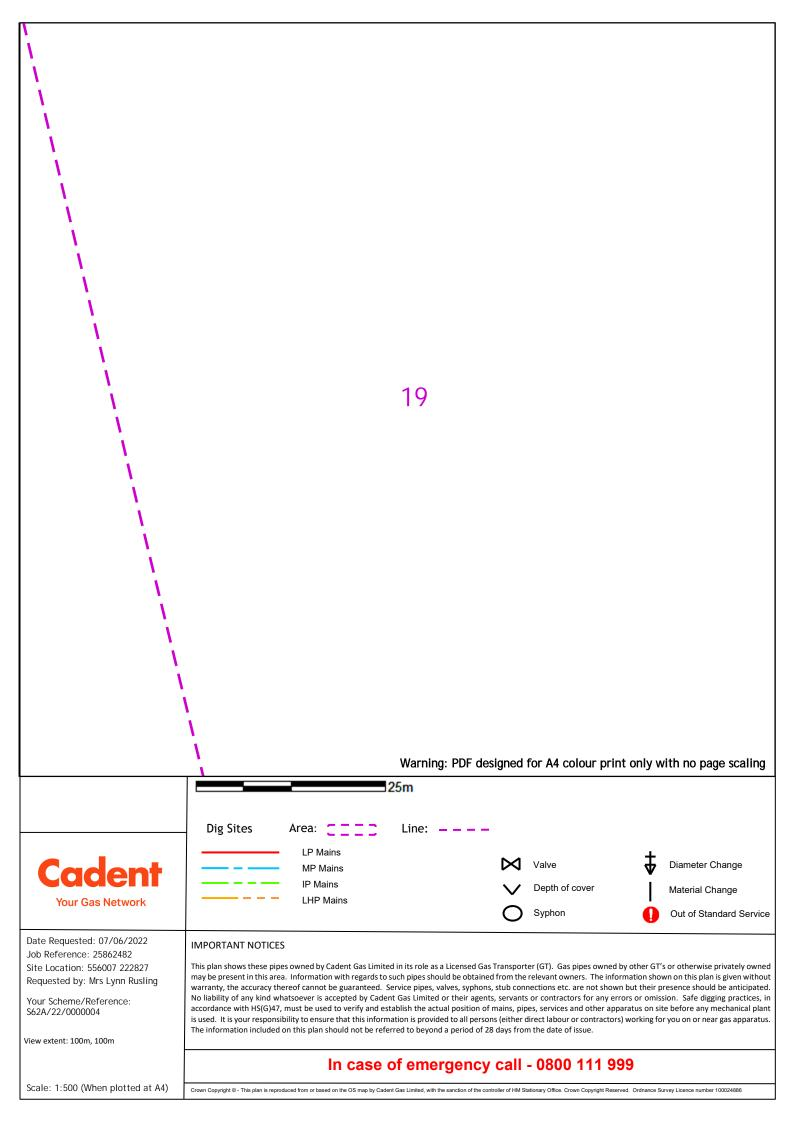
Your Gas Network

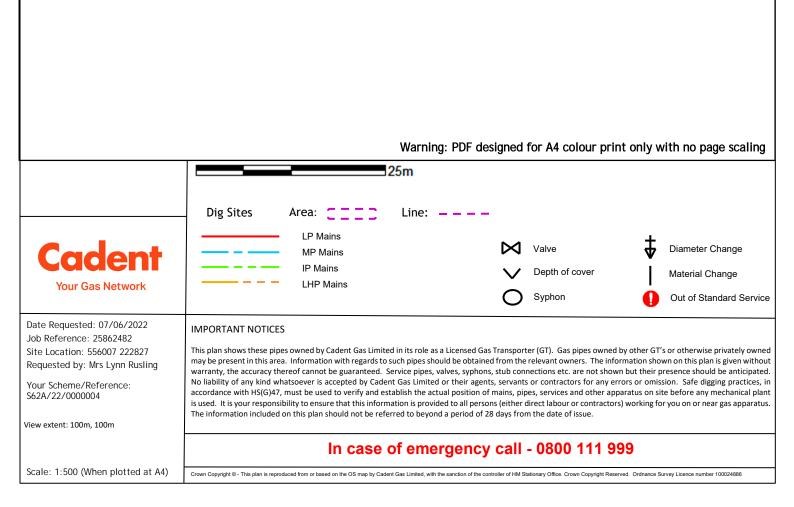
Crown Copyright © - This plan is reproduced from or based on the OS map by Cadent Gas Limited, with the sanction of the controller of HM Stationary Office. Crown Copyright Reserved. Ordnance Survey Licence number 100024886




Warning: PDF designed for A4 colour print only with no page scaling 25m **Dig Sites** Area: Line: _ _ _ _ LP Mains Valve **Diameter Change** Caden MP Mains IP Mains Depth of cover Material Change LHP Mains Your Gas Network Syphon Out of Standard Service Π Date Requested: 07/06/2022 **IMPORTANT NOTICES** Job Reference: 25862482 This plan shows these pipes owned by Cadent Gas Limited in its role as a Licensed Gas Transporter (GT). Gas pipes owned by other GT's or otherwise privately owned Site Location: 556007 222827 may be present in this area. Information with regards to such pipes should be obtained from the relevant owners. The information shown on this plan is given without Requested by: Mrs Lynn Rusling warranty, the accuracy thereof cannot be guaranteed. Service pipes, valves, syphons, stub connections etc. are not shown but their presence should be anticipated. No liability of any kind whatsoever is accepted by Cadent Gas Limited or their agents, servants or contractors for any errors or omission. Safe digging practices, in Your Scheme/Reference: accordance with HS(G)47, must be used to verify and establish the actual position of mains, pipes, services and other apparatus on site before any mechanical plant S62A/22/0000004 is used. It is your responsibility to ensure that this information is provided to all persons (either direct labour or contractors) working for you on or near gas apparatus. The information included on this plan should not be referred to beyond a period of 28 days from the date of issue. View extent: 100m, 100m In case of emergency call - 0800 111 999 Scale: 1:500 (When plotted at A4) Crown Copyright @ - This plan is reproduced from or based on the OS map by Cadent Gas Limited, with the sanction of the controller of HM Stationary Office. Crown Copyright Reserved. Ordnance Survey Licence number 100024886

Warning: PDF designed for A4 colour print only with no page scaling 25m **Dig Sites** Area: Line: _ _ _ _ LP Mains Valve **Diameter Change** Caden MP Mains IP Mains Depth of cover Material Change LHP Mains Your Gas Network Syphon Out of Standard Service Π Date Requested: 07/06/2022 **IMPORTANT NOTICES** Job Reference: 25862482 This plan shows these pipes owned by Cadent Gas Limited in its role as a Licensed Gas Transporter (GT). Gas pipes owned by other GT's or otherwise privately owned Site Location: 556007 222827 may be present in this area. Information with regards to such pipes should be obtained from the relevant owners. The information shown on this plan is given without Requested by: Mrs Lynn Rusling warranty, the accuracy thereof cannot be guaranteed. Service pipes, valves, syphons, stub connections etc. are not shown but their presence should be anticipated. No liability of any kind whatsoever is accepted by Cadent Gas Limited or their agents, servants or contractors for any errors or omission. Safe digging practices, in Your Scheme/Reference: accordance with HS(G)47, must be used to verify and establish the actual position of mains, pipes, services and other apparatus on site before any mechanical plant S62A/22/0000004 is used. It is your responsibility to ensure that this information is provided to all persons (either direct labour or contractors) working for you on or near gas apparatus. The information included on this plan should not be referred to beyond a period of 28 days from the date of issue. View extent: 100m, 100m In case of emergency call - 0800 111 999 Scale: 1:500 (When plotted at A4) Crown Copyright @ - This plan is reproduced from or based on the OS map by Cadent Gas Limited, with the sanction of the controller of HM Stationary Office. Crown Copyright Reserved. Ordnance Survey Licence number 100024886







)



Warning: PDF designed for A4 colour print only with no page scaling 25m **Dig Sites** Area: Line: _ _ _ _ LP Mains Valve **Diameter Change** Cadent MP Mains IP Mains Depth of cover Material Change LHP Mains Your Gas Network Syphon Out of Standard Service Π Date Requested: 07/06/2022 **IMPORTANT NOTICES** Job Reference: 25862482 This plan shows these pipes owned by Cadent Gas Limited in its role as a Licensed Gas Transporter (GT). Gas pipes owned by other GT's or otherwise privately owned Site Location: 556007 222827 may be present in this area. Information with regards to such pipes should be obtained from the relevant owners. The information shown on this plan is given without Requested by: Mrs Lynn Rusling warranty, the accuracy thereof cannot be guaranteed. Service pipes, valves, syphons, stub connections etc. are not shown but their presence should be anticipated. Your Scheme/Reference: No liability of any kind whatsoever is accepted by Cadent Gas Limited or their agents, servants or contractors for any errors or omission. Safe digging practices, in accordance with HS(G)47, must be used to verify and establish the actual position of mains, pipes, services and other apparatus on site before any mechanical plant S62A/22/0000004 is used. It is your responsibility to ensure that this information is provided to all persons (either direct labour or contractors) working for you on or near gas apparatus. The information included on this plan should not be referred to beyond a period of 28 days from the date of issue. View extent: 100m, 100m In case of emergency call - 0800 111 999 Scale: 1:500 (When plotted at A4) Crown Copyright @ - This plan is reproduced from or based on the OS map by Cadent Gas Limited, with the sanction of the controller of HM Stationary Office. Crown Copyright Reserved. Ordnance Survey Licence number 100024886



Warning: PDF designed for A4 colour print only with no page scaling 25m **Dig Sites** Area: Line: _ _ _ _ LP Mains Valve **Diameter Change** Cadent MP Mains IP Mains Depth of cover Material Change LHP Mains Your Gas Network Syphon Out of Standard Service Π Date Requested: 07/06/2022 **IMPORTANT NOTICES** Job Reference: 25862482 This plan shows these pipes owned by Cadent Gas Limited in its role as a Licensed Gas Transporter (GT). Gas pipes owned by other GT's or otherwise privately owned Site Location: 556007 222827 may be present in this area. Information with regards to such pipes should be obtained from the relevant owners. The information shown on this plan is given without Requested by: Mrs Lynn Rusling warranty, the accuracy thereof cannot be guaranteed. Service pipes, valves, syphons, stub connections etc. are not shown but their presence should be anticipated. Your Scheme/Reference: No liability of any kind whatsoever is accepted by Cadent Gas Limited or their agents, servants or contractors for any errors or omission. Safe digging practices, in accordance with HS(G)47, must be used to verify and establish the actual position of mains, pipes, services and other apparatus on site before any mechanical plant S62A/22/0000004 is used. It is your responsibility to ensure that this information is provided to all persons (either direct labour or contractors) working for you on or near gas apparatus. The information included on this plan should not be referred to beyond a period of 28 days from the date of issue. View extent: 100m, 100m In case of emergency call - 0800 111 999 Scale: 1:500 (When plotted at A4) Crown Copyright @ - This plan is reproduced from or based on the OS map by Cadent Gas Limited, with the sanction of the controller of HM Stationary Office. Crown Copyright Reserved. Ordnance Survey Licence number 100024886




25m **Dig Sites** Area: Line: _ _ _ _ LP Mains Valve **Diameter Change** Cadent MP Mains IP Mains Depth of cover Material Change LHP Mains Your Gas Network Syphon Out of Standard Service Π Date Requested: 07/06/2022 **IMPORTANT NOTICES** Job Reference: 25862482 This plan shows these pipes owned by Cadent Gas Limited in its role as a Licensed Gas Transporter (GT). Gas pipes owned by other GT's or otherwise privately owned Site Location: 556007 222827 may be present in this area. Information with regards to such pipes should be obtained from the relevant owners. The information shown on this plan is given without Requested by: Mrs Lynn Rusling warranty, the accuracy thereof cannot be guaranteed. Service pipes, valves, syphons, stub connections etc. are not shown but their presence should be anticipated. Your Scheme/Reference: No liability of any kind whatsoever is accepted by Cadent Gas Limited or their agents, servants or contractors for any errors or omission. Safe digging practices, in accordance with HS(G)47, must be used to verify and establish the actual position of mains, pipes, services and other apparatus on site before any mechanical plant S62A/22/0000004 is used. It is your responsibility to ensure that this information is provided to all persons (either direct labour or contractors) working for you on or near gas apparatus. The information included on this plan should not be referred to beyond a period of 28 days from the date of issue. View extent: 100m, 100m In case of emergency call - 0800 111 999

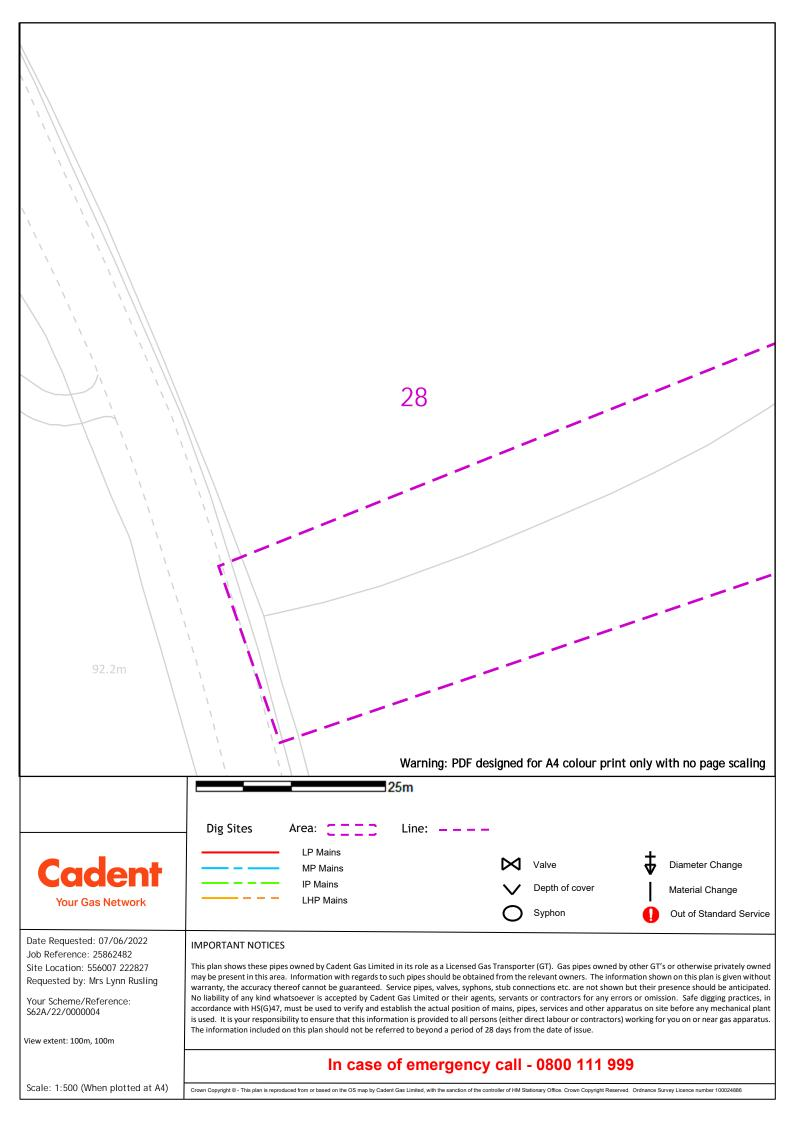
Warning: PDF designed for A4 colour print only with no page scaling

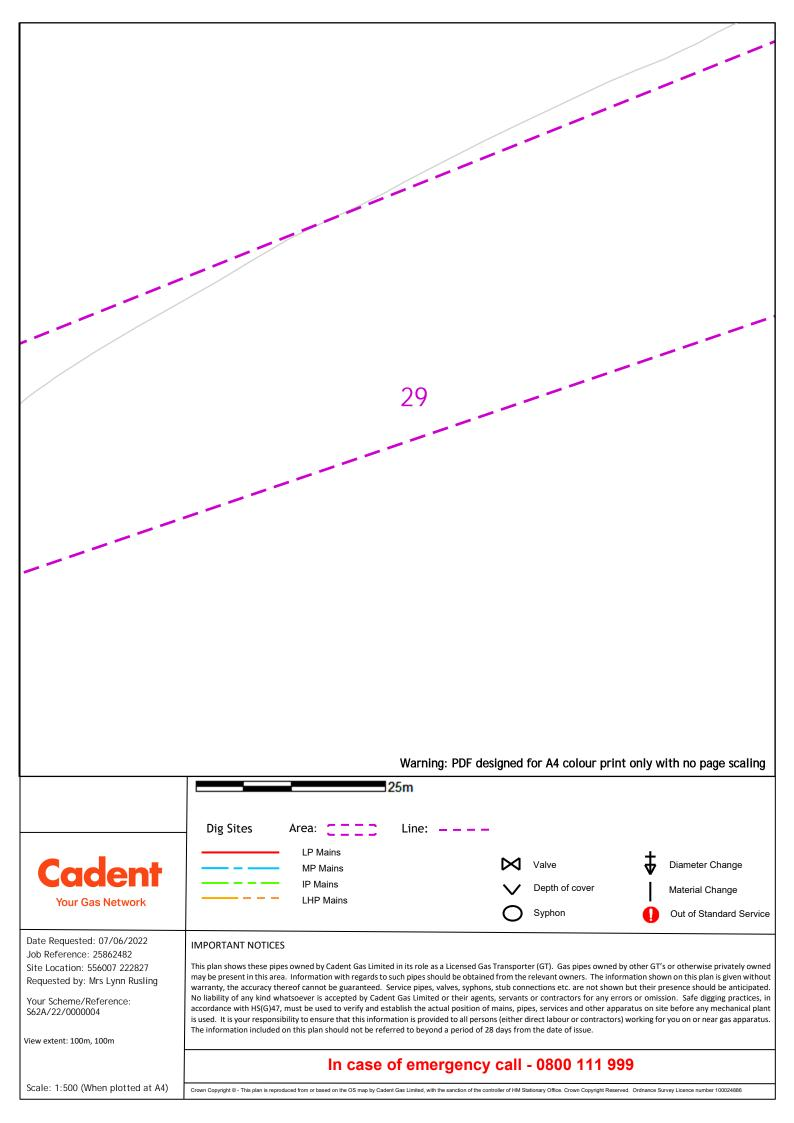
26


Scale: 1:500 (When plotted at A4)

Crown Copyright @ - This plan is reproduced from or based on the OS map by Cadent Gas Limited, with the sanction of the controller of HM Stationary Office. Crown Copyright Reserved. Ordnance Survey Licence number 100024886




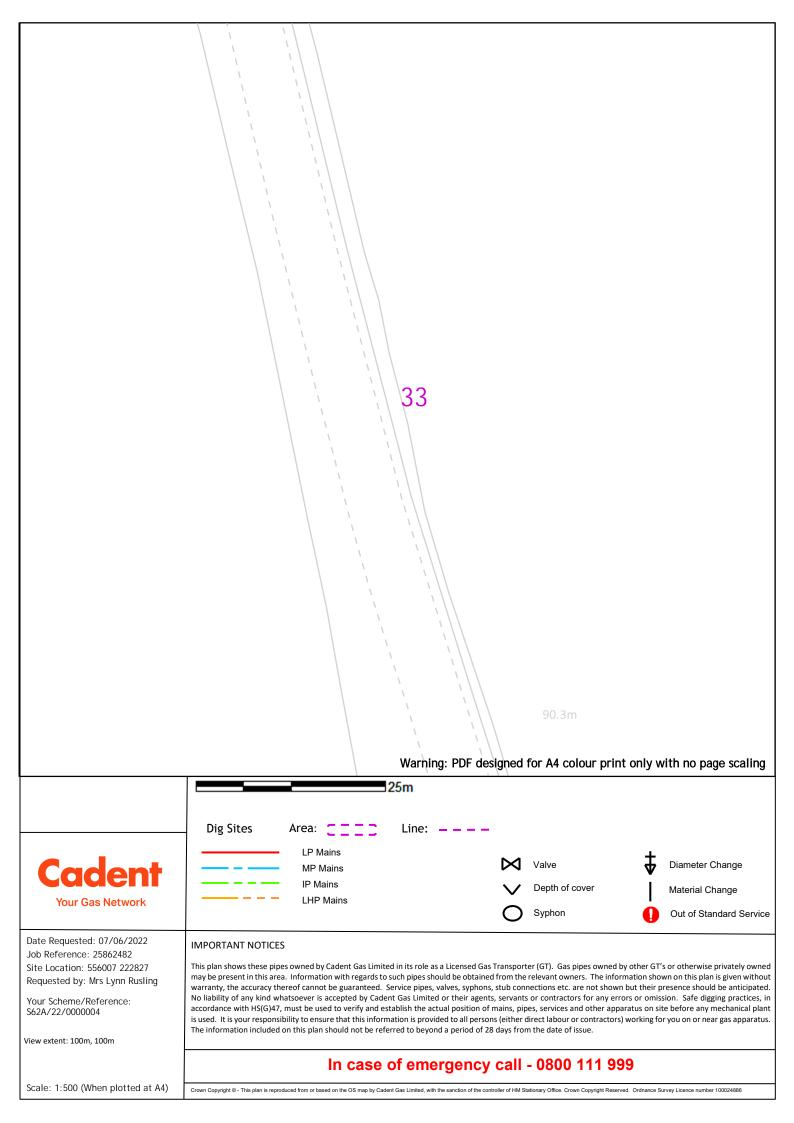






Warning: PDF designed for A4 colour print only with no page scaling 25m **Dig Sites** Area: Line: _ _ _ _ LP Mains Valve **Diameter Change** Caden MP Mains IP Mains Depth of cover Material Change LHP Mains Your Gas Network Syphon Out of Standard Service Π Date Requested: 07/06/2022 **IMPORTANT NOTICES** Job Reference: 25862482 This plan shows these pipes owned by Cadent Gas Limited in its role as a Licensed Gas Transporter (GT). Gas pipes owned by other GT's or otherwise privately owned Site Location: 556007 222827 may be present in this area. Information with regards to such pipes should be obtained from the relevant owners. The information shown on this plan is given without Requested by: Mrs Lynn Rusling warranty, the accuracy thereof cannot be guaranteed. Service pipes, valves, syphons, stub connections etc. are not shown but their presence should be anticipated. No liability of any kind whatsoever is accepted by Cadent Gas Limited or their agents, servants or contractors for any errors or omission. Safe digging practices, in Your Scheme/Reference: accordance with HS(G)47, must be used to verify and establish the actual position of mains, pipes, services and other apparatus on site before any mechanical plant S62A/22/0000004 is used. It is your responsibility to ensure that this information is provided to all persons (either direct labour or contractors) working for you on or near gas apparatus. The information included on this plan should not be referred to beyond a period of 28 days from the date of issue. View extent: 100m, 100m In case of emergency call - 0800 111 999 Scale: 1:500 (When plotted at A4) Crown Copyright @ - This plan is reproduced from or based on the OS map by Cadent Gas Limited, with the sanction of the controller of HM Stationary Office. Crown Copyright Reserved. Ordnance Survey Licence number 100024886




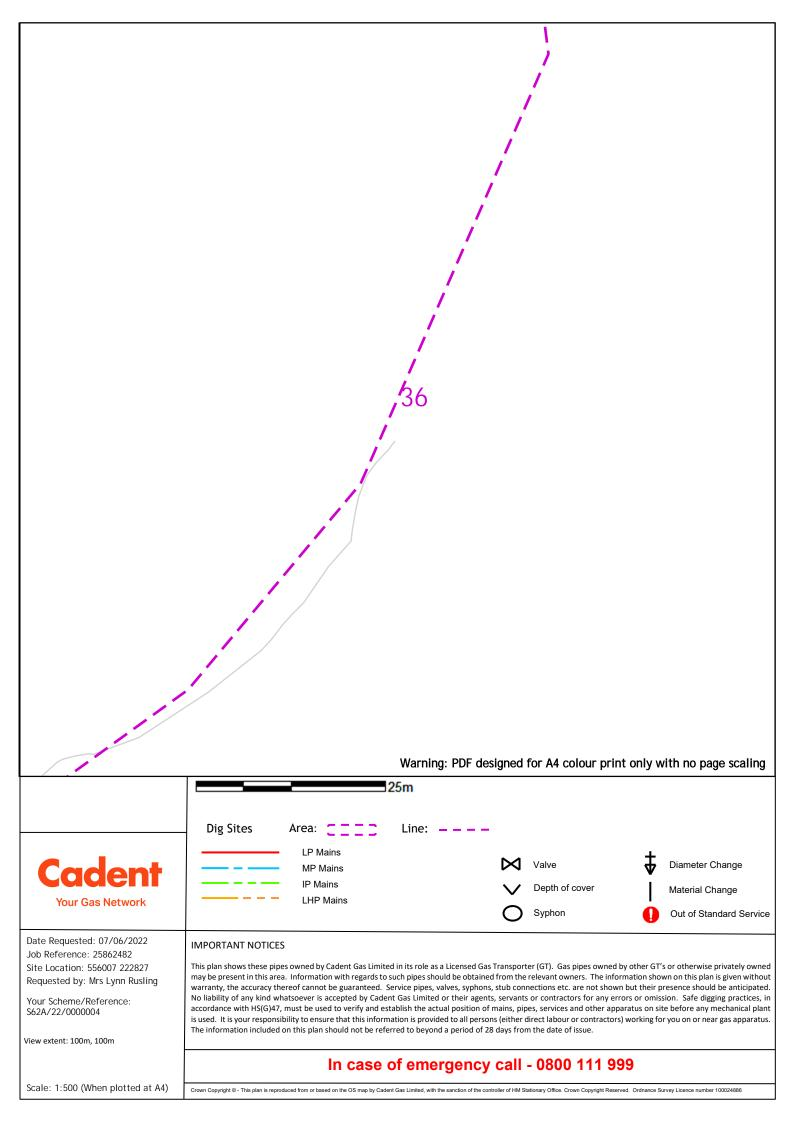


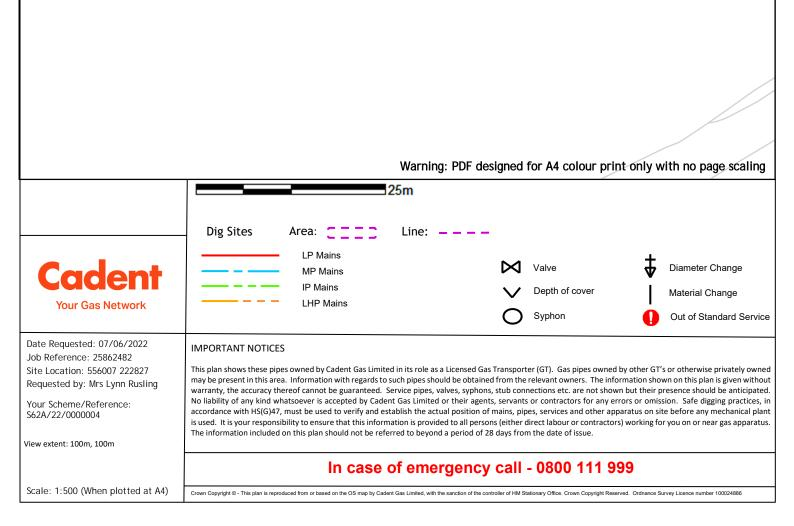
Warning: PDF designed for A4 colour print only with no page scaling 25m **Dig Sites** Line: _ _ _ _ Area: 🗧 LP Mains Cadent Valve **Diameter Change** MP Mains IP Mains Depth of cover Material Change LHP Mains Your Gas Network Syphon Out of Standard Service Π Date Requested: 07/06/2022 **IMPORTANT NOTICES** Job Reference: 25862482 This plan shows these pipes owned by Cadent Gas Limited in its role as a Licensed Gas Transporter (GT). Gas pipes owned by other GT's or otherwise privately owned Site Location: 556007 222827 may be present in this area. Information with regards to such pipes should be obtained from the relevant owners. The information shown on this plan is given without Requested by: Mrs Lynn Rusling warranty, the accuracy thereof cannot be guaranteed. Service pipes, valves, syphons, stub connections etc. are not shown but their presence should be anticipated. Your Scheme/Reference: No liability of any kind whatsoever is accepted by Cadent Gas Limited or their agents, servants or contractors for any errors or omission. Safe digging practices, in accordance with HS(G)47, must be used to verify and establish the actual position of mains, pipes, services and other apparatus on site before any mechanical plant S62A/22/0000004 is used. It is your responsibility to ensure that this information is provided to all persons (either direct labour or contractors) working for you on or near gas apparatus. The information included on this plan should not be referred to beyond a period of 28 days from the date of issue. View extent: 100m, 100m In case of emergency call - 0800 111 999


34

Scale: 1:500 (When plotted at A4)











Warning. I bi designed for A4 colour print only write ho page scaring			
	Dig Sites Area: C C C Line:		
Cadent Your Gas Network	LP Mains MP Mains IP Mains LHP Mains	Valve Depth of cover Syphon	 Diameter Change Material Change Out of Standard Service
Date Requested: 07/06/2022 Job Reference: 25862482 Site Location: 556007 222827 Requested by: Mrs Lynn Rusling Your Scheme/Reference: S62A/22/0000004 View extent: 100m, 100m	IMPORTANT NOTICES This plan shows these pipes owned by Cadent Gas Limited in its role as a Licensed Gas Transporter (GT). Gas pipes owned by other GT's or otherwise privately owned may be present in this area. Information with regards to such pipes should be obtained from the relevant owners. The information shown on this plan is given without warranty, the accuracy thereof cannot be guaranteed. Service pipes, valves, syphons, stub connections etc. are not shown but their presence should be anticipated. No liability of any kind whatsoever is accepted by Cadent Gas Limited or their agents, servants or contractors for any errors or omission. Safe digging practices, in accordance with HS(G)47, must be used to verify and establish the actual position of mains, pipes, services and other apparatus on site before any mechanical plant is used. It is your responsibility to ensure that this information is provided to all persons (either direct labour or contractors) working for you on or near gas apparatus. The information included on this plan should not be referred to beyond a period of 28 days from the date of issue. In case of emergency call - 08000 111 999		
Scale: 1:500 (When plotted at A4)	Crown Copyright © - This plan is reproduced from or based on the OS map by Cadent Gas Limited, w	with the sanction of the controller of HM Stationary Office. Crown Copyright Reserved. O	Ordnance Survey Licence number 100024886