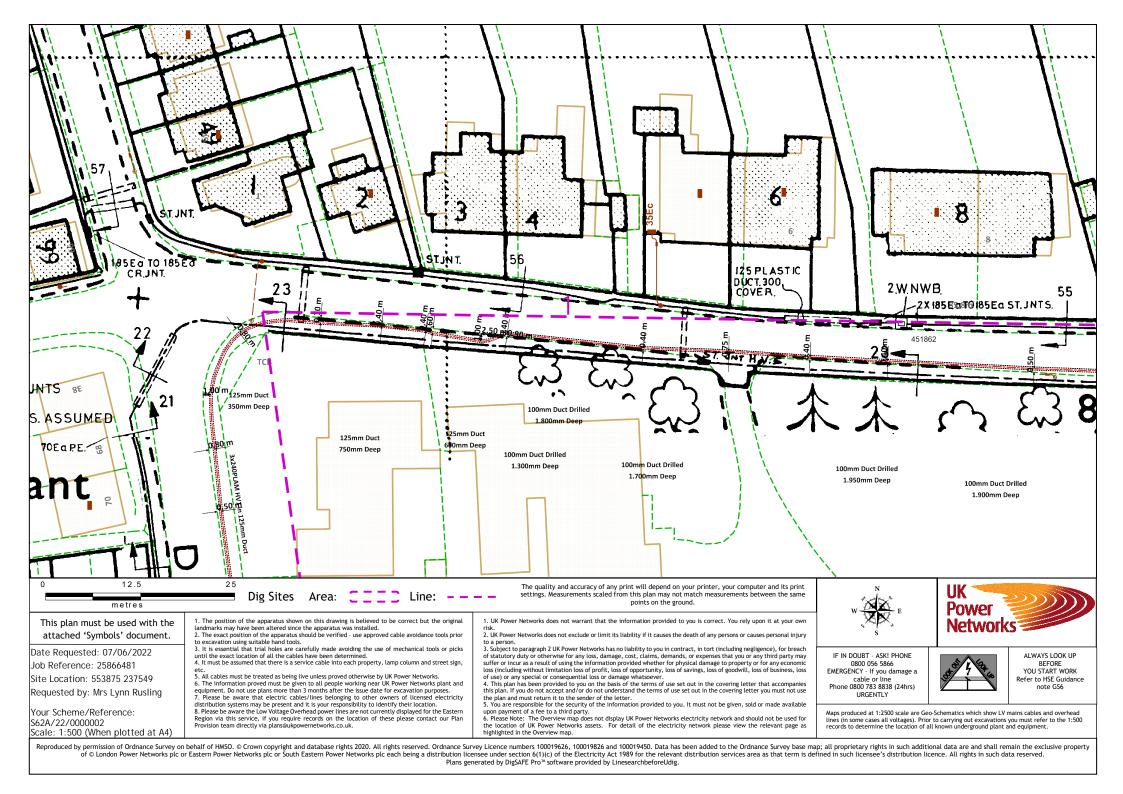
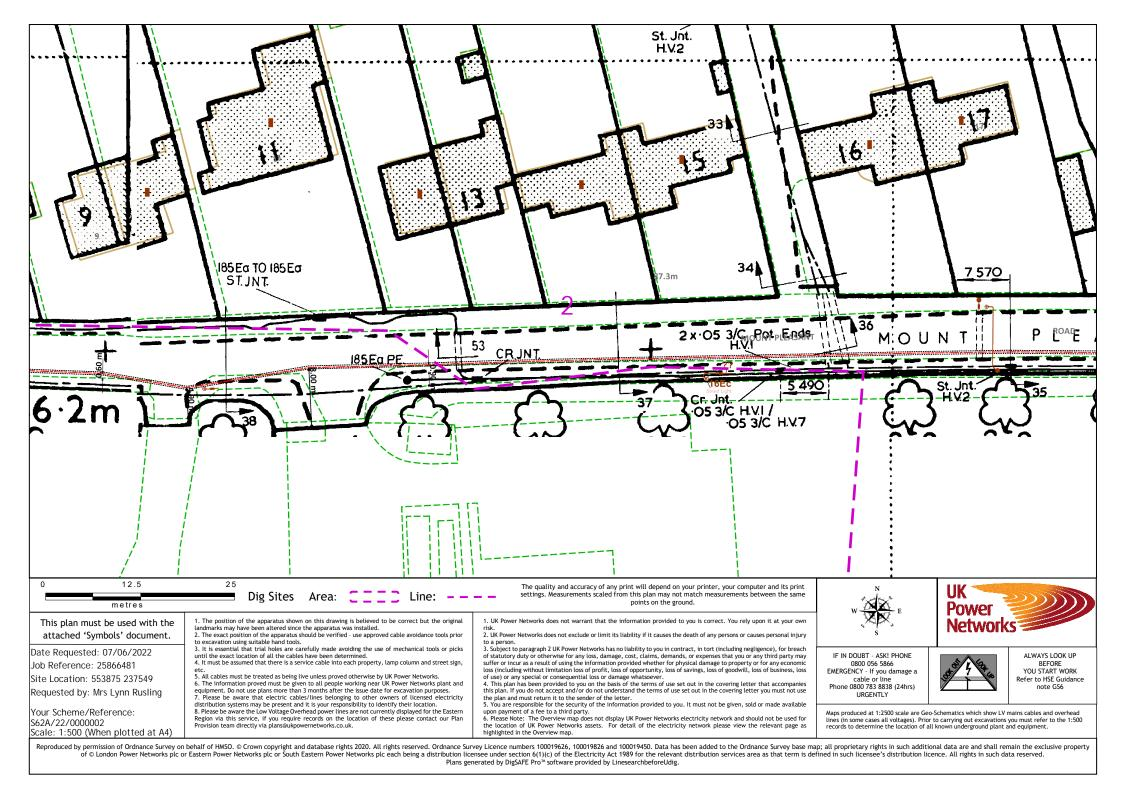
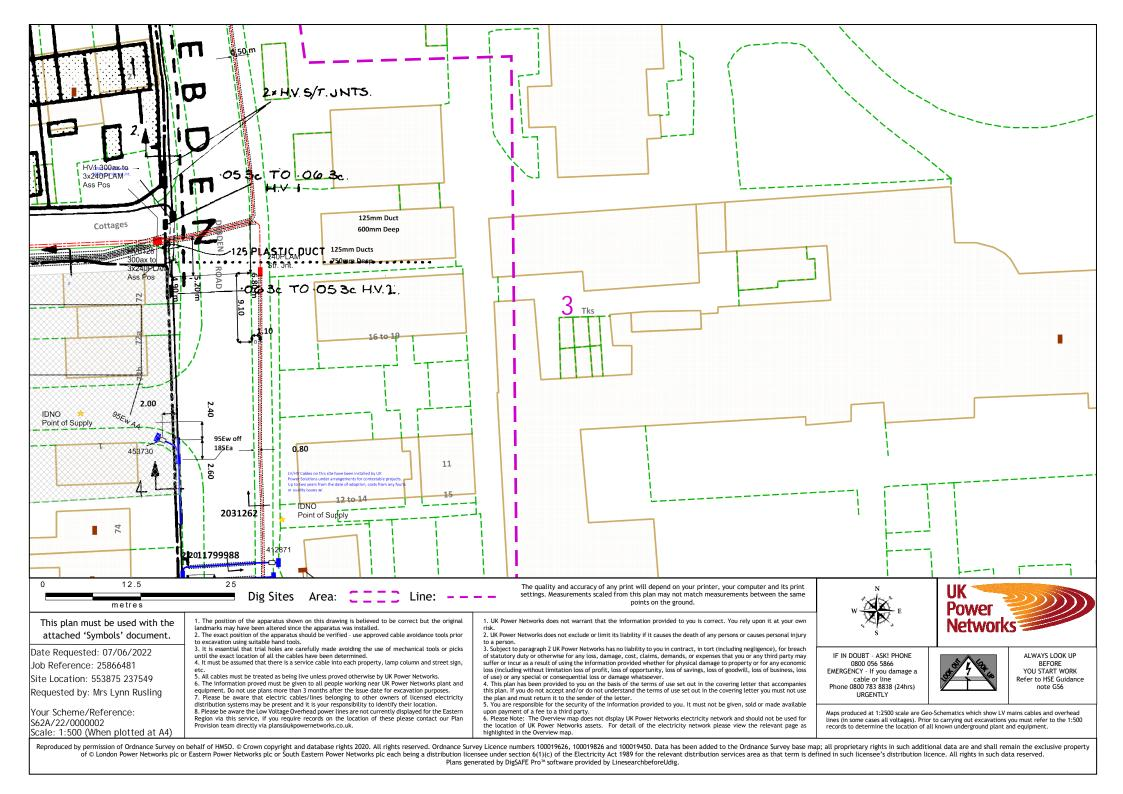
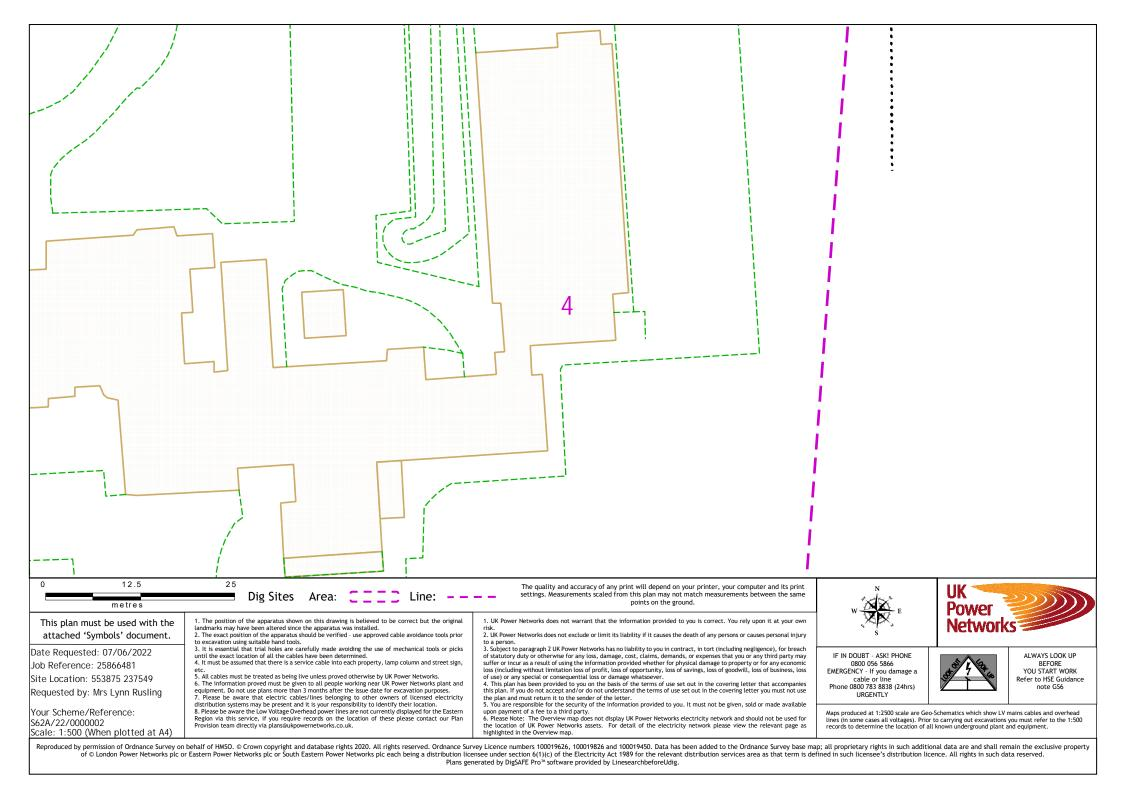


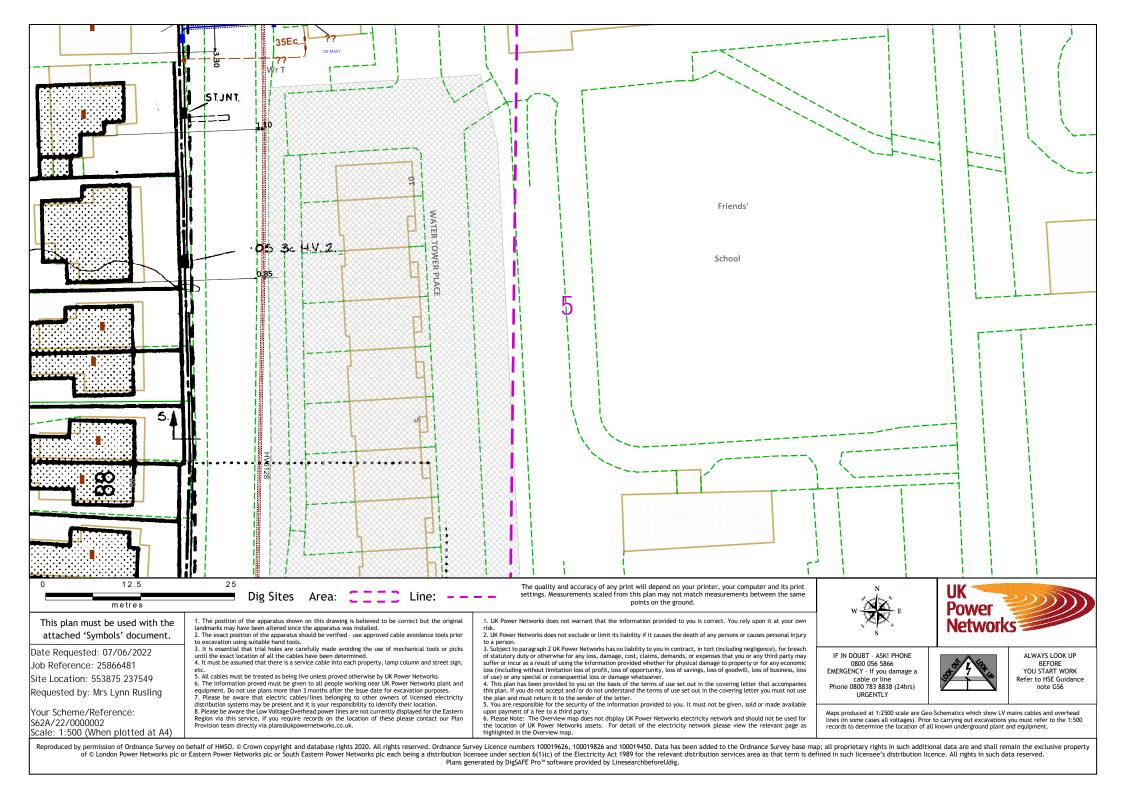
of © London Power Networks plc or Eastern Power Networks plc or South Eastern Power Networks plc ach being a distribution licensee under section 6(1)(c) of the Electricity Act 1989 for the relevant distribution services area as that term is defined in such licensee's distribution licensee. All rights in such data reserved. Plans generated by DigSAFE Pro

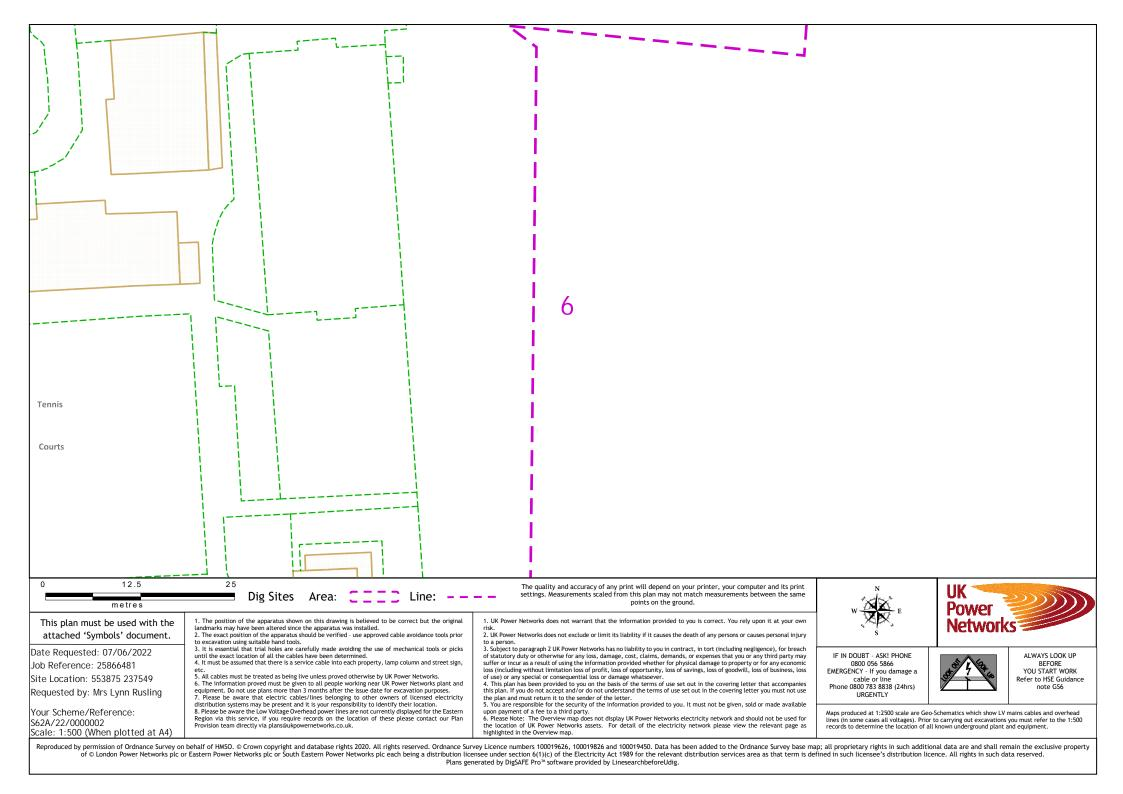


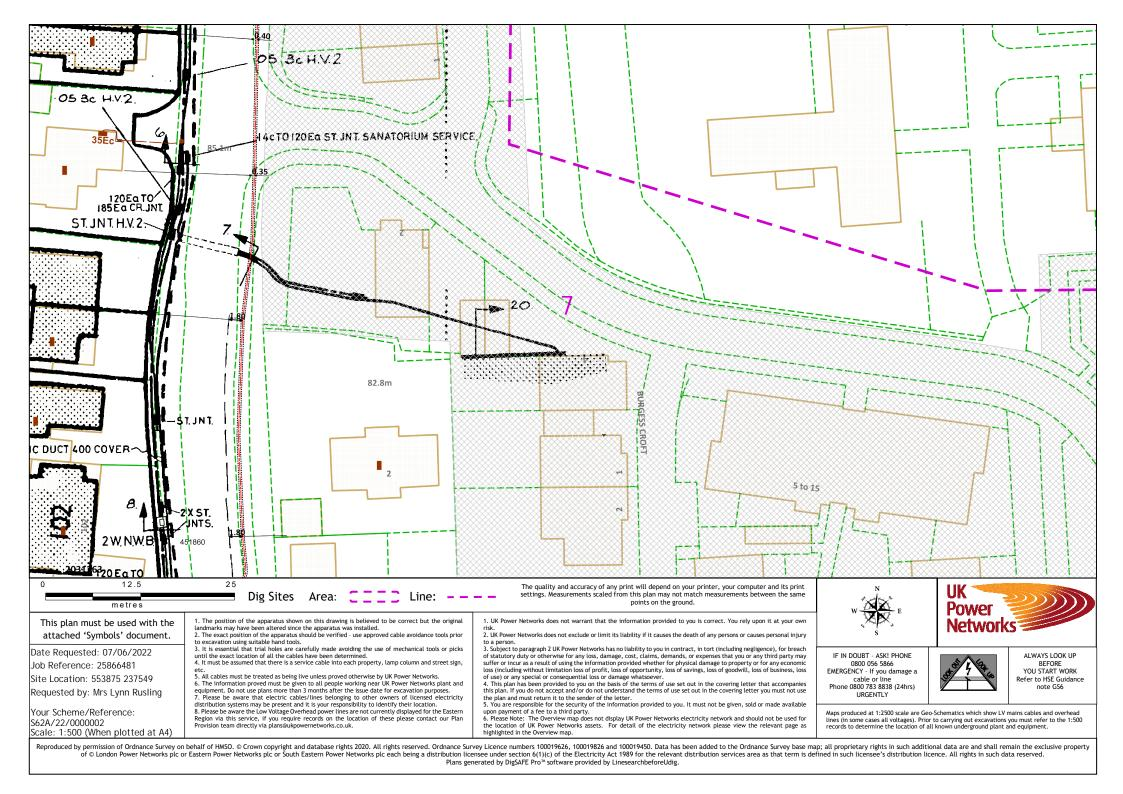


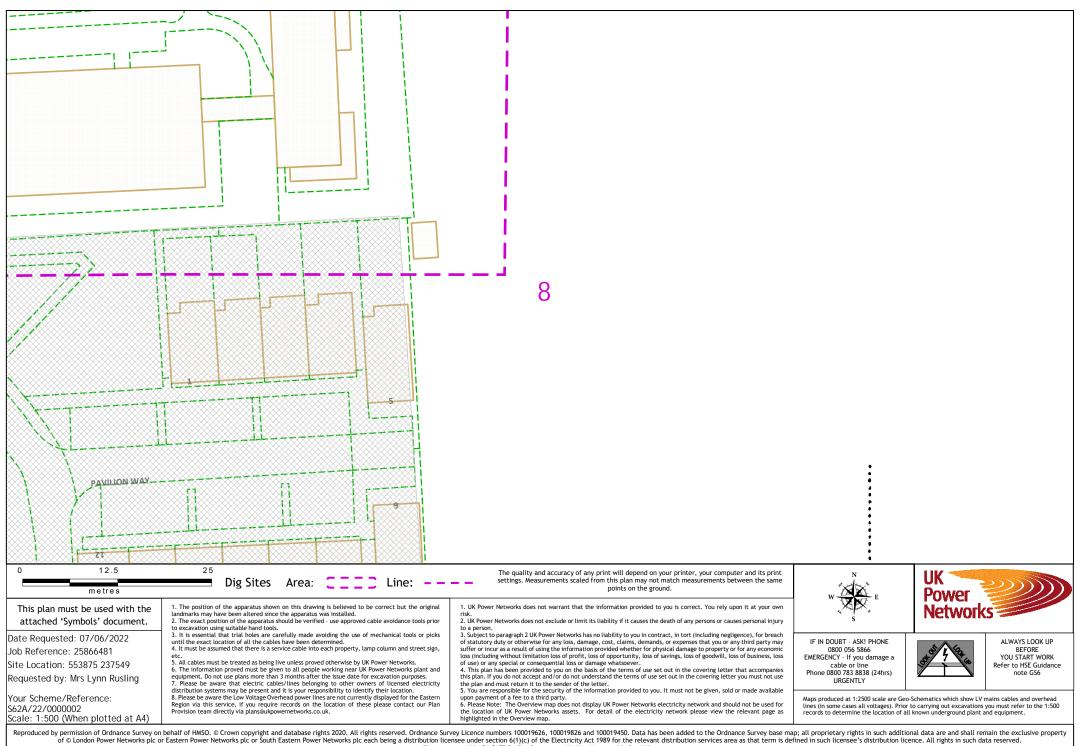






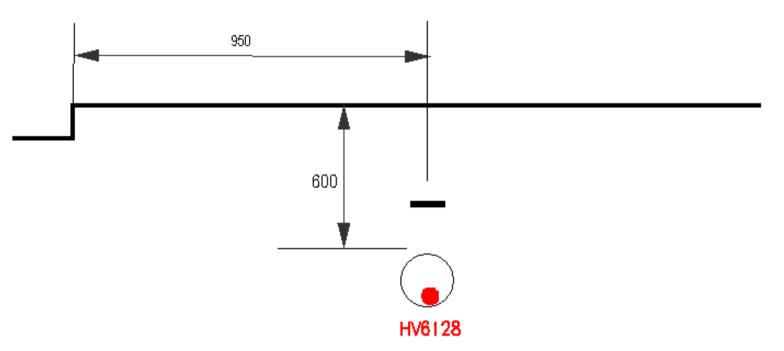


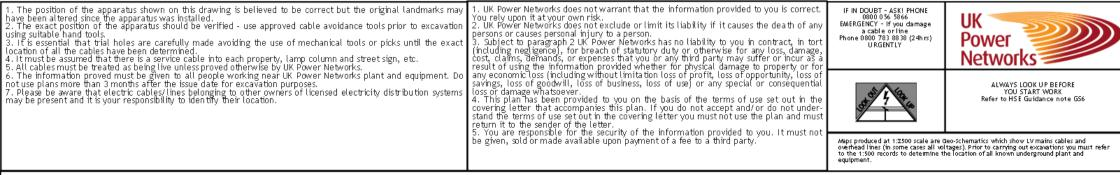




Plans generated by DigSAFE Pro™ software provided by LinesearchbeforeUdig.

Cross Section : 2031262

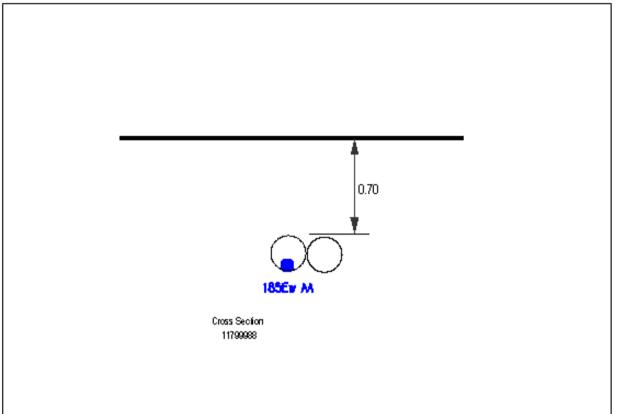


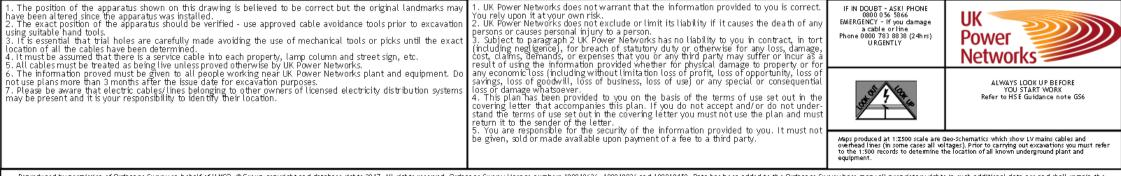


Reproduced by permission of Ordnance Survey on behalf of HMSO. @ Crown copyright and database rights 2017. All rights reserved. Ordnance Survey Licence numbers 100019626, 100019826 and 100019450. Data has been added to the Ordnance Survey base map; all proprietary rights in such additional data are and shall remain the exclusive property of @ London Power Networks plc or Eastern Power Networks plc or South Eastern Power Networks plc ach being a distribution licensee under section 6(1)(c) of the Electricity Act 1989 for the relevant distribution services area as that term is defined in such licensee's distribution licensee. All rights in such data re-

served. Plans gen erated by DigSAFE ProTHsoftware provided by LinesearchbeforeUdig.

Cross Section : 11799988





Reproduced by permission of Ordnance Survey on behalf of HM6O. © Crown copyright and database rights 2017. All rights reserved. Ordnance Survey Licence numbers 100019626, 100019826 and 100019450. Data has been added to the Ordnance Survey base map; all proprietary rights in such additional data are and shall remain the exclusive property of © London Power Networks plc or Eastern Power Networks plc or South Eastern Power Networks plc ach being a distribution licensee under section 6(1)(c) of the Electricity Act 1989 for the relevant distribution services area as that term is defined in such licensee's distribution licensee. All rights in such data re-





UK Power Networks Feedback Tool

Please help UK Power Networks improve the accuracy of their network records and help make it safer for all those working around them in future.

All you need to do is:

- 1. Use your phone camera to scan the QR code:
- 2. Provide feedback on what you have found on site (good or bad)
- 3. Upload a photo if needed



Thank you for making the area a safer place to dig.

UK Power Networks, working with LSBUD