

High Speed Rail (Crewe – Manchester) Plans and Sections

SECTIONS VOLUME 3.2 | Pickmere - Agden and Ashley

Secretary of State for Transport

Department for Transport
Great Minster House
33 Horseferry Road
London SW1P 4DR

Winckworth Sherwood LLP

Minerva House
5 Montague Close
London SE1 9BB
(Parliamentary Agents)

Eversheds Sutherlands (International) LLP

1 Wood StreetLondon EC2V 7WS(Parliamentary Agents)

High Speed Two (HS2) Ltd

Two Snowhill
Snow Hill Queensway
Birmingham
B4 6GA

M6 (A1)



High Speed Rail (Crewe – Manchester) Plans and Sections

SECTIONS VOLUME 3.2 | Pickmere - Agden and Ashley

Secretary of State for Transport

Department for Transport
Great Minster House
33 Horseferry Road
London SW1P 4DR

Winckworth Sherwood LLP

Minerva House
5 Montague Close
London SE1 9BB
(Parliamentary Agents)

Eversheds Sutherlands (International) LLP

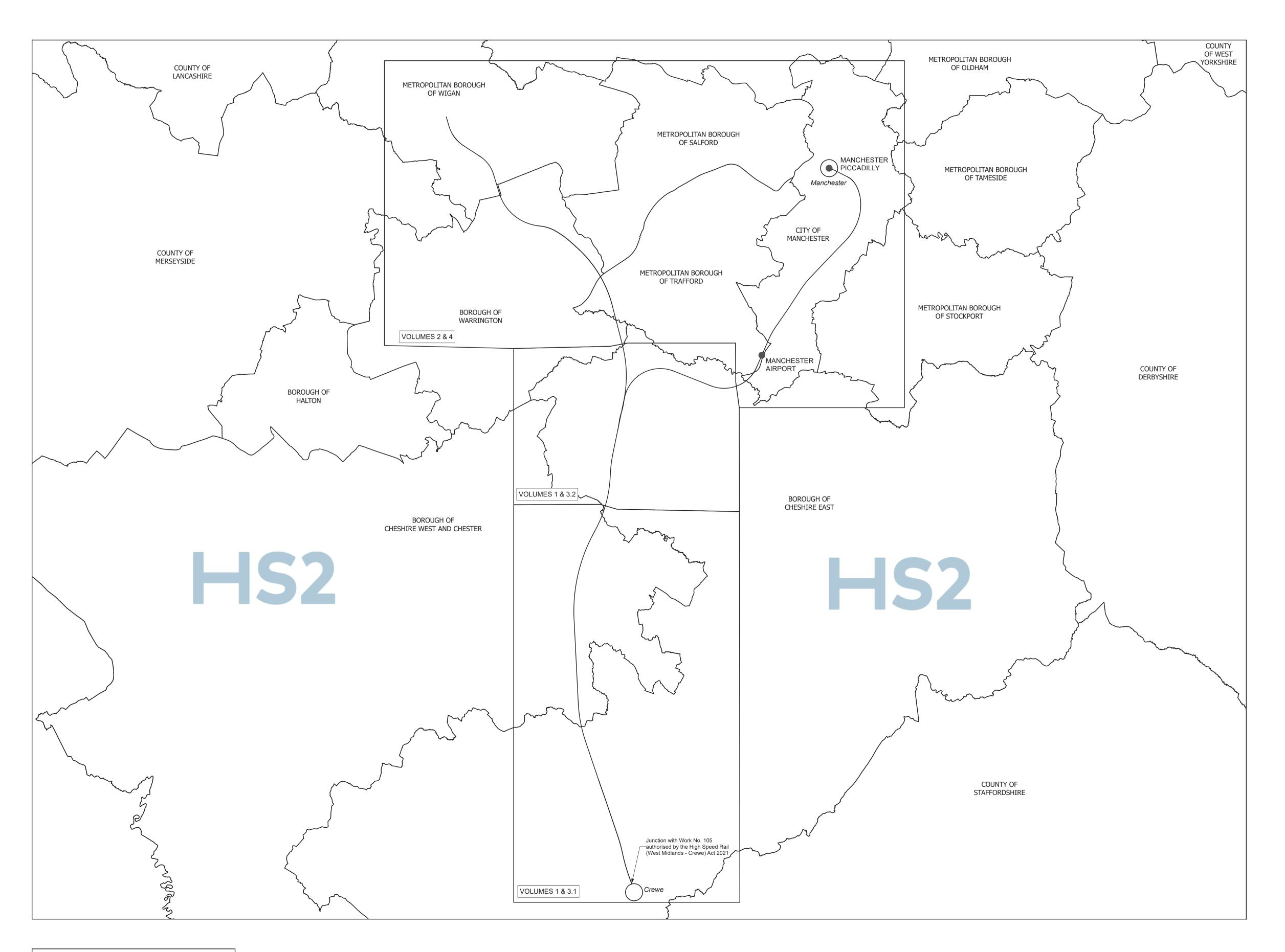
1 Wood StreetLondon EC2V 7WS(Parliamentary Agents)

High Speed Two (HS2) Ltd

Two Snowhill
Snow Hill Queensway
Birmingham
B4 6GA

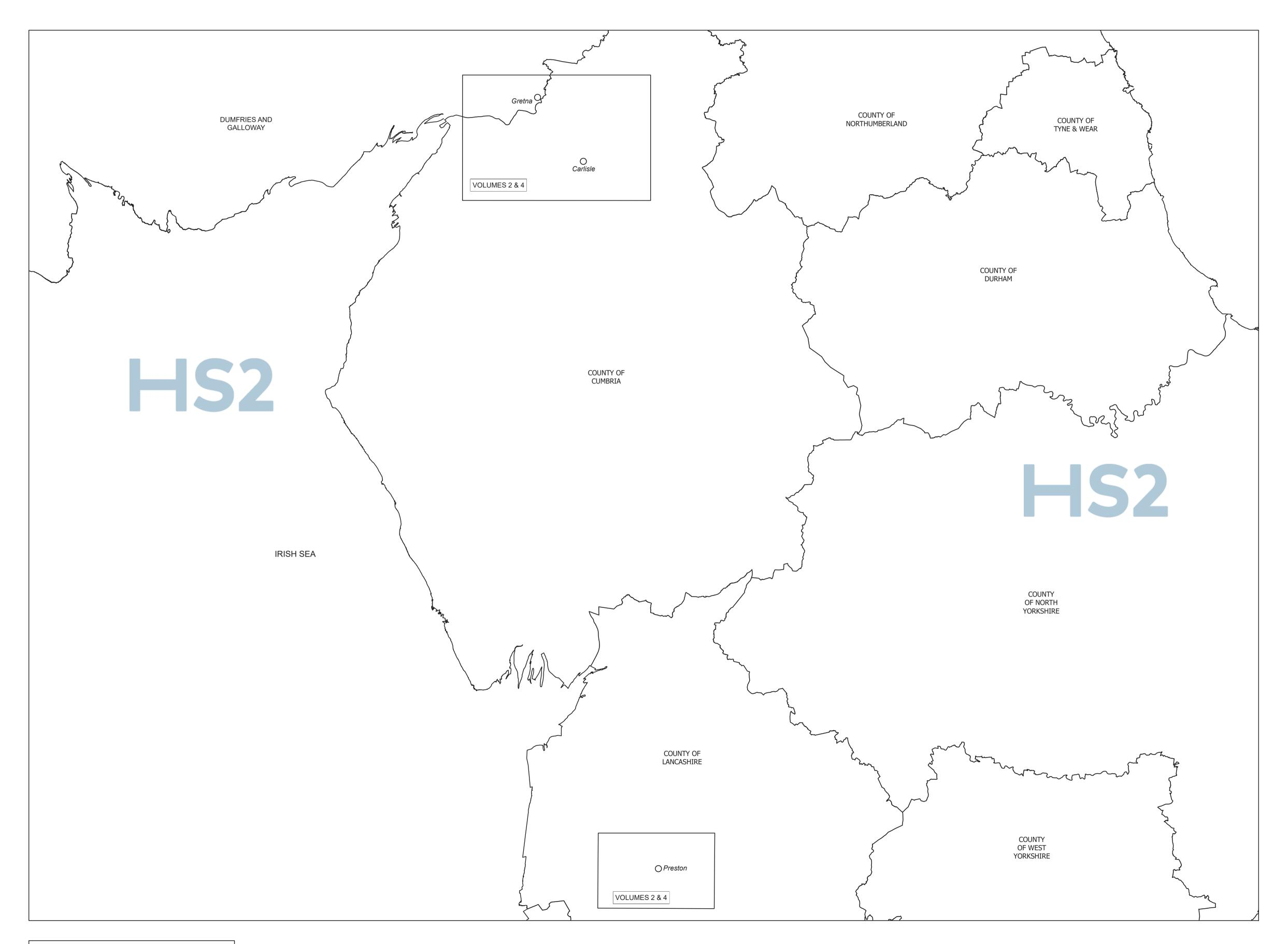
SCHEME DIAGRAM

HIGH SPEED RAIL (CREWE – MANCHESTER)



SCHEME DIAGRAM

HIGH SPEED RAIL (CREWE – MANCHESTER)



IN PARLIAMENT - SESSION 2021-22

HIGH SPEED RAIL (CREWE – MANCHESTER)

INDEX OF WORKS

	Sheet Numbers				Sheet Numbers		
County of Ches	shire - Borough of Cheshire East	Plans	Sections	County of Ches	shire - Borough of Cheshire West and Chester	Plans	Sections
Work No. 1/1	Railway	1-01, 1-02, 1-04	3-01, 3-02	Work No. 1/48	Access Road	1-30	3-48
Work No. 1/1A	Railway	1-05, 1-06, 1-07, 1-12, 1-13, 1-16, 1-18		Work No. 1/49	Temporary Realignment of Whatcroft Hall Lane	1-30	3-48
Work No. 1/2	Access Road	1-04	3-02	Work No. 1/50	Temporary Bridge over the Trent and Mersey Canal	1-30	3-48
Work No. 1/3	Access Road	1-04	3-02	Work No. 1/51	Access Road	1-30, 1-32	3-48
Work No. 1/4	Access Road	1-06	3-07	Work No. 1/51A	Access Road	1-30, 1-32	3-48
Work No. 1/5	Access Road	1-07, 1-12	3-07	Work No. 1/52	Access Road	1-31	3-49
Work No. 1/6	Railway	1-12, 1-13, 1-16, 1-18	3-08, 3-09	Work No. 1/53	Temporary Bridge over the Trent and Mersey Canal	1-32	3-49
Work No. 1/6A	Railway	1-19, 1-21	3-22	Work No. 1/54	Realignment of Davenham Road	1-32	3-49
Work No. 1/7	Railway	1-12, 1-13, 1-16, 1-18	3-10, 3-11	Work No. 1/55	Highway Widening	1-32	3-49
Work No. 1/8	Railway	1-12, 1-13, 1-16	3-12	Work No. 1/56	Realignment of Crowders Lane and Marsh Lane	1-36	3-49
Work No. 1/9	Railway	1-12, 1-13, 1-16, 1-18	3-13, 3-14	Work No. 1/57	Temporary realignment of the A530 King Street	1-32, 1-33	3-49
Work No. 1/10	Conveyor	1-12, 1-13, 1-16, 1-18	3-15, 3-16	Work No. 1/58	Diversion of a gas main	1-32, 1-33	3-49
Work No. 1/10A	Conveyor	1-19, 1-21	3-24, 3-25	Work No. 1/59	Diversion of a gas main	1-32, 1-33	3-50
Work No. 1/11	Temporary footbridge over the West Coast Main Line	1-12	3-15	Work No. 1/60	Realignment of the A530 King Street	1-33	3-50
Work No. 1/12	Road	1-12	3-13	Work No. 1/61	Road	1-36	3-50
Work No. 1/13	Realignment of Warmingham Road and Groby Road	1-14	3-25	Work No. 1/62	Diversion of Pennys Lane	1-33	3-50
Work No. 1/14	Railway	1-13, 1-16, 1-18	3-17	Work No. 1/62A	Access Road	1-33	3-50
Work No. 1/15	Diversion of a watercourse	1-13, 1-16, 1-18	3-18, 3-19	Work No. 1/62B	Access Road	1-33	3-50
Work No. 1/16	Footbridge	1-13	3-19	Work No. 1/63	Realignment of the A556 Shurlach Road	1-33, 1-35	3-51
Work No. 1/17	Railway	1-13, 1-16, 1-18	3-19, 3-20	Work No. 1/63A	Diversion of Birches Lane	1-35	3-52
Work No. 1/17A	Railway	1-19, 1-21	3-26	Work No. 1/63B	Access Road	1-35	3-52
Work No. 1/18	Access Road	1-13, 1-15	3-21	Work No. 1/63C	Access Road	1-35	3-52
Work No. 1/19	Access Road	1-14	3-28	Work No. 1/63D	Access Road	1-35	3-52
Work No. 1/20	Diversion of a gas main	1-18	3-19	Work No. 1/64	Diversion of a gas main	1-33, 1-36, 1-37	3-53, 3-54
Work No. 1/21	Railway	1-19, 1-21	3-29	Work No. 1/65	Access Road	1-33, 1-35	3-55
Work No. 1/22	Railway	1-19, 1-21	3-35	Work No. 1/66	Diversion of a gas main	1-33, 1-35	3-55
Work No. 1/23	Access Road	1-19	3-34	Work No. 1/67	Diversion of a gas main	1-35, 1-36, 1-37	3-54
Work No. 1/24	Access Road	1-19	3-34	Work No. 1/68	Diversion of a gas main	1-35, 1-36, 1-37	3-55
Work No. 1/25	Access Road	1-19	3-38	Work No. 1/69	Temporary Bridge over Wade Brook	1-35	3-55
Work No. 1/26	Railway	1-19, 1-21	3-37	Work No. 1/70	Temporary Bridge over Wade Brook	1-35	3-55
Work No. 1/27	Realignment of the A530 Nantwich Road	1-21	3-38	Work No. 1/71	Diversion of a gas main	1-37	3-56
Work No. 1/27A	Access Road	1-21	3-38	Work No. 1/72	Temporary realignment of the A556 Chester Road	1-37	3-56
Work No. 1/27B	Access Road	1-21	3-38	Work No. 1/73 Work No. 1/74	Temporary realignment of the A559 Manchester Road Diversion of a fuel pipeline	1-37 1-37	3-56 3-56
				WOIK NO. 1/14	Diversion of a fuer pipeline	1-37	3-30
County of Ches	shire - Borough of Cheshire West and Chester			County of Ches	shire - Borough of Cheshire East		
Work No. 1/6A	Railway	1-21, 1-22, 1-24, 1-26, 1-28	3-22, 3-23, 3-24	Work No. 1/21	Railway	1-37, 1-38, 1-39, 1-41, 1-43	3-34, 3-57, 3-58
Work No. 1/10A	Conveyor	1-21, 1-22	3-24, 3-25	Work No. 1/21A	Railway	1-43, 1-45, 1-47, 1-50	3-67, 3-68
Work No. 1/10B	Conveyor	1-21	3-25	Work No. 1/64	Diversion of a gas main	1-37	3-54
Work No. 1/17A	Railway	1-21, 1-22, 1-24, 1-26, 1-28	3-26, 3-27, 3-28	Work No. 1/74	Diversion of a gas main	1-37	3-56
Mark No. 4/04	Deibyey	1-21, 1-22, 1-24, 1-26, 1-28, 1-30, 1-32	3-29, 3-30, 3-31, 3-32, 3-33	Work No. 1/71	Temporary realignment of the A556 Chester Road	1-37	3-56
Work No. 1/21	Railway	1-33, 1-35, 1-37	3-34				3-56
Work No. 1/22	Railway	1-21, 1-22, 1-24	3-35, 3-36	Work No. 1/73	Temporary Pridge over Prover Eve	1-37 1-37	
Work No. 1/26	Railway	1-21	3-37	Work No. 1/75 Work No. 1/76	Temporary Bridge over Peover Eye	1-37	3-56 3-56
Work No. 1/27	Realignment of the A530 Nantwich Road	1-21	3-38	Work No. 1/76 Work No. 1/77	Temporary Bridge over Smoker Brook Diversion of a gas main	1-38, 1-39	3-59
Work No. 1/27B	Access Road	1-21	3-38	Work No. 1/77 Work No. 1/78	Access Road	1-38	3-59
Work No. 1/27C	Access Road	1-21	3-39	Work No. 1/79	Access Road	1-39	3-58
Work No. 1/27D	Access Road	1-21	3-39	Work No. 1/80	Access Road	1-39	3-58
Work No. 1/27E	Access Road	1-21	3-39	Work No. 1/81	Access Road	1-39	3-59
Work No. 1/28	Bridge	1-21	3-39	Work No. 1/82	Diversion of a gas main	1-39	3-60
Work No. 1/29	Railway	1-21, 1-22	3-37	Work No. 1/83	Diversion of Flittogate Lane	1-39	3-60
Work No. 1/30	Railway	1-21	3-39	Work No. 1/83A	Access Road	1-39	3-60
Work No. 1/31	Railway	1-21	3-39	Work No. 1/83B	Temporary diversion of Flittogate Lane	1-39	3-60
Work No. 1/32	Railway	1-21, 1-22, 1-24, 1-26	3-40, 3-41	Work No. 1/84	Realignment of Pickmere Lane	1-39	3-60
Work No. 1/33	Railway	1-21, 1-22	3-40	Work No. 1/85	Realignment of School Lane and Frog Lane	1-39, 1-40	3-61
Work No. 1/34	Road	1-22, 1-24	3-42	Work No. 1/86	Temporary Bridge over Waterless Brook	1-39	3-60
Work No. 1/34A	Access Road	1-22	3-42	Work No. 1/87	Temporary Bridge over Tabley Brook	1-39	3-60
Work No. 1/34B	Access Road	1-22	3-42	Work No. 1/88	Access Road	1-41, 1-42	3-61
Work No. 1/34C	Access Road	1-24	3-42	Work No. 1/89	Highway Widening	1-42	3-61
Work No. 1/34D	Road	1-24	3-42	Work No. 1/92	Access Road	1-41	3-61
Work No. 1/35	Diversion of a gas main	1-22, 1-23, 1-24	3-43	Work No. 1/93	Realignment of the M6 Motorway	1-41	3-61
Work No. 1/36	Access Road	1-22, 1-24	3-44	Work No. 1/94	Railway	1-43, 1-45, 1-47	3-62
Work No. 1/37	Realignment of the A530 Nantwich Road and Coal Pit Lane	1-24	3-44	Work No. 1/95	Railway	1-43, 1-45	3-63
Work No. 1/37A	Temporary realignment of the A530 Nantwich Road	1-24	3-44	Work No. 1/96	Diversion of a gas main	1-43, 1-45, 1-46, 1-48, 1-51, 1-52	3-64, 3-65
Work No. 1/38	Realignment of Clive Green Lane	1-24, 1-25	3-44	Work No. 1/97	Access Road	1-43, 1-44	3-66
Work No. 1/38A	Access Road	1-24	3-45	Work No. 1/97A	Access Road	1-43	3-66
Work No. 1/38B	Access Road	1-25	3-45	Work No. 1/97B	Road	1-43	3-66
Work No. 1/38C	Temporary realignment of Clive Green Lane	1-25	3-45	Work No. 1/98	Railway	1-43, 1-45, 1-47, 1-48, 1-52, 1-53, 1-5	³⁵ 3-69, 3-70, 3-71, 3-72
Work No. 1/39	Temporary bridge over the Shropshire Union Canal	1-24	3-45	Mode No. 4/00	Llighter Midening	1-56, 1-61	0.70
Work No. 1/40	Access Road	1-24, 1-26	3-45	Work No. 1/99	Highway Widening	1-44	3-72 3-73
Work No. 1/41	Diversion of the A54 Middlewich Road and A533 Northwich Road	1-26	3-46	Work No. 1/100	Highway Widening	1-44	3-73 3-73
Work No. 1/41A	Access Road	1-26	3-46	Work No. 1/101 Work No. 1/102	Railway Highway Widening	1-43, 1-45 1-43	3-73 3-73
Work No. 1/42	Realignment of the A54 Middlewich Road	1-26	3-46	Work No. 1/102 Work No. 1/103	Highway Widening Highway Widening	1-43	3-73 3-73
Work No. 1/42A	Realignment of Birch Lane	1-26	3-46	Work No. 1/103 Work No. 1/104	Diversion of Hoo Green Lane	1-43	3-73 3-73
Work No. 1/42B	Access Road	1-26	3-46	Work No. 1/104	Access Road	1-45 1-45	3-73 3-74
Work No. 1/43	Access Road	1-26	3-46	Work No. 1/105	Realignment of the A50 Knutsford Road	1-45 1-45	3-74 3-74
Work No. 1/44	Access Road	1-28	3-47	Work No. 1/106 Work No. 1/106A	Temporary realignment of the A50 Knutsford Road	1-45	3-74 3-74
Work No. 1/45	Temporary Bridge over the River Dane	1-28	3-47	Work No. 1/100A	Diversion of a gas main	1-45 1-45, 1-48, 1-50, 1-52	3-74, 3-75
Work No. 1/46	Temporary Bridge over the River Dane	1-28	3-47	Work No. 1/107 Work No. 1/108	Access Road	1-48	3-74, 3-75 3-76
Work No. 1/47	Access Road	1-28, 1-30	3-47	Work No. 1/109	Access Road	1-48	3-76
Work No. 1/47A	Access Road	1-30	3-48	Work No. 1/110	Diversion of a gas main	1-45, 1-48, 1-51, 1-52	3-76, 3-77
						, -,,	,

IN PARLIAMENT - SESSION 2021-22

HIGH SPEED RAIL (CREWE – MANCHESTER)


INDEX OF WORKS

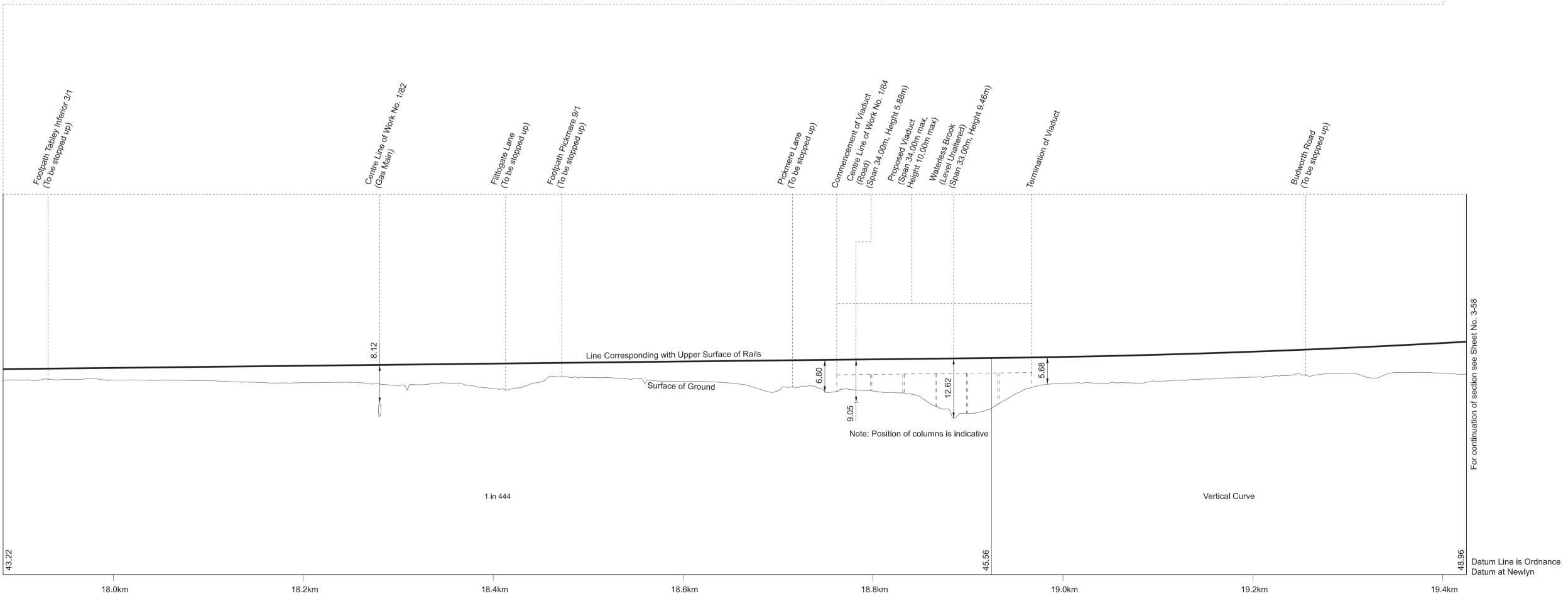
		Sheet Numbers		
County of Ches	hire - Borough of Cheshire East	Plans	Sections	
Vork No. 1/111	Realignment of Peacock Lane	1-47, 1-48	3-78	
Vork No. 1/111A	Access Road	1-47, 1-48	3-78	
Vork No. 1/111B	Access Road	1-48	3-78	
Vork No. 1/111C	Road	1-47	3-78	
Vork No. 1/111D	Access Road	1-47	3-78	
Vork No. 1/112	Access Road	1-48, 1-52	3-79	
Vork No. 1/113	Temporary Bridge	1-48	3-79	
Vork No. 1/114	Temporary Bridge	1-48	3-79	
Vork No. 1/115	Temporary Bridge over Millington Clough	1-48	3-79	
Vork No. 1/116	Aqueduct	1-47	3-79	
Vork No. 1/117	Bridge	1-47	3-79	
Vork No. 1/118	Realignment of Moss Lane and Agden Lane	1-47	3-79	
Vork No. 1/119	Bridge	1-50	3-79	
Vork No. 1/119A	Temporary realignment of the M56 Motorway	1-50, 1-51	3-80	
Vork No. 1/120	Access Road	1-50	3-80	
Vork No. 1/121	Diversion of a gas main	1-50	3-80	
Vork No. 1/122	Access Road	1-50	3-80	
Vork No. 1/123	Temporary realignment of the A56 Lymm Road	1-50	3-81	
Vork No. 1/124	Access Road	1-52	3-81	
Vork No. 1/125	Highway Widening	1-52	3-81	
Vork No. 1/126	Temporary Bridge over Agden Brook	1-52	3-81	
Vork No. 1/127	Temporary Bridge over Agden Brook	1-52	3-81	
Vork No. 1/127 Vork No. 1/128		1-48, 1-52	3-81	
Vork No. 1/128 Vork No. 1/129	Diversion of a fuel pipeline		3-82	
	Highway Widening	1-52		
Vork No. 1/130	Realignment of Millington Lane	1-52	3-82	
Vork No. 1/130A	Access Road	1-52	3-82	
Vork No. 1/131	Railway	1-52, 1-53, 1-55	3-82, 3-83	
Vork No. 1/131A	Railway	1-53, 1-55	3-84	
Vork No. 1/132	Access Road	1-52, 1-53	3-84	
Vork No. 1/132A	Access Road	1-53	3-83	
Vork No. 1/133	Realignment of the A556	1-53	3-83	
Vork No. 1/133A	Access Road	1-53	3-83	
Vork No. 1/133B	Temporary realignment of the A556	1-53	3-83	
Vork No. 1/134	Access Road	1-53	3-83	
Vork No. 1/134A	Access Road	1-53	3-85	
Vork No. 1/134B	Access Road	1-53, 1-55	3-85	
Vork No. 1/135	Temporary Bridge over Blackburn's Brook	1-55	3-85	
Vork No. 1/136	Temporary Bridge over Blackburn's Brook	1-55	3-85	
Vork No. 1/137	Temporary Bridge over Birkin Brook	1-55	3-85	
Vork No. 1/138	Temporary Bridge over Birkin Brook	1-55	3-85	
Vork No. 1/138A	Footbridge over the Birkin Brook	1-55	3-85	
Vork No. 1/139	Railway	1-55, 1-56	3-86	
Vork No. 1/140	Railway	1-55, 1-56	3-86	
Vork No. 1/140A	Railway	1-56	3-86	
Vork No. 1/140B	Railway	1-56	3-86	
Vork No. 1/140C	Railway	1-56	3-86	
Vork No. 1/141	Railway	1-55, 1-56, 1-59	3-87, 3-88	
Vork No. 1/141A	Railway	1-56	3-87	
Vork No. 1/141B	Railway	1-56, 1-59	3-88	
/ork No. 1/141C	Railway	1-56	3-88	
ork No. 1/141D	Railway	1-56	3-88	
/ork No. 1/142	Diversion of Ashley Road	1-56	3-89	
/ork No. 1/142A	Access Road	1-56	3-89	
Vork No. 1/142B	Access Road	1-56	3-89	
Vork No. 1/142C	Temporary realignment of Ashley Road	1-56	3-89	
Vork No. 1/142C	Diversion of a watercourse	1-56, 1-61	3-89	
Vork No. 1/143		1-56, 1-59, 1-61	3-99	
	Realignment of Mobberley Road	1-56, 1-59, 1-61 1-61		
Vork No. 1/144A	Road		3-90 3-90	
Vork No. 1/144B	Access Road	1-56, 1-61	9 00	

IN PARLIAMENT - SESSION 2021-22

HIGH SPEED RAIL
(CREWE - MANCHESTER)

Work No. 1/21 (Railway)





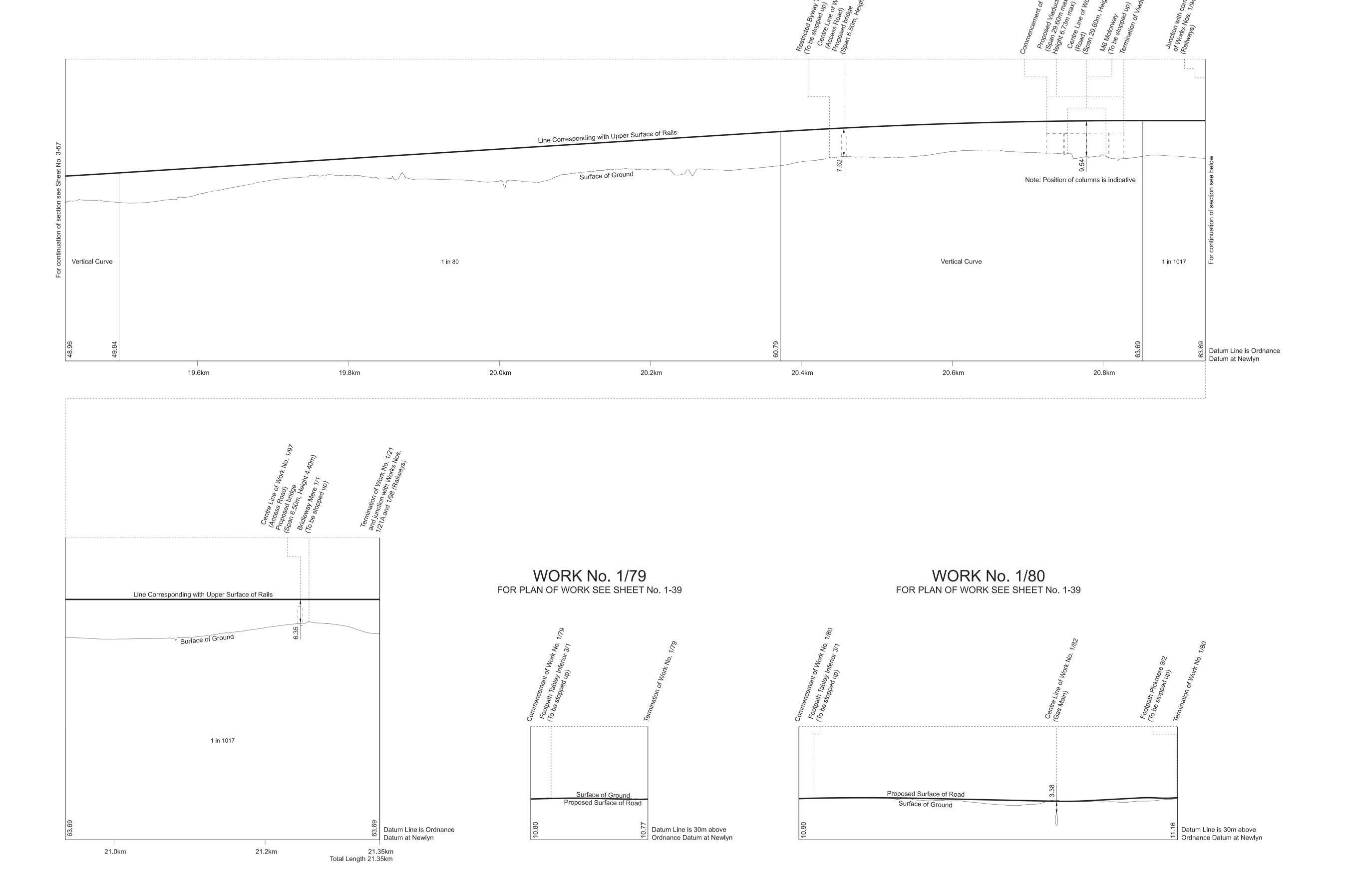
WORK No. 1/21
FOR PLAN OF WORK SEE SHEET Nos. 1-41 and 1-43

IN PARLIAMENT - SESSION 2021-22

HIGH SPEED RAIL
(CREWE - MANCHESTER)

Work No. 1/21 (Railway)
Works Nos. 1/79, 1/80 (Access Roads)

SHEET No. 3-58



300

Horizontal scale 1:2500 at A1 size

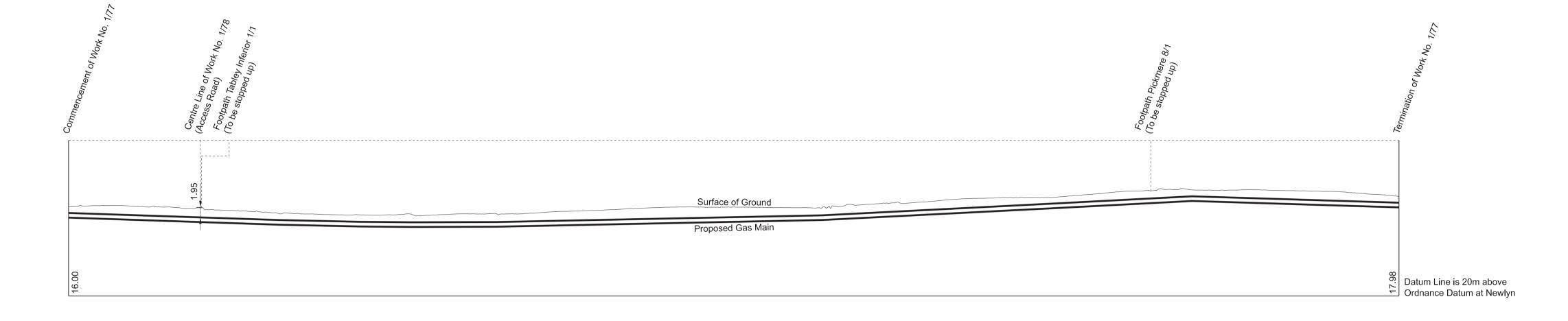
IN PARLIAMENT - SESSION 2021-22

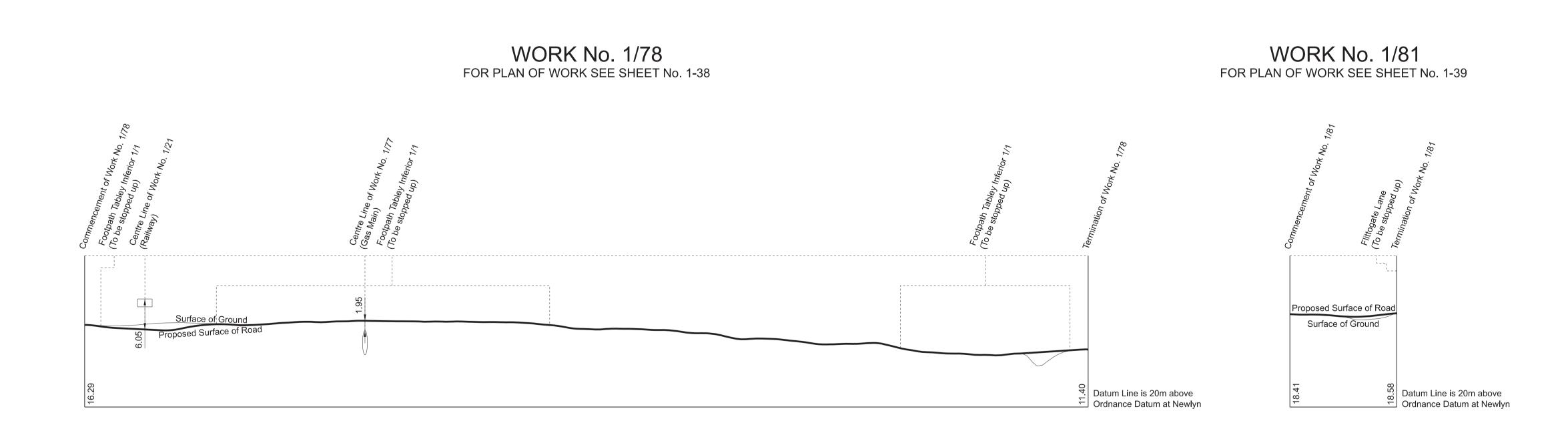
HIGH SPEED RAIL
(CREWE - MANCHESTER)

SHEET No. 3-59

Work No. 1/77 (Gas Main) Works Nos. 1/78, 1/81 (Access Roads)

WORK No. 1/77 FOR PLAN OF WORK SEE SHEET Nos. 1-38 and 1-39





SHEET No. 3-60

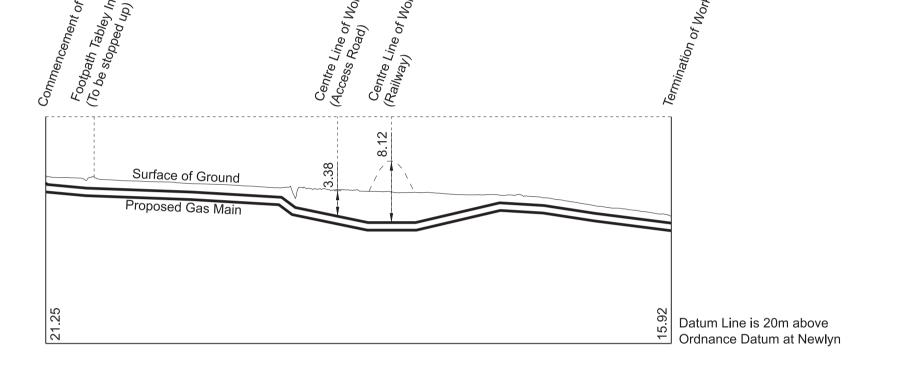
IN PARLIAMENT - SESSION 2021-22

HIGH SPEED RAIL (CREWE - MANCHESTER)

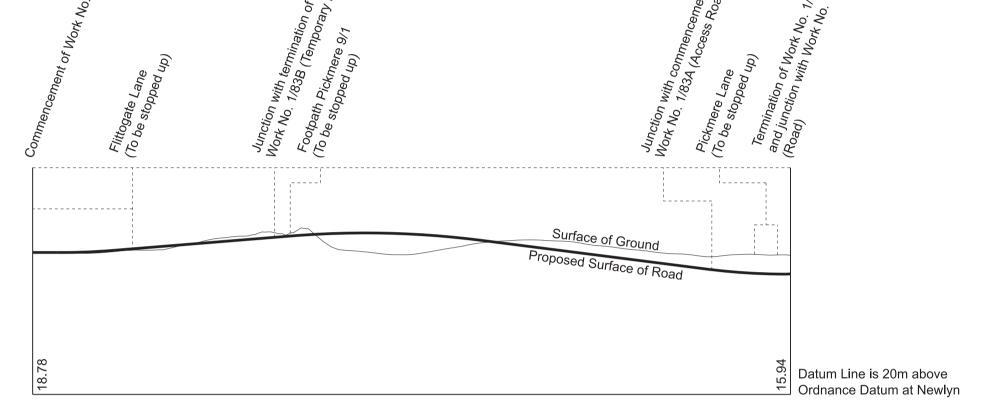
Work No. 1/82 (Gas Main)
Works Nos. 1/83, 1/84 (Roads)
Work No. 1/83A (Access Road)
Work No. 1/83B (Temporary Road)
Works Nos. 1/86, 1/87 (Temporary Bridges)

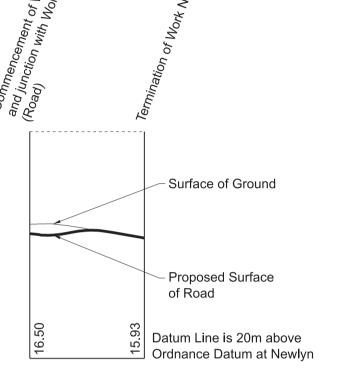
WORK No. 1/82 FOR PLAN OF WORK SEE SHEET No. 1-39 WORK No. 1/83
FOR PLAN OF WORK SEE SHEET No. 1-39

WORK No. 1/83A FOR PLAN OF WORK SEE SHEET No. 1-39



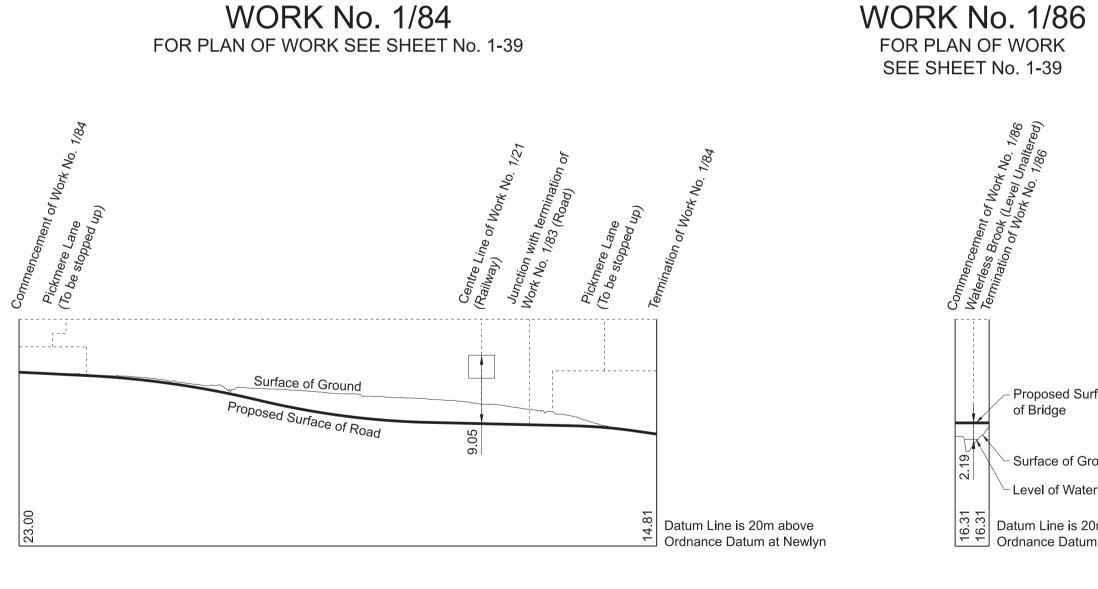
Datum Line is 30m above
Ordnance Datum at Newlyn

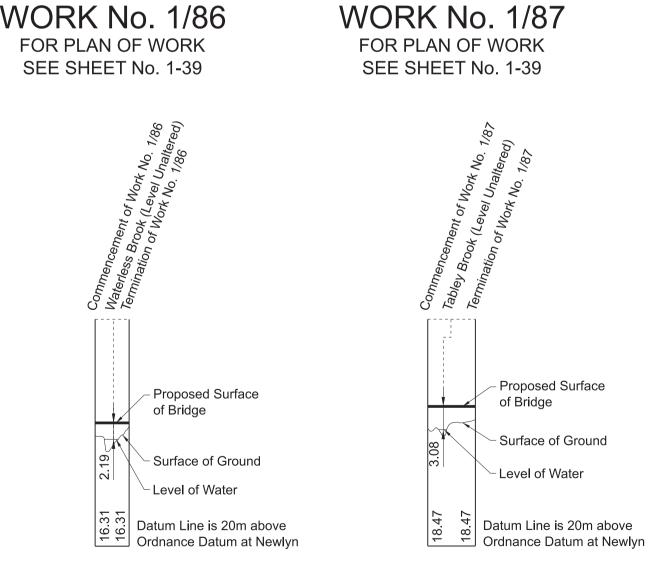




WORK No. 1/83B
FOR PLAN OF WORK SEE SHEET No. 1-39

**Egypto of Month Month of Month





SHEET No. 3-61

SECTIONS

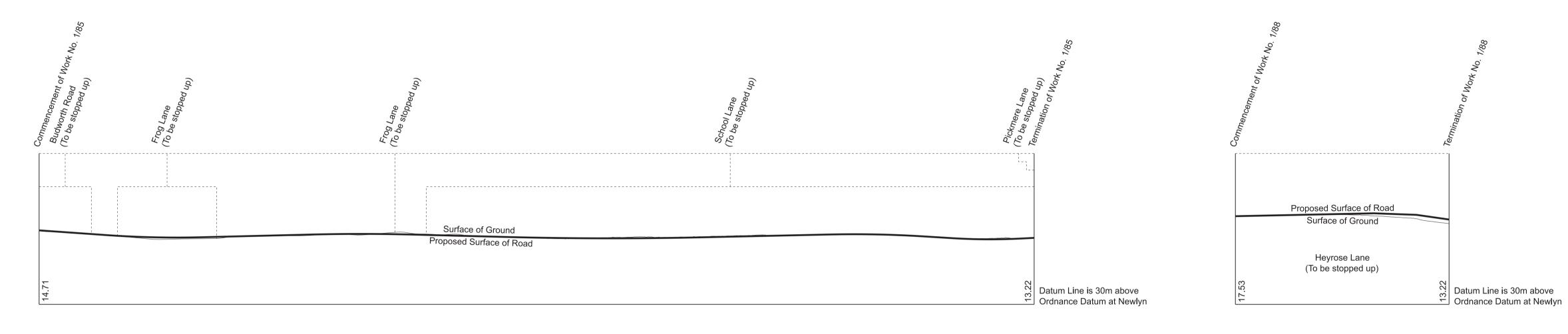
IN PARLIAMENT - SESSION 2021-22

HIGH SPEED RAIL
(CREWE - MANCHESTER)

Works Nos. 1/85, 1/93 (Roads)
Works Nos. 1/88, 1/92 (Access Roads)
Work No. 1/89 (Highway Widening)

WORK No. 1/85
FOR PLAN OF WORK SEE SHEET Nos. 1-39 and 1-40

WORK No. 1/88
FOR PLAN OF WORK SEE SHEET Nos. 1-41 and 1-42



WORK No. 1/89
FOR PLAN OF WORK
SEE SHEET No. 1-42
SECTION ALONG LINE A-B

Proposed Surface of Ground

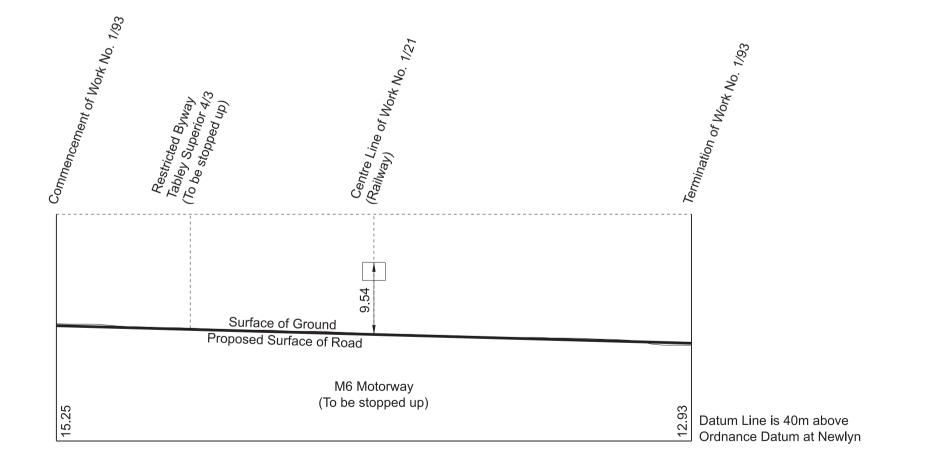
Proposed Surface of Road

Surface of Ground

Proposed Surface of Road

Proposed Surface of Road

WORK No. 1/93
FOR PLAN OF WORK SEE SHEET No. 1-41



WORK No. 1/92


FOR PLAN OF WORK SEE SHEET No. 1-41

SECTIONS FOR PLAN OF WORK SEE SHEET Nos. 1-43, 1-45 and 1-47

IN PARLIAMENT - SESSION 2021-22

HIGH SPEED RAIL
(CREWE - MANCHESTER)

Work No. 1/94 (Railway)

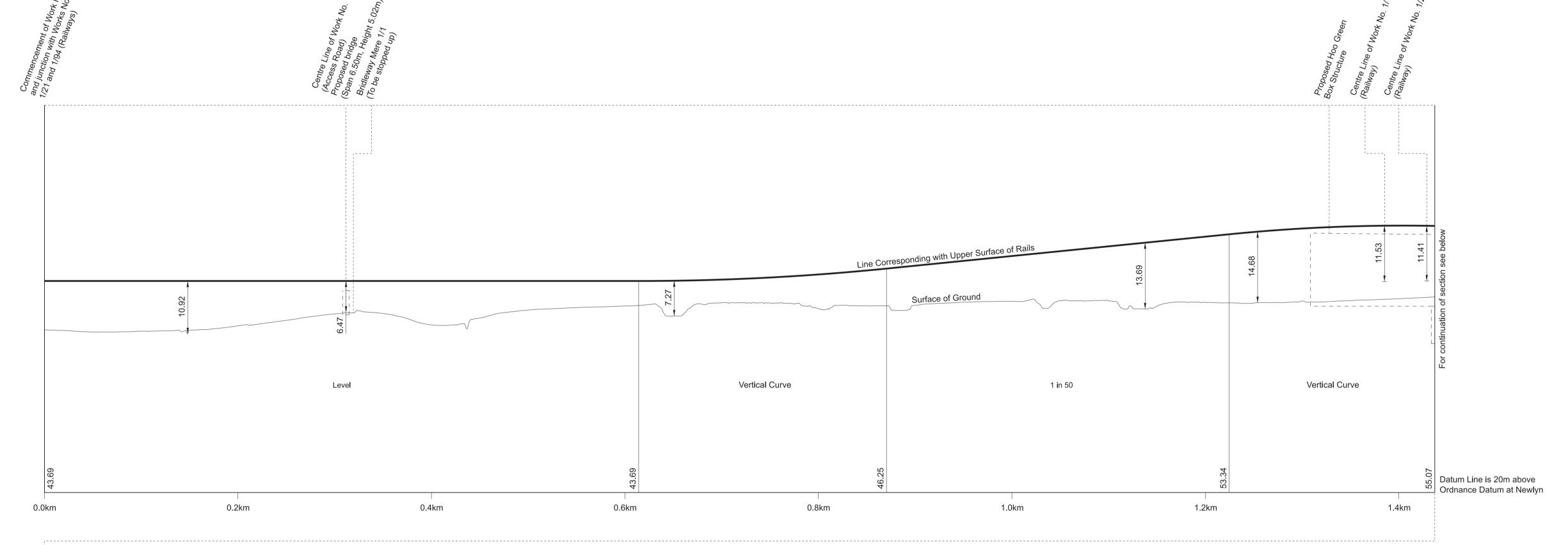


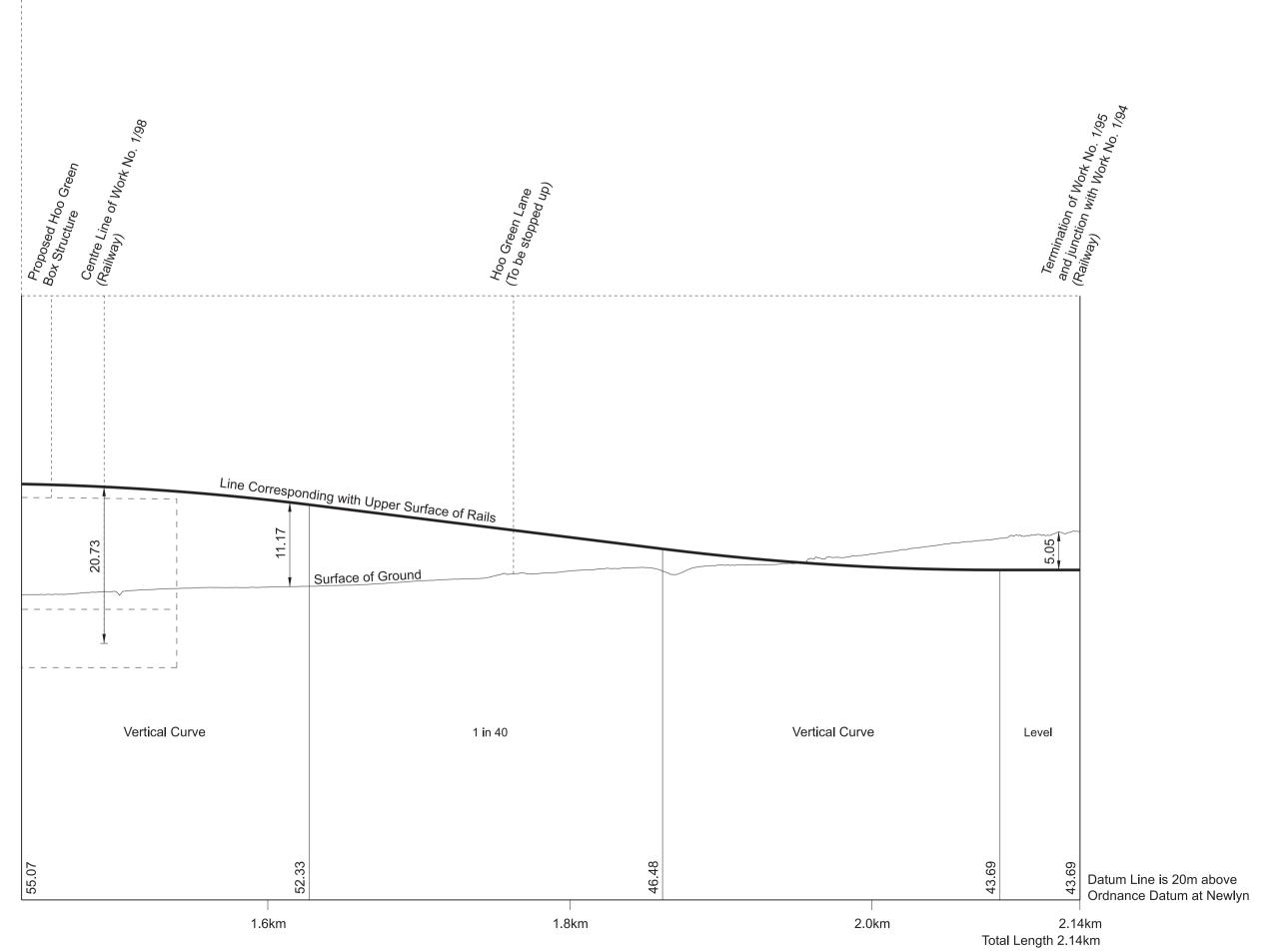
SECTIONS FOR PLAN OF WORK SEE SHEET Nos. 1-43 and 1-45

IN PARLIAMENT - SESSION 2021-22

HIGH SPEED RAIL
(CREWE - MANCHESTER)

Work No. 1/95 (Railway)

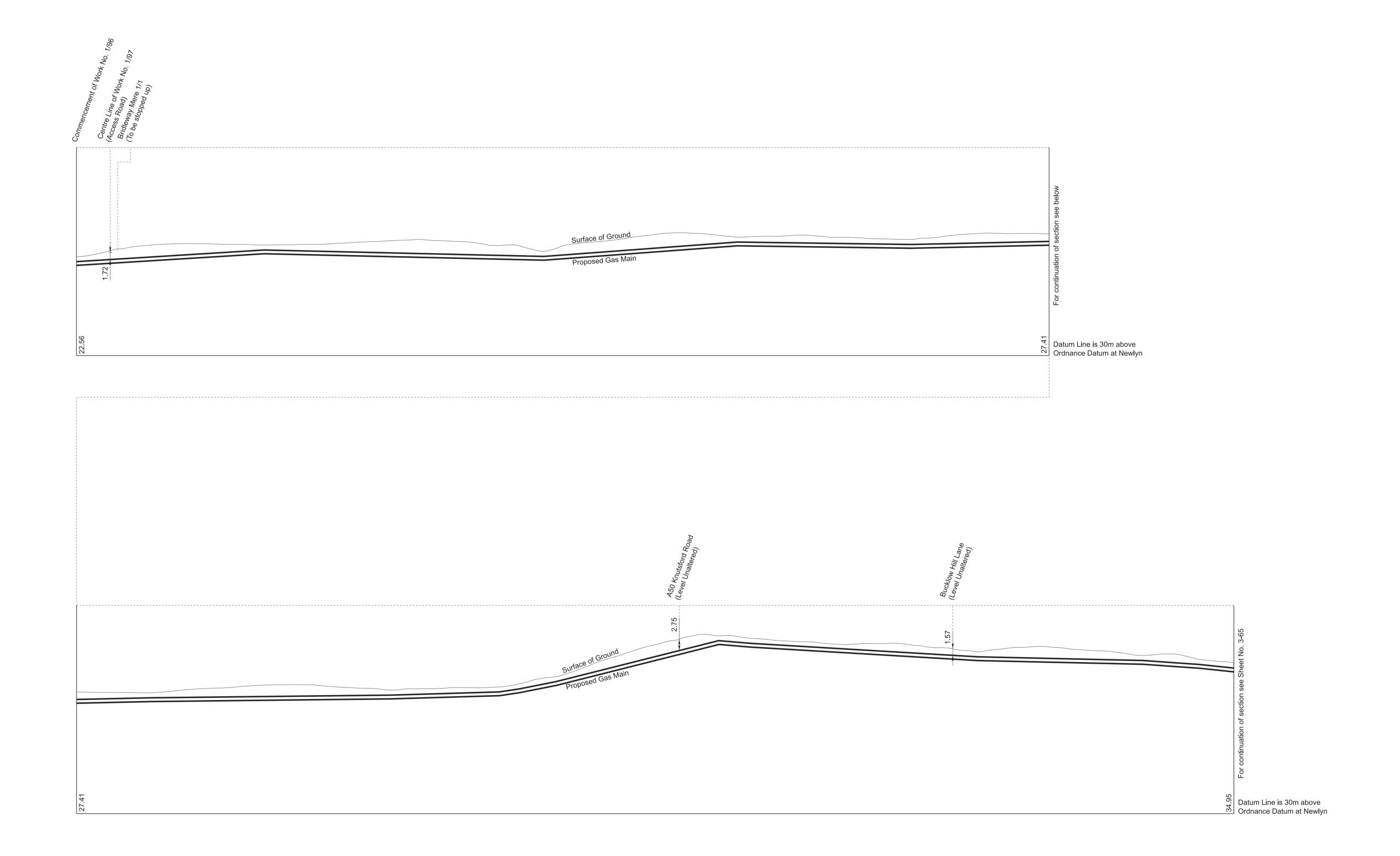




Rev P01

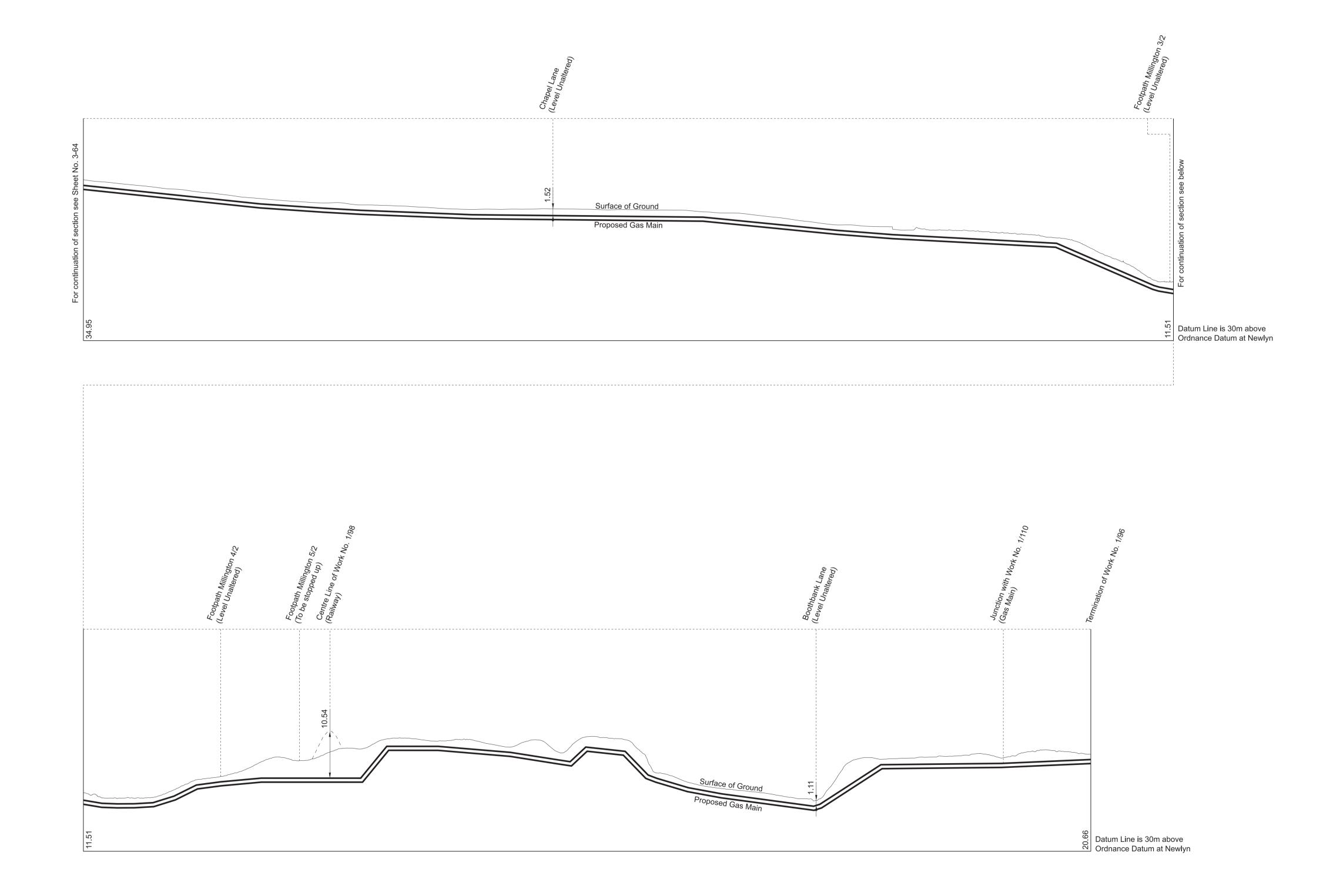
SECTIONS FOR PLAN OF WORK SEE SHEET Nos. 1-43, 1-45, 1-46 and 1-48

IN PARLIAMENT - SESSION 2021-22 HIGH SPEED RAIL (CREWE - MANCHESTER) Work No. 1/96 (Gas Main)



SECTIONS FOR PLAN OF WORK SEE SHEET Nos. 1-48, 1-51 and 1-52

IN PARLIAMENT - SESSION 2021-22 HIGH SPEED RAIL (CREWE - MANCHESTER) Work No. 1/96 (Gas Main)



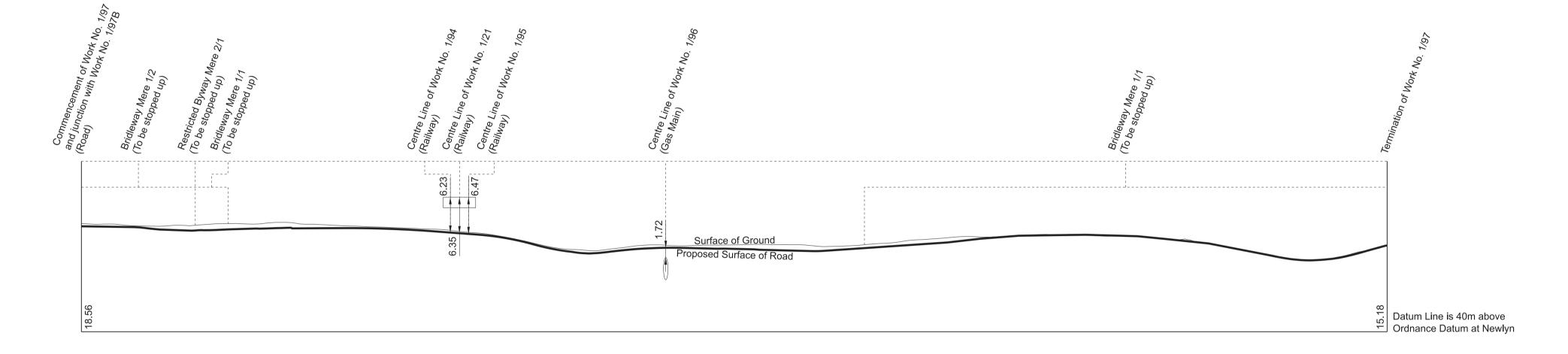
IN PARLIAMENT - SESSION 2021-22

HIGH SPEED RAIL (CREWE - MANCHESTER)

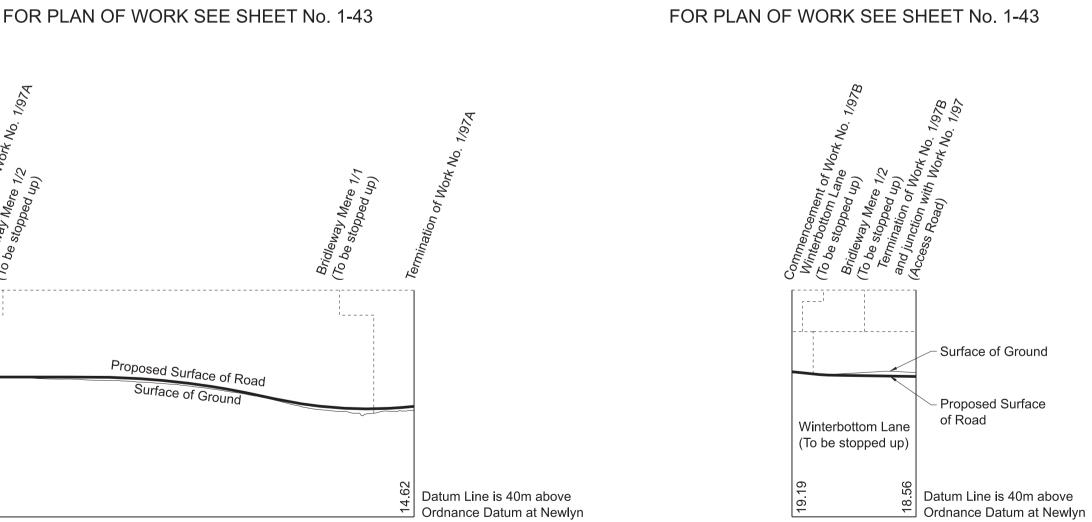
SHEET No. 3-66

Works Nos. 1/97, 1/97A (Access Roads)
Work No. 1/97B (Road)

WORK No. 1/97 FOR PLAN OF WORK SEE SHEET Nos. 1-43 and 1-44



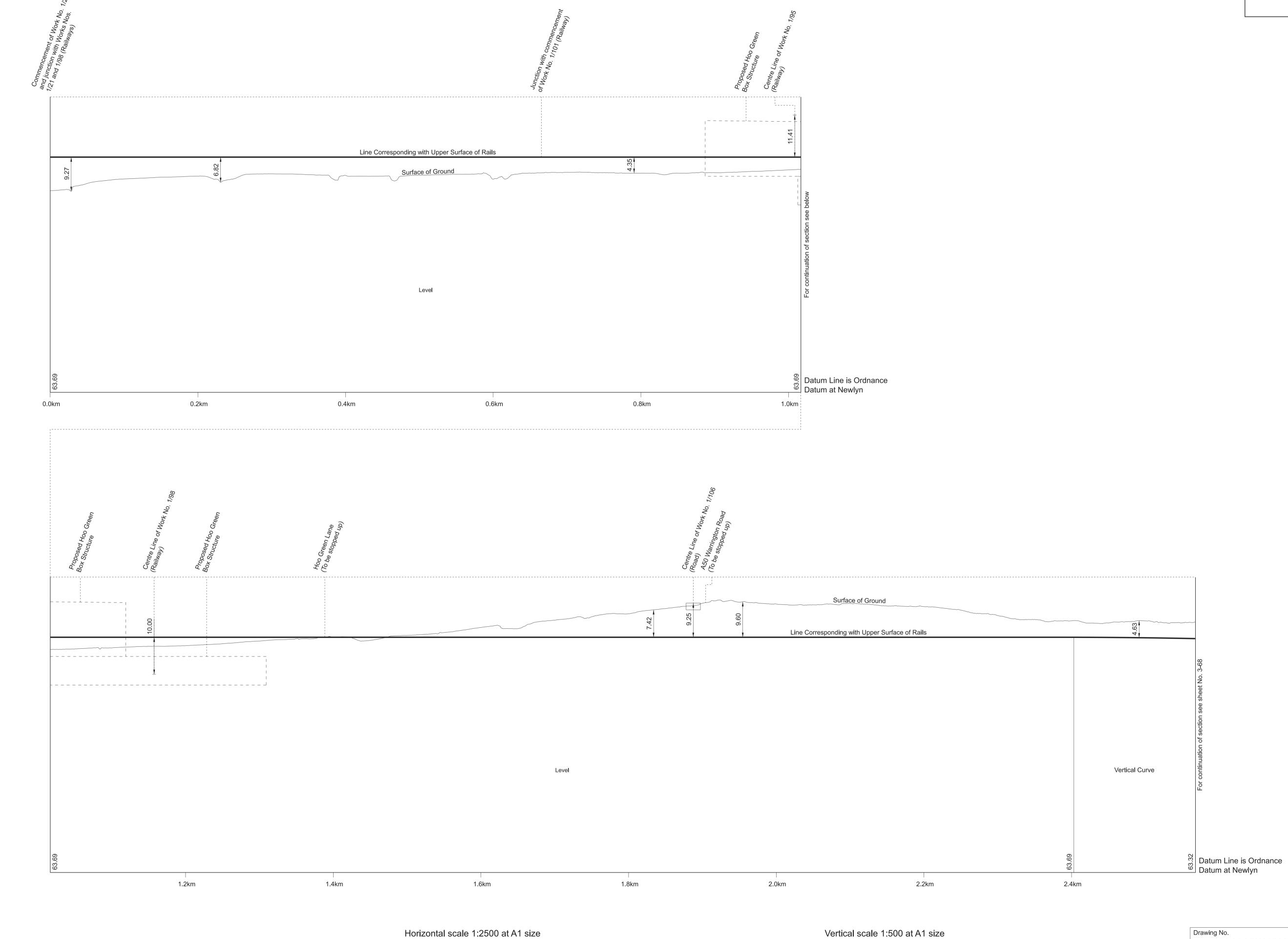
WORK No. 1/97A FOR PLAN OF WORK SEE SHEET No. 1-43



WORK No. 1/97B

SECTIONS FOR PLAN OF WORK SEE SHEET Nos. 1-43 and 1-45

IN PARLIAMENT - SESSION 2021-22 HIGH SPEED RAIL (CREWE - MANCHESTER) Work No. 1/21A (Railway)




300

IN PARLIAMENT - SESSION 2021-22

HIGH SPEED RAIL
(CREWE - MANCHESTER)

Work No. 1/21A (Railway)



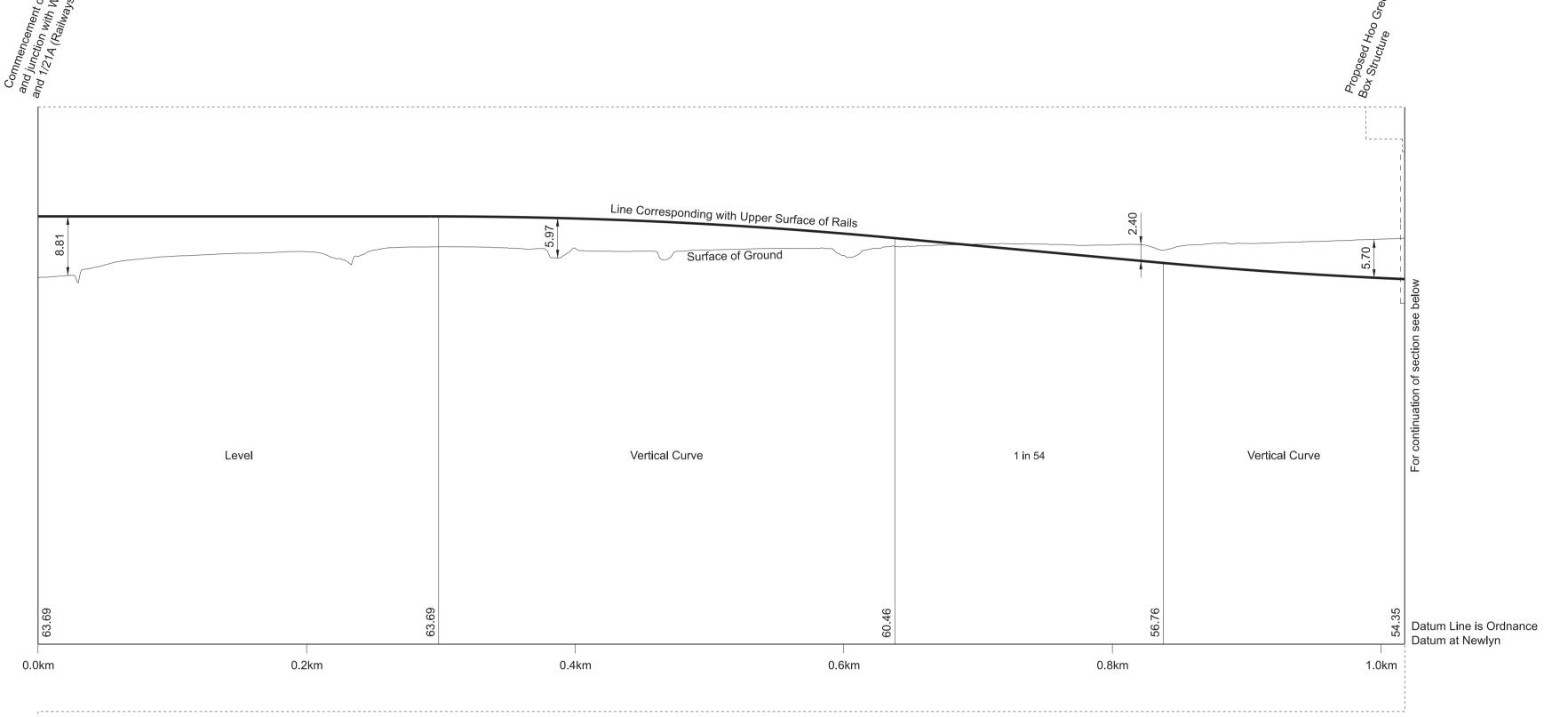
300

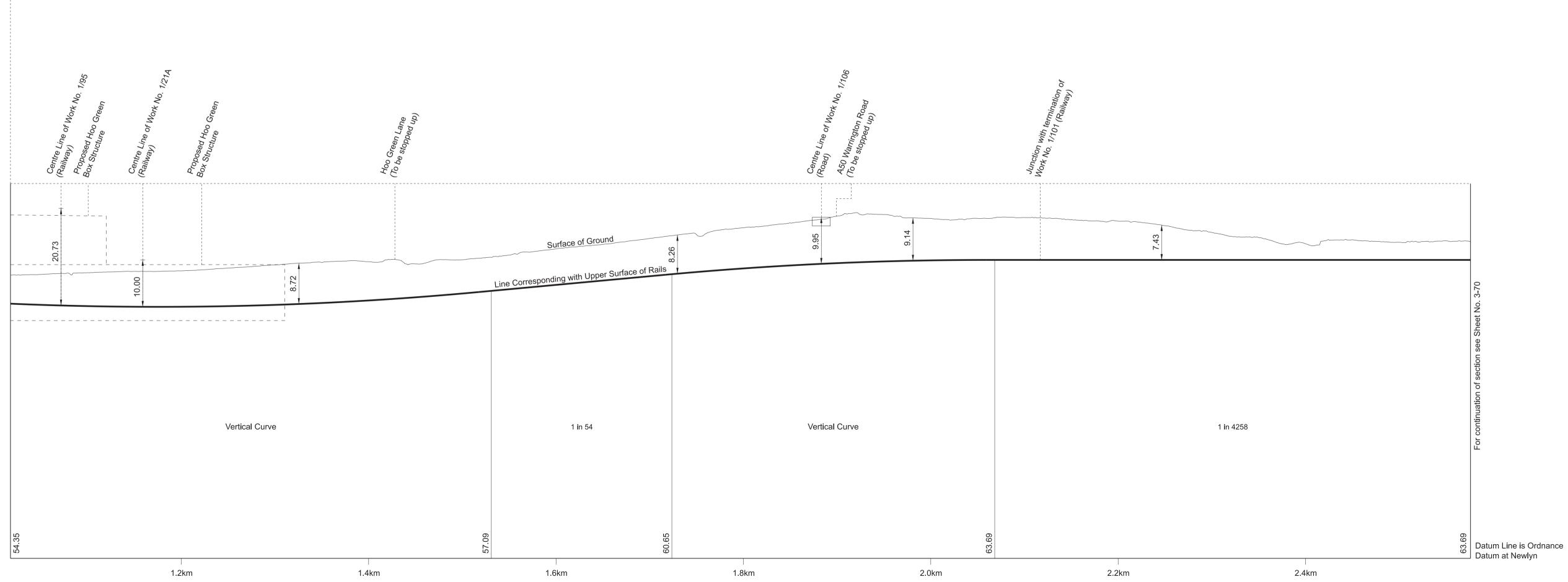
Horizontal scale 1:2500 at A1 size

IN PARLIAMENT - SESSION 2021-22

HIGH SPEED RAIL
(CREWE - MANCHESTER)

Work No. 1/98 (Railway)



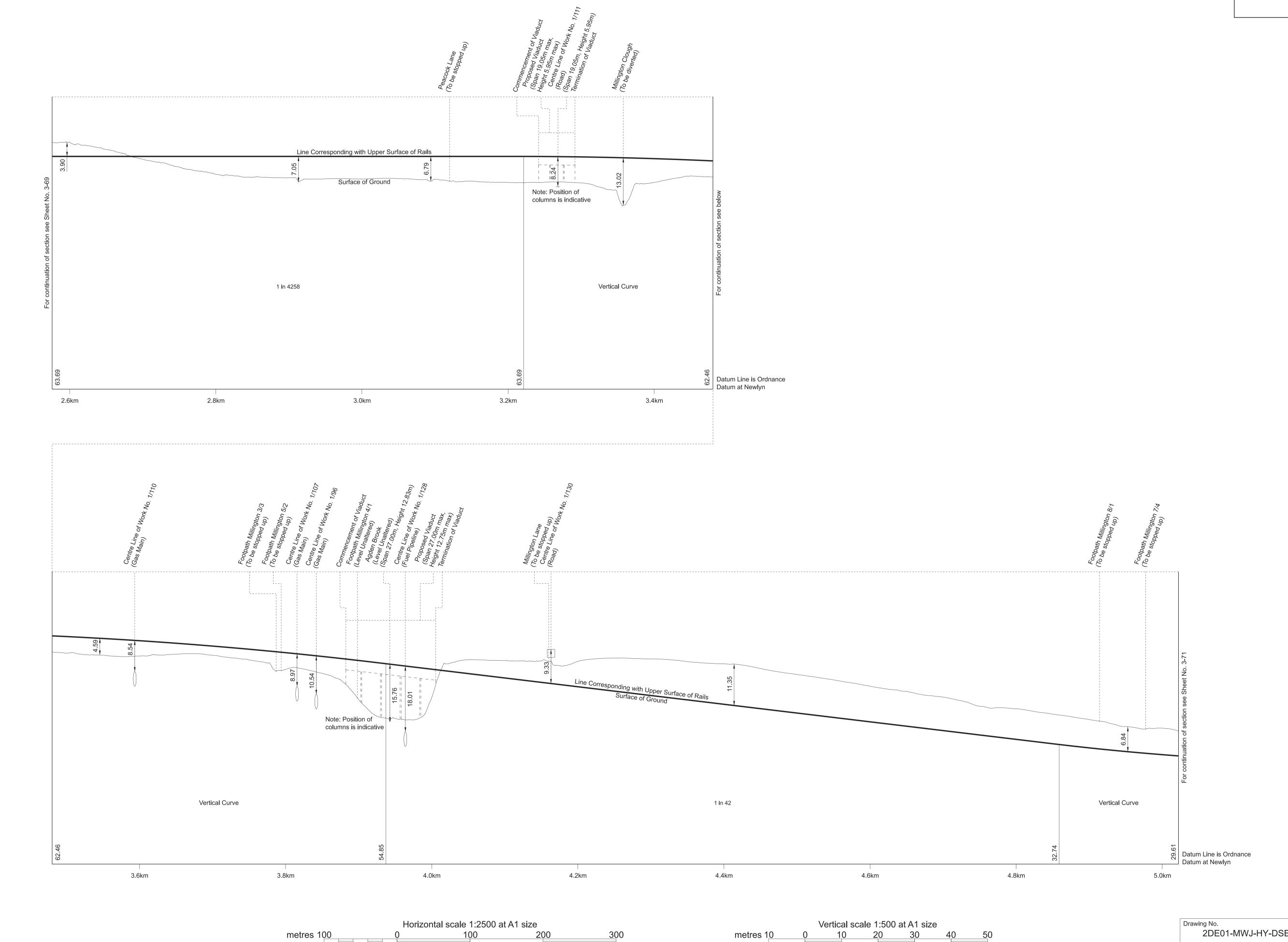


SECTIONS FOR PLAN OF WORK SEE SHEET Nos. 1-47, 1-48 and 1-52

IN PARLIAMENT - SESSION 2021-22

HIGH SPEED RAIL
(CREWE - MANCHESTER)

Work No. 1/98 (Railway)

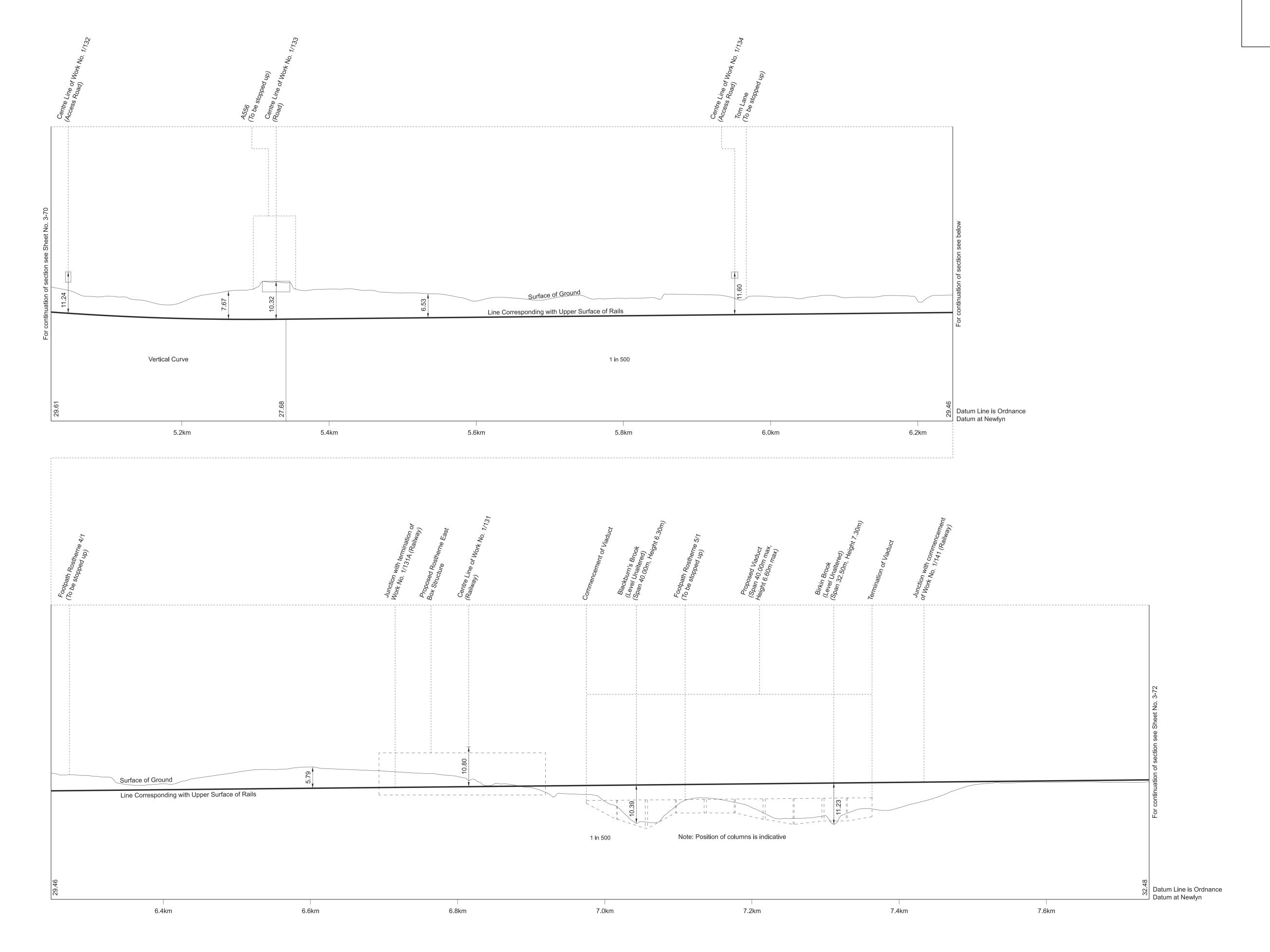


SECTIONS
FOR PLAN OF WORK SEE SHEET Nos. 1-53 and 1-55

IN PARLIAMENT - SESSION 2021-22

HIGH SPEED RAIL
(CREWE - MANCHESTER)

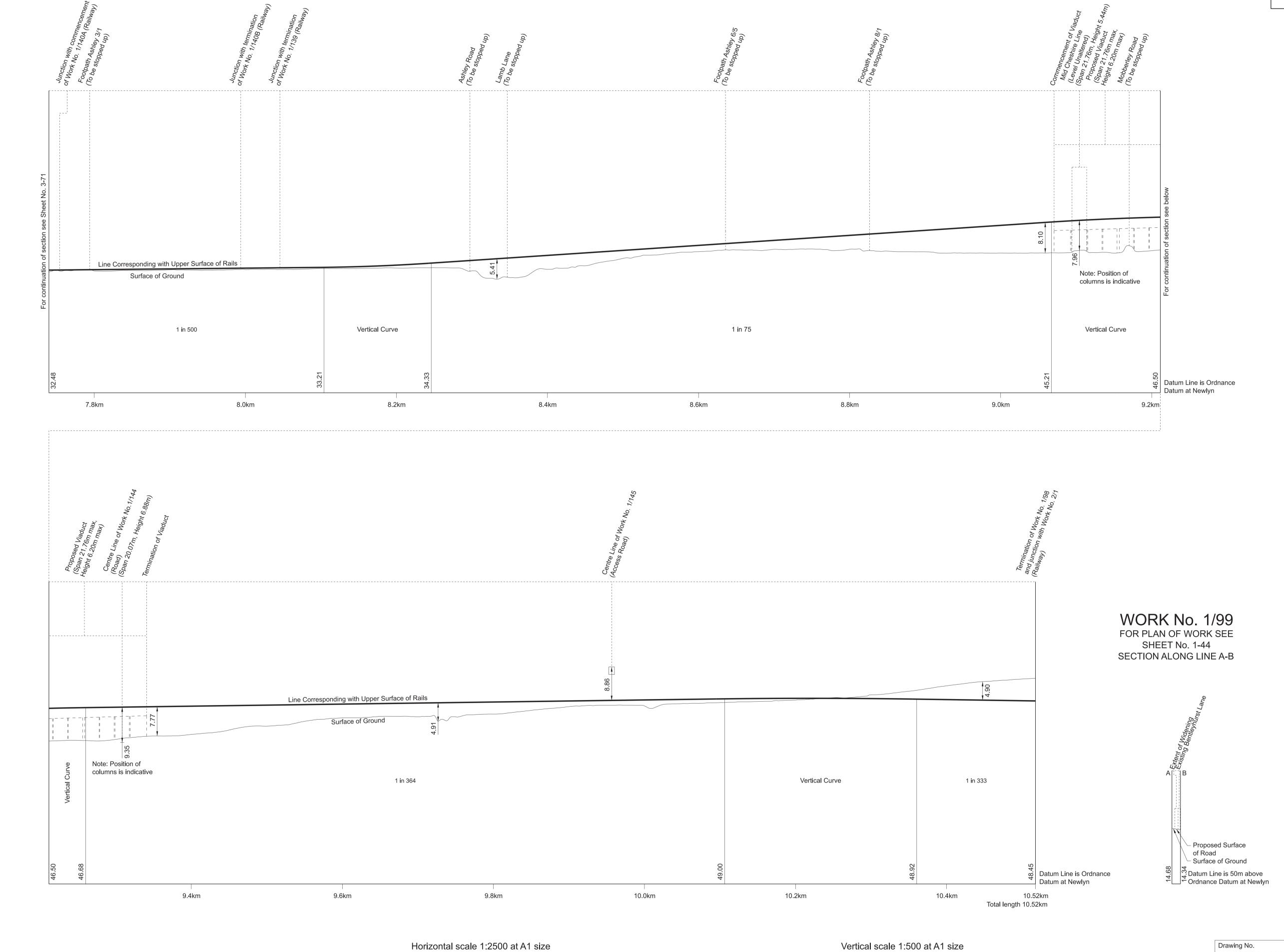
Work No. 1/98 (Railway)



300

Horizontal scale 1:2500 at A1 size

WORK No. 1/98 FOR PLAN OF WORK SEE SHEET Nos. 1-56 and 1-61 IN PARLIAMENT - SESSION 2021-22 HIGH SPEED RAIL (CREWE - MANCHESTER) Work No. 1/98 (Railway) Work No. 1/99 (Highway Widening)



300

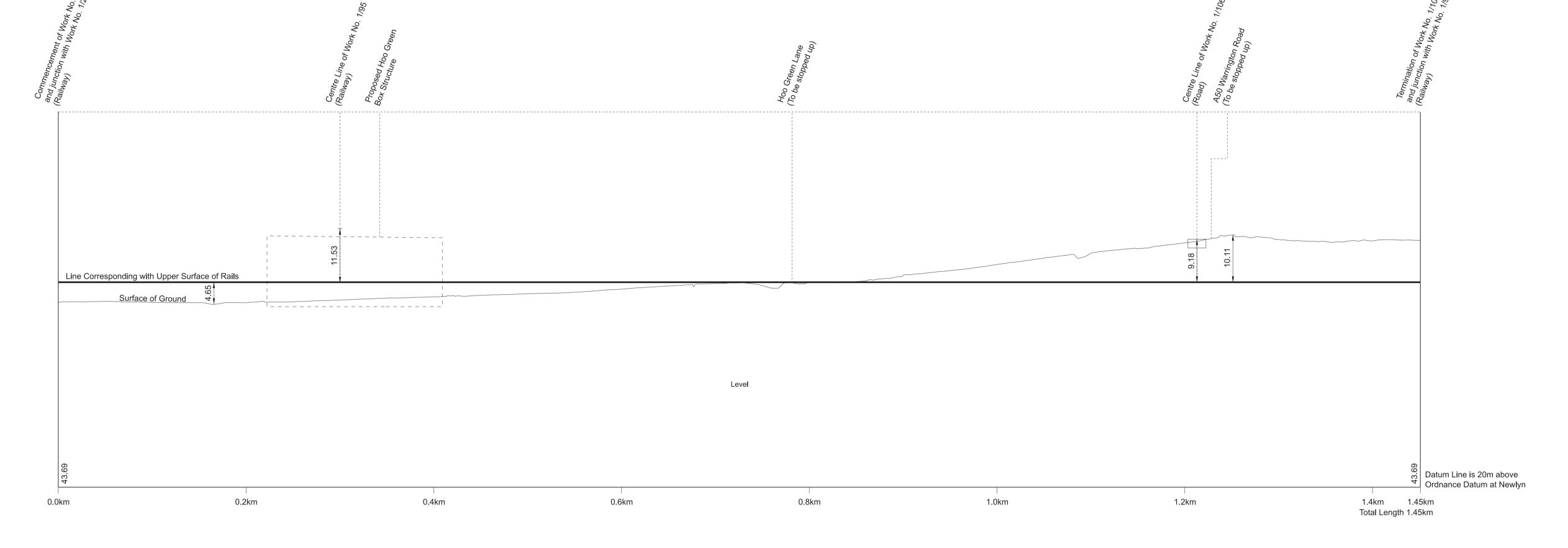
IN PARLIAMENT - SESSION 2021-22

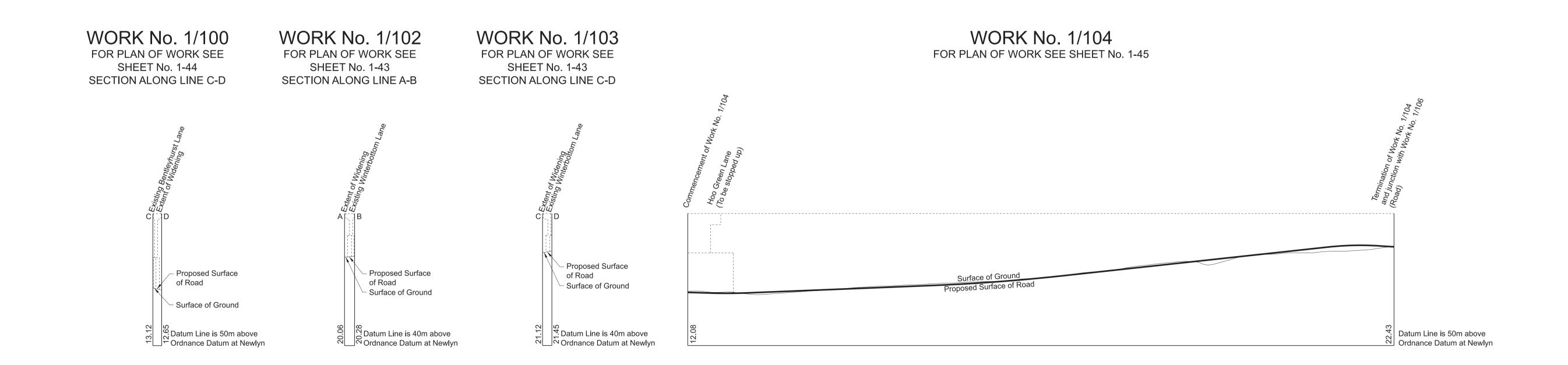
HIGH SPEED RAIL (CREWE - MANCHESTER)

Work No. 1/101 (Railway)
Works Nos. 1/100, 1/102, 1/103 (Highway Widenings)
Work No. 1/104 (Road)

SHEET No. 3-73

WORK No. 1/101 FOR PLAN OF WORK SEE SHEET Nos. 1-43 and 1-45



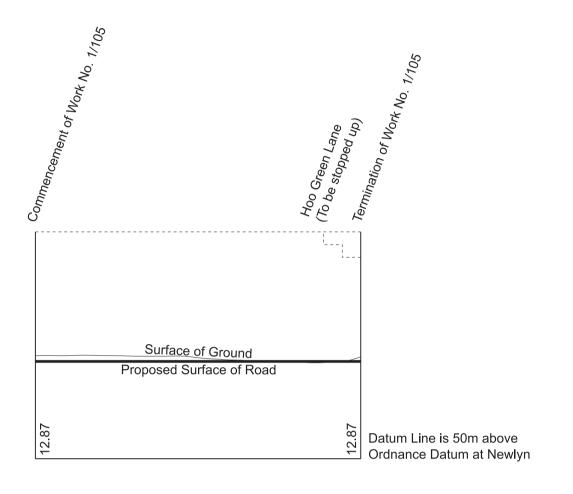


IN PARLIAMENT - SESSION 2021-22

HIGH SPEED RAIL (CREWE - MANCHESTER)

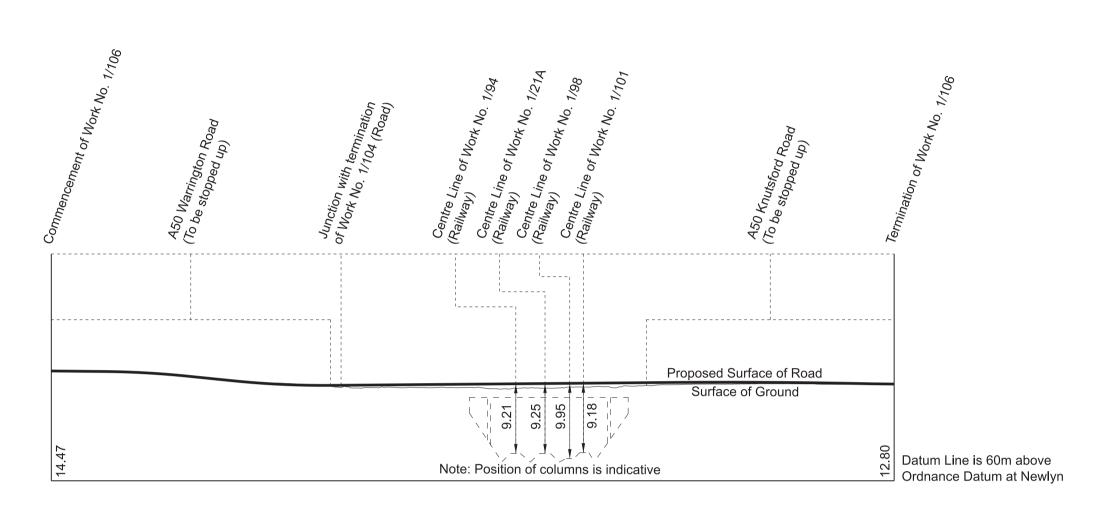
Work No. 1/105 (Access Road) Work No. 1/106 (Road) Work No. 1/106A (Temporary Road) Work No. 1/107 (Gas Main)



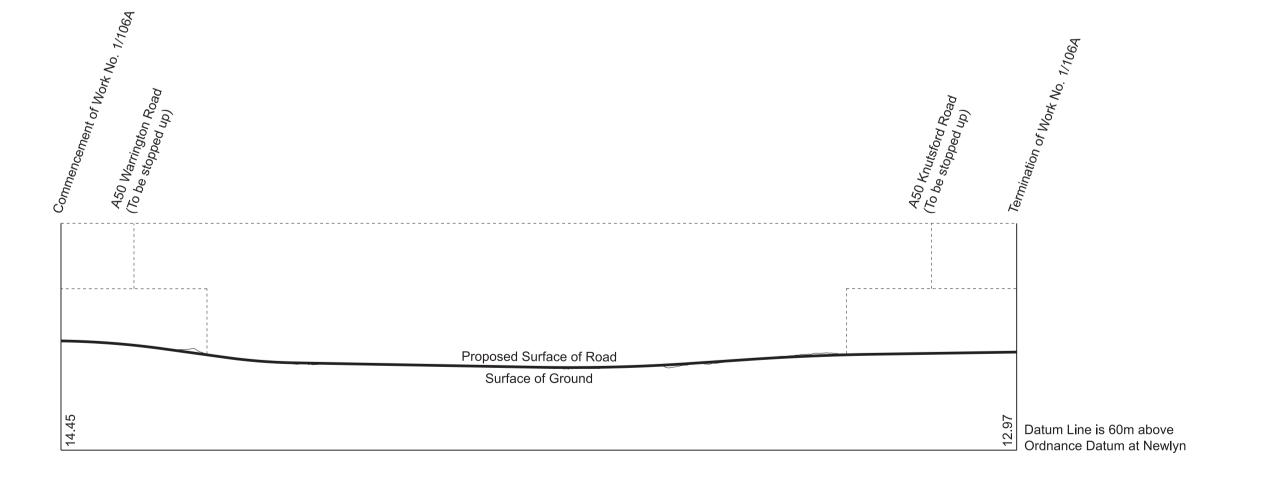


WORK No. 1/106 FOR PLAN OF WORK SEE SHEET No. 1-45

SECTIONS



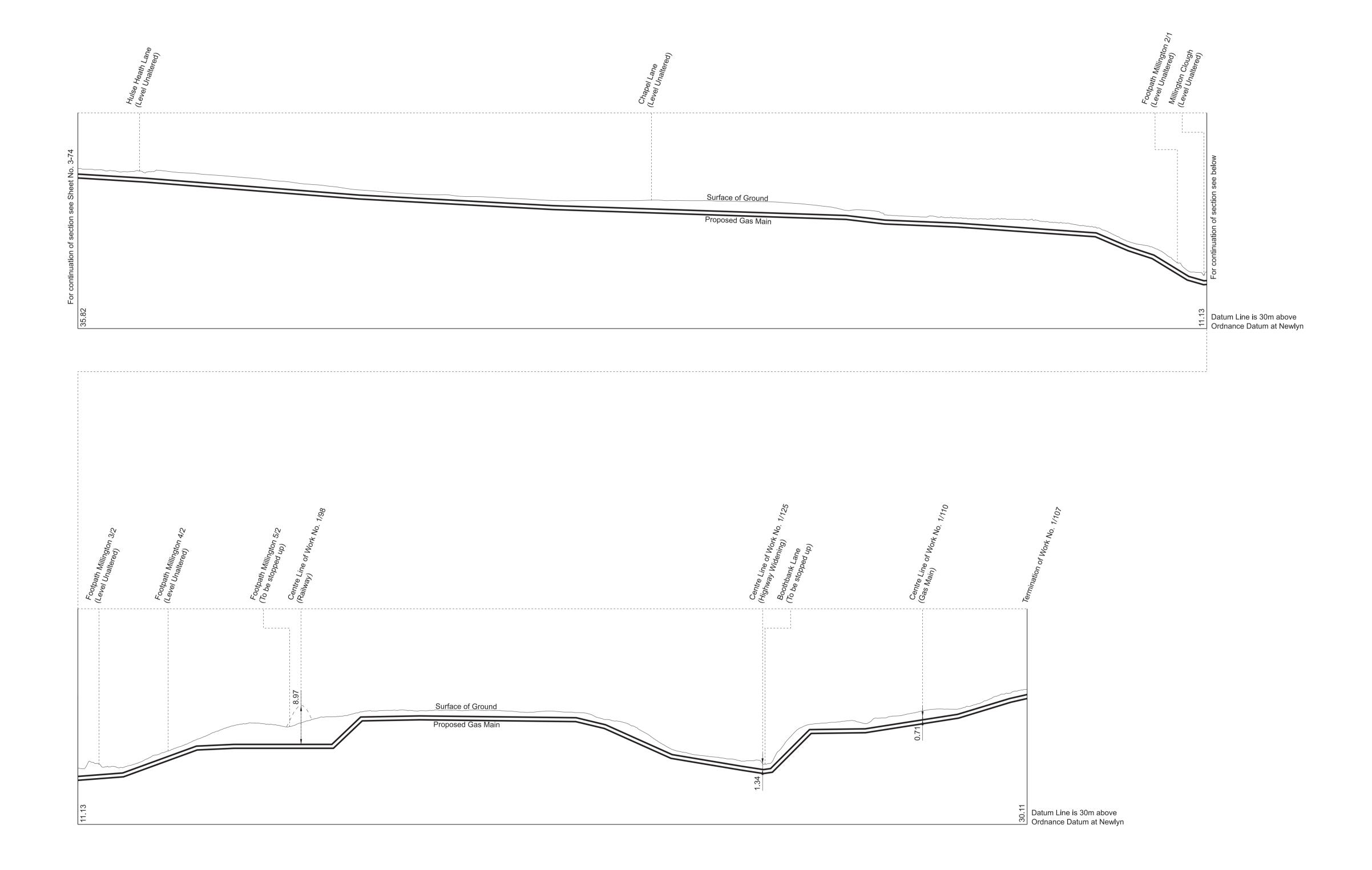
WORK No. 1/106A FOR PLAN OF WORK SEE SHEET No. 1-45



FOR PLAN OF WORK SEE SHEET No. 1-45 Surface of Ground Proposed Gas Main Proposed Gas Main

Datum Line is 30m above
Ordnance Datum at Newlyn

IN PARLIAMENT - SESSION 2021-22 HIGH SPEED RAIL (CREWE - MANCHESTER) Work No. 1/107 (Gas Main)



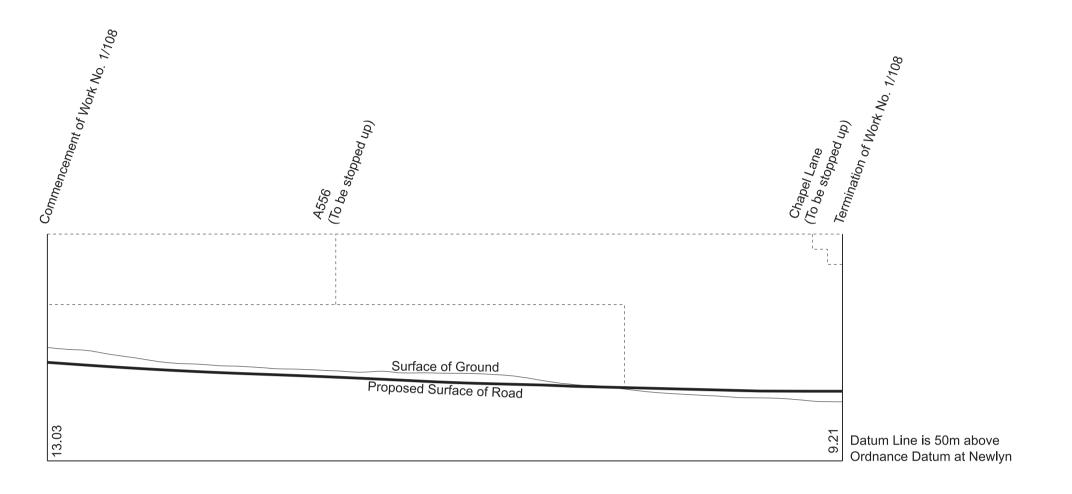
IN PARLIAMENT - SESSION 2021-22


HIGH SPEED RAIL
(CREWE - MANCHESTER)

Works Nos. 1/108, 1/109 (Access Roads)
Work No. 1/110 (Gas Main)

WORK No. 1/108
FOR PLAN OF WORK SEE SHEET No. 1-48







WORK No. 1/110
FOR PLAN OF WORK SEE SHEET Nos. 1-45 and 1-48




SHEET No. 3-77

IN PARLIAMENT - SESSION 2021-22

HIGH SPEED RAIL
(CREWE - MANCHESTER)

Work No. 1/110 (Gas Main)

SECTIONS FOR PLAN OF WORK SEE SHEET Nos. 1-51 and 1-52



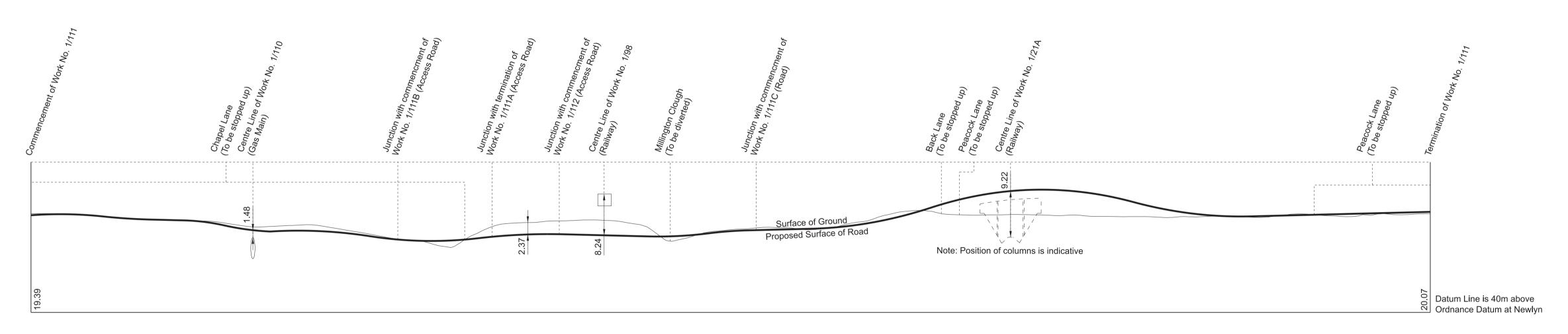
SHEET No. 3-78

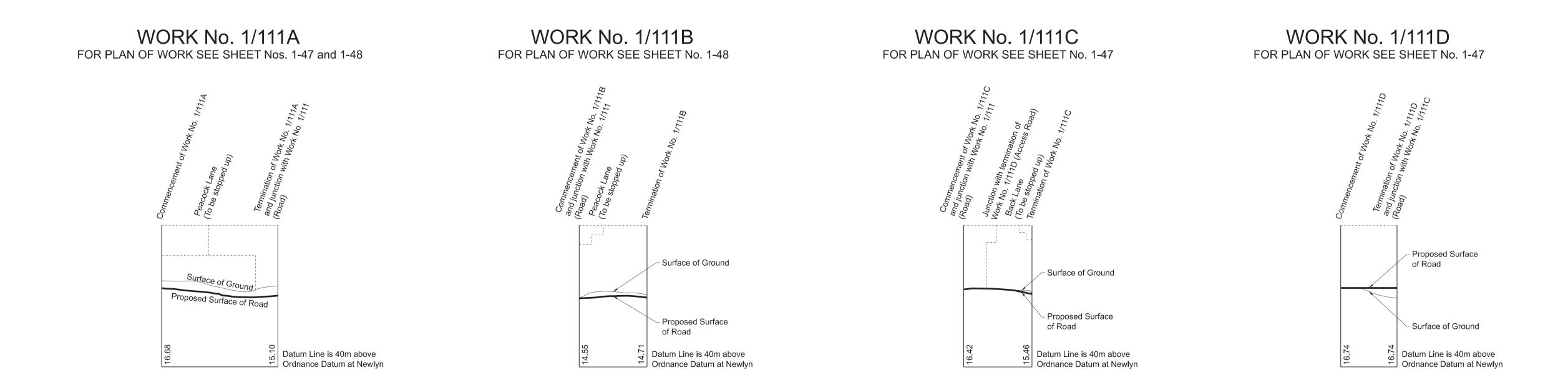
IN PARLIAMENT - SESSION 2021-22

HIGH SPEED RAIL
(CREWE - MANCHESTER)

Works Nos. 1/111, 1/111C (Roads)
Works Nos. 1/111A, 1/111B, 1/111D (Access Roads)

WORK No. 1/111 FOR PLAN OF WORK SEE SHEET Nos. 1-47 and 1-48



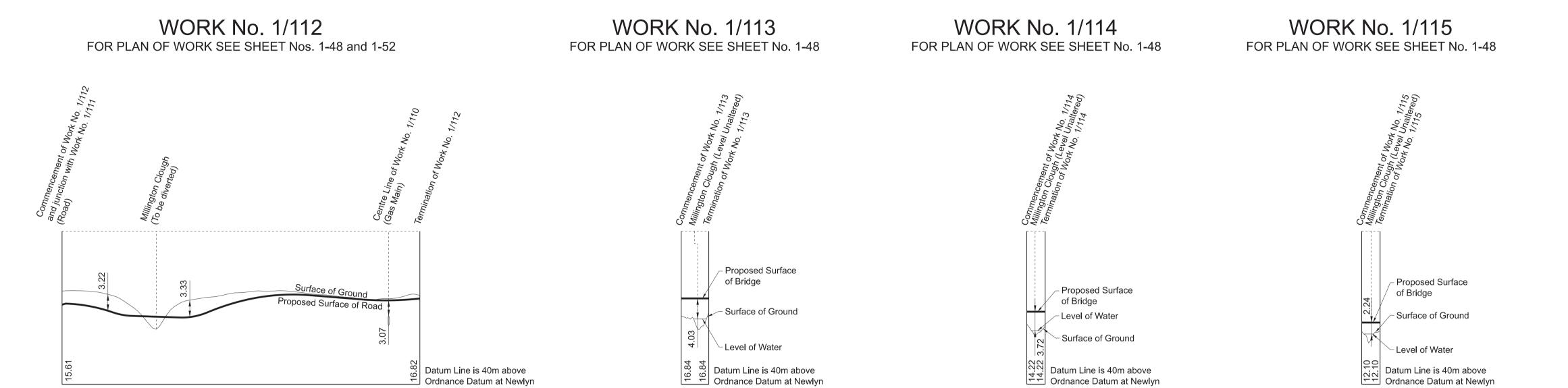


SHEET No. 3-79


IN PARLIAMENT - SESSION 2021-22

HIGH SPEED RAIL (CREWE - MANCHESTER)

Work No. 1/112 (Access Road) Works Nos. 1/113, 1/114, 1/115 (Temporary Bridges) Work No. 1/116 (Aqueduct) Works Nos. 1/117, 1/119 (Bridges) Work No. 1/118 (Road)



Ordnance Datum at Newlyn



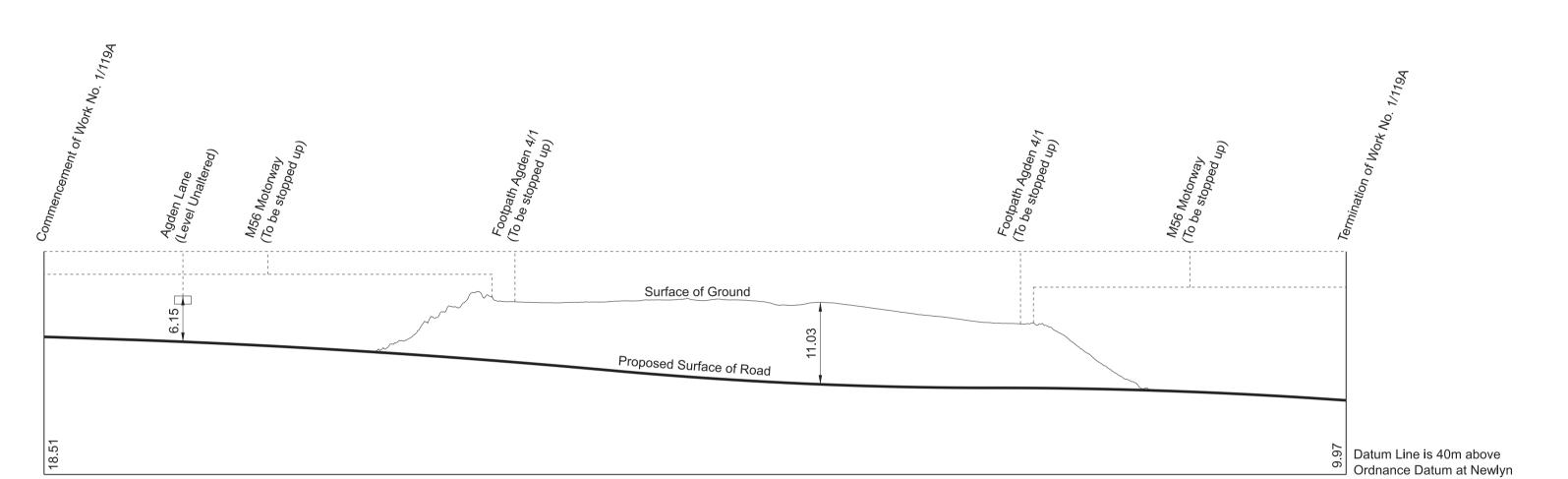
SHEET No. 3-80

IN PARLIAMENT - SESSION 2021-22

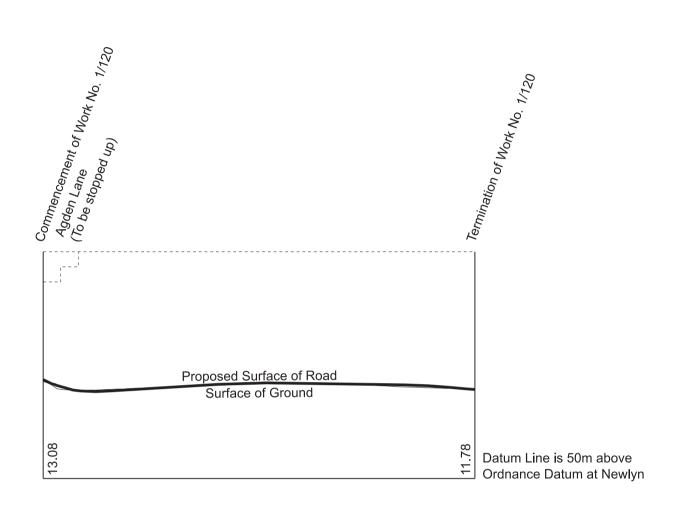
HIGH SPEED RAIL (CREWE - MANCHESTER)

Work No. 1/119A (Temporary Road)
Works Nos. 1/120, 1/122 (Access Roads)
Work No. 1/121 (Gas Main)

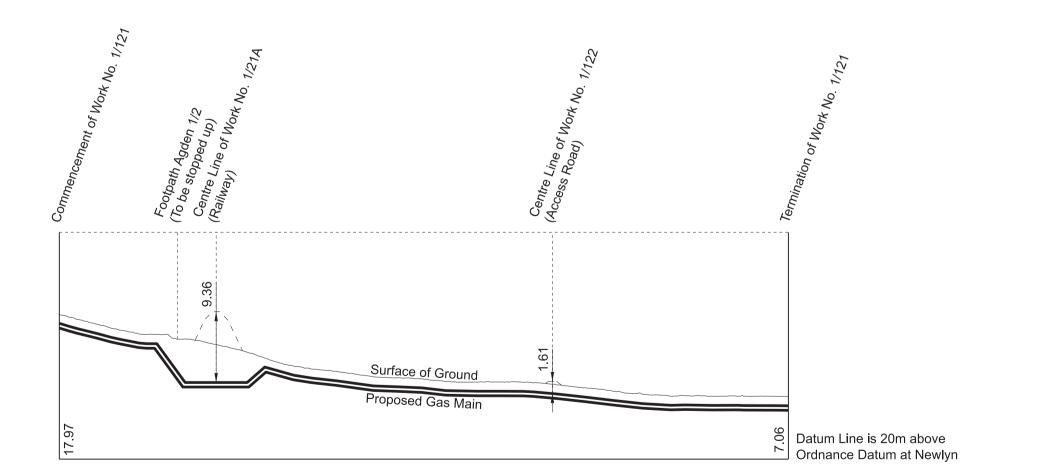
WORK No. 1/119A
FOR PLAN OF WORK SEE SHEET Nos. 1-50 and 1-51



WORK No. 1/120 FOR PLAN OF WORK SEE SHEET No. 1-50

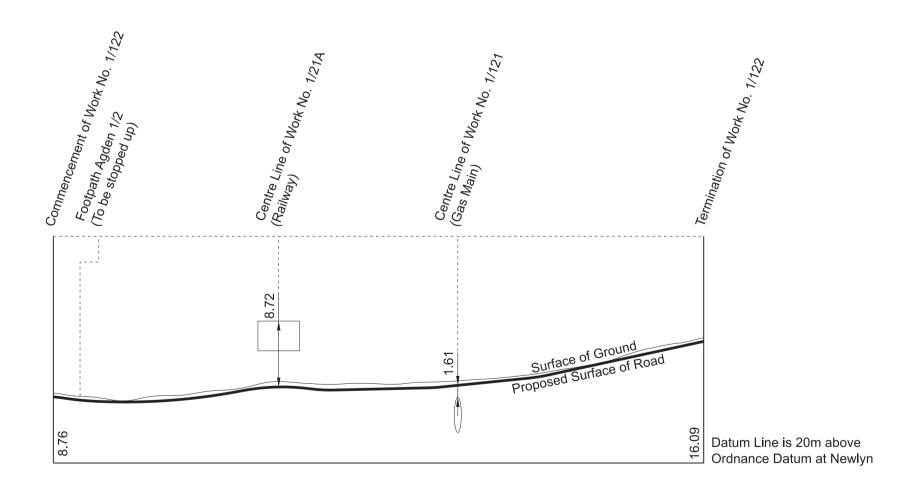


WORK No. 1/121 FOR PLAN OF WORK SEE SHEET No. 1-50



WORK No. 1/122 FOR PLAN OF WORK SEE SHEET No. 1-50

SECTIONS

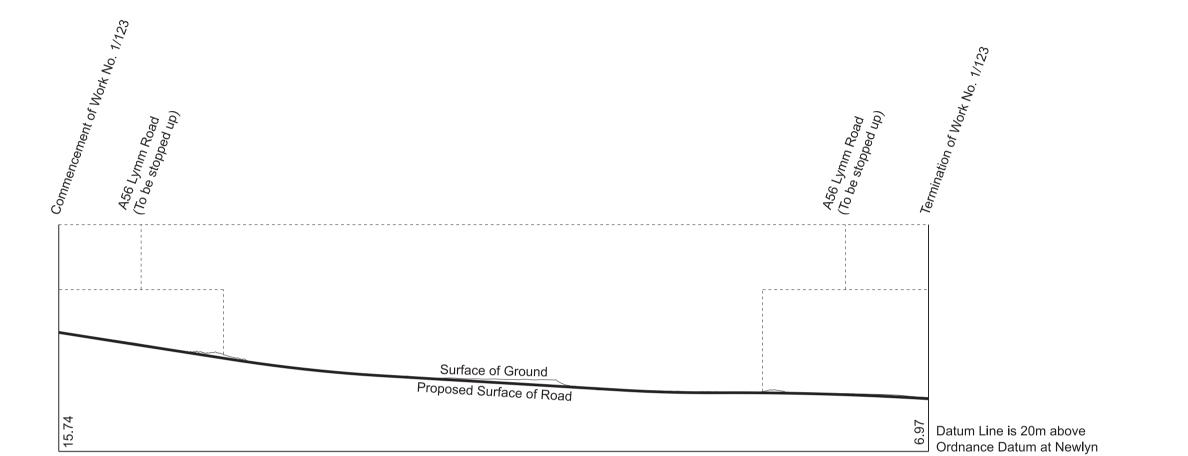


IN PARLIAMENT - SESSION 2021-22

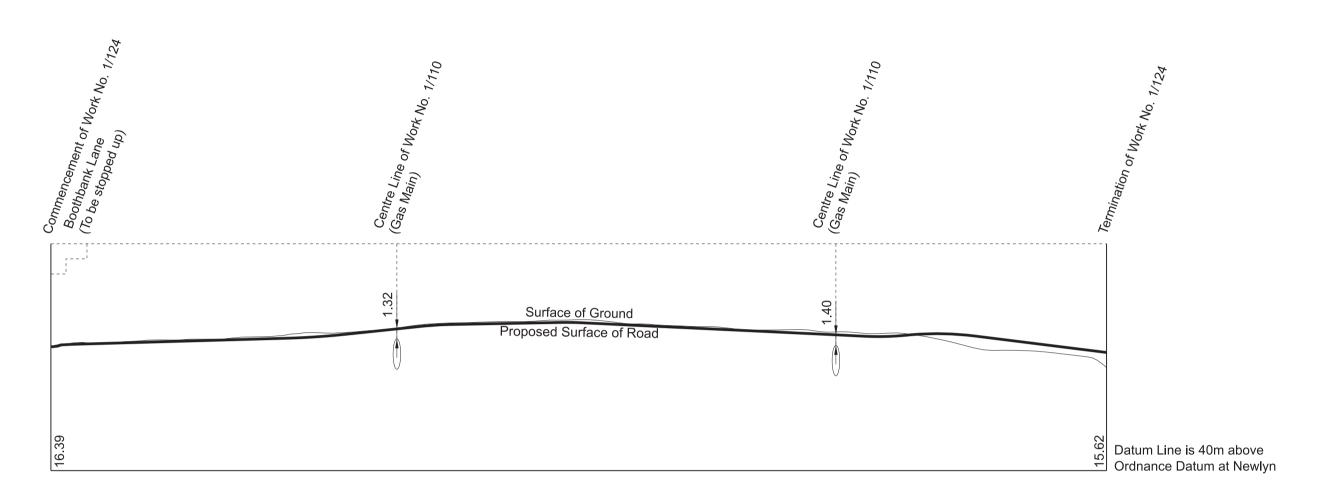
HIGH SPEED RAIL (CREWE - MANCHESTER)

Work No. 1/123 (Temporary Road) Work No. 1/124 (Access Road) Work No. 1/125 (Highway Widening) Works Nos. 1/126, 1/127 (Temporary Bridges) Work No. 1/128 (Fuel Pipeline)

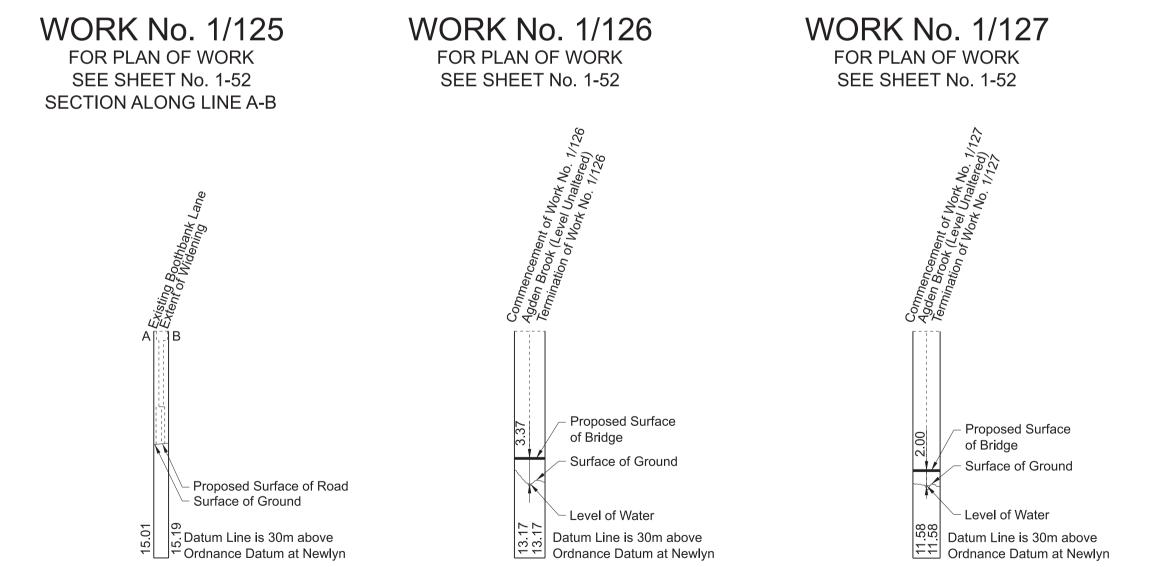


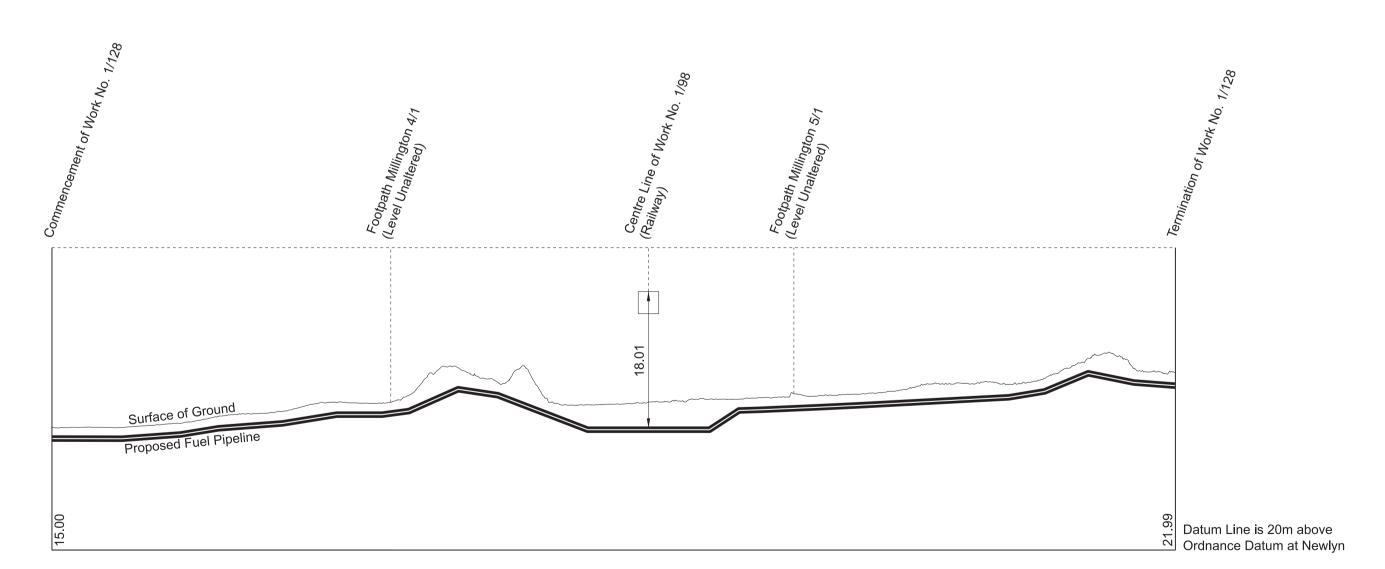


WORK No. 1/124 FOR PLAN OF WORK SEE SHEET No. 1-52



WORK No. 1/128 FOR PLAN OF WORK SEE SHEET Nos. 1-48 and 1-52

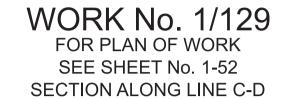


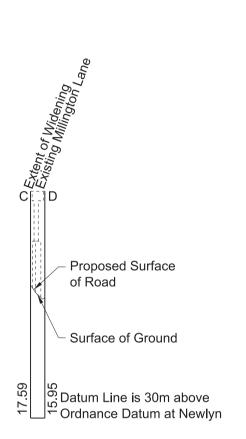


IN PARLIAMENT - SESSION 2021-22

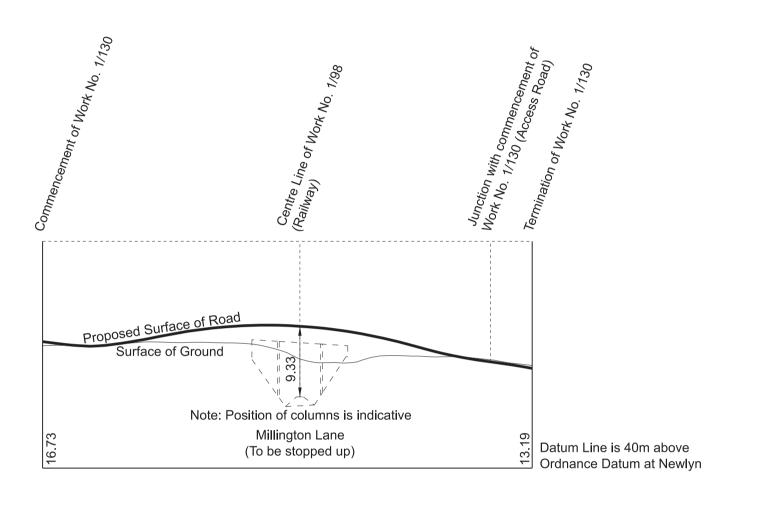
HIGH SPEED RAIL
(CREWE - MANCHESTER)

Work No. 1/129 (Highway Widening)
Work No. 1/130 (Road)
Work No. 1/130A (Access Road)
Work No. 1/131 (Railway)

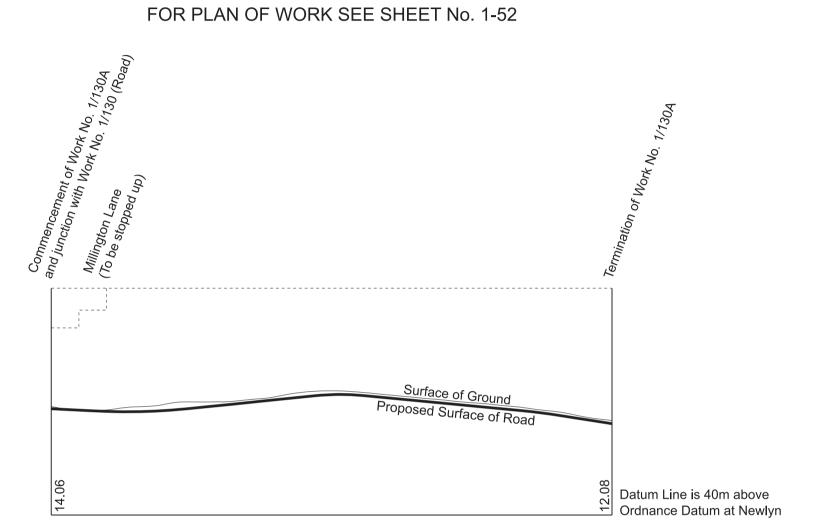




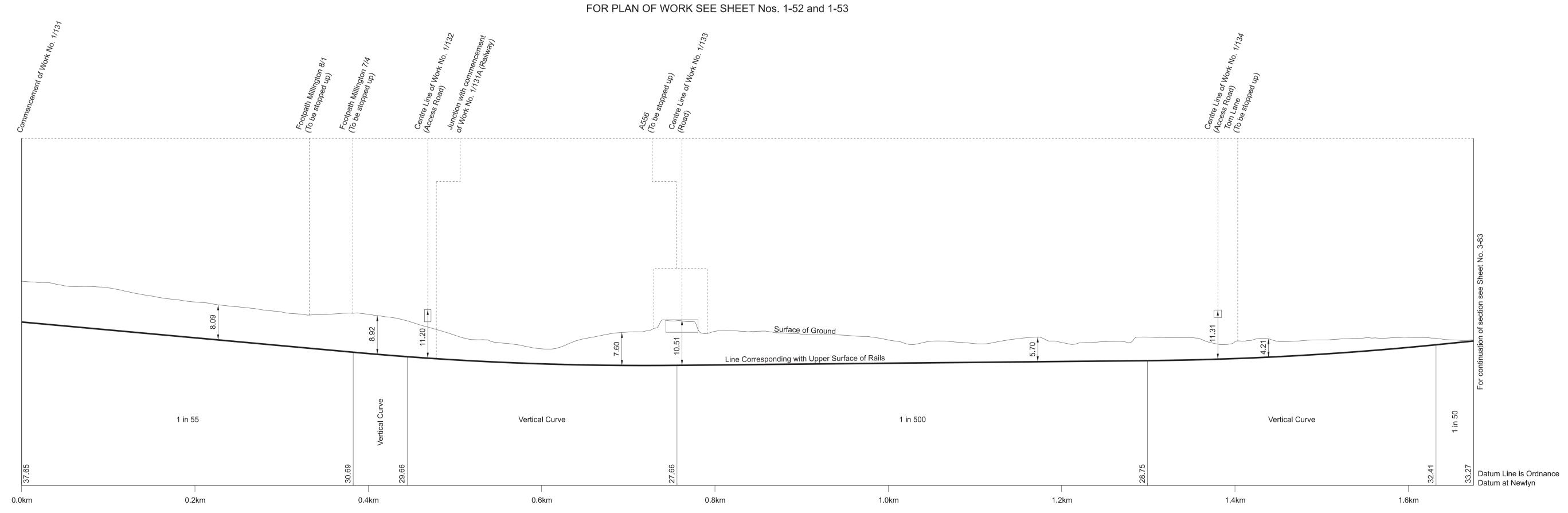
WORK No. 1/130 FOR PLAN OF WORK SEE SHEET No. 1-52



WORK No. 1/130A



WORK No. 1/131



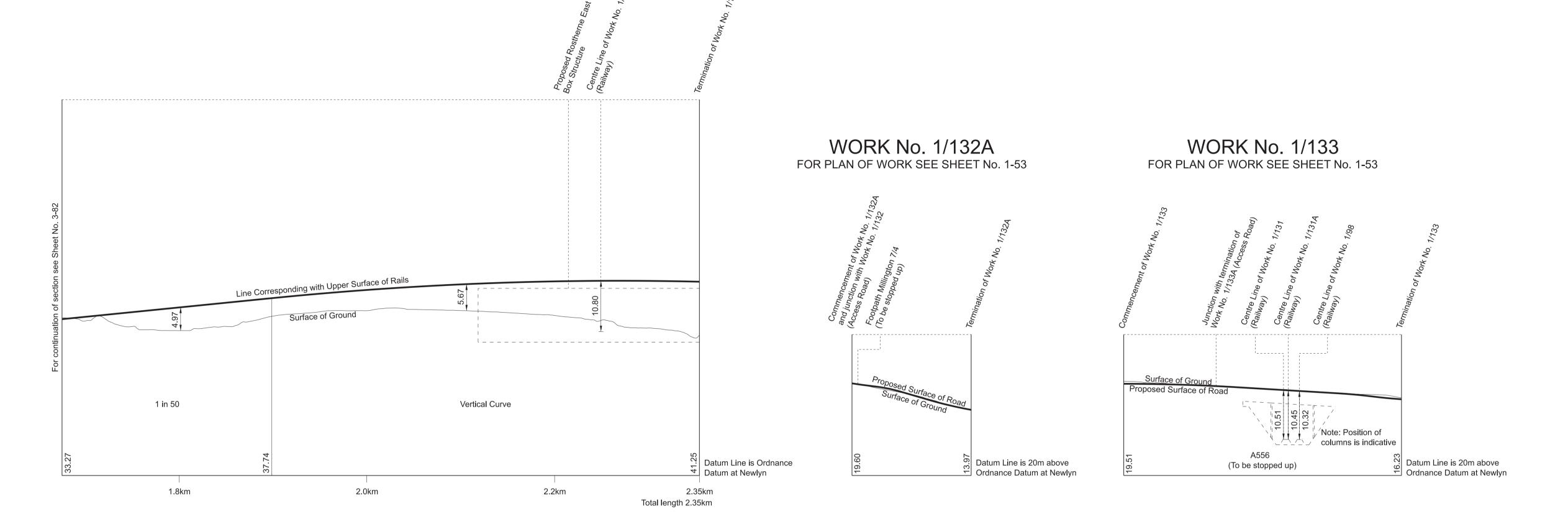
SHEET No. 3-83

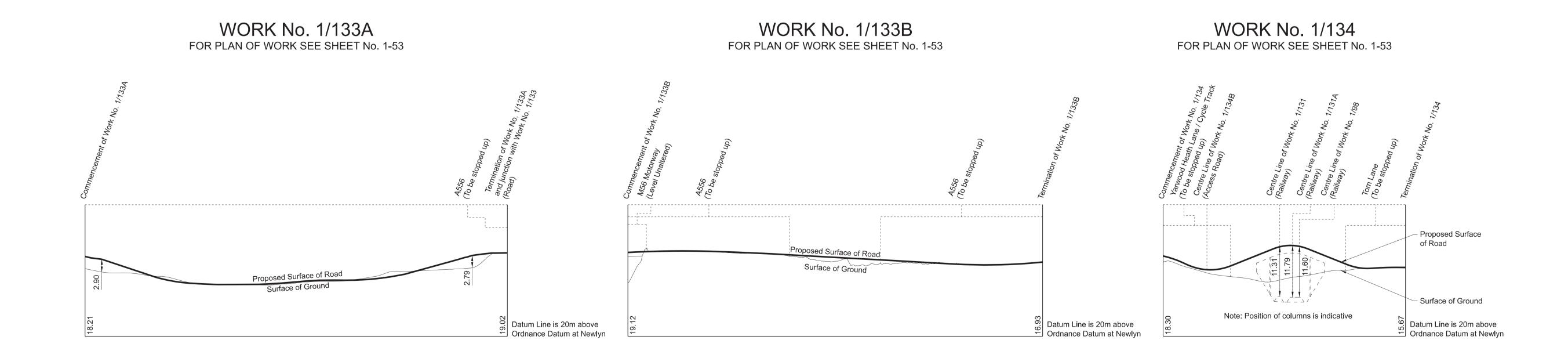
SECTIONS

WORK No. 1/131 FOR PLAN OF WORK SEE SHEET No. 1-55 IN PARLIAMENT - SESSION 2021-22

HIGH SPEED RAIL
(CREWE - MANCHESTER)

Work No. 1/131 (Railway)
Works Nos. 1/132A, 1/133A, 1/134 (Access Roads)
Work No. 1/133 (Road)
Work No. 1/133B (Temporary Road)





SHEET No. 3-84

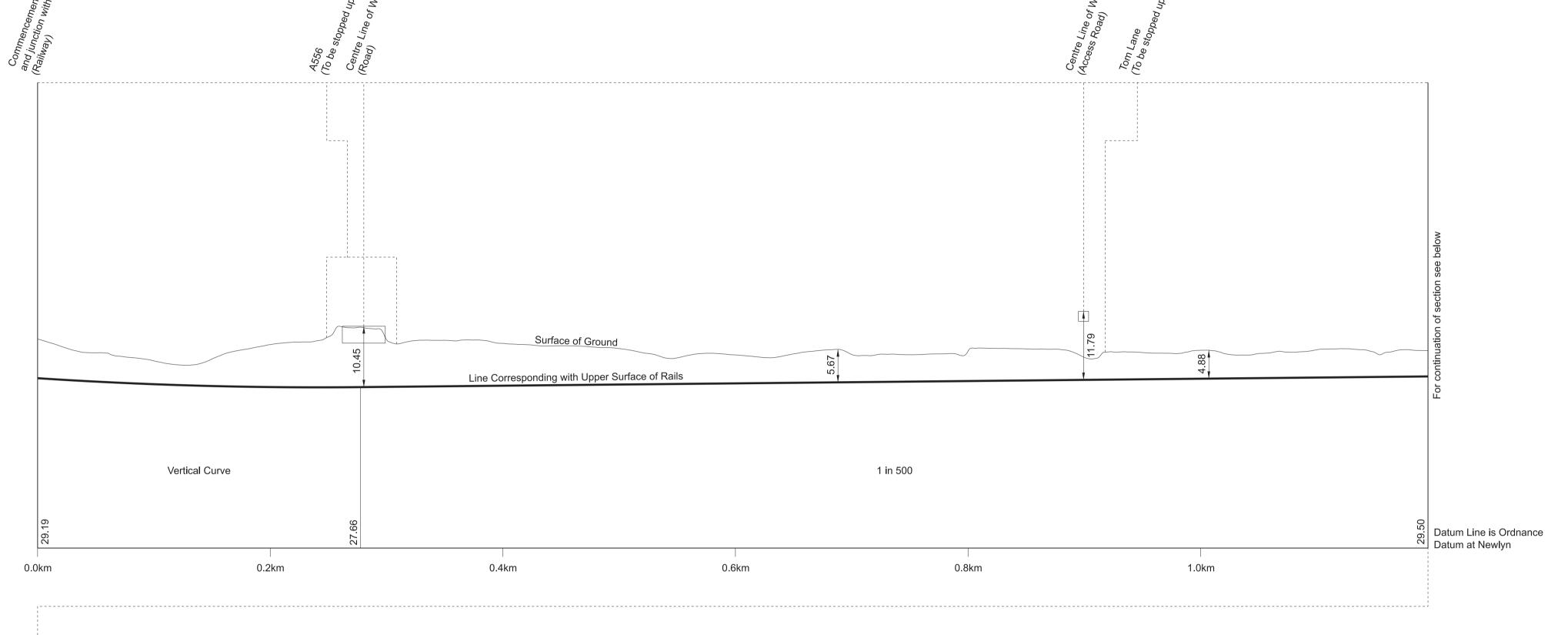
SECTIONS


WORK No. 1/131A FOR PLAN OF WORK SEE SHEET Nos. 1-53 and 1-55



IN PARLIAMENT - SESSION 2021-22

Work No. 1/131A (Railway) Work No. 1/132 (Access Road)





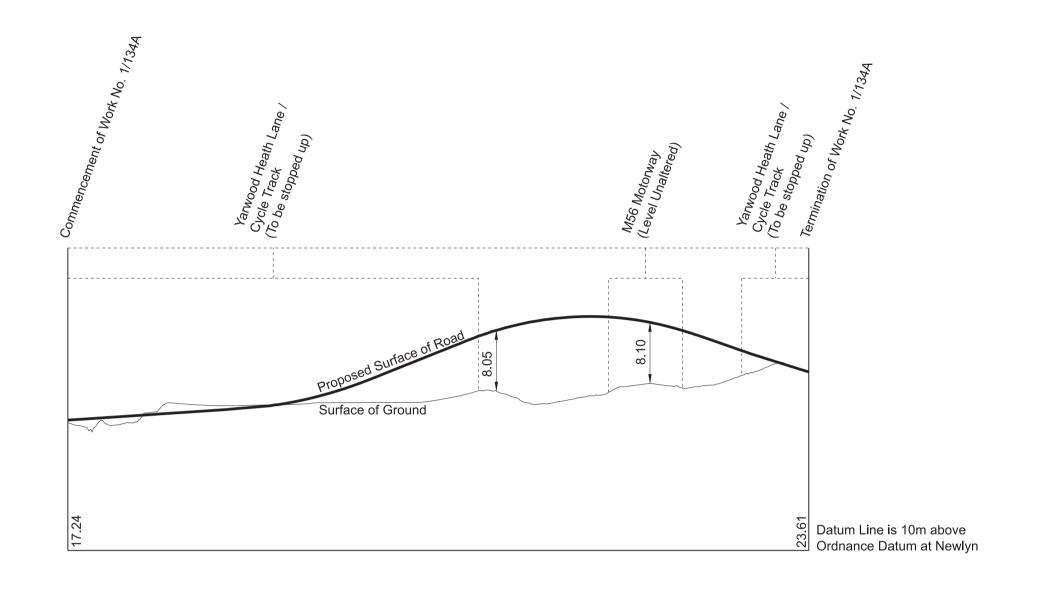
Total length 1.66km

IN PARLIAMENT - SESSION 2021-22


HIGH SPEED RAIL (CREWE - MANCHESTER)

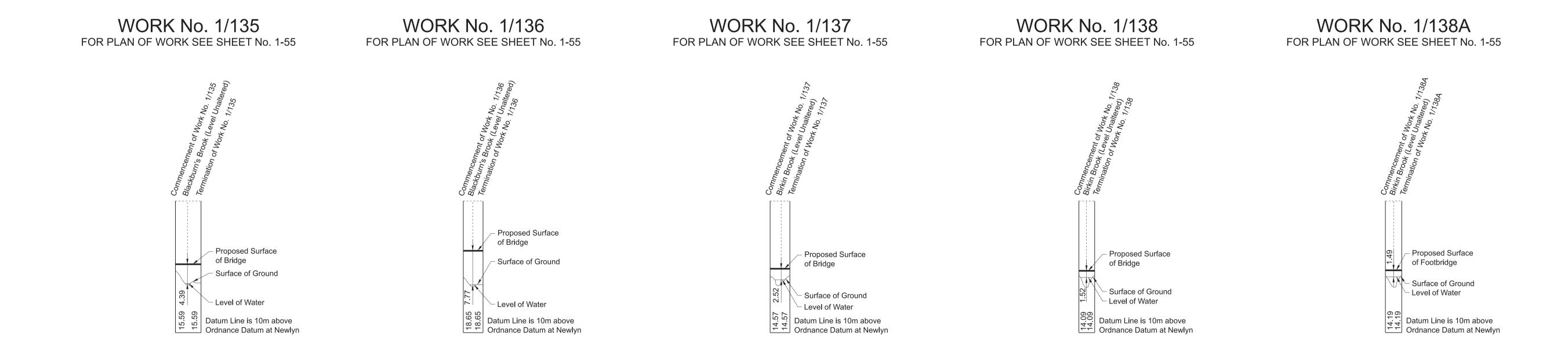
Works Nos. 1/134A, 1/134B (Access Roads)
Works Nos. 1/135, 1/136, 1/137,
1/138 (Temporary Bridges)
Work No. 1/138A (Footbridge)

WORK No. 1/134A FOR PLAN OF WORK SEE SHEET No. 1-53



WORK No. 1/134B FOR PLAN OF WORK SEE SHEET Nos. 1-53 and 1-55





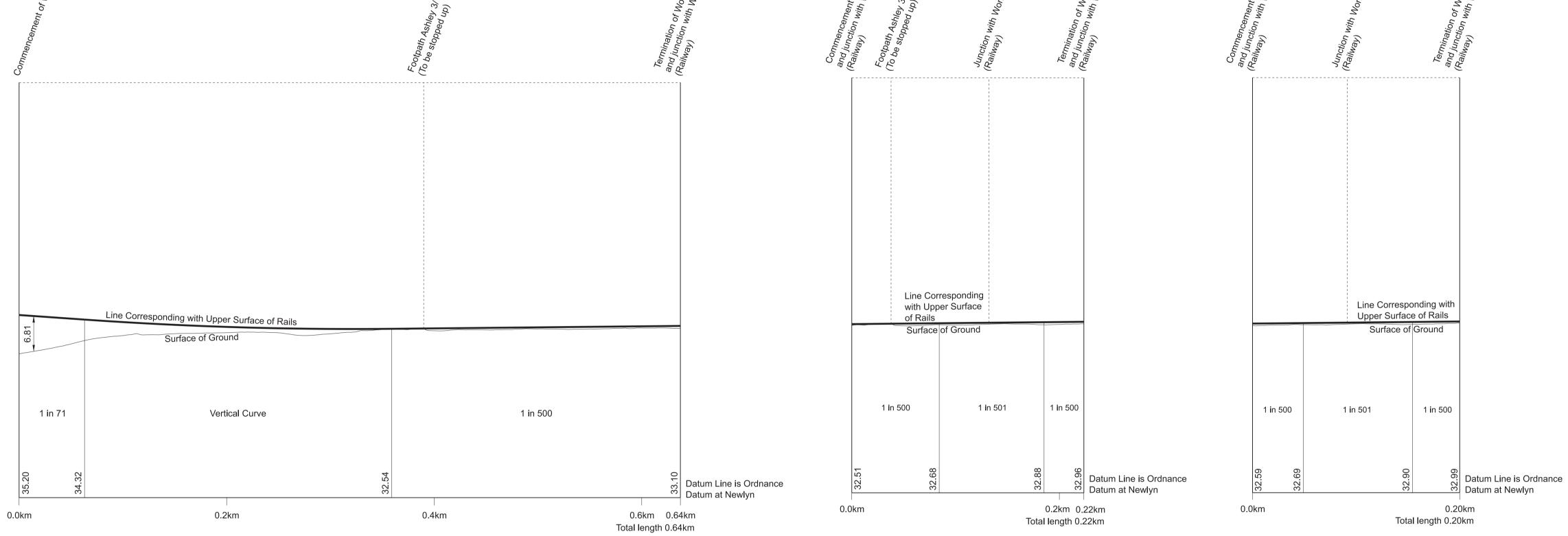
WORK No. 1/140A FOR PLAN OF WORK SEE SHEET No. 1-56

WORK No. 1/140B FOR PLAN OF WORK SEE SHEET No. 1-56

Vertical scale 1:500 at A1 size

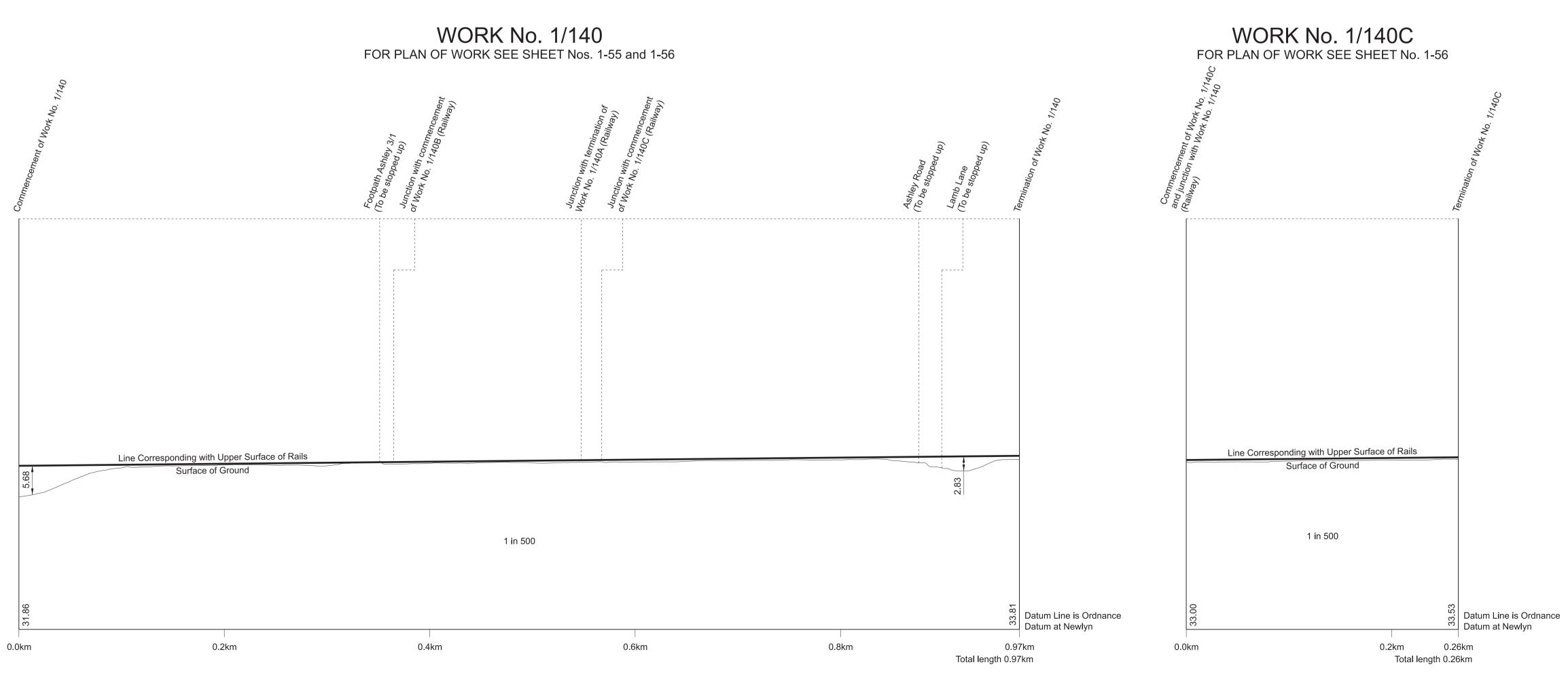
IN PARLIAMENT - SESSION 2021-22 HIGH SPEED RAIL (CREWE - MANCHESTER) Works Nos. 1/139, 1/140, 1/140A, 1/140B, 1/140C (Railways)

SHEET No. 3-86



WORK No. 1/139

FOR PLAN OF WORK SEE SHEET Nos. 1-55 and 1-56



300

Horizontal scale 1:2500 at A1 size

SHEET No. 3-87

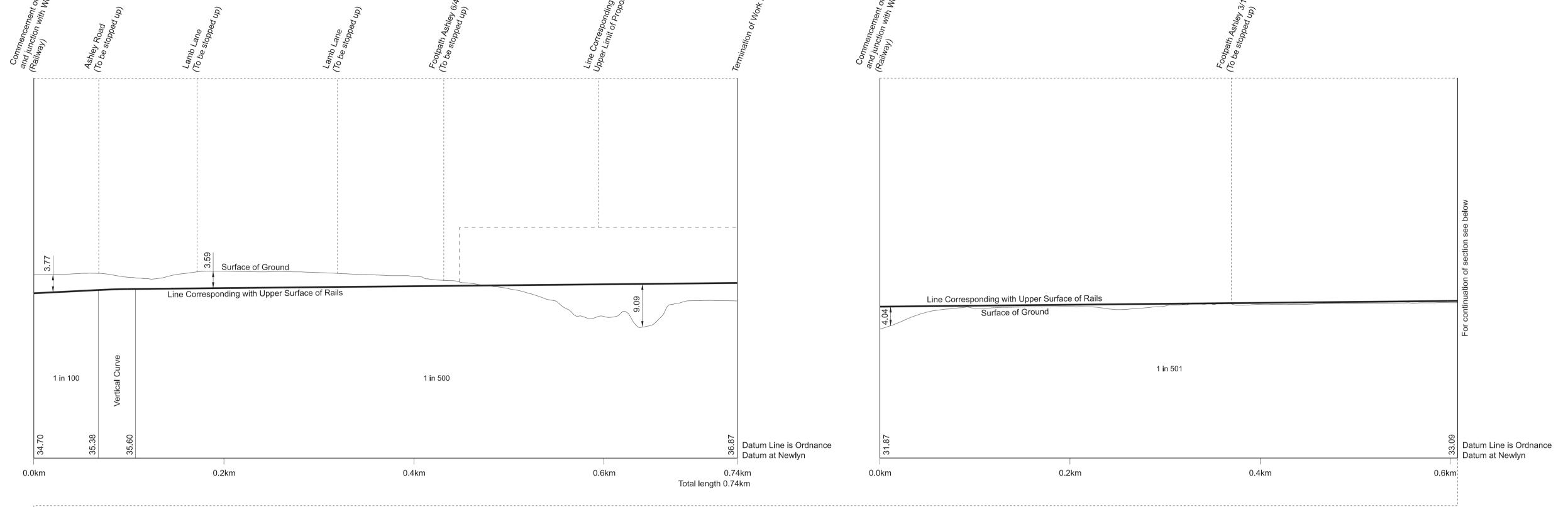
SECTIONS

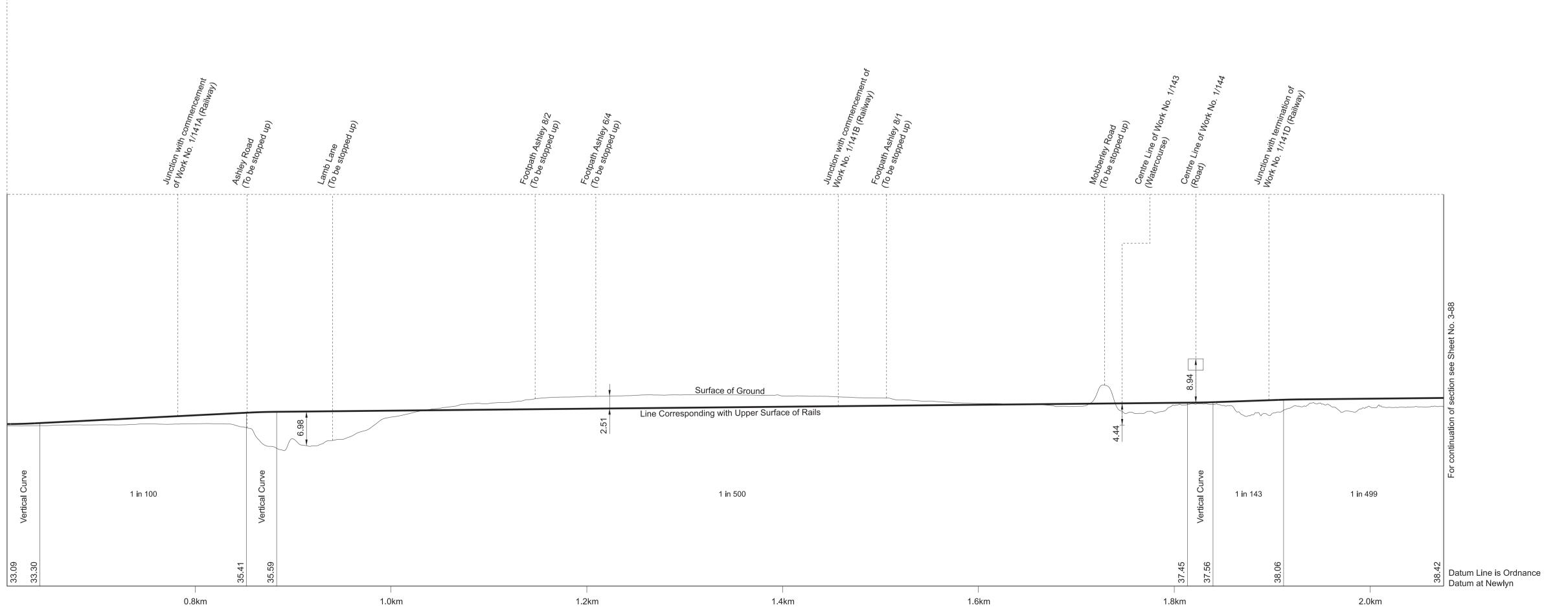
WORK No. 1/141A FOR PLAN OF WORK SEE SHEET No. 1-56 WORK No. 1/141
FOR PLAN OF WORK SEE SHEET Nos. 1-55 and 1-56

IN PARLIAMENT - SESSION 2021-22

HIGH SPEED RAIL
(CREWE - MANCHESTER)

Works Nos. 1/141, 1/141A (Railways)





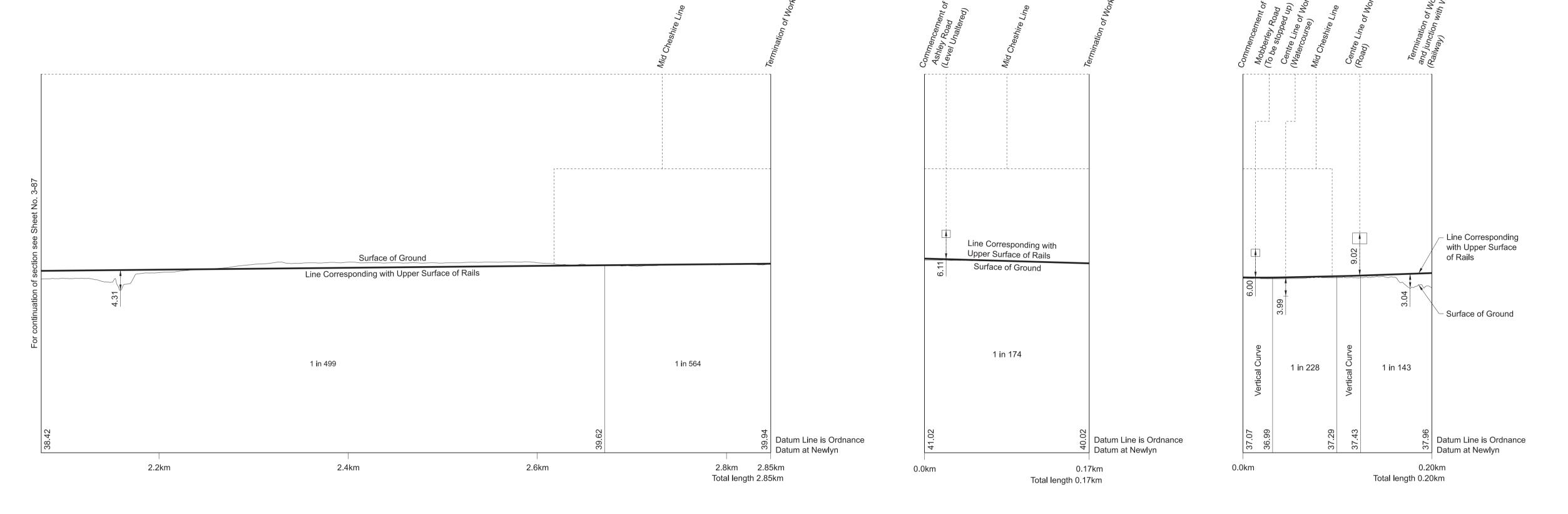
WORK No. 1/141 FOR PLAN OF WORK SEE SHEET No. 1-59 WORK No. 1/141C FOR PLAN OF WORK SEE SHEET No. 1-56

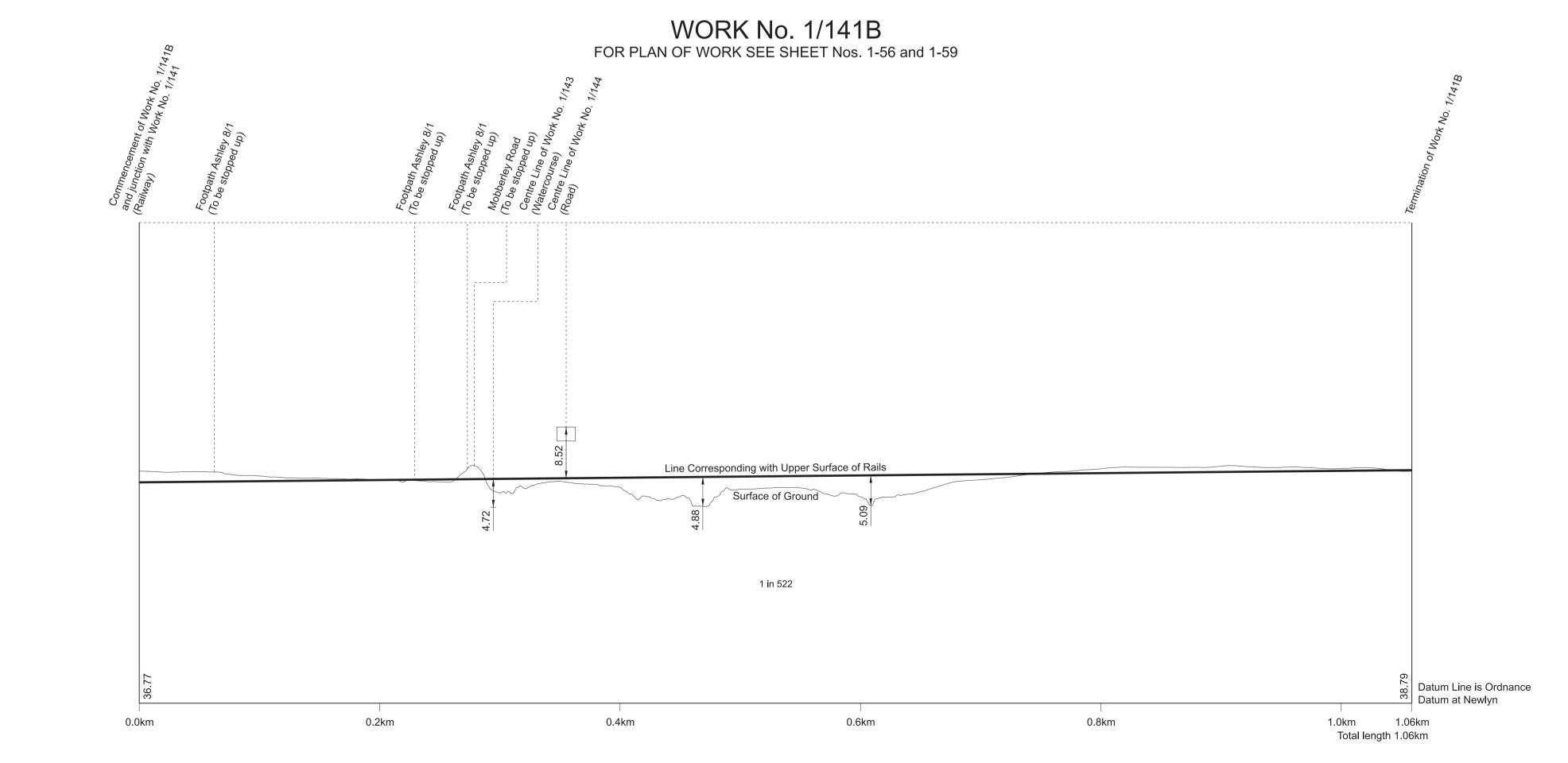
WORK No. 1/141D FOR PLAN OF WORK SEE SHEET No. 1-56 IN PARLIAMENT - SESSION 2021-22

HIGH SPEED RAIL
(CREWE - MANCHESTER)

SHEET No. 3-88

Works Nos. 1/141, 1/141B, 141C, 1/141D (Railways)





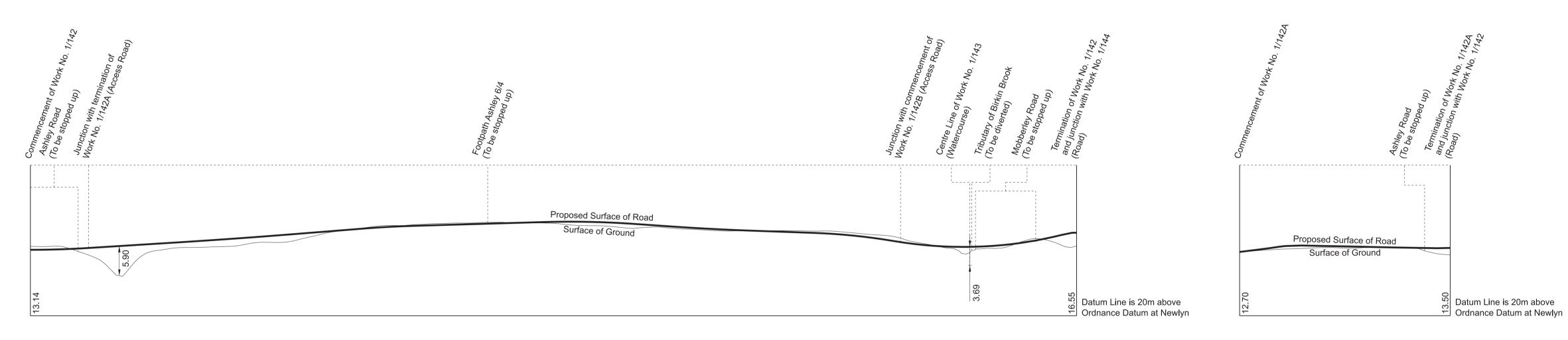
IN PARLIAMENT - SESSION 2021-22

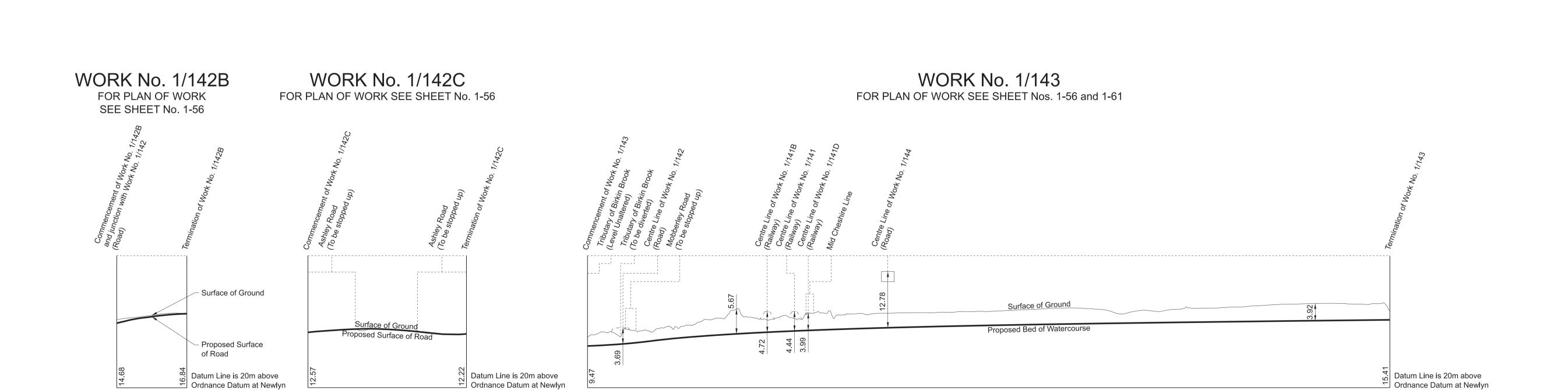
HIGH SPEED RAIL (CREWE - MANCHESTER)

Work No. 1/142 (Road)
Works Nos. 1/142A, 1/142B (Access Roads)
Work No. 1/142C (Temporary Road)
Work No. 1/143 (Watercourse)









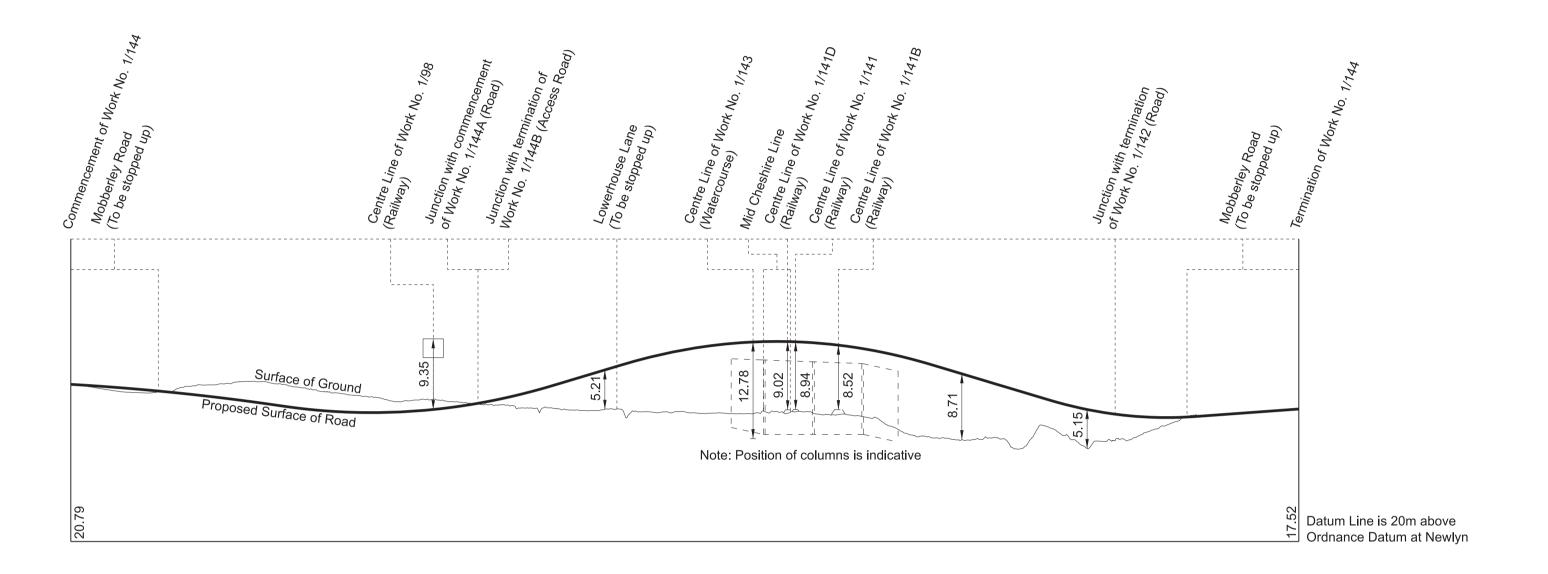
SHEET No. 3-90

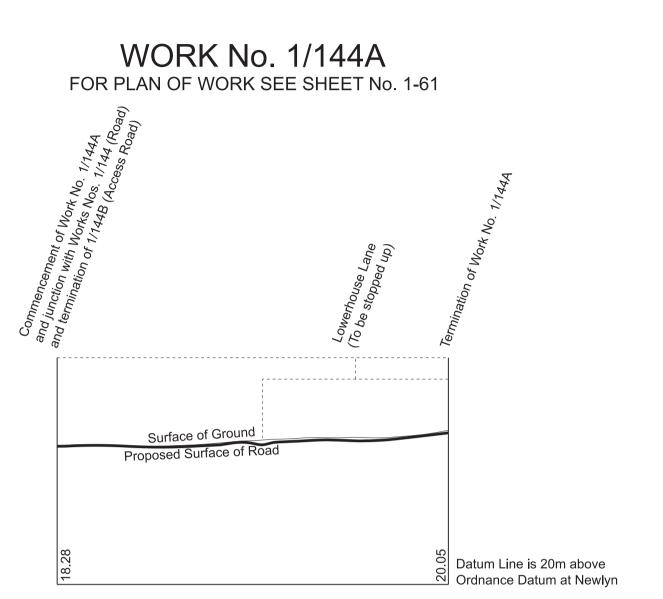
IN PARLIAMENT - SESSION 2021-22

HIGH SPEED RAIL
(CREWE - MANCHESTER)

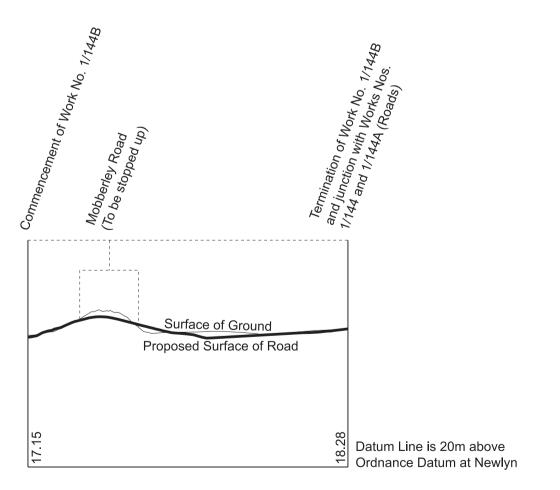
Works Nos. 1/144, 1/144A (Roads)
Works Nos. 1/144B, 1/145 (Access Roads)

WORK No. 1/144
FOR PLAN OF WORK SEE SHEET Nos. 1-56, 1-59 and 1-61





WORK No. 1/144B
FOR PLAN OF WORK SEE SHEET Nos. 1-56 and 1-61



WORK No. 1/145
FOR PLAN OF WORK SEE SHEET No. 1-61

