

Protecting and improving the nation's health

SARS-CoV-2 variant data update, England

Version 3

27 May 2021

This briefing provides an update on previous data located in technical and variant data update briefings and updates up to 26 May 2021

Contents

Surveillance data overview	3
Data on individual variants	3
Spatial variation in risk for variants	31
Sources and acknowledgments	34
Data sources	34
Variant Technical Group	34

Surveillance data overview

This document includes routine data on variants of concern and under investigation. VOC-21APR-02 (B.1.617.2) and VUI-21MAY-02 (C.36.3) are detailed in technical briefing 13.

Data on individual variants

VOC-20DEC-01 (B.1.1.7)

This variant was designated VUI 202012/01 (B.1.1.7) on detection and on review redesignated as VOC-20DEC-01 (202012/01, B.1.1.7) on 18 December 2020.

International epidemiology

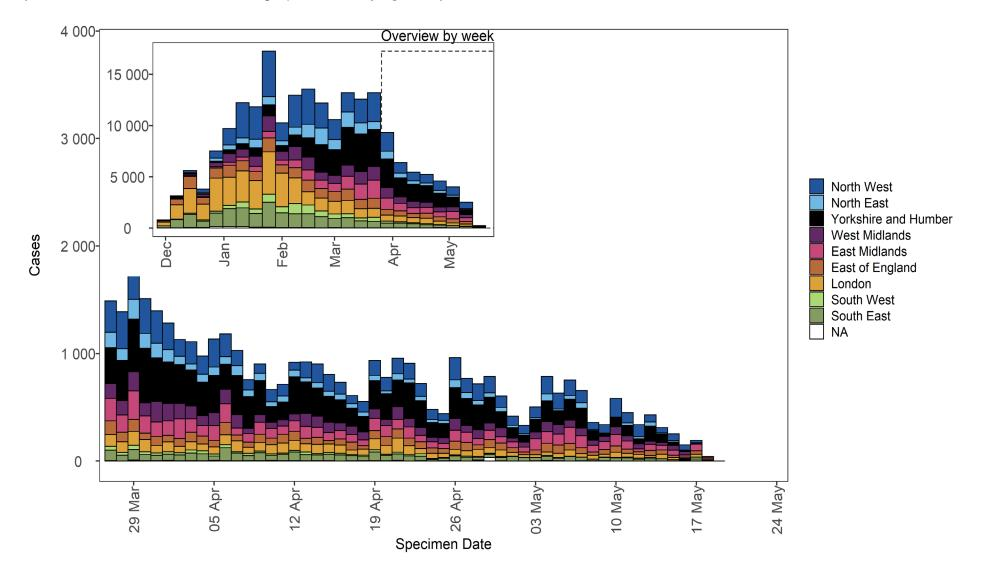
As of 26 May 2021, 482,407 sequences of VOC-20DEC-01, excluding UK, are listed from 133 countries or territories on Global Initiative on Sharing All Influenza Data (GISAID).

Epidemiology

Table 1. Number of confirmed and probable cases of VOC-20DEC-01 (B.1.1.7) by region as of 25 May 2021

Region	Case number	Case proportion	Cases that have travelled	Proportion of travellers among cases
East Midlands	15,190	7.2%	0	0%
East of England	19,053	9.0%	0	0%
London	38,249	18.2%	0	0%
North East	14,131	6.7%	0	0%
North West	40,607	19.3%	0	0%
South East	23,312	11.1%	0	0%
South West	7,653	3.6%	0	0%
West Midlands	17,653	8.4%	0	0%
Yorkshire and Humber	33,571	15.9%	0	0%
Unknown region	1,243	0.6%		N/A

Figure 1. Confirmed and probable VOC-20DEC-01 (B.1.1.7) cases by specimen date as of 25 May 2021 (Find accessible data used in this graph in underlying data.)



4

VOC-21FEB-02 (B.1.1.7 cluster with E484K)

Through routine scanning of variation in VOC-20DEC-01 (B.1.1.7) a small number of B.1.1.7 sequences had acquired the spike protein mutation E484K. Information suggested more than one independent acquisition event. One cluster was predominant with evidence of community transmission and was designated variant under investigation on detection and on review redesignated as variant of concern VOC-21FEB-02 (VOC202102/02, B.1.1.7 cluster with E484K) on 5 February 2021.

International epidemiology

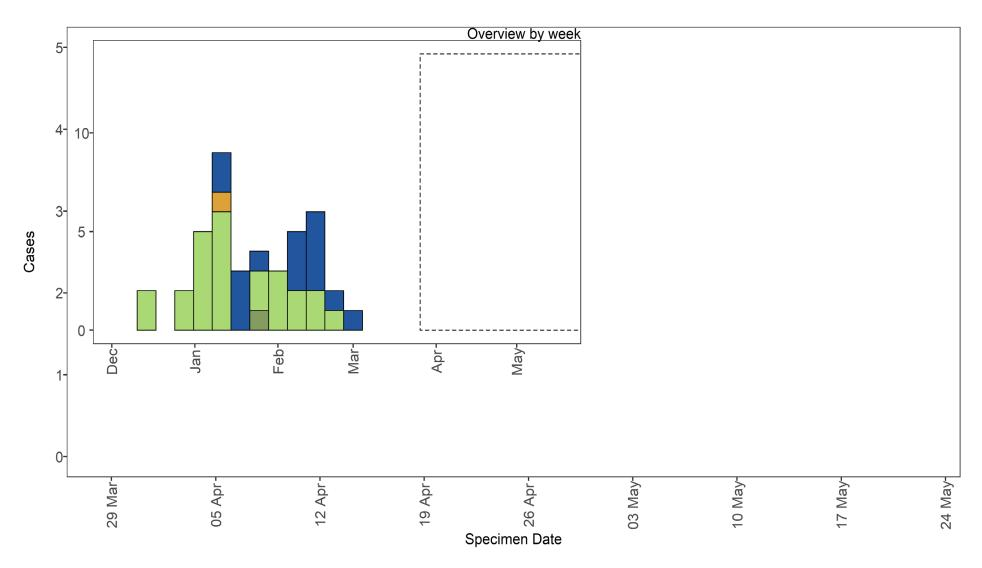
As of 26 May 2021, 9 sequences from the Netherlands and 7 sequences from Germany have been identified on GISAID.

Epidemiology

Table 2. Number of confirmed and probable VOC-21FEB-02 (B.1.1.7 cluster with E484K) cases, by region of residence as of 25 May 2021

Region	Case number	Case proportion	Cases that have travelled	Proportion of travellers among cases
East Midlands	0	0.0%	0	N/A
East of England	0	0.0%	0	N/A
London	1	2.3%	0	0%
North East	0	0.0%	0	N/A
North West	15	34.9%	0	0%
South East	1	2.3%	0	0%
South West	26	60.5%	0	0%
West Midlands	0	0.0%	0	N/A
Yorkshire and Humber	0	0.0%	0	N/A





VOC-20DEC-02 (B.1.351)

B.1.351 was initially detected in South Africa. This variant was designated variant under investigation on detection and on review re-designated as VOC-20DEC-02 (B.1.351) on 24 December 2020.

International epidemiology

GISAID includes data on sequences available internationally. As of the 26 May 2021, 18,141 sequences of VOC-20DEC-02, excluding UK, are listed from 92 countries or territories.

Epidemiology

Table 3. Confirmed and probable cases of VOC-20DEC-02 (B.1.351) by region as of 25 May 2021

Region	Case number	Case proportion	Cases that have travelled	Proportion of travellers among cases
East Midlands	46	5.5%	28	60.9%
East of England	82	9.9%	44	53.7%
London	381	45.8%	169	44.4%
North East	13	1.6%	6	46.2%
North West	79	9.5%	30	38%
South East	104	12.5%	64	61.5%
South West	30	3.6%	17	56.7%
West Midlands	64	7.7%	26	40.6%
Yorkshire and Humber	31	3.7%	19	61.3%
Unknown region	1	0.1%		N/A

Figure 3. Confirmed and probable VOC-20DEC-02 (B.1.351) cases by specimen date as of 25 May 2021 (Find accessible data used in this graph in underlying data.)

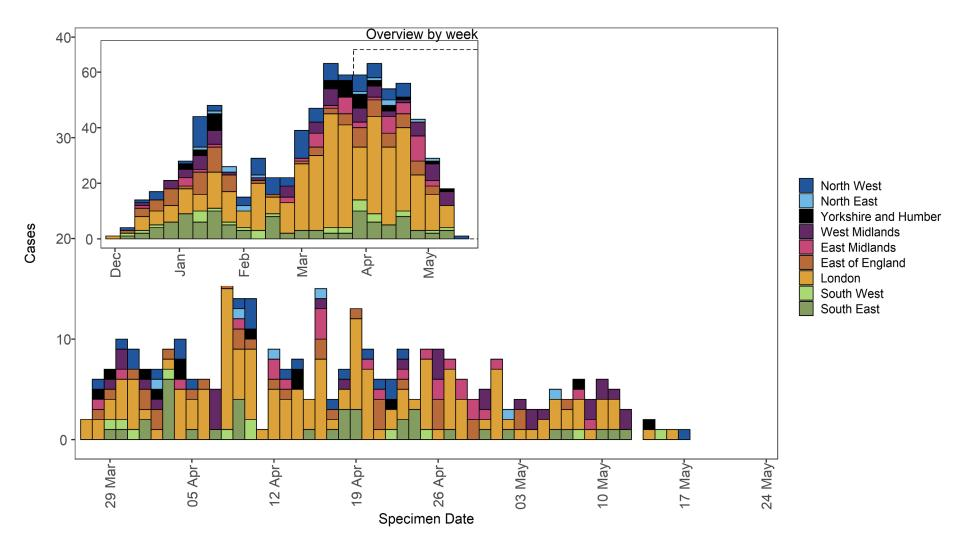
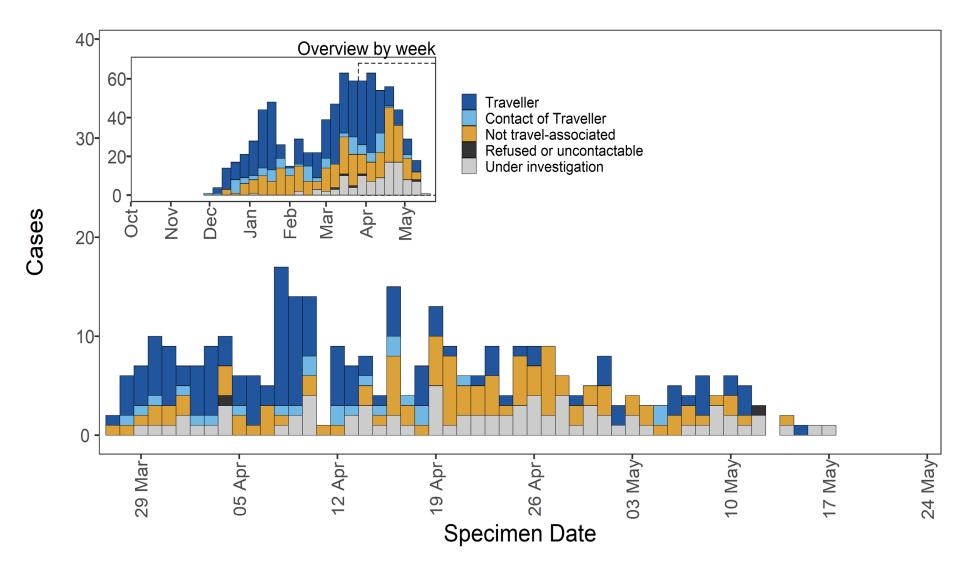


Figure 4. Travel data for confirmed and probable VOC-20DEC-02 (B.1.351) cases by specimen date as of 25 May 2021 Larger plot includes last 60 days only. (Find accessible data used in this graph in <u>underlying data</u>.)



VOC-21JAN-02 (P.1)

First identified in Japan amongst travellers from Brazil, the P.1 lineage is a descendant of B.1.1.28. This variant was designated variant under investigation on detection and on review re-designated as VOC-21JAN-02 (P.1) on 13 January 2021.

International epidemiology

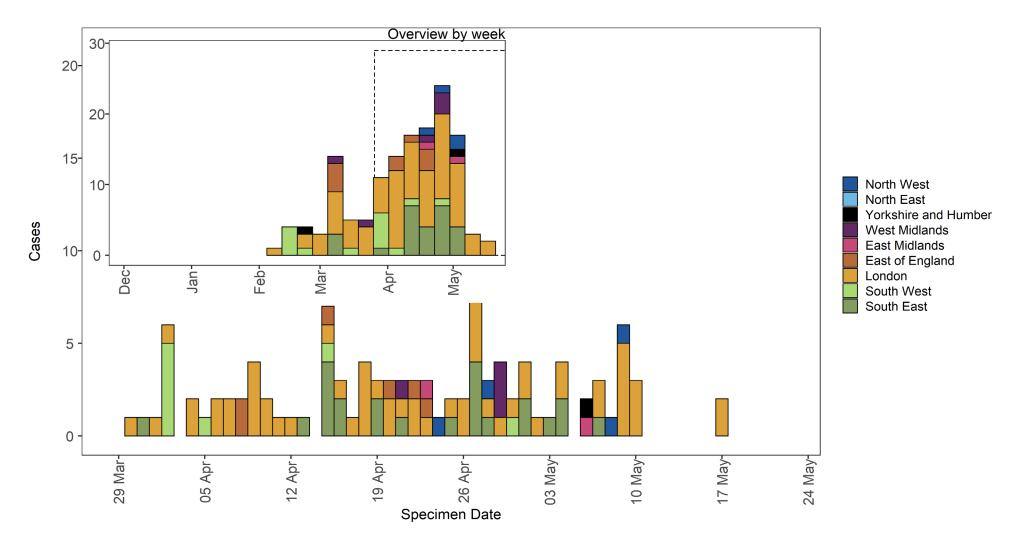
GISAID includes data on sequences available internationally. As of 26 May 2021, 3005 sequences of VOC-21JAN-02 are listed from 36 countries excluding the UK.

Epidemiology

Table 4. Number of confirmed and probable cases VOC-21JAN-02 (P.1), by region of residence as of 25 May 2021

Region	Case number	Case proportion	Cases that have travelled	Proportion of travellers among cases
East Midlands	3	2.1%	2	66.7%
East of England	10	6.9%	6	60%
London	79	54.5%	35	44.3%
North West	4	2.8%	2	50%
South East	27	18.6%	8	29.6%
South West	14	9.7%	6	42.9%
West Midlands	6	4.1%	1	16.7%
Yorkshire and Humber	2	1.4%	1	50%

Figure 5. Confirmed and probable VOC-21JAN-02 (P.1) cases by specimen date as of 25 May 2021 (Find accessible data used in this graph in underlying data.)



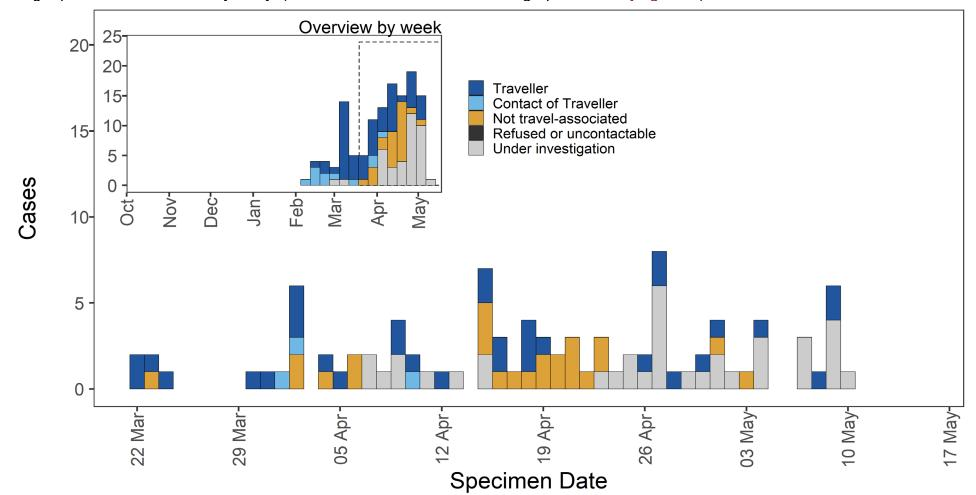


Figure 6. Travel data for confirmed and probable VOC-21JAN-02 (P.1) cases by specimen date as of 18 May 2021 Larger plot includes last 60 days only. (Find accessible data used in this graph in underlying data.)

VUI-21JAN-01 (P2)

First identified in Brazil, the P.2 lineage is a descendant of B.1.1.28. This variant was designated VUI-21JAN-01 (P.2) on 13 January 2021. It was first sequenced in the UK in November 2020.

International epidemiology

GISAID includes data on sequences available internationally. As of 26 May 2021, 21,914 sequences (excluding UK) of VUI-21JAN-01 from 50 countries.

Epidemiology

Table 5. Number of confirmed and probable cases VUI-21JAN-01 (P.2), by region of residence as of 25 May 2021

Region	Case number	Case proportion	Cases that have travelled	Proportion of travellers among cases
East Midlands	1	1.9%	0	0%
East of England	2	3.7%	1	50%
London	14	25.9%	6	42.9%
North East	0	0.0%	0	N/A
North West	12	22.2%	0	0%
South East	6	11.1%	0	0%
South West	7	13.0%	0	0%
West Midlands	1	1.9%	0	0%
Yorkshire and Humber	11	20.4%	0	0%

Figure 7. Confirmed and probable VUI-21JAN-01 (P.2) cases by specimen date, as of 25 May 2021 (Find accessible data used in this graph in underlying data.)

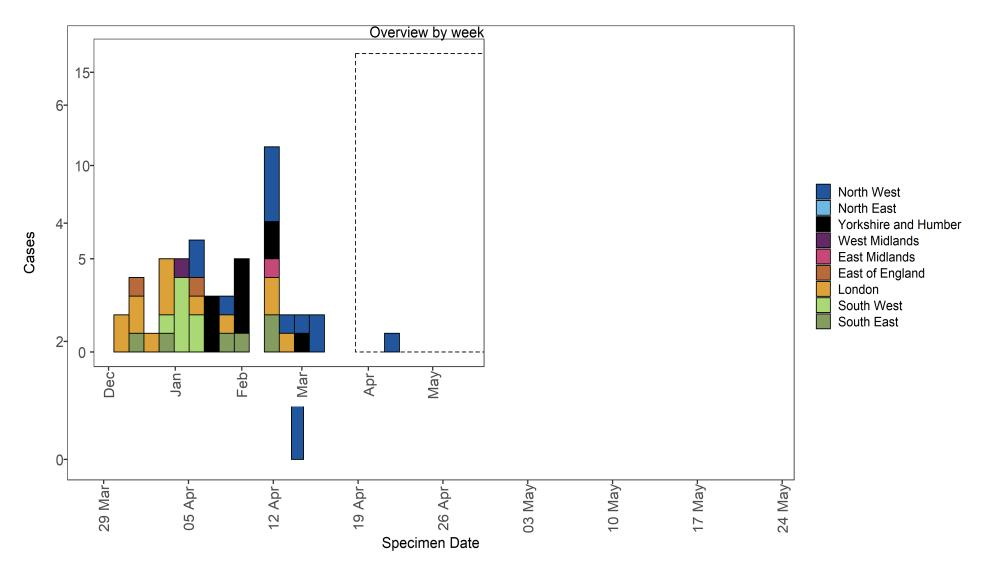
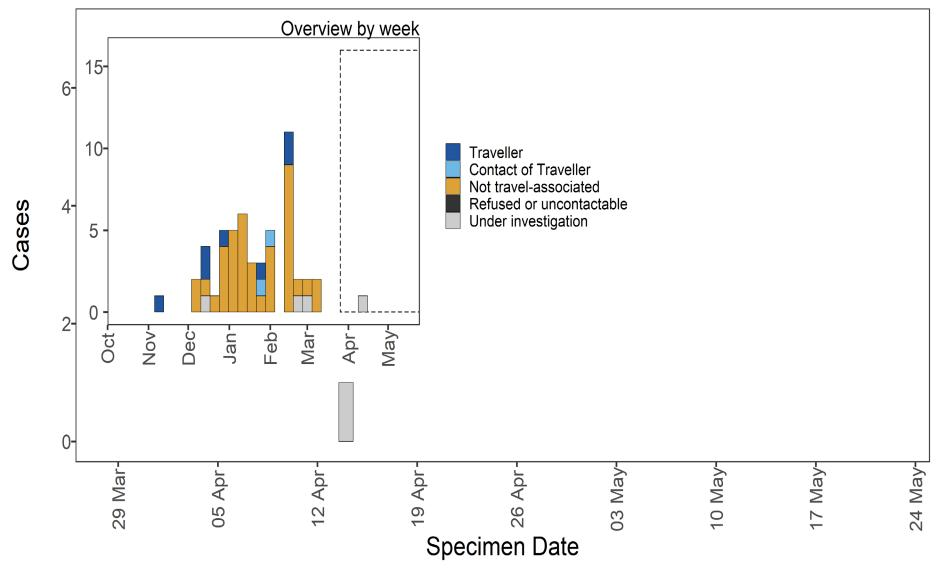


Figure 8. Travel data for confirmed and probable VUI-21JAN-01 (P.2) cases by specimen date as of 25 May 2021 Larger plot includes last 60 days only. (Find accessible data used in this graph in underlying data.)



VUI-21FEB-01 (A.23.1 with E484K)

This variant was first identified in Liverpool, UK, derived from a lineage first identified in Uganda without E484K. The variant was designated VUI-21FEB-01 (A.23.1 with E484K) on 5 February 2021. It was first detected in the UK in December 2020.

International epidemiology

GISAID includes data on sequences available internationally. As of 26 May 2021, 4 sequences are listed of VUI-21FEB-01 (A.23.1 with E484K) (excluding UK) from Netherlands (1), India (2) and Israel (1).

Epidemiology

Table 6. Number of confirmed and probable VUI-21FEB-01 (A.23.1 with E484K) cases, by region of residence as of 25 May 2021

Region	Case number	Case proportion	Cases that have travelled	Proportion of travellers among cases
East Midlands	0	0.0%	0	N/A
East of England	0	0.0%	0	N/A
London	0	0.0%	0	N/A
North East	0	0.0%	0	N/A
North West	76	96.2%	0	0%
South East	0	0.0%	0	N/A
South West	0	0.0%	0	N/A
West Midlands	1	1.3%	0	0%
Yorkshire and Humber	0	0.0%	0	N/A
Unknown region	2	2.5%		N/A

Figure 9. Confirmed and probable VUI-21FEB-01 (A.23.1 with E484K) cases by specimen date as of 25 May 2021 Larger plot includes last 60 days only. (Find accessible data used in this graph in underlying data.)

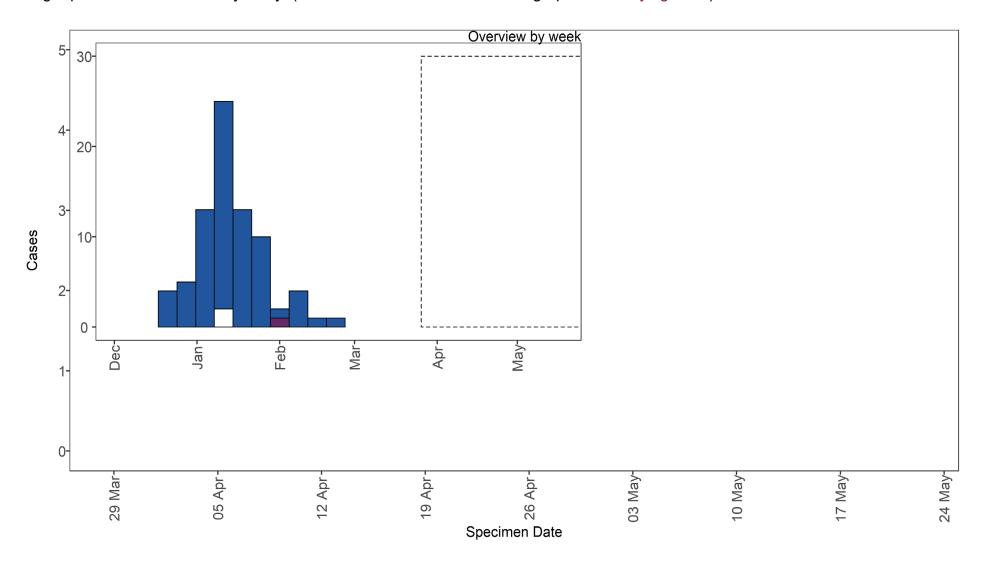
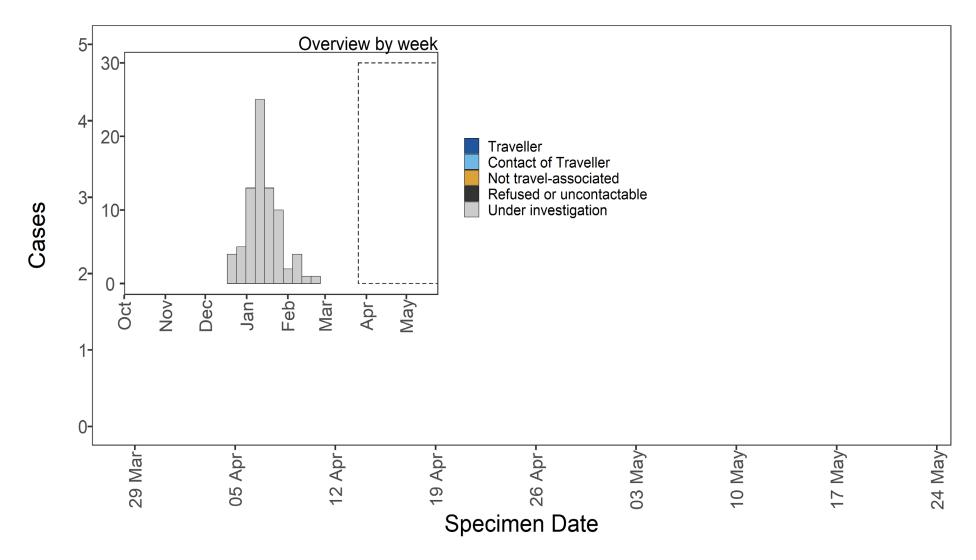


Figure 10. Travel data for confirmed and probable VUI-21FEB-01 (A.23.1 with E484K) cases by specimen date as of 25 May 2021 Larger plot includes last 60 days only. (Find accessible data used in this graph in underlying data.)



VUI-21FEB-03 (B.1.525)

First identified as a geographically dispersed cluster in UK on the 2 February 2021. This variant was designated VUI-21FEB-03 (B.1.525) on 12 February 2021. The earliest sample date for VUI-21FEB-03 (B.1.525) in England was 15 December 2020.

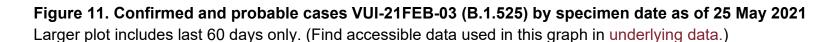
International epidemiology

GISAID includes data on sequences available internationally. As of 26 May 2021, 4,818 sequences of VUI-21FEB-03 are listed, from 60 countries or territories excluding UK.

Epidemiology

Table 7. Number of confirmed and probable cases VUI-21FEB-03 (B.1.525) by region of residence as of 25 May 2021

Region	Case number	Case proportion	Cases that have travelled	Proportion of travellers among cases
East Midlands	10	2.3%	5	50%
East of England	31	7.2%	24	77.4%
London	154	35.8%	91	59.1%
North East	3	0.7%	3	100%
North West	78	18.1%	19	24.4%
South East	79	18.4%	27	34.2%
South West	18	4.2%	6	33.3%
West Midlands	35	8.1%	13	37.1%
Yorkshire and Humber	20	4.7%	9	45%
Unknown region	2	0.5%	1	50%



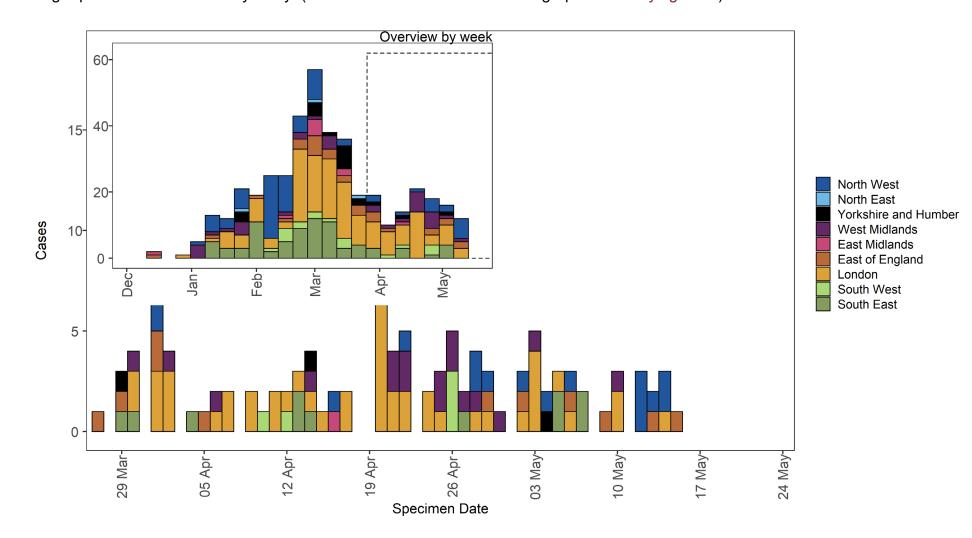
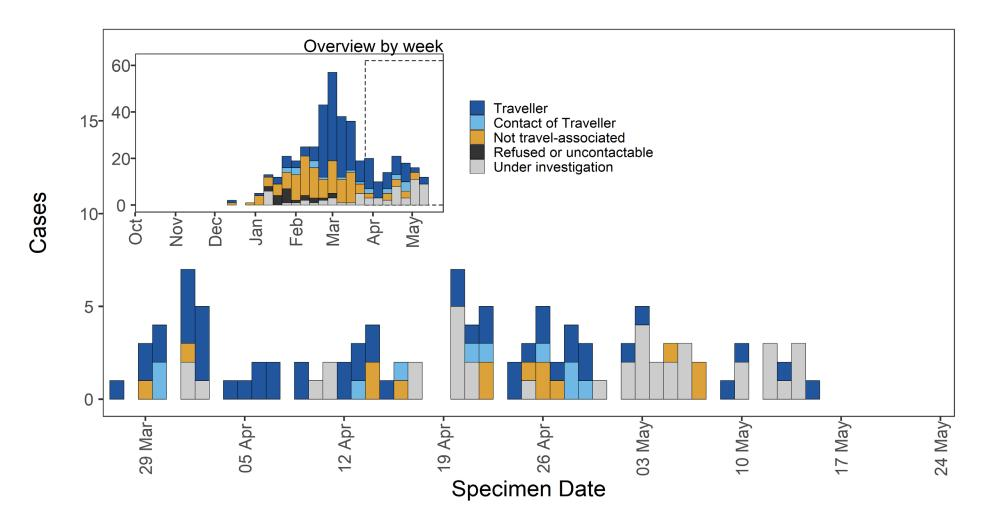


Figure 12. Travel data for confirmed and probable VUI-21FEB-03 (B.1.525) cases by specimen date as of 25 May 2021 Larger plot includes last 60 days only. (Find accessible data used in this graph in <u>underlying data</u>.)



VUI-21FEB-04 (B.1.1.318)

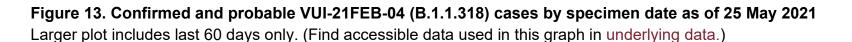
The VUI-21FEB-04 is lineage B.1.1.318 and was identified in England in mid-February 2021 through routine horizon scanning for the development of new clusters of genomes containing E484K. This analysis identified an initial cluster of 6 cases containing E484K and other spike mutations, designated VUI-21FEB-04 (B.1.1.318) on 23 February 2021.

International epidemiology

GISAID includes data on sequences available internationally. As of 26 May 2021, 114 international VUI-21FEB-04 sequences, excluding UK. (Bangladesh, 1, Cameroon, 2, Canada, 25, Denmark, 1, France, 5, Germany, 11, Ghana, 1, India, 2, Italy, 11, Nigeria, 10, Sweden, 4, Switzerland, 14, USA, 27).

Table 8. Number of confirmed and probable VUI-21FEB-04 (B.1.1.318) cases, by region of residence as of 25 May 2021

Region	Case number	Case proportion	Cases that have travelled	Proportion of travellers among cases
East Midlands	11	4.8%	4	36.4%
East of England	26	11.4%	14	53.8%
London	84	36.8%	35	41.7%
North East	1	0.4%	1	100%
North West	46	20.2%	10	21.7%
South East	41	18.0%	14	34.1%
South West	1	0.4%	1	100%
West Midlands	7	3.1%	4	57.1%
Yorkshire and Humber	11	4.8%	1	9.1%



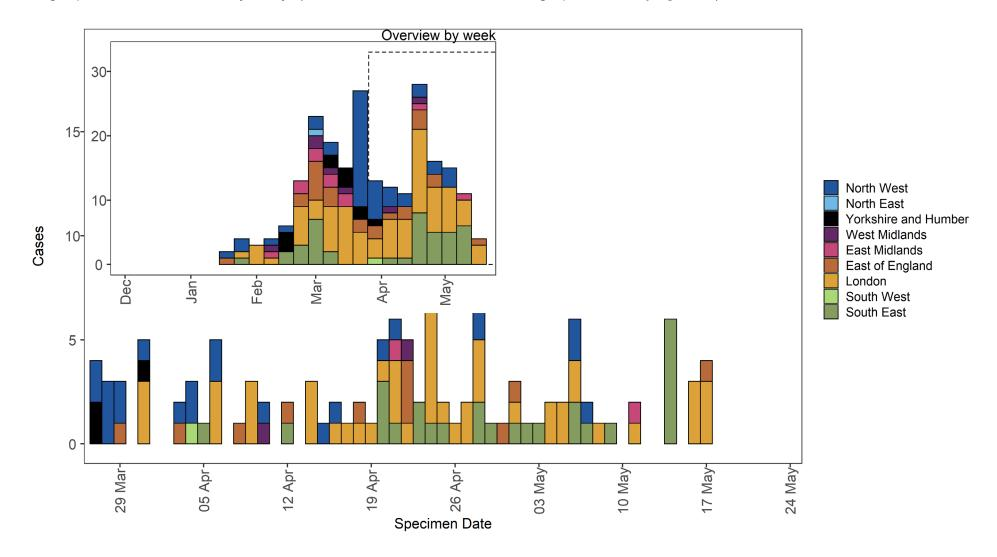
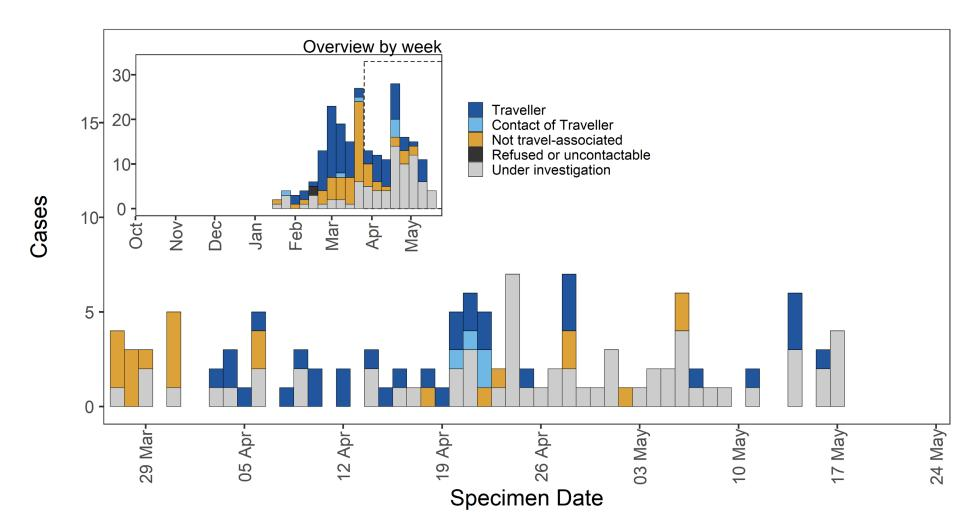


Figure 14. Travel data for confirmed and probable VUI-21FEB-04 (B.1.1.318) cases by specimen date as of 25 May 2021 Larger plot includes last 60 days only. (Find accessible data used in this graph in <u>underlying data</u>.)



VUI-21MAR-02 (P.3)

The VUI-21MAR-02 (P.3) was identified on 9 March 2021 in a report of 33 genomes from the Philippines with 13 lineage defining mutations. This variant shares important mutations with Variants of Concern including E484K, N501Y and P681H. Based on genomic profile, PHE has designated VUI-21MAR-02 (P.3) on 11 March 2021. This variant arises from B.1.1.28, the same parent lineage that gave rise to P.1 and P.2 in Brazil. Phylogenetic analysis of P.3 shows diversity indicating circulation prior to detection.

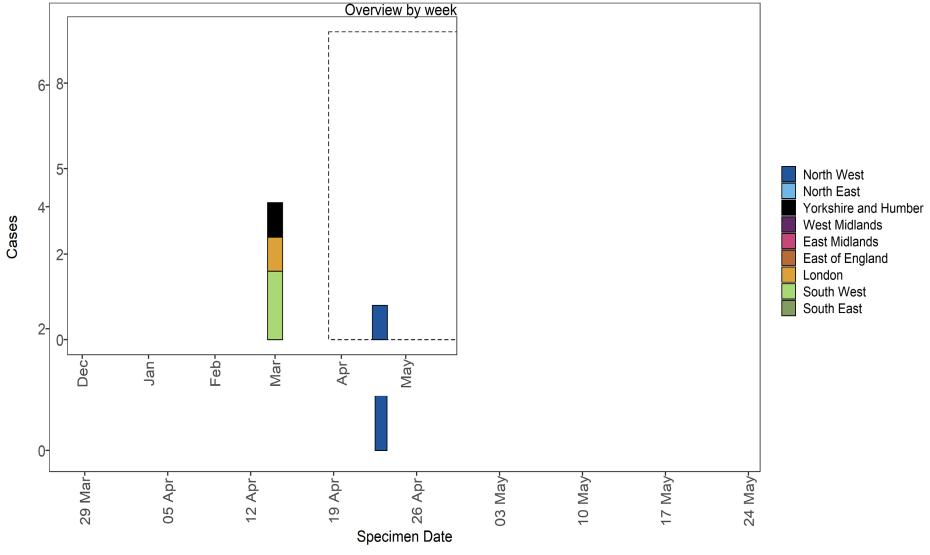
International epidemiology

GISAID includes data on sequences available internationally. As of 26 May 2021, 223 sequences are listed internationally of VUI-21MAR-02 excluding UK. (Australia, 3, China, 1, Germany, 8, Hong Kong, 8, Japan, 4, Netherlands, 6, New Zealand, 3, Norway, 2, Philippines, 179, Singapore, 1, South Korea, 1, USA, 7).

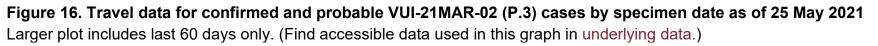
Table 9. Number of confirmed and probable VUI-21MAR-02 (P.3) cases, by region of
residence as of 25 May 2021

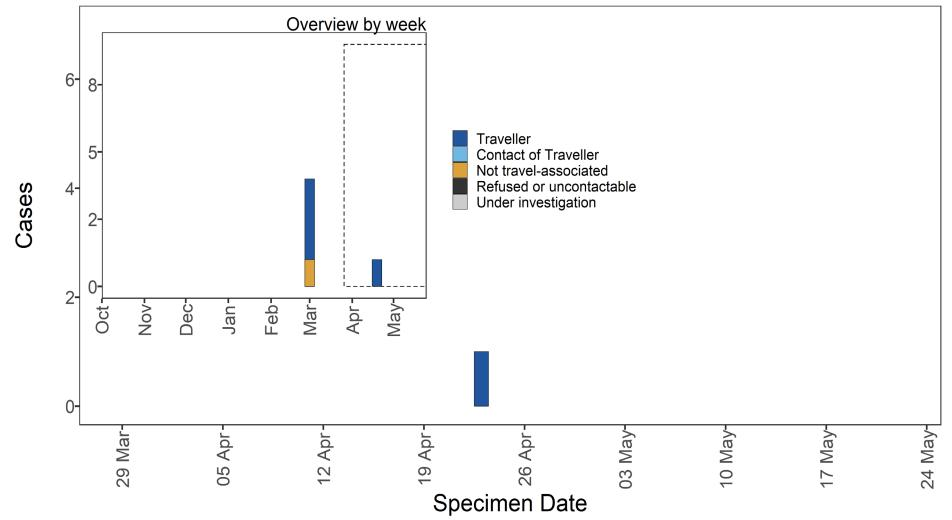
Region	Case number	Case proportion	Cases that have travelled	Proportion of travellers among cases
East Midlands	0	0.0%	0	N/A
East of England	1	16.7%	1	100%
London	1	16.7%	0	0%
North East	0	0.0%	0	N/A
North West	1	16.7%	1	100%
South East	0	0.0%	0	N/A
South West	2	33.3%	2	100%
West Midlands	0	0.0%	0	N/A
Yorkshire and Humber	1	16.7%	1	100%

Figure 15. Confirmed and probable VUI-21MAR-02 (P.3) cases by specimen date as of 25 May 2021 Larger plot includes last 60 days only. (Find accessible data used in this graph in <u>underlying data</u>.)



26





VUI-21MAY-01 (AV.1)

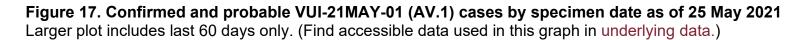
A variant first detected in UK sequences was designated under investigation on 14 May 2021 as VUI-21MAY-01 (AV.1) on the basis of the mutation profile and apparent localised cluster in Yorkshire and Humber region.

International surveillance

GISAID includes data on sequences available internationally excluding the UK. As of 26 May 2021, 5 sequences of VUI-21MAY-01 (AV.1) from France have been identified on GISAID.

Table 10. Number of confirmed and probable VUI-21MAY-01 (AV.1) cases, by region of residence as of 25 May 2021

Region	Case number	Case proportion	Cases that have travelled	Proportion of travellers among cases
East Midlands	5	5.6%	0	0%
East of England	10	11.1%	0	0%
London	1	1.1%	0	0%
North East	0	0.0%	0	N/A
North West	5	5.6%	0	0%
South East	0	0.0%	0	N/A
South West	0	0.0%	0	N/A
West Midlands	4	4.4%	0	0%
Yorkshire and Humber	65	72.2%	1	1.5%



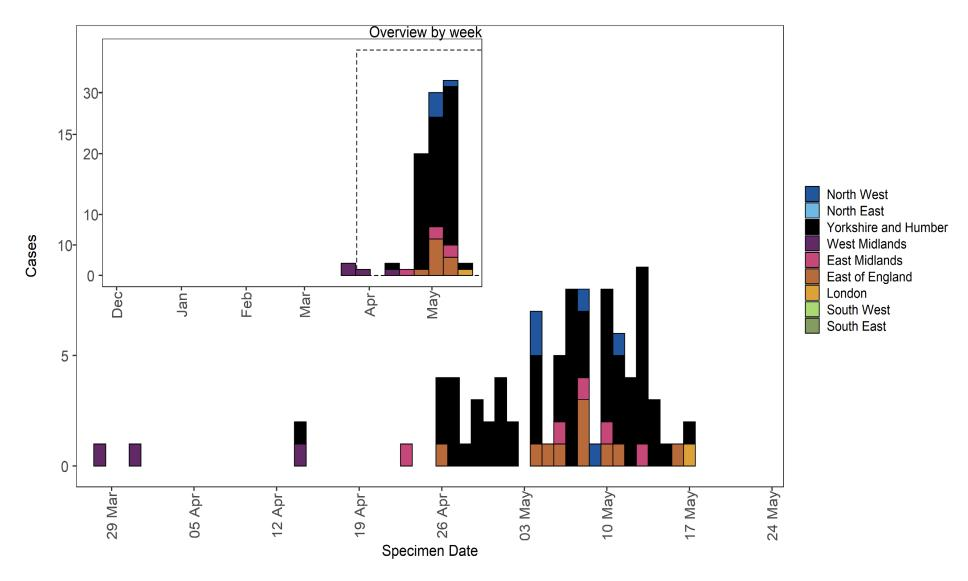
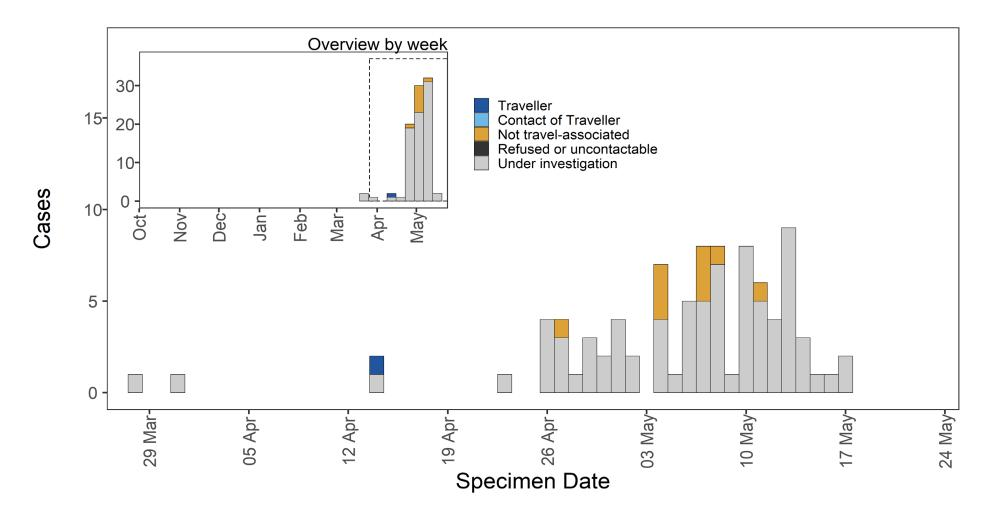


Figure 18. Travel data for confirmed and probable VUI-21MAY-01 (AV.1) cases by specimen date as of 25 May 2021 Larger plot includes last 60 days only. (Find accessible data used in this graph in underlying data.)



Spatial variation in risk for variants

Spatial variation in risk

The spatial risk surface is estimated by comparing the smoothed intensity of cases (variants of concern) and controls (PCR positive, non-variants of concern) across a defined geographical area to produce an intensity (or risk) ratio. If the ratio is approximately 1, this suggests that the risk of infection is unrelated to spatial location. Evidence of spatial variation in risk occurs where the intensities differ. Ratio values greater than 1 indicate an increased risk and values less than 1 indicate lower risk. Figure 15 highlights areas of significantly increased risks for variants of concern, areas of significantly increased risk were identified for all variants of concern. Supplementary data is not available for this figure. Figure 16 highlights areas of significantly increased risk were identified for multiple variants under investigation, areas of significantly increased risk were identified for multiple variants under investigation.

Figure 19. Spatial variation in risk for VOC data from 1 October 2020, as of 25 May 2021, excluding cases that have travelled

(Supplementary data is not available for this figure.)

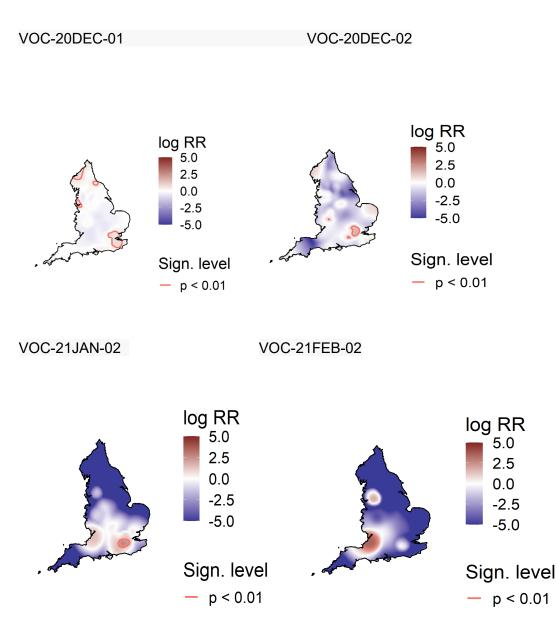
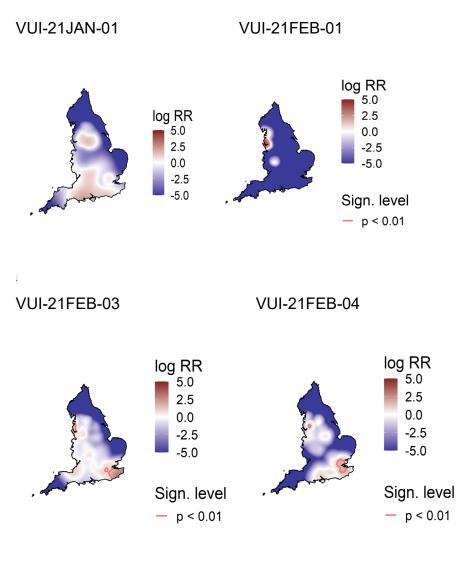
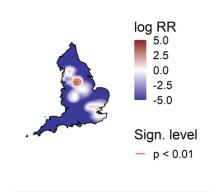


Figure 20. Spatial variation in risk for VUI data from 1 October 2020, as of 25 May 2021, excluding cases that have travelled

(Supplementary data is not available for this figure.)



VUI-21MAY-01



Sources and acknowledgments

Data sources

Data used in this investigation is derived from the COG-UK dataset, the PHE Second Generation Surveillance System (SGSS), NHS Test and Trace, the Secondary Uses Service (SUS) dataset and Emergency Care Data Set (ECDS). Data on international cases are derived from reports in GISAID, the media and information received via the International Health Regulations National Focal Point (IHRNFP) and Early Warning and Response System (EWRS).

Repository of human and machine-readable genomic case definitions

A repository containing the up-to-date genomic definitions for all VOC and VUI as curated by Public Health England was created 5 March 2021. The repository can be accessed on GitHub. They are provided in order to facilitate standardised VOC and VUI calling across sequencing sites and bioinformatics pipelines and are the same definitions used internally at Public Health England. Definition files are provided in YAML format so are compatible with a range of computational platforms. The repository will be regularly updated. The genomic and biological profiles of VOC and VUI are also detailed on first description in prior technical briefings.

Variant Technical Group

Authors of this report

PHE Genomics Cell PHE Outbreak Surveillance Team PHE Epidemiology Cell PHE Contact Tracing Cell Data Team

Variant Technical Group Membership

The PHE Variant Technical Group includes representation from the following organisations: PHE, DHSC, BEIS, Public Health Wales, Public Health Scotland, Public Health Agency Northern Ireland, Imperial College London, London School of Hygiene and Tropical Medicine, University of Birmingham, University of Cambridge, University of Edinburgh, University of Liverpool, the Wellcome Sanger Institute.

Acknowledgements

The authors are grateful to those teams and groups providing data for this analysis including: the Lighthouse Laboratories, COG-UK, the Wellcome Sanger Institute, the PHE Epidemiology Cell, Contact Tracing, Genomics and Outbreak Surveillance Teams

About Public Health England

Public Health England exists to protect and improve the nation's health and wellbeing, and reduce health inequalities. We do this through world-leading science, research, knowledge and intelligence, advocacy, partnerships and the delivery of specialist public health services. We are an executive agency of the Department of Health and Social Care, and a distinct delivery organisation with operational autonomy. We provide government, local government, the NHS, Parliament, industry and the public with evidence-based professional, scientific and delivery expertise and support.

Public Health England Wellington House 133-155 Waterloo Road London SE1 8UG Tel: 020 7654 8000

Website: www.gov.uk/phe Twitter: @PHE_uk Facebook: www.facebook.com/PublicHealthEngland

Contact: All enquiries should be addressed to phe.enquiries@phe.gov.uk

© Crown copyright 2021



You may re-use this information (excluding logos) free of charge in any format or medium, under the terms of the Open Government Licence v3.0. To view this licence, visit OGL. Where we have identified any third party copyright information you will need to obtain permission from the copyright holders concerned.

Published: May 2021 PHE gateway number: GW-8438



PHE supports the UN Sustainable Development Goals

