

East of England lower tier local authority watchlist, epidemiological charts

Produced 1 February 2021

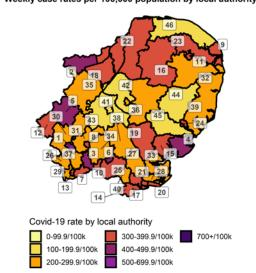
Notes

- This data is provided by Public Health England for the purpose of monitoring and supporting the management of Covid-19 infections in Local Authorities.
- The reports are produced using 2019 ONS population data
- If you would like to know the weekly trend for the case rate charts and persons tested chart please see lower-tierlocal authority watchlist.

Weekly case rate per 100,000 population by local authority: 21 Jan to 27 Jan 2021

East of England COVID-19 cases: 21 Jan to 27 Jan 2021 Weekly case rates per 100,000 population by local authority

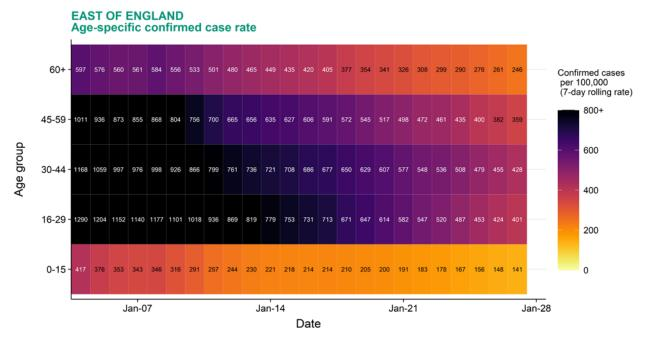
Rank	Local Authority	Case Rate (per 100,000)	Number of cases (1 week)	Rank	Local Authority	Case Rate (per 100,000)	Number of cases (1 week)
1	Luton	503.2	1072	24	lpswich	309.0	423
2	Peterborough	478.1	967	25	Epping Forest	301.5	397
3	Welwyn Hatfield	433.2	533	26	Dacorum	280.4	434
4	Tendring	415.5	609	27	Chelmsford	279.2	498
5	Bedford	411.4	713	28	Rochford	271.3	237
6	Harlow	405.4	353	29	Three Rivers	270.0	252
7	Hertsmere	396.5	416	30	Central Bedfordshire	267.5	772
8	Stevenage	389.3	342	31	North Hertfordshire	265.0	354
9	Great Yarmouth	376.5	374	32	South Norfolk	263.3	371
10	Broxbourne	376.2	366	33	Maldon	258.8	168
11	Norwich	364.2	512	34	East Hertfordshire	247.1	370
12	Milton Keynes	361.1	973	35	Huntingdonshire	237.7	423
13	Watford	355.2	343	36	West Suffolk	230.7	413
14	Thurrock	346.4	604	37	St Albans	229.7	341
15	Colchester	343.1	668	38	Uttlesford	219.1	200
16	Breckland	341.5	478	39	East Suffolk	204.4	510
17	Castle Point	338.6	306	40	Brentwood	203.8	157
18	Fenland	336.8	343	41	Cambridge	190.7	238
19	Braintree	327.6	500	42	East Cambridgeshire	177.0	159
20	Southend-on-Sea	319.5	585	43	South Cambridgeshire	174.7	278
21	Basildon	316.8	593	44	Mid Suffolk	170.4	177
22	King's Lynn and West Norfolk	312.5	473	45	Babergh	168.4	155
23	Broadland	309.7	405	46	North Norfolk	155.5	163



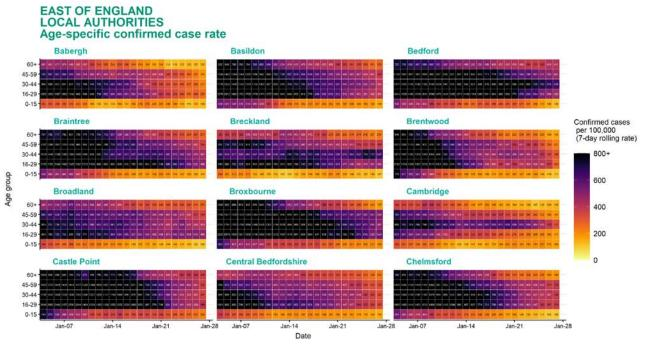
Data from SGSS; Pillar 1 and 2 testing. Figure by Outbreak Surveillance Team, Public Health England.

Contains National Statistics data including 2019 population estimates Å® Crown copyright and database right 2020

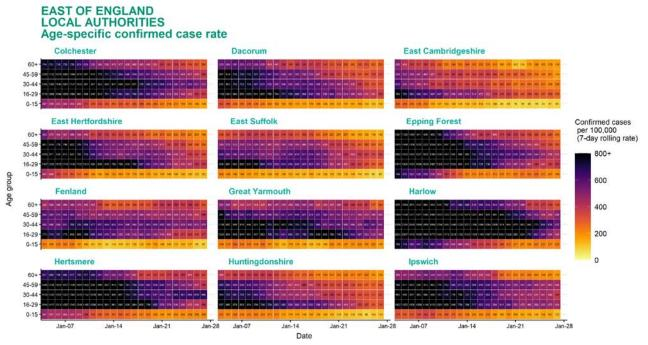
Age-stratified heatmap of weekly case rate for East of England : 04 Jan to 27 Jan 2021



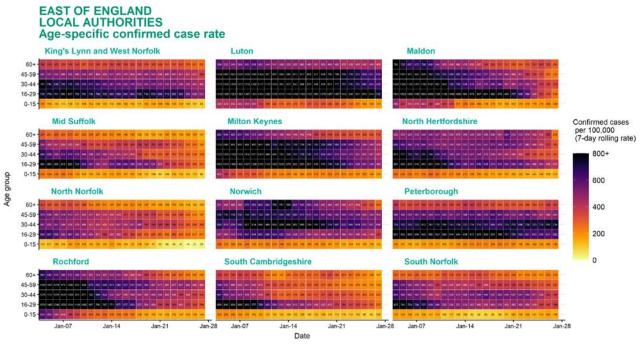
Source: Case data from SGSS. Produced by Outbreak Surveillance Team, PHE Contains National Statistics data © Crown copyright and database right 2020



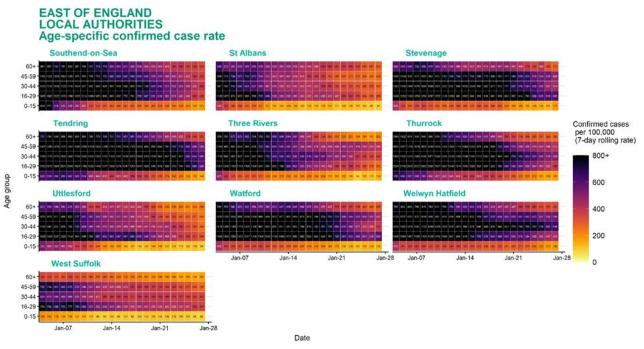
Source: Case data from SGSS. Produced by Outbreak Surveillance Team, PHE
Contains National Statistics data Å© Crown copyright and database right 2020



Source: Case data from SGSS. Produced by Outbreak Surveillance Team, PHE Contains National Statistics data Å© Crown copyright and database right 2020

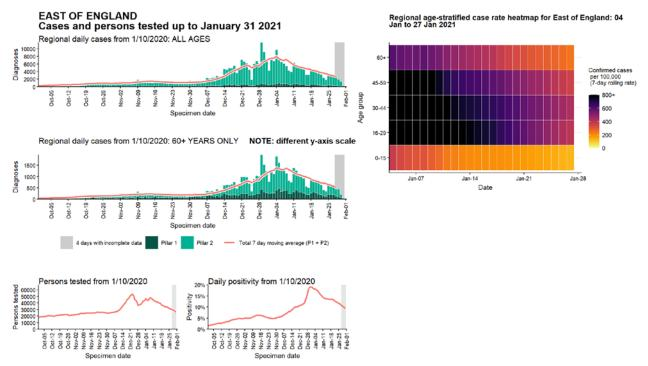


Source: Case data from SGSS. Produced by Outbreak Surveillance Team, PHE Contains National Statistics data Å© Crown copyright and database right 2020

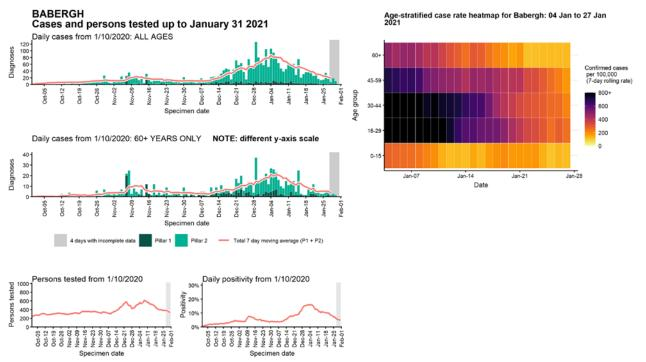


Source: Case data from SGSS. Produced by Outbreak Surveillance Team, PHE
Contains National Statistics data Å© Crown copyright and database right 2020

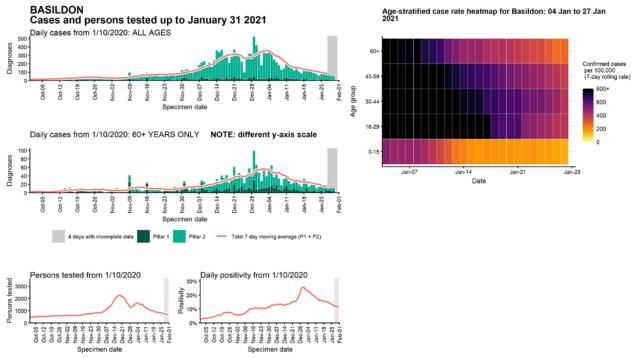
Regional case numbers, testing numbers and positivity, East of England: 01 Oct to 31 Jan 2021



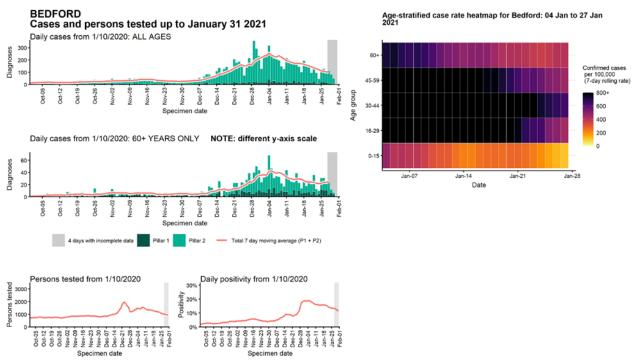
Case numbers, testing numbers and positivity, Babergh: 01 Oct to 31 Jan 2021



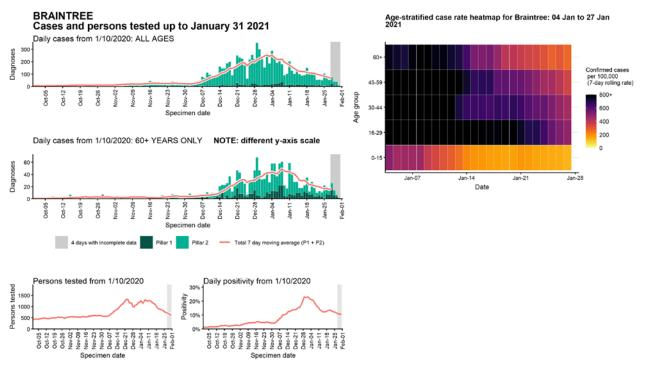
Case numbers, testing numbers and positivity, Basildon : 01 Oct to 31 Jan 2021



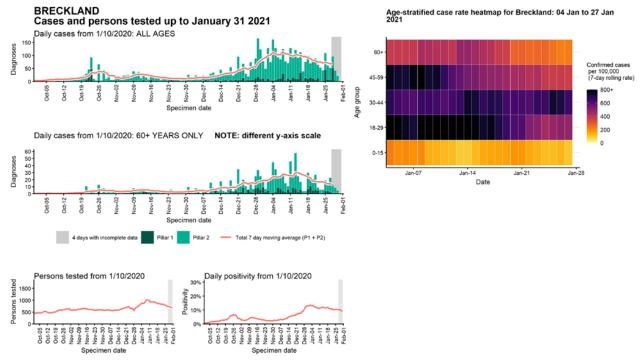
Case numbers, testing numbers and positivity, Bedford : 01 Oct to 31 Jan 2021



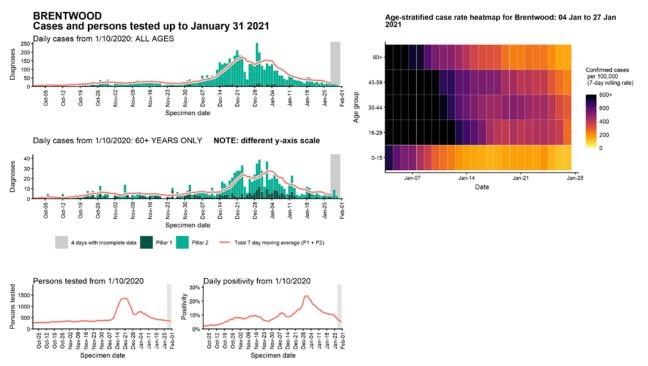
Case numbers, testing numbers and positivity, Braintree : 01 Oct to 31 Jan 2021



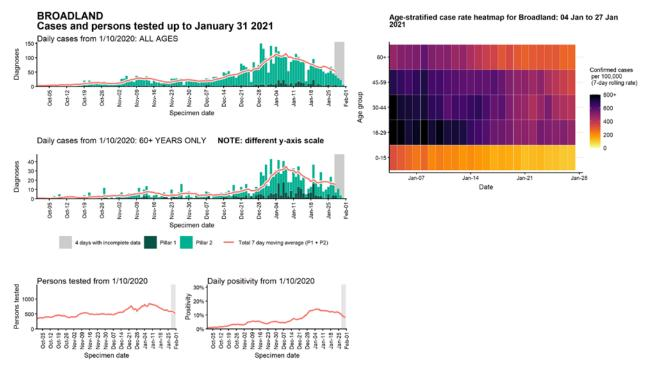
Case numbers, testing numbers and positivity, Breckland : 01 Oct to 31 Jan 2021



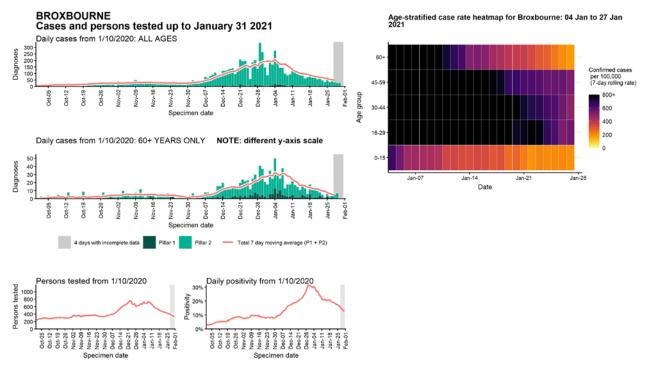
Case numbers, testing numbers and positivity, Brentwood : 01 Oct to 31 Jan 2021



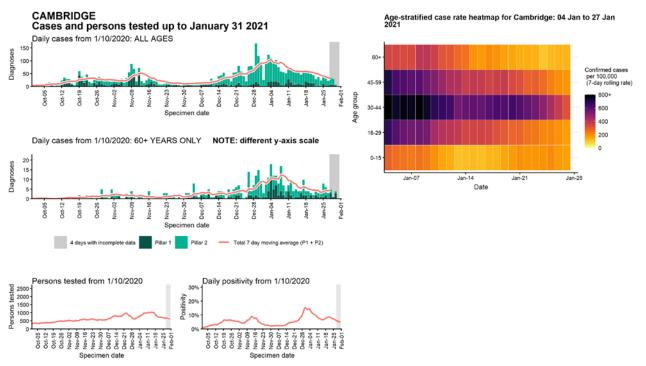
Case numbers, testing numbers and positivity, Broadland : 01 Oct to 31 Jan 2021



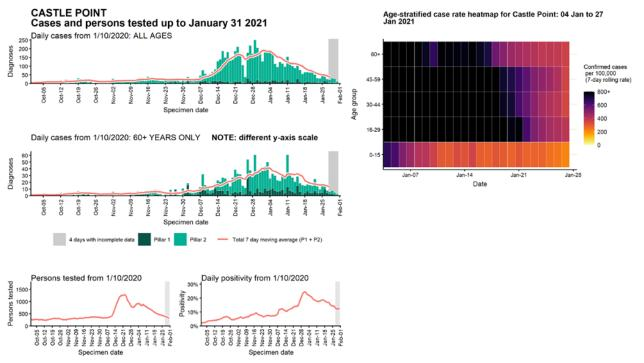
Case numbers, testing numbers and positivity, Broxbourne : 01 Oct to 31 Jan 2021



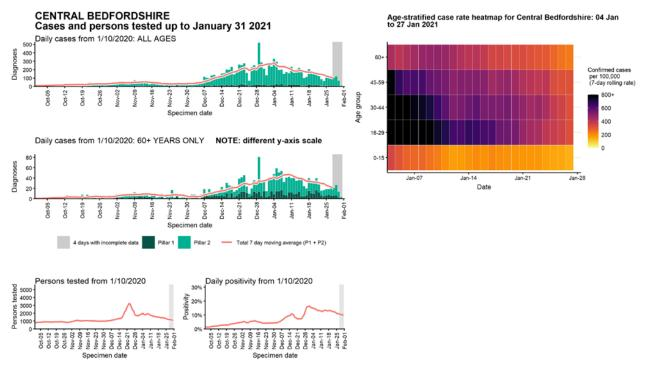
Case numbers, testing numbers and positivity, Cambridge : 01 Oct to 31 Jan 2021



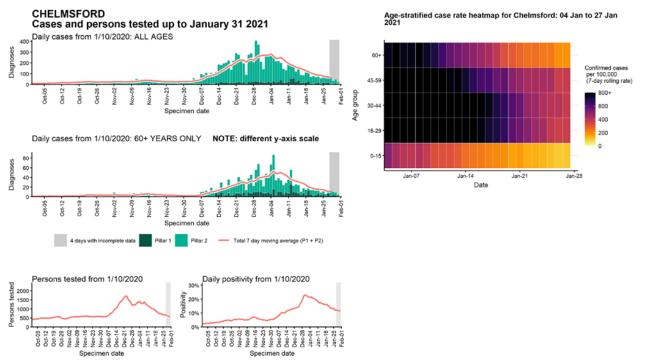
Case numbers, testing numbers and positivity, Castle Point : 01 Oct to 31 Jan 2021



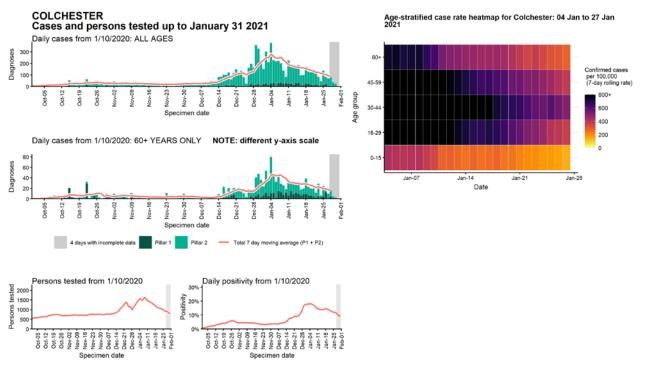
Case numbers, testing numbers and positivity, Central Bedfordshire: 01 Oct to 31 Jan 2021



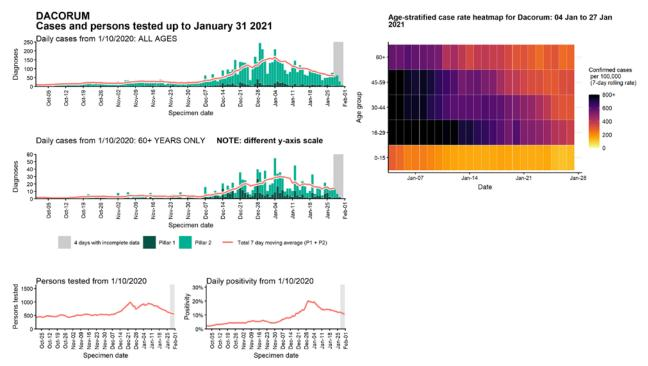
Case numbers, testing numbers and positivity, Chelmsford : 01 Oct to 31 Jan 2021



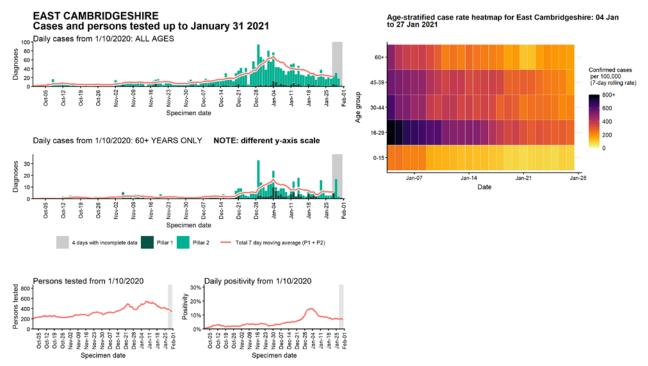
Case numbers, testing numbers and positivity, Colchester : 01 Oct to 31 Jan 2021



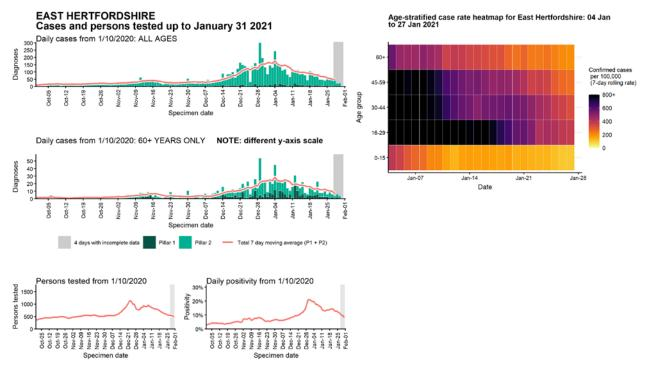
Case numbers, testing numbers and positivity, Dacorum : 01 Oct to 31 Jan 2021



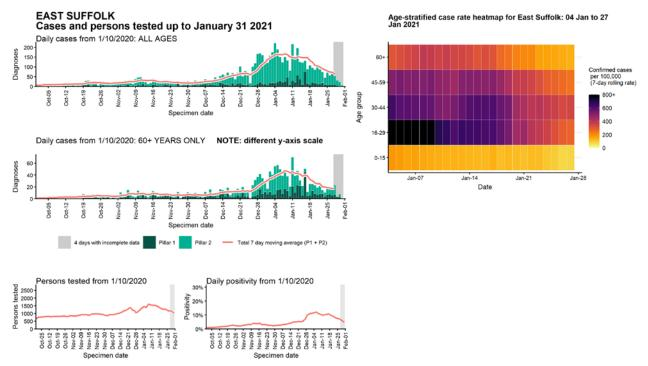
Case numbers, testing numbers and positivity, East Cambridgeshire: 01 Oct to 31 Jan 2021



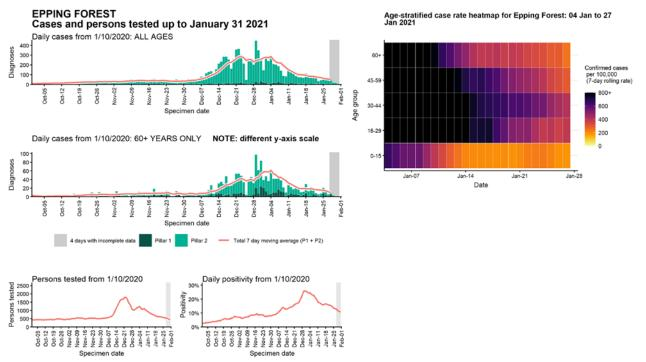
Case numbers, testing numbers and positivity, East Hertfordshire: 01 Oct to 31 Jan 2021



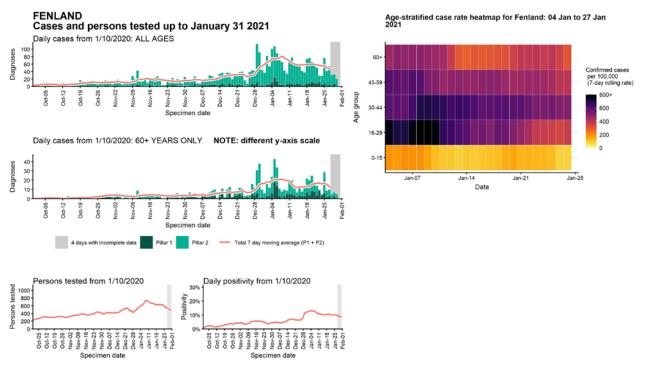
Case numbers, testing numbers and positivity, East Suffolk : 01 Oct to 31 Jan 2021



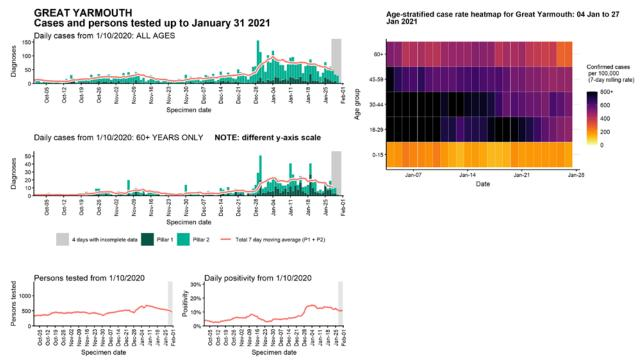
Case numbers, testing numbers and positivity, Epping Forest : 01 Oct to 31 Jan 2021



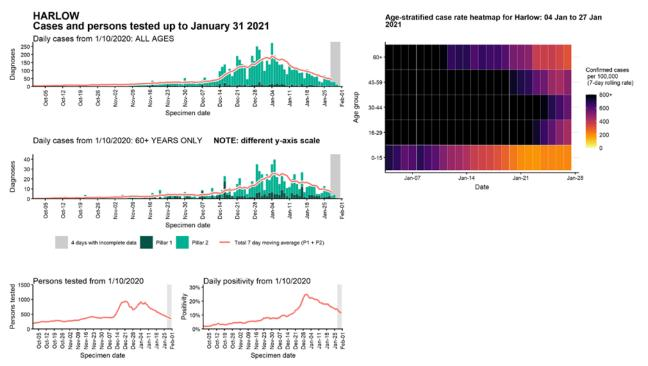
Case numbers, testing numbers and positivity, Fenland : 01 Oct to 31 Jan 2021



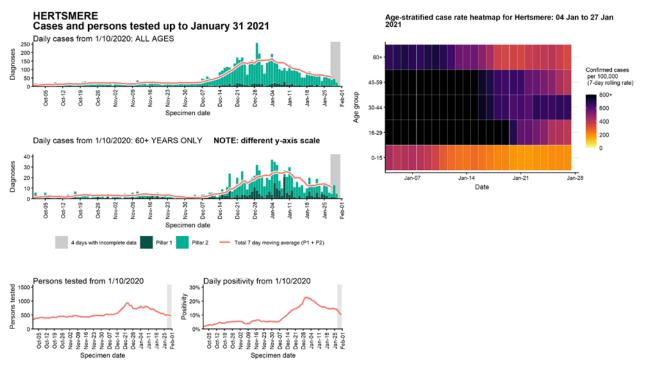
Case numbers, testing numbers and positivity, Great Yarmouth: 01 Oct to 31 Jan 2021



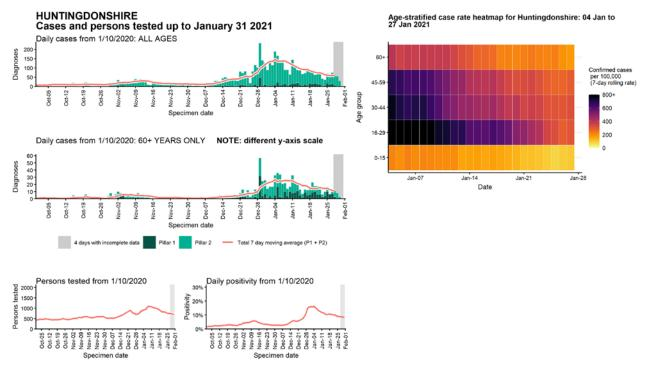
Case numbers, testing numbers and positivity, Harlow: 01 Oct to 31 Jan 2021



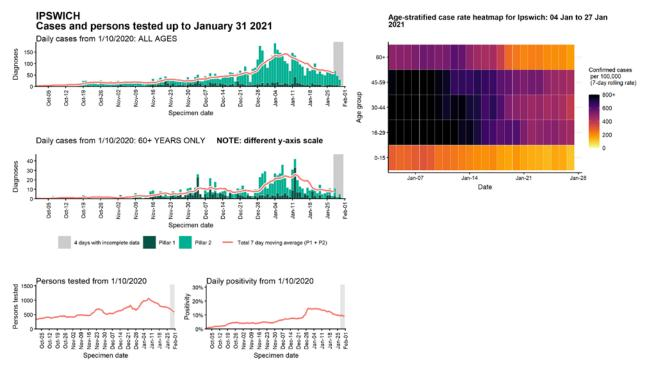
Case numbers, testing numbers and positivity, Hertsmere: 01 Oct to 31 Jan 2021



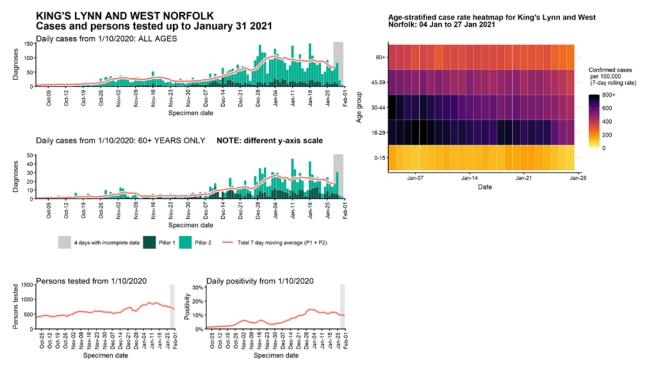
Case numbers, testing numbers and positivity, Huntingdonshire : 01 Oct to 31 Jan 2021



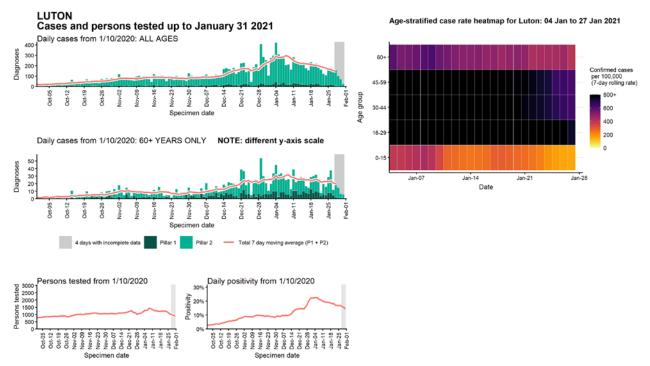
Case numbers, testing numbers and positivity, Ipswich: 01 Oct to 31 Jan 2021



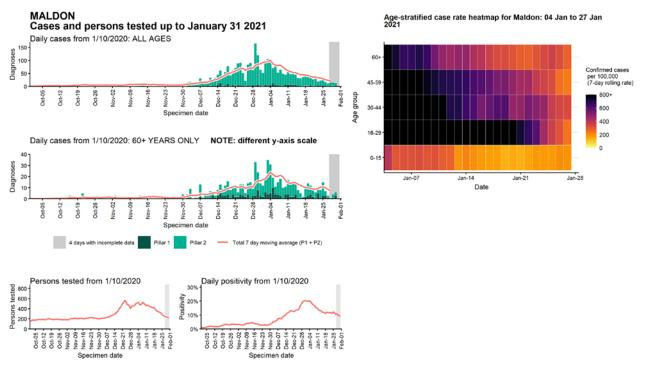
Case numbers, testing numbers and positivity, King's Lynn and West Norfolk : 01 Oct to 31 Jan 2021



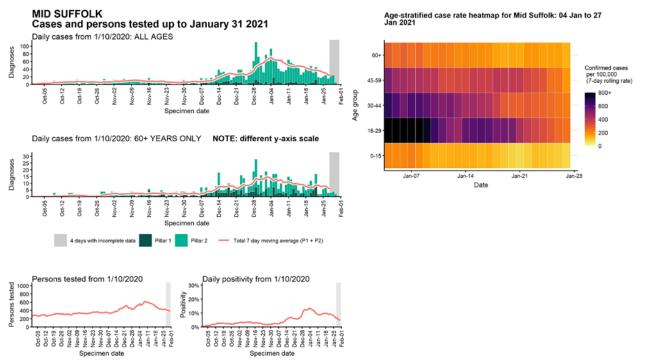
Case numbers, testing numbers and positivity, Luton: 01 Oct to 31 Jan 2021



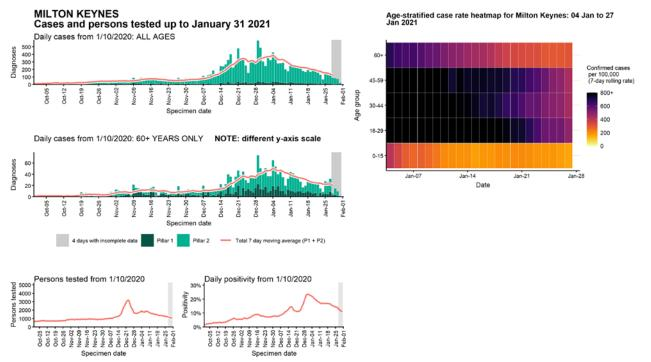
Case numbers, testing numbers and positivity, Maldon: 01 Oct to 31 Jan 2021



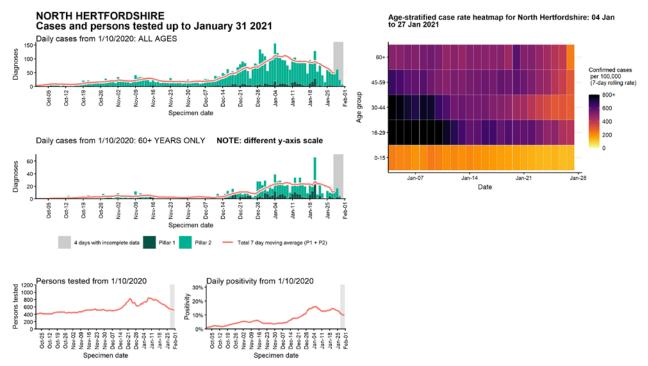
Case numbers, testing numbers and positivity, Mid Suffolk : 01 Oct to 31 Jan 2021



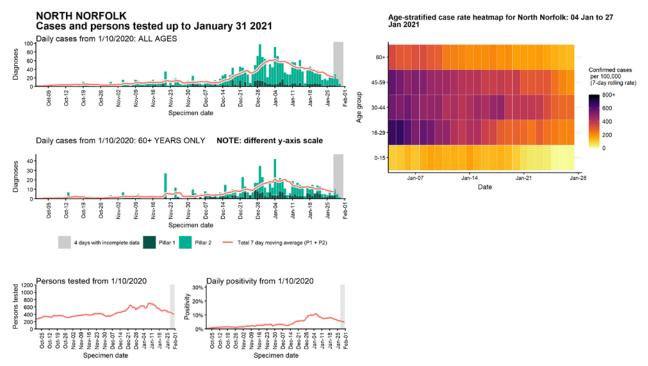
Case numbers, testing numbers and positivity, Milton Keynes: 01 Oct to 31 Jan 2021



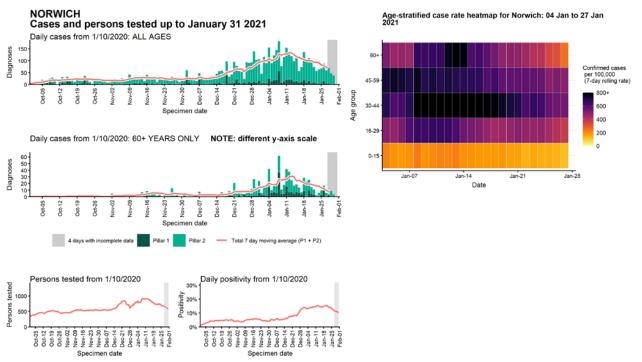
Case numbers, testing numbers and positivity, North Hertfordshire: 01 Oct to 31 Jan 2021



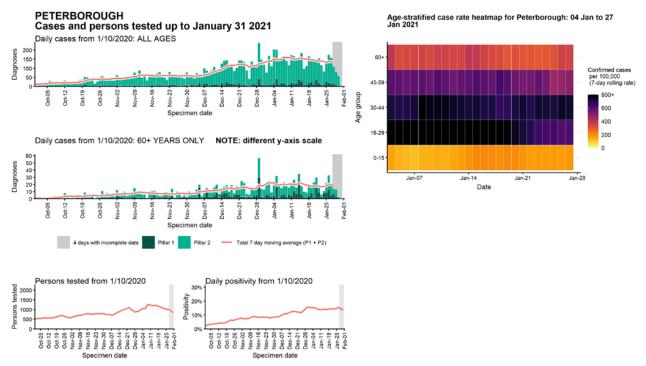
Case numbers, testing numbers and positivity, North Norfolk : 01 Oct to 31 Jan 2021



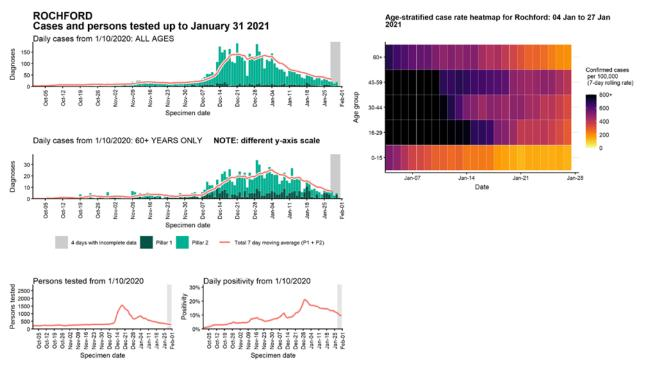
Case numbers, testing numbers and positivity, Norwich : 01 Oct to 31 Jan 2021



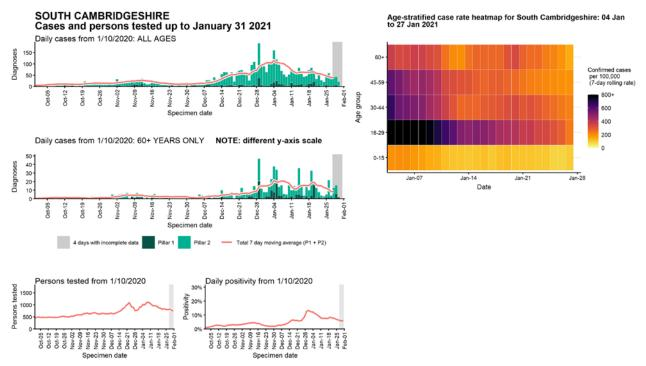
Case numbers, testing numbers and positivity, Peterborough : 01 Oct to 31 Jan 2021



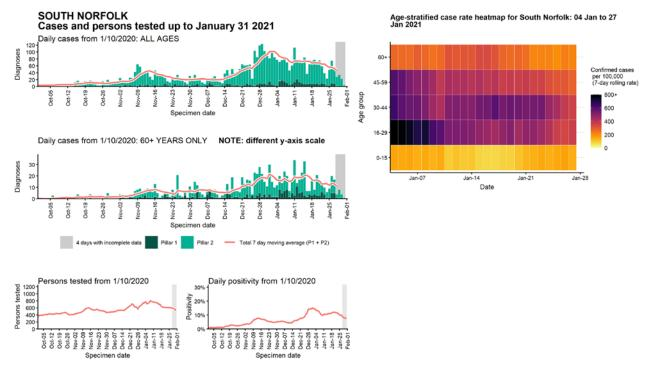
Case numbers, testing numbers and positivity, Rochford : 01 Oct to 31 Jan 2021



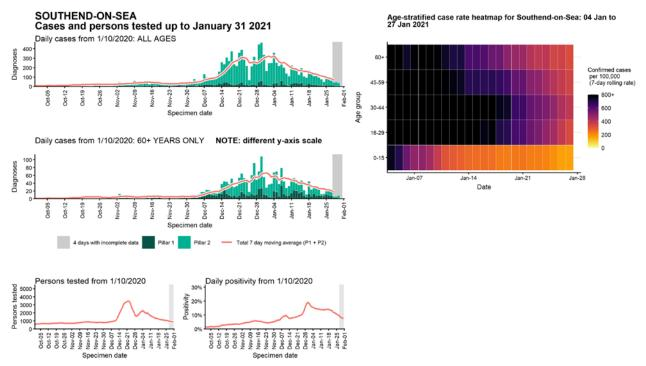
Case numbers, testing numbers and positivity, South Cambridgeshire : 01 Oct to 31 Jan 2021



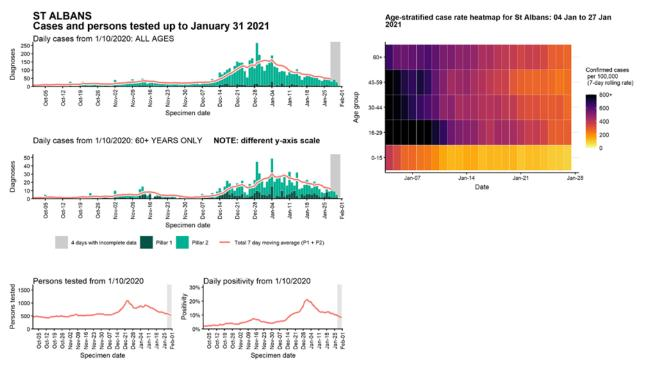
Case numbers, testing numbers and positivity, South Norfolk : 01 Oct to 31 Jan 2021



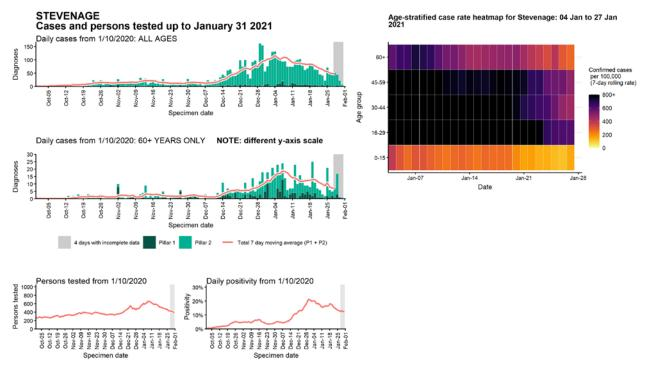
Case numbers, testing numbers and positivity, Southend-on-Sea : 01 Oct to 31 Jan 2021



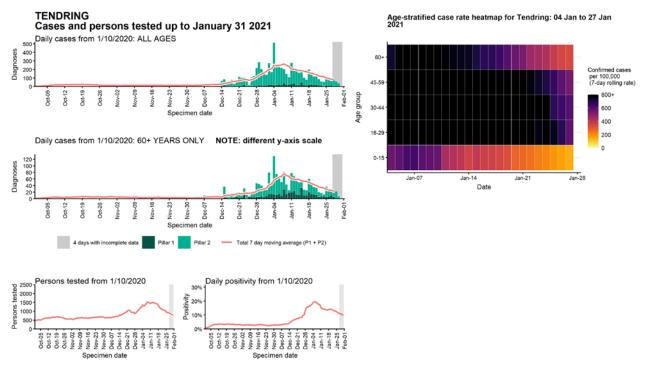
Case numbers, testing numbers and positivity, St Albans : 01 Oct to 31 Jan 2021



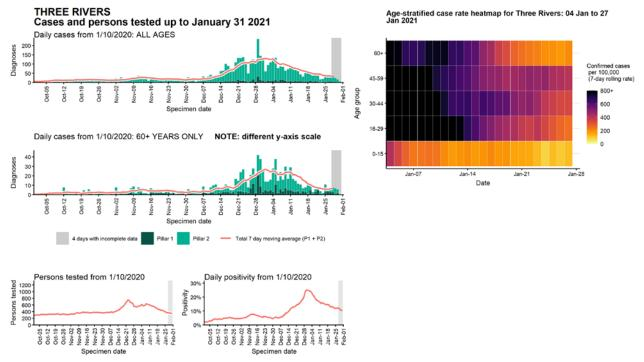
Case numbers, testing numbers and positivity, Stevenage : 01 Oct to 31 Jan 2021



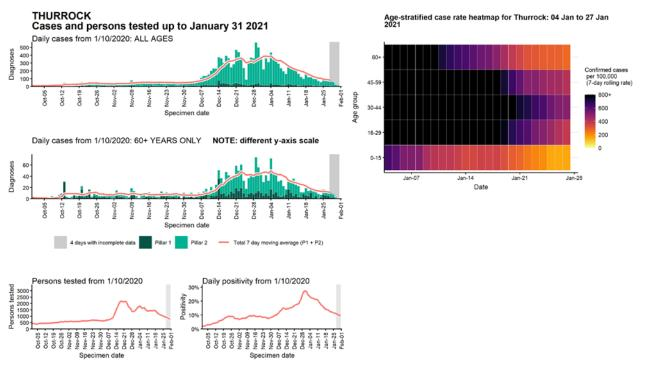
Case numbers, testing numbers and positivity, Tendring : 01 Oct to 31 Jan 2021



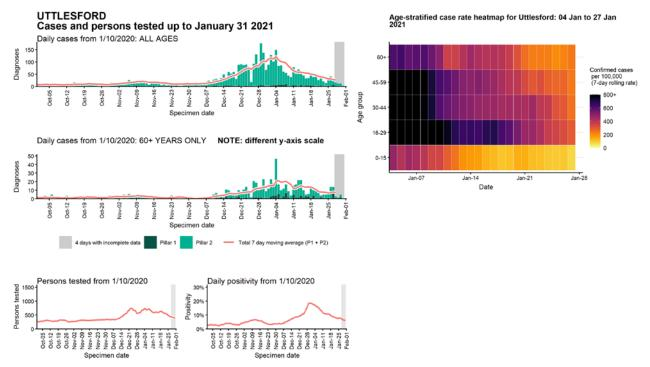
Case numbers, testing numbers and positivity, Three Rivers: 01 Oct to 31 Jan 2021



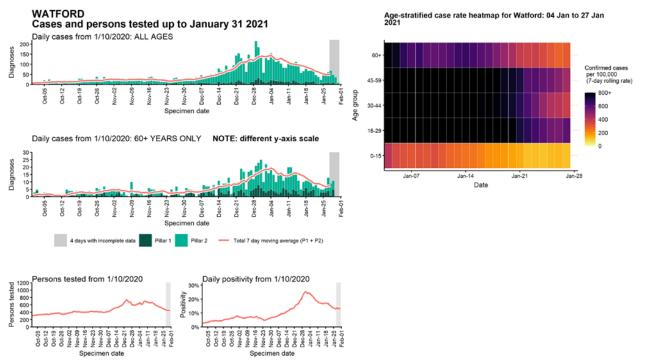
Case numbers, testing numbers and positivity, Thurrock : 01 Oct to 31 Jan 2021



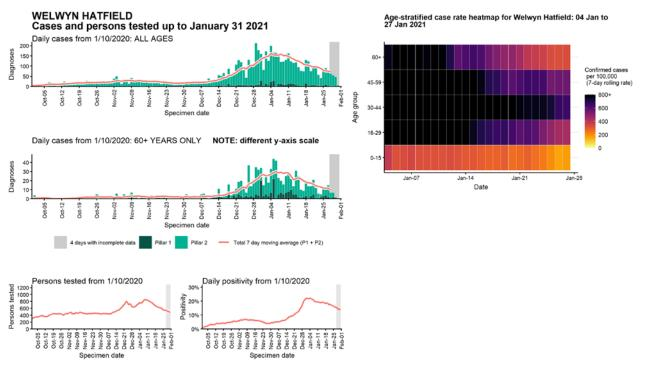
Case numbers, testing numbers and positivity, Uttlesford : 01 Oct to 31 Jan 2021



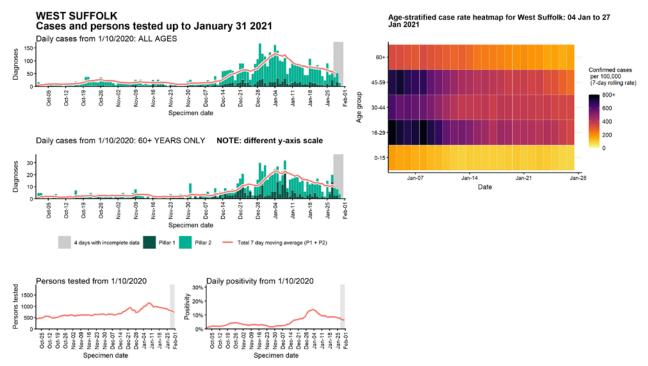
Case numbers, testing numbers and positivity, Watford : 01 Oct to 31 Jan 2021



Case numbers, testing numbers and positivity, Welwyn Hatfield : 01 Oct to 31 Jan 2021



Case numbers, testing numbers and positivity, West Suffolk : 01 Oct to 31 Jan 2021



© Crown copyright 2020

www.gov.uk/dhsc

This publication is licensed under the terms of the Open Government Licence v3.0 except where otherwise stated. To view this licence, visit nationalarchives.gov.uk/doc/open-government-licence/version/3

Where we have identified any third party copyright information you will need to obtain permission from the copyright holders concerned.

