



Sewage-related contaminants in Isles of Scilly groundwater: concentrations, spatial distribution, sources and risk

Hiject ENVRESW001361

September 2016

Part 4 of 4

Figure 35: Unsaturated zone thicknesses (m) measured Nov 2015 - Jan 2016



Figure 36: Isles of Scilly borehole depths (m)



Figure 37: Major lons water types recorded Nov 2015 - Jan 2016

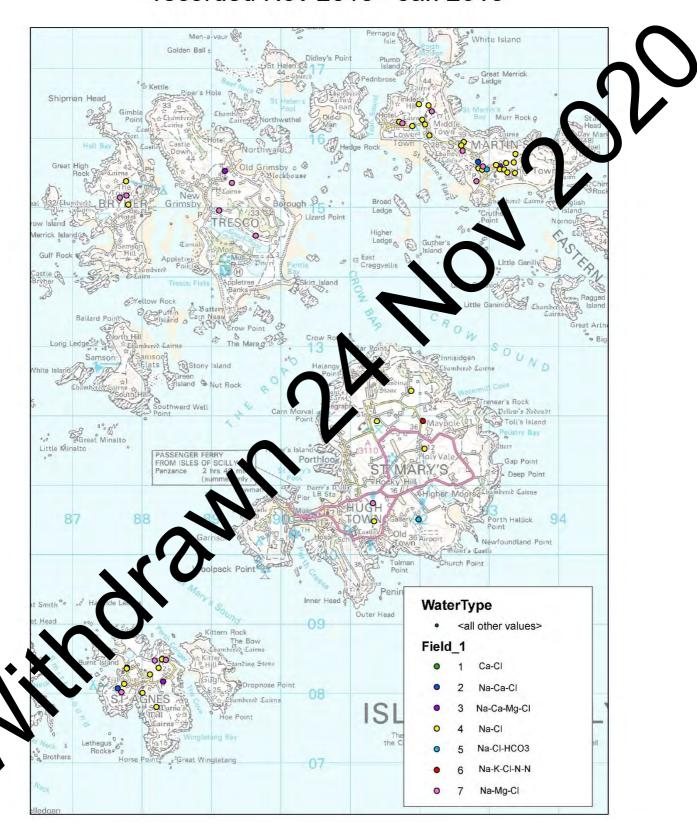

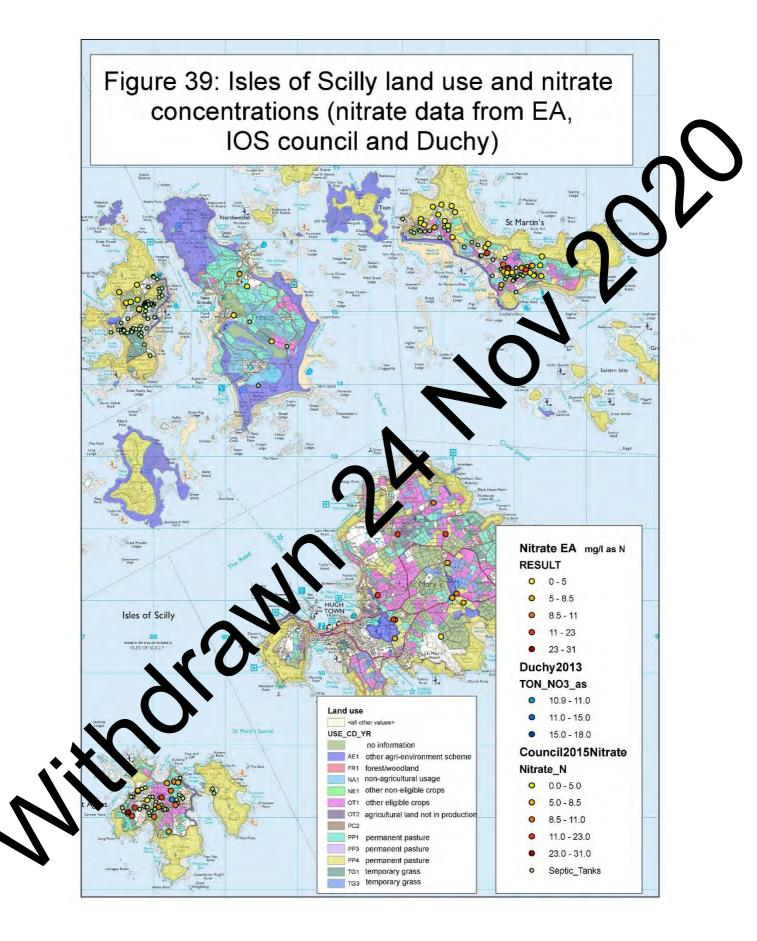


Figure 38: Piper Plot – Isles of Scilly groundwater data Nov 2015 – Jan 2016









11. References

BANKS, D, REIMANN, C, SKARPHAGEN, H., 1997. The comparative hydrochemistry of two granitic island aquifers: The Isles of Scilly, UK and the Hvaler Islands, Norway. The Science of the total environment, 209 (1998) 169-183

ESI., 2012. Isles of Scilly initial groundwater conceptualisation project.

SELINUS, O et al (eds)., 2005. Essentials of medical geology. London: Elsevier Academic Particles of Medical Geology.

Watkins, D, 1999., Water resources of St Martin's, Isles of Scilly. CSMA Minerals Limited

Watkins, D, 1999., Water resources of St Agnes, Isles of Scilly. CSMA Minerals Limited

Watkins, D, Role of geographical information systems and groundwater modeling in value resource management for small islands: a case study from St Martin's and St Agries, sless Scilly, UK, in Robins, N & Misstear, B (eds), 2000., Groundwater in the celtic regions: studies in hard rock and quaternary hydrogeology. Geological Society, London, Special Publica ic is, 182 (2000) 247-268.

12. Appendices

Table 1: sample points data, November 2015 – January 2016

St Mary's

ot Mary's				
borehole/well code	water level (m below ground level)	depth (m)	date	other info
8221GW45	17.33	36.55	25/11/2015	This borehole is not beed (it is about to be capped) (Did not parge BH before taking water quality samples
8221GW36	8.28m	60m	03/12/2015	BH drilled in 2010 land used for bulb growing
8221GW38	9.9m	20.5m	03/12/2015	By drilled over 20 years ago has not be a pumped for at least 2years
8221GW59	0.9m	2.4m	3/1 (2016	Marshland, Biobubble approx 200m away (1 field). well serving 2 cottages, has probably been there since the 1950s.
8221GW60	11.5m	18m	3/01/2016	Bulb fields and cattle land use
8221GW13	9.30m 🛕	39.6M	13/01/2016	Bulb fields and cattle land use
8221GW01	9.50111	J9.014	12/01/2016	wetland with some cattle grazing

St Martin's

St Martin's	1404	T		Г
borehole/well code	water level (m below ground level)	depth (m)	date	other info
8221GW49	21.2	38.5	09/12/2015	surrounding land use = unused grass, gorse and bracken.
8221GW50	20.45	39.95	09/12/2015	surrounding land use = urdset - grass, gorse and bracken
8221GW35	21.3	39.6	09/12/2015	surrounding land use = un used grass, gorse and bracken. Latum = top of pipe, ar und 0.41 above ground level.
8221GW37	14	22	09/12/2015	This property is got, on the Duchy supply in Narch 2016. Borehole was drilled a Saxtons around 20 years ago, the same time as the hotel be reholes. Construction: 6 inch pipe to m, then a 4 inch pipe inside to the bottom of the borehole. The pump is around 2m above the bottom of the borehole. Probes are installed to measure water levels and control pumping rates. If overpumped, water can be heard cascading out of fissures. The water is cloudy with pink sediment if overpumped.
8221GW43	2.5	18.81	09/12/2015	The yield has always been sufficient so far. Borehole thought to have been drilled in 1980s. Land use - grass field at time of visit.
8221GW51		23.5	09/12/2015	part of Duchy supply. In bulb field.
8221GW52	7.9	9.1	10/11/2015	Domestic supply - used by one family.
8221GW46	17.08	43	10/11/2015	Part of network. Sample taken from pipe. Field used for grazing one horse.
82212W1	16.6		10/11/2015	field used for grazing one horse.
32216W15	22.95	41.8	10/11/2015	field used for grazing one horse.
8221GW23	9.6	28.4	10/11/2015	Located in flower field, polytunnels nearby.
8221GW24	10.9	24.8	10/11/2015	supplies 3 properties. Pump cuts out more than it used to.
8221GW25	4.15	27.8	10/11/2015	Borehole not used as became impossible to obtain an adequate yield in the summer.

8221GW54	4.2	35	10/11/2015	
8221GW53	10.7	39.7	11/11/2015	Drilled in last few years.
8221GW48	17	39.9	11/11/2015	Land use is cattle grazing.
8221GW26	14.9	15.7	11/11/2015	Land in which borehole is located is unused.
8221GW55	7.3	24.4	11/11/2015	Supplies several properties. Iro colour came and went when pumping to collect samples.
8221GW28	1.95	17.85	13/01/2016	Water used for washing tanks/equipment. S rrounting and use: vineyard
8221GW18	4.65	7.85	13/01/2016	Old wide diameter vell Part of network.
8221GW17	5	33.5	13/01/2016	Part of network. Land use: holiday let. Substituting land use: grass. House "eld up-gradient.
8221GW16	4.5	35	13/01/2016	Su roun ing land use: cattle grazing.
8221GW19	14.5	35	13/01/2015	Land use: cattle grazing
8221GW47	4.35	23.8	/01/2016	Borehole is in garden. Cattle grazing and bulb growing land surrounds property.
8221GW22	6.93	65	14/01/2016	Borehole was being pumped during sampling and water level measurement.
8221GW12	8.05	9.95	14/01/2016	Borehole not used. Located in unused field which is covered in bracken.
8221GW56	3		14/01/2016	Water used for toilet flushing only. Could not plumb well for depth as dipper may get stuck in venturi pump arrangement.

St Agnes

St Agnes				
borehole/well code	water level (m below ground level)	depth (m)	date	other info
8221GW31	6.64	28.7	25/11/2015	Land use: grass.
8221GW32	6.45	16.95	25/11/2015	Land use: grassed field.
8221GW10	8.84	19.51	25/11/2015	Yield: 250 gallons per a ur - nover dries. Drilled in last iew de races. Clay encountered above granite during drilling water encounder pressure as a four ain. Water quality has been gross. Borehole is in narcissus field.
8221GW21	9.82	27.4	25/11/2013	Good yeld a unlimited in winter. Summer 100 gallons then pump cuts on Cattle nearby, and in field acceptable. Field used for hay. Littled around 30 years ago by Don Wilkins. Water samples taken from pipe flowing into cattle trough.
8221GW07		20.7	26/11/2015	30 gallons per hour when pumping. Borehole is 6 inches to 20 ft depth, then 4.5 inches to base, lined to 20 ft with brown soil pipe, pea grit around pipe. Recently used compresser to blow out silt from base of borehole increased depth from 60 ft to 104 ft. borehole used all year - for home and for cattle tanks. drilled late 1970s by Don Wilkins. cows are in field 0.5m away. owner gave DWI Dave Watkins' groundwater quality data in Sept 2015.
8221GW30	9.8	37.5	26/11/2015	Site has 3 boreholes drilled 1982/83. abstracted 800 m3 April 2015 - Oct 2015 from the 3 BHs combined. They keep abstraction records. They could pump more if they needed to. The most easterly borehole yields the least and the most southerly the most. Catttle in fields around 3 wells. since April 2014, 1800 m3 of water has been used.
8221GW09	8.22	22.8	26/11/2015	Field used for cattle grazing.
8221GW08	11.4	42.8	26/11/2015	Fields used for cattle grazing.

8221GW05	3.5	4.25	26/11/2015	This is an old wide diameter well in a hedge (the other groundwater abstractions on St Agnes are boreholes). Very close to sea. Duchy supply. Supplies half the
8221GW29	11.93	29	26/11/2015	island. Duchy sample this borehole and have records. In field with cattle.
8221GW06	3.66	5	26/11/2015	Borehole in cottage garden. Very close to sea.
8221GW27	3.83	21.3	26/11/2015	300 gallons per hout. Bore old in field used for caute graving. Liner to 60ft below ground level. Fump at 45 ft below ground level.
8221GW33	7.9	30.48	11/01/2016	Borehole it owner, garden. Drilled about 12 years ago
	divi			

Tresco

borehole/well code	ground level)	depth (m)	date	other info This is the only borehole on Tre the other 3 groundwater abstract are wells. This source is only is in summer, and yields are und in m3/d. Tresco Estate dips the borehole and wells and keep records. Estate had Hydrology study carried out on the water supply. They analyse the water quality of the groundwater suppl and keep records (key do own
8221GW39	4.65	25.25	23/11/2015	microbiology analysis). land use grass sun us ding tennis court.
8221GW04	3.1	4.9	23/11/2 15	Very wice diameter well. Tresco Es ate a cavated it 20 years ago byt in concrete rings. Land use: grassed field.
8221GW03	2.7	5.44	.3/11/2015	always yields water.
8221GW02	4.6	5.6	23/11/2015	Well was constructed by the Nav World War One. In summer, wa level reaches pump cut out.
	SIN			
III.				

Bryher

borehole/well code	water level (m below ground level)	depth (m)	date	other info
8221GW57	3	6	02/12/2015	Well constructed 1980 used for public drinking supply.
8221GW41	8.3	32	02/12/2015	Borehole sunk in 2011 Sample tak a from Tap, Land use agricultura
8221GW42	11.5	32	02/12/2015	Borehole sunk in 1932 Sample taken from tap, land use agricultural.
8221GW58	9.3	40	02/12/2015	Borehole sunt Jun 2011, sample taken from overflowing sipe, land use agricultural.

Would you like to find out more about us or about your environment?

Then call us on 03708 506 506 (Monday to Friday, 8am to 6pm)

email enquiries@environment-agency.50v.uk

or visit our website www.gov.uk/environment-agency

incident hotline 6800 807060 (24 hours) floodline 0346 288 1188 (24 hours)

Find out about call charges: www.gov.uk/call-charges

