



# High Speed Two: Western Leg Design Refinement Consultation Map Book

**Visualisations and Plans** 

**Moving Britain Ahead** 

CP 288 Volume 2 October 2020



## High Speed Two: Western Leg Design Refinement Consultation Map Book

Presented to Parliament by the Minister of State for Transport by Command of Her Majesty

October 2020



#### © Crown copyright 2020

This publication is licensed under the terms of the Open Government Licence v3.0 except where otherwise stated. To view this licence, visit <a href="mailto:nationalarchives.gov.uk/doc/open-government-licence/version/3">nationalarchives.gov.uk/doc/open-government-licence/version/3</a>

Where we have identified any third party copyright information you will need to obtain permission from the copyright holders concerned.

This publication is available at <a href="https://www.gov.uk/official-documents">www.gov.uk/official-documents</a>

Any enquiries regarding this publication should be sent to us at <a href="https://hs2.org.uk">hs2.org.uk</a>

ISBN 978-1-5286-2151-9 CCS0920223190 10/20

Printed on paper containing 75% recycled fibre content minimum.

Printed in the UK by the APS Group on behalf of the Controller of Her Majesty's Stationery Office.

## Contents

1.	Introduction	3
	Background	3
	Ordnance Survey data	3
	Chainage	3
	Map orientation	3
	Summary of proposed refinements	4
	Freedom of Information and Data Protection	5
2.	Locations of the proposed refinements	6
3.	Design refinements	7
	3.1 Crewe Northern Connection and changes to design of Crewe North rolling stock depot	7
	3.2 Changes to the design of Manchester Airport High Speed station	29
	3.3 Changes to the design around Manchester Piccadilly High Speed station	35
	3.4 Train stabling facility at the proposed Annandale Depot, Dumfries and Galloway	48
4.	How to respond and next steps	57
	Deadline for feedback	57
	How to respond	57
	Helpdesk	57

#### 1. Introduction

#### Background

- 1.1 This mapbook accompanies Volume 1 of HS2 Phase 2b Western Leg Design Refinement Consultation which describes proposed changes.
- 1.2 The HS2 Phase 2b Western Leg Design Refinement Consultation will run until 11.45pm on 11 December 2020.
- 1.3 Details of how to respond to this consultation are provided on page 57 of this document.
- 1.4 The information contained in this document can also be found online at: <a href="https://www.gov.uk/government/consultations/hs2-phase-2b-western-leg-design-refinement-consultation">https://www.gov.uk/government/consultations/hs2-phase-2b-western-leg-design-refinement-consultation</a>.

  Hard copies of this consultation document and the associated response form can also be obtained via the HS2 Helpdesk, the details of which are on page 57 of this map book.

#### Ordnance Survey data

1.5 All maps produced as part of this consultation update contain Ordnance Survey (OS) data. HS2 Ltd uses the most up to date mapping available, where possible, supplied by the OS and as such, cannot be held responsible for any inaccuracies within this data. As part of the licence conditions, all digital maps carry a watermark.

#### Chainage

Most of the maps presented have a chainage value shown on the proposed railway alignment. Chainage is presented in the form of XX+YYY, e.g. 192+000 or 239+500. Chainage (known as reference chainage) is referenced from Euston Station, which is 0+000, and the value presented is in metres, e.g. 192+000 refers to the point, 192,000m, or 192km, from Euston Station. Chainage values increase in intervals dependant on the map scale. For maps at 1:20,000 scale chainage is shown at 1:20,000, 1:10,000, 1:5,000 and 1:2,500 scales, chainage is shown at 1km intervals. Chainage has been included on the maps as a useful tool for comparing different map sets.

#### Arrangement and orientation

- 1.7 The majority of the maps presented in this map book show the railway alignment running horizontally across the page with the direction of travel to London to the left of the page, and Edinburgh and Glasgow to the right.
- 1.8 Visualisations have been included for each of the proposed changes. Each visualisation includes two images, arranged one of top of the other. In each case the top image displays a "Current Baseline" view (i.e. pre-railway) and the bottom image displays a view of the "Proposed Scheme" (i.e. once the railway has been built). Illustrations of the proposed Manchester Piccadilly Station have also been included.

## Summary of proposed refinements

1.9 The table below provides details of the proposed changes that the Minister of State is minded to include in the design that is submitted to Parliament as part of the Phase 2b Western Leg hybrid Bill. Each proposed change is described in further detail in Volume 1 of the WLDRC.

	Proposed Design Refinement	The Minister of State is minded to	
1	Crewe Northern Connection & changes to the design of Crewe North Rolling Stock	Make two changes to the design north of Crewe to:	
	Depot	<ul> <li>Include Crewe Northern Connection in the design for HS2 to enable the benefits of NPR and the Crewe Hub to be realised in future with more and quicker services to the north; and</li> </ul>	
		<ul> <li>modify the design of the Crewe North Rolling Stock Depot to provide the required stabling and maintenance facilities for HS2 rolling stock and support the efficient operation of the HS2 network.</li> </ul>	
2	Changes to the design around Manchester Airport High Speed station	anchester Make changes to the design at Manchester Airport High Speed station to:	
		<ul> <li>provide two additional platforms (giving a total of four platforms) to accommodate future service growth and the use of HS2 infrastructure as part of Northern Powerhouse Rail; and</li> </ul>	
		<ul> <li>update the designs for provision of a future Metrolink stop at the HS2 station; and</li> </ul>	
	improve the future road network around the station.		
3 Changes to the design around Manchester Make changes to the design around the proposed Manchester Piccadilly High Speed station Piccadilly High Speed station		Make changes to the design around the proposed Manchester Piccadilly High Speed station to:	
	r locadilly r light opeca station	<ul> <li>provide an additional two platforms (giving a total of six platforms) to allow future use of HS2 infrastructure as part of Northern Powerhouse Rail (NPR); and</li> </ul>	
		<ul> <li>relocate the Piccadilly Metrolink station beneath the HS2/NPR station and make provision for a second Metrolink stop in the event of future expansion of the Metrolink system to the east of the city; and</li> </ul>	
		<ul> <li>make passive provision for the junction required for a future connection to Leeds as part of NPR; and</li> </ul>	
		• change the horizontal alignment of the approach to the station to reduce impacts on the Ardwick train care facility; and	
		• improve the intended road network around the station to avoid disruption to road users and re-provide highways around HS2 works.	
4	The introduction of a new train stabling facility at Annandale, in Dumfries and Galloway	Include a train stabling facility in Dumfries and Galloway (between the A74(M) and West Coast Main Line), to stable and carry out light maintenance on High Speed trains serving the north west of England and Scotland.	

#### Freedom of Information and Data Protection

Information provided in response to this consultation, including personal information, may be subject to publication or disclosure in accordance with the access to information regimes. These are primarily the Freedom of Information Act 2000 (FOIA), the Environmental Information Regulations (EIR) 2004, the Data Protection Act (DPA) 2018, and the General Data Protection Regulation (GDPR).

Please be aware that, under the FOIA and the EIR, there is a statutory Code of Practice with which public authorities must comply and which deals with, amongst other things, obligations of confidence.

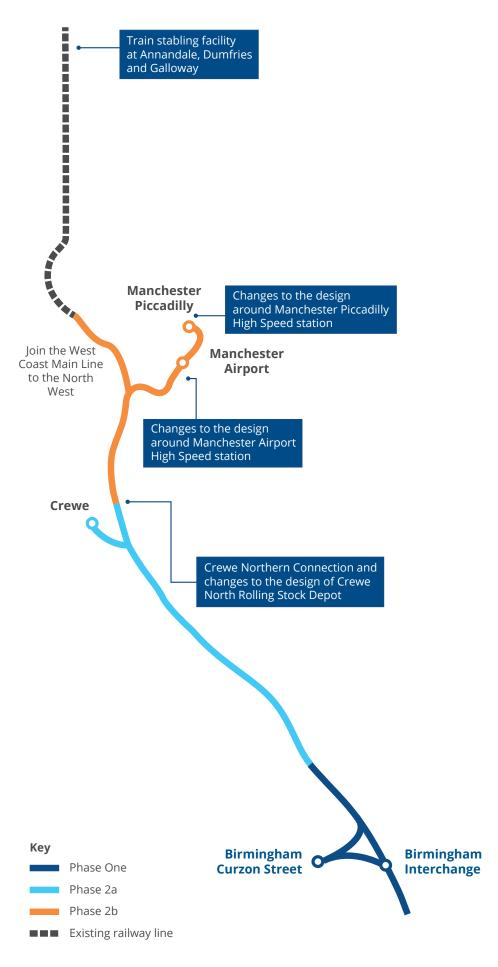
In view of this, if you wish your response to be considered in confidence, it would be helpful if you could explain to us why you regard the information you have provided as confidential. Space is provided on the response form for this consultation to do this.

If we receive a request for disclosure of the information, we will take full account of your explanation, but we cannot give an assurance that confidentiality can be maintained in all circumstances. An automatic confidentiality disclaimer generated by your IT system will not, in itself, be regarded as binding on the Department for Transport or HS2 Ltd.

The Department for Transport, HS2 Ltd and Ipsos MORI will process your personal data in accordance with the DPA 2018 and GDPR. We may share your personal information with our partner agencies and government, when doing so enables us to fully consider your response. If you change your mind about us using your personal information you have a right to have the relevant information deleted. If this is the case, please email <a href="https://linear.org

To view our full privacy notice please visit <a href="www.hs2.org.uk/privacy-notice">www.hs2.org.uk/privacy-notice</a>.

## 2. Locations of the proposed refinements

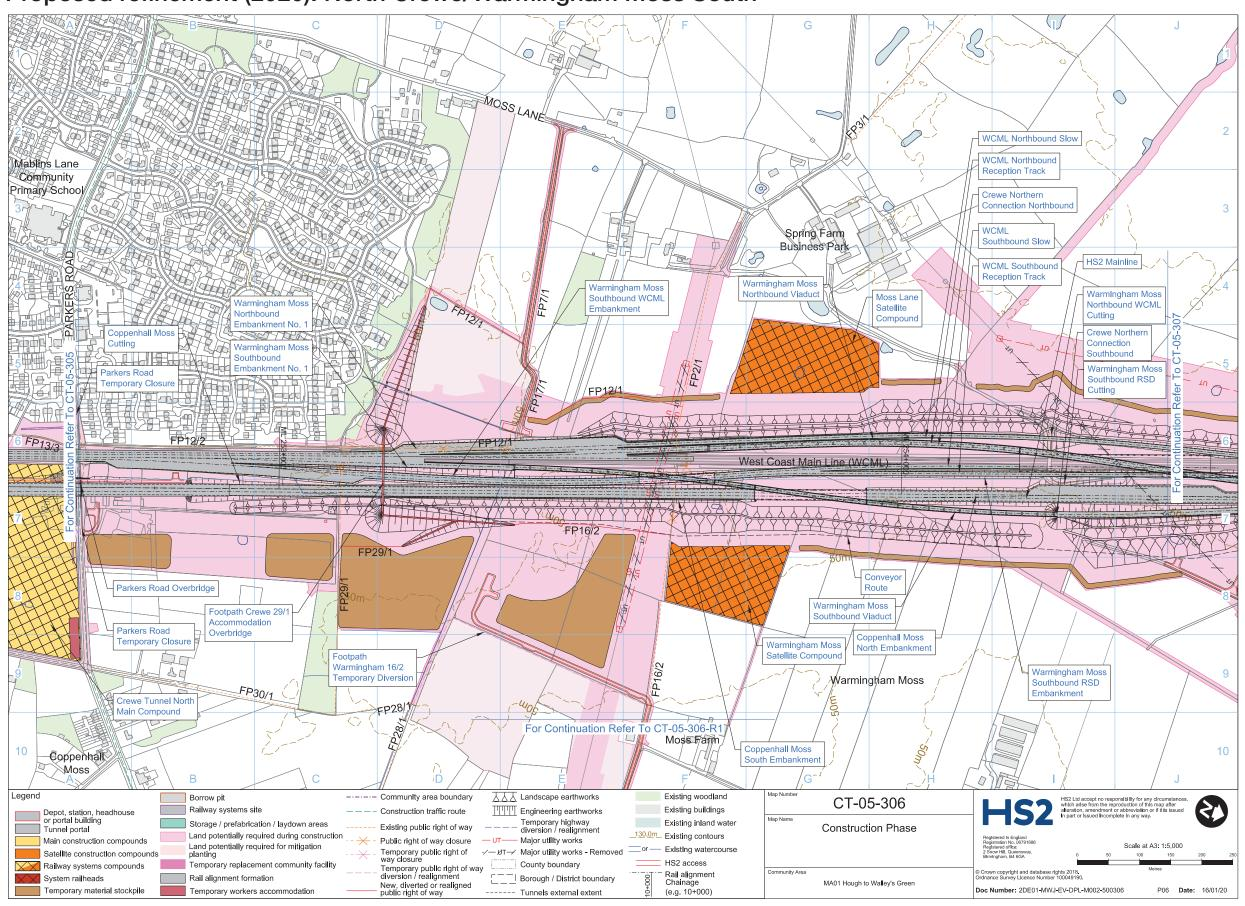


## 3. Design refinements

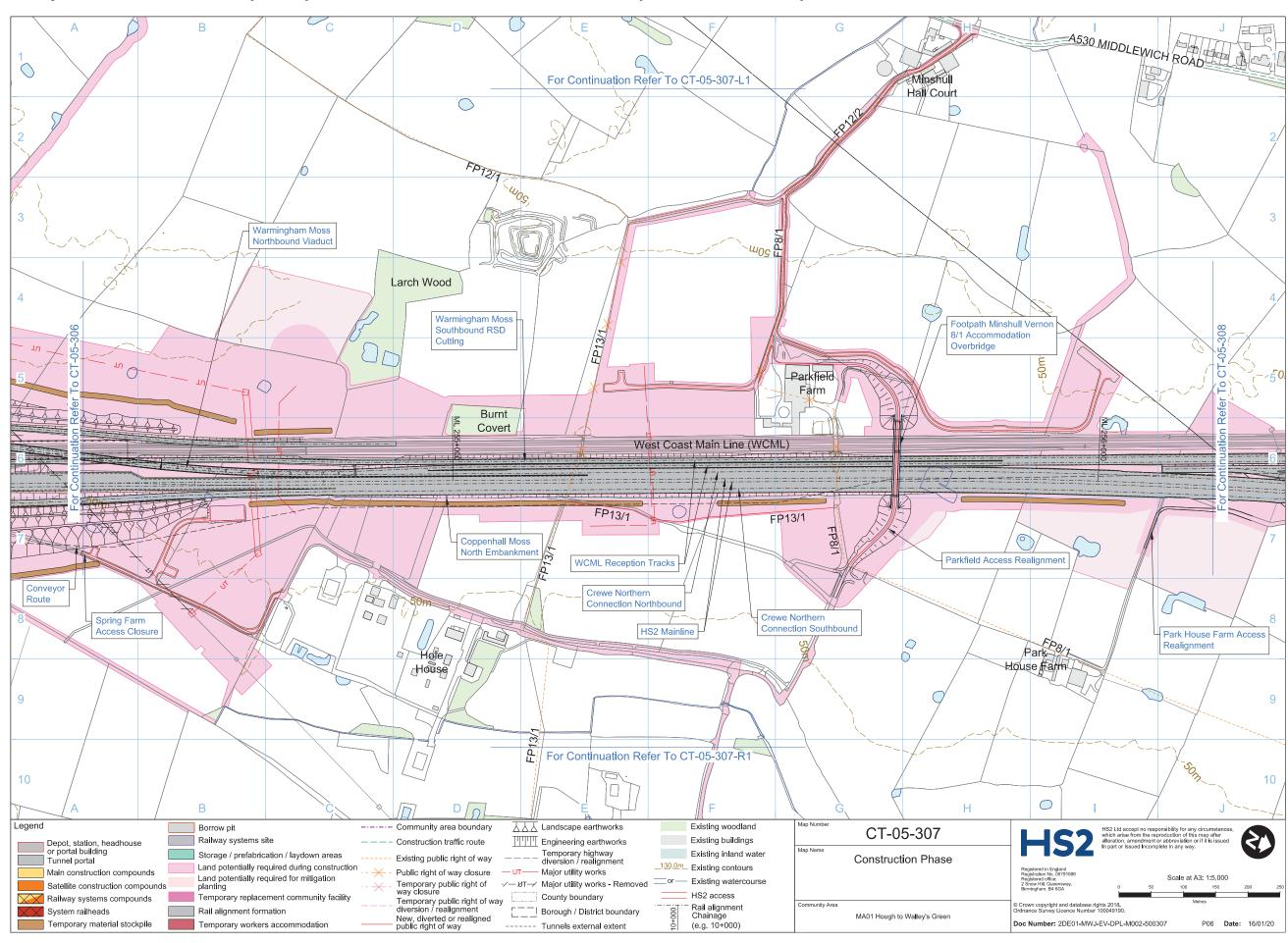
#### 3.1 Crewe Northern Connection and changes to design of Crewe North rolling stock depot

#### 3.1.1 Construction phase plans

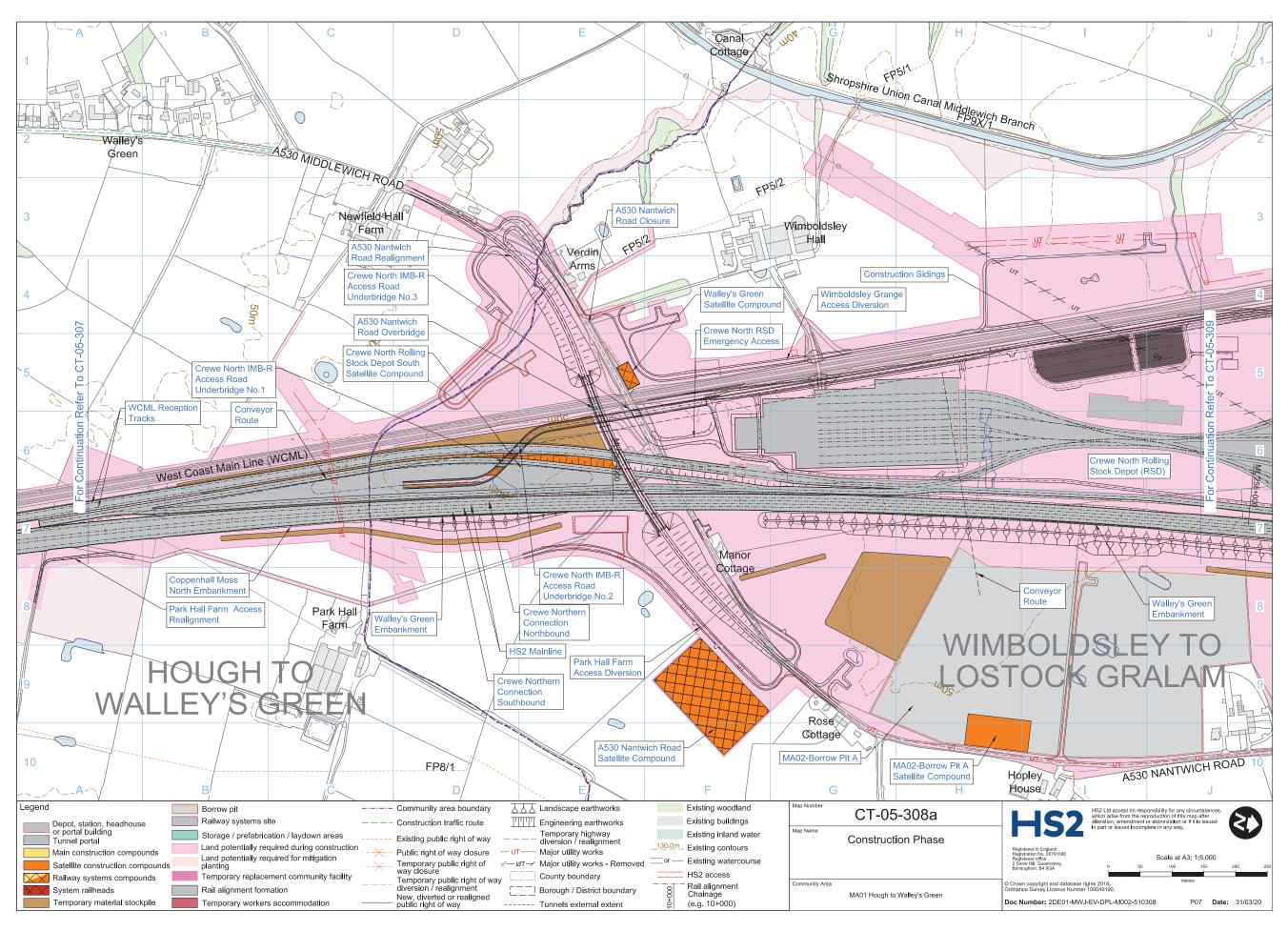
Proposed refinement (2020): North Crewe/Warmingham Moss South



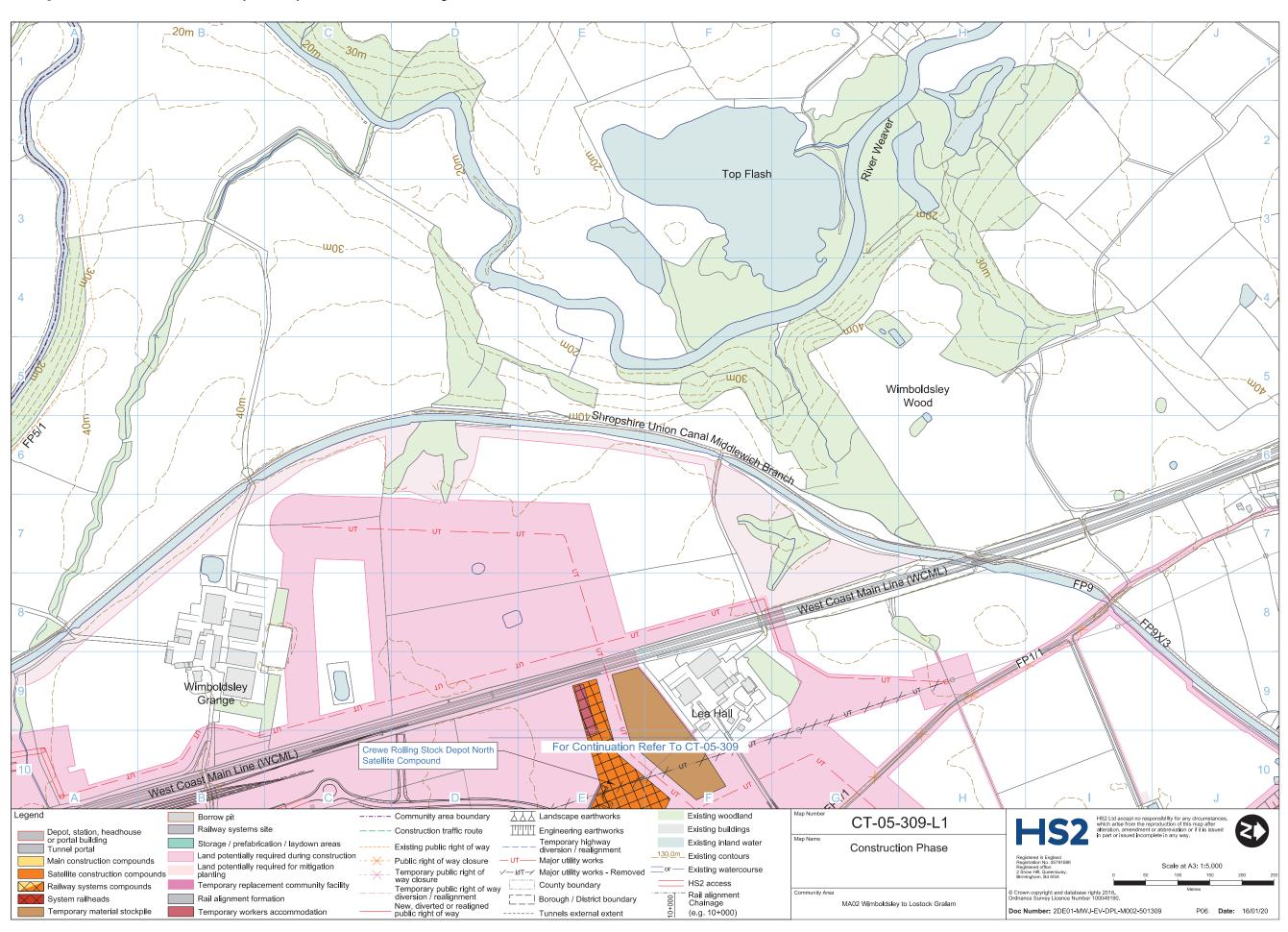
## Proposed refinement (2020): Crewe Northern Connection (Parkfield Farm)



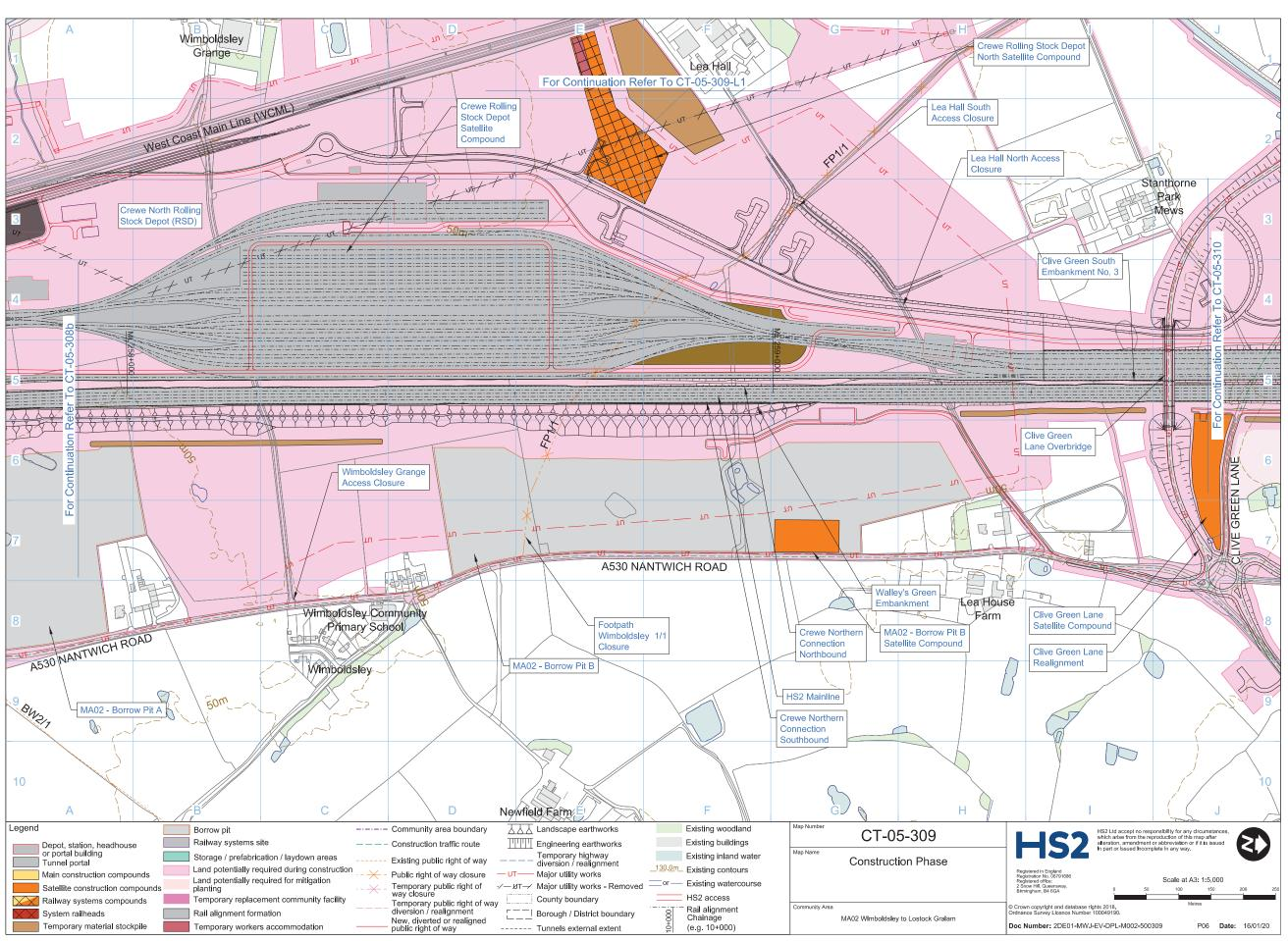
#### Proposed refinement (2020): Crewe North Rolling Stock Depot (Wimboldsley Hall)



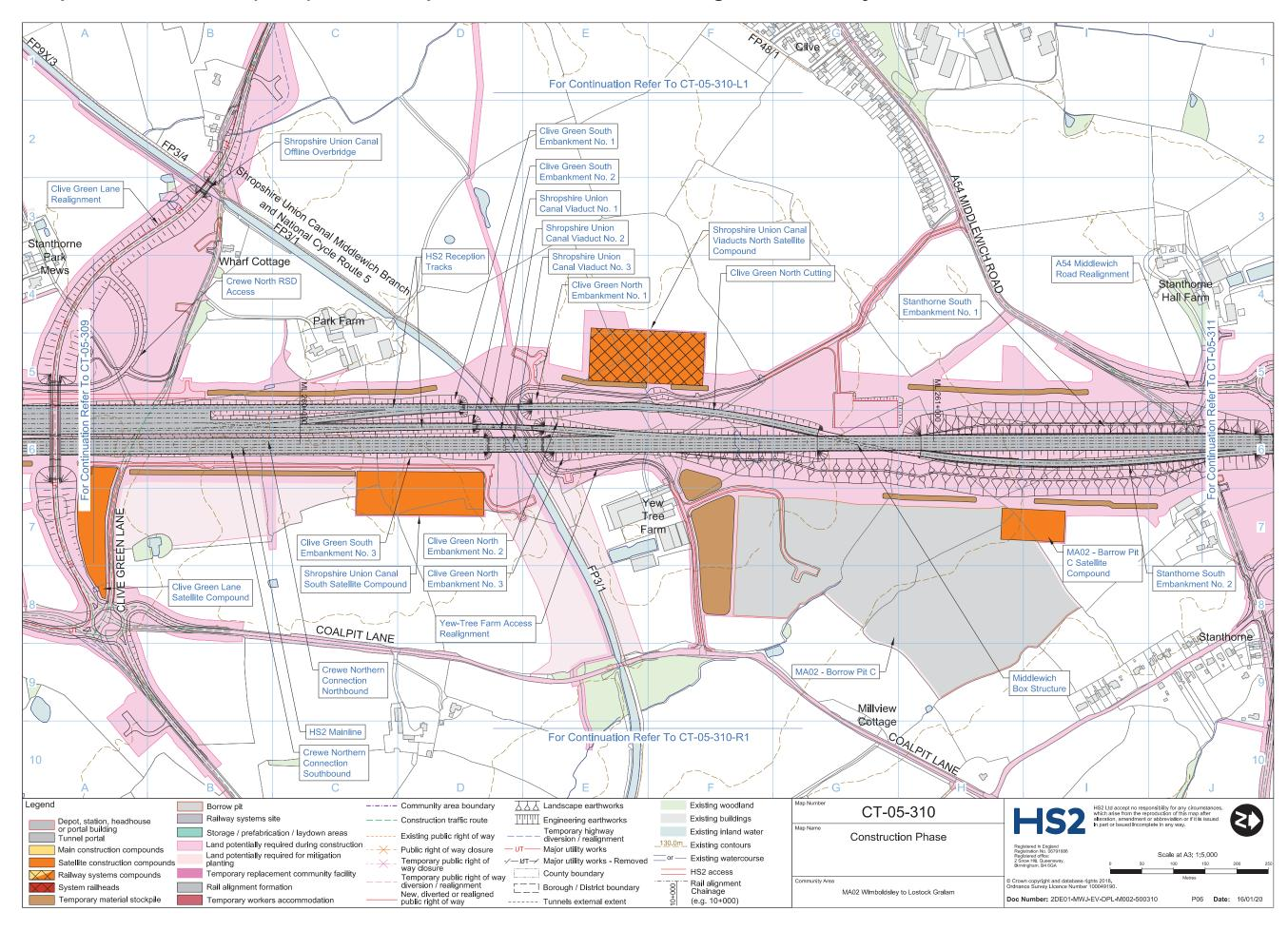
## Proposed refinement (2020): Wimboldsley Wood WCML



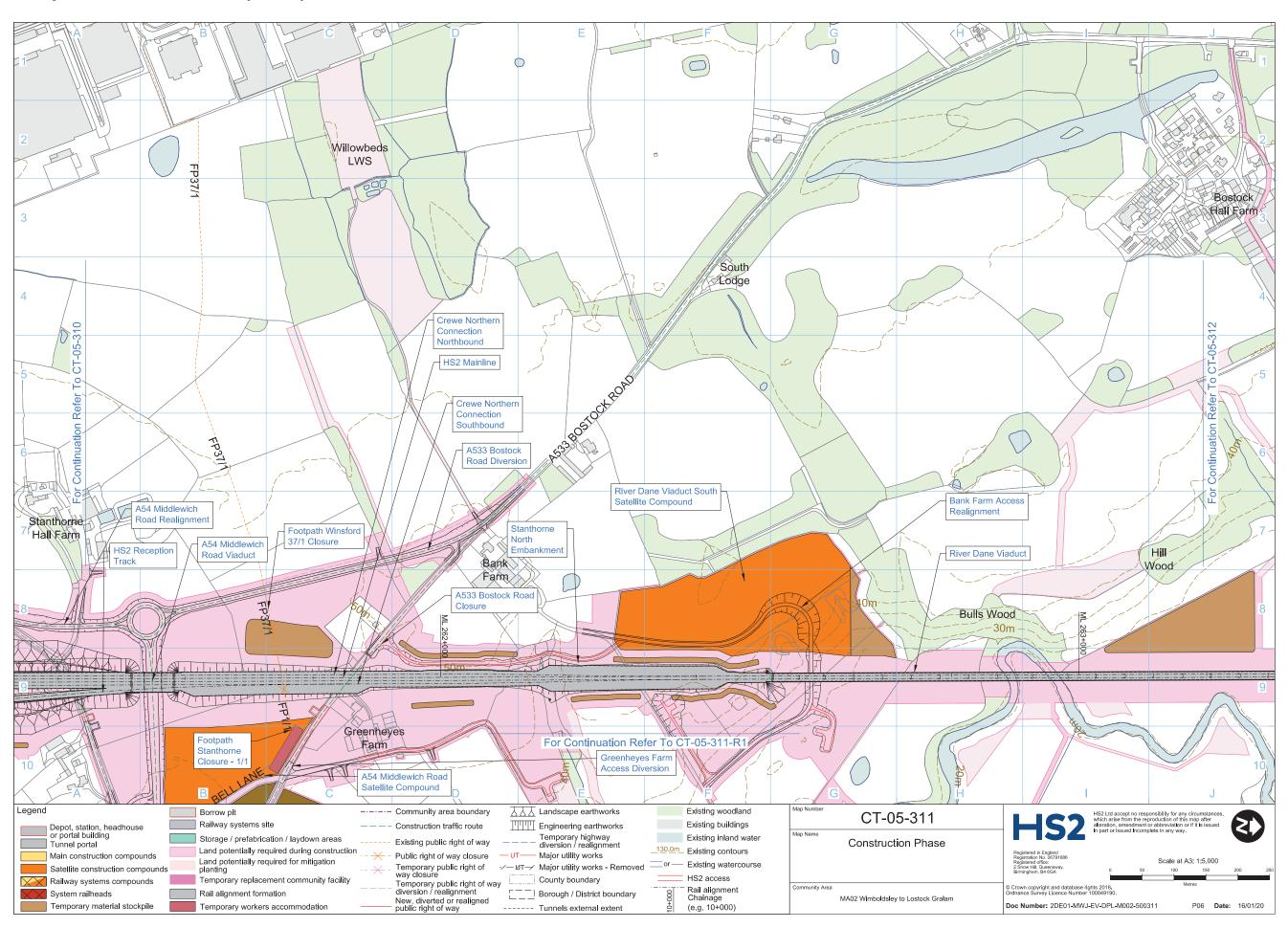
#### Proposed refinement (2020): Crewe Rolling Stock Depot Satellite Compound (Wimboldsley Community Primary School)



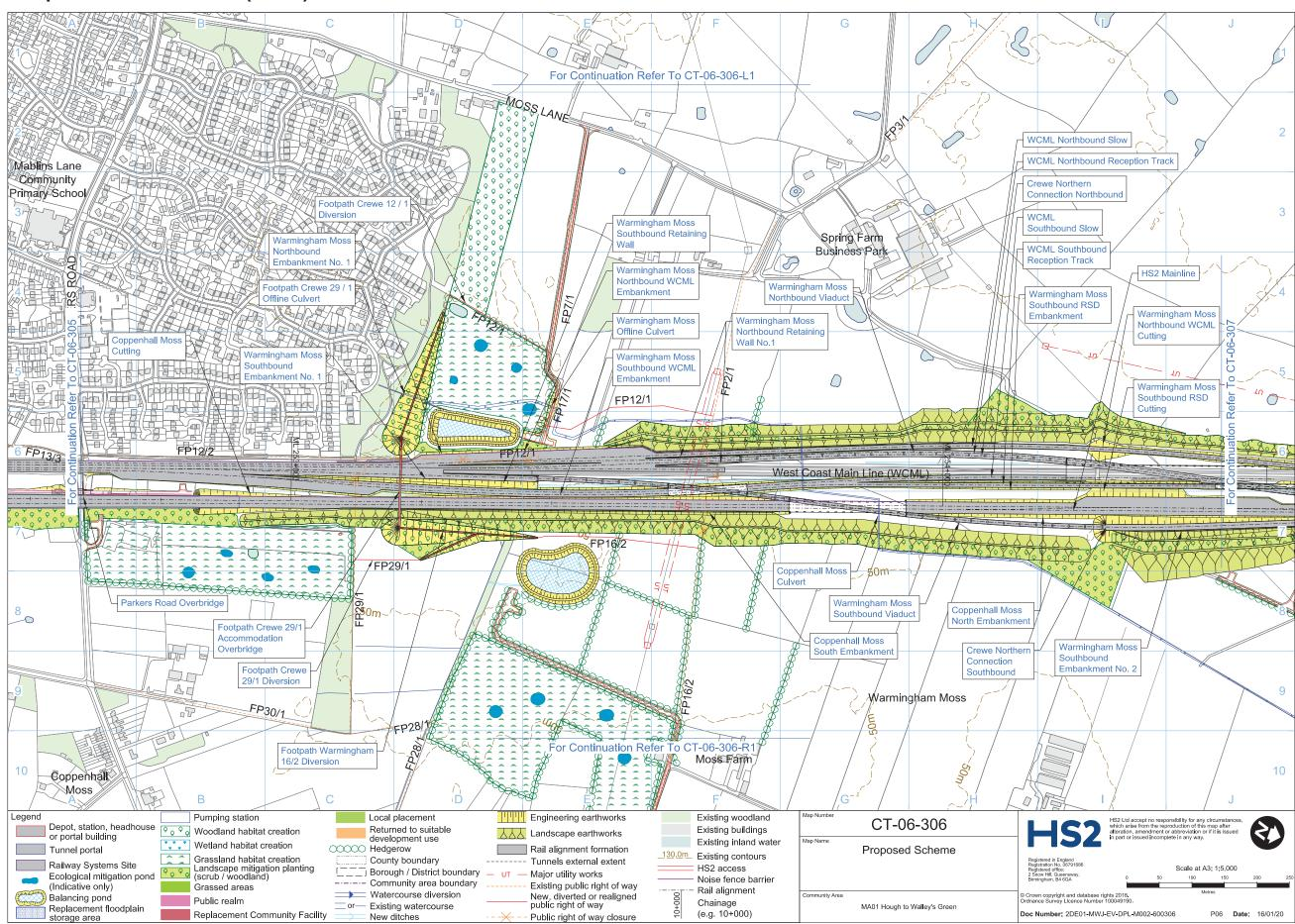
#### Proposed refinement (2020): HS2 Shropshire Union Canal Crossing, Wimboldsley



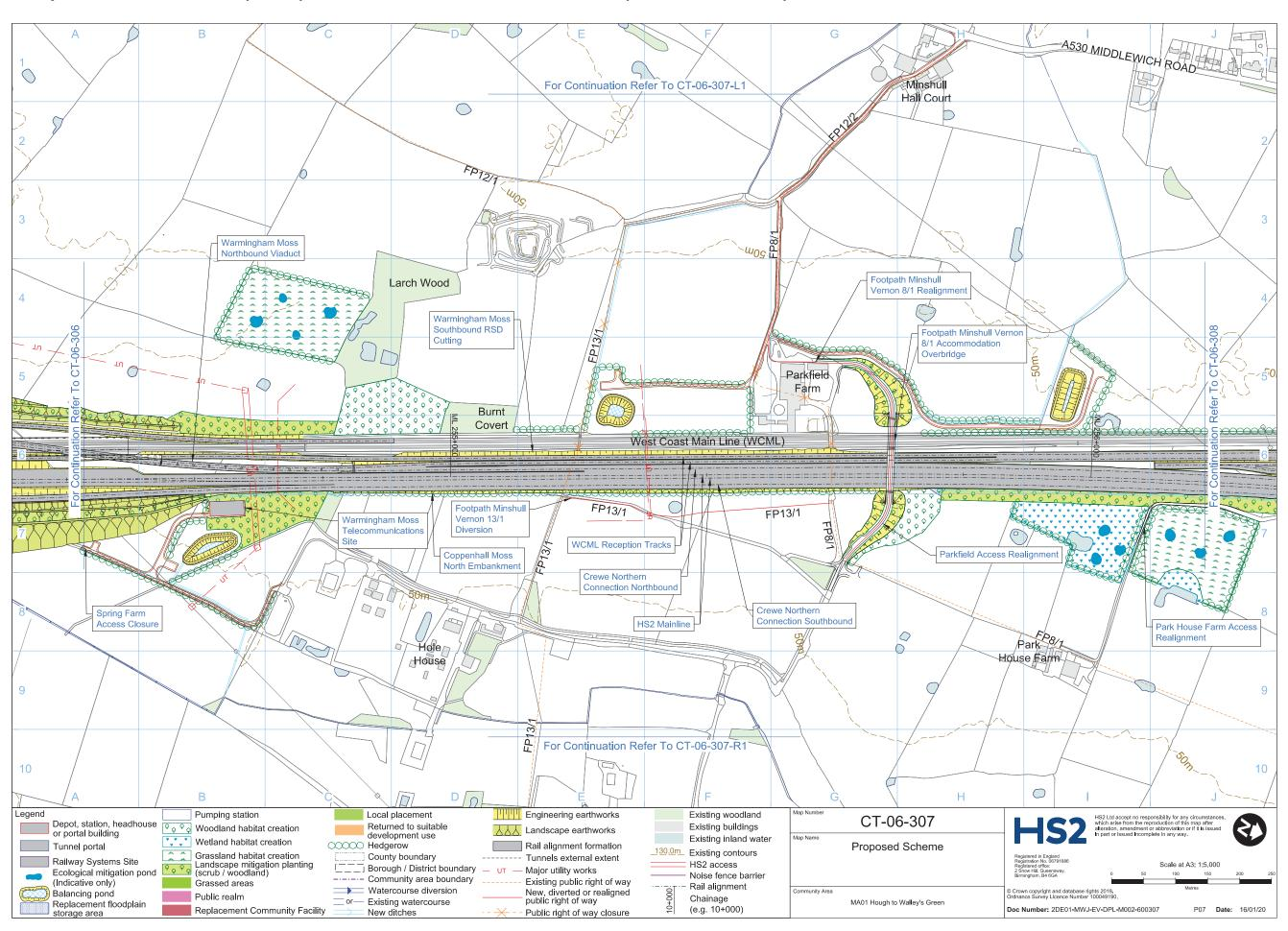
#### Proposed refinement (2020): River Dane Viaduct



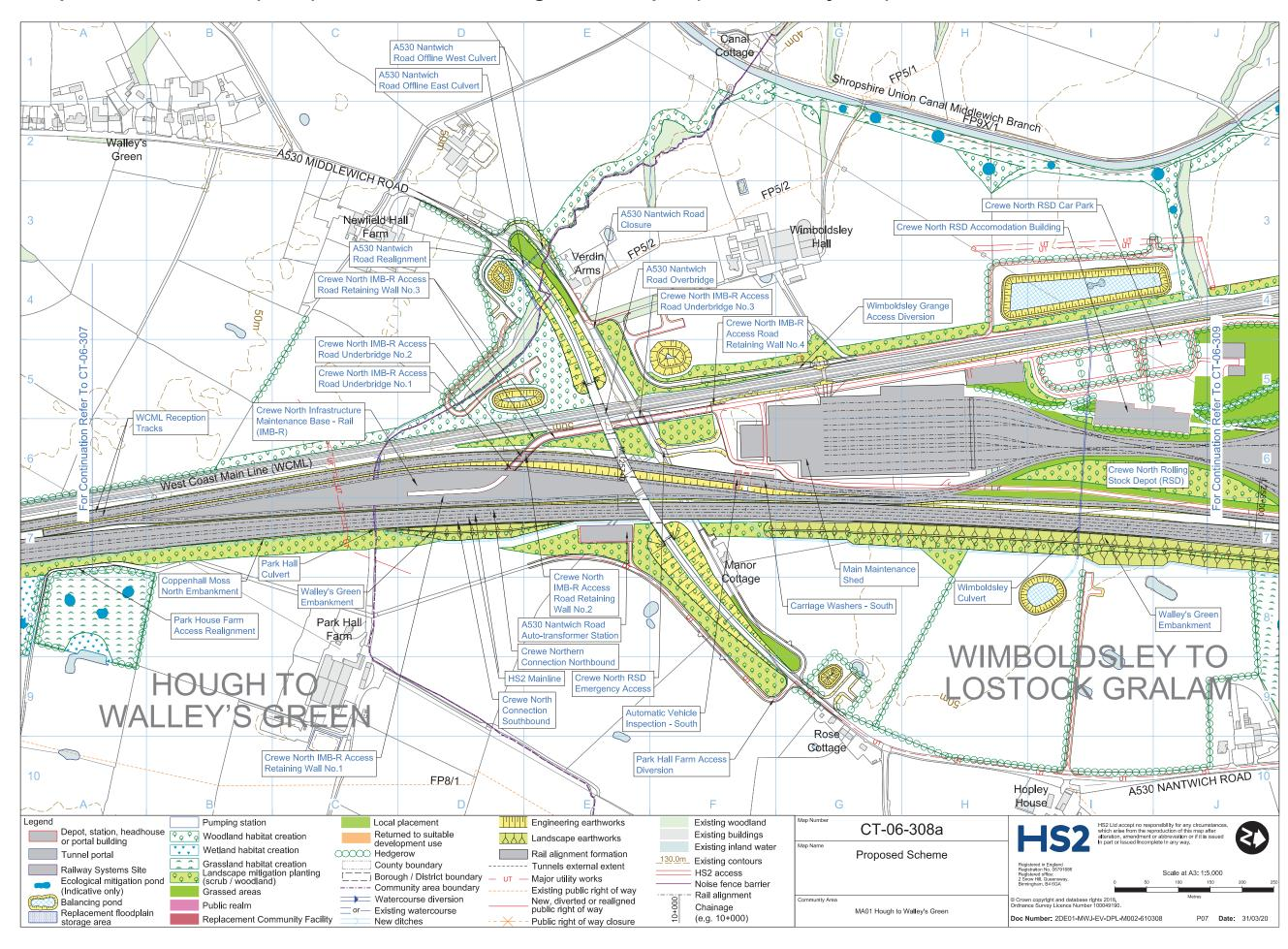
# 3.1.2 Operational phase plans: North Crewe town/Warmingham Moss South Proposed refinement (2020)



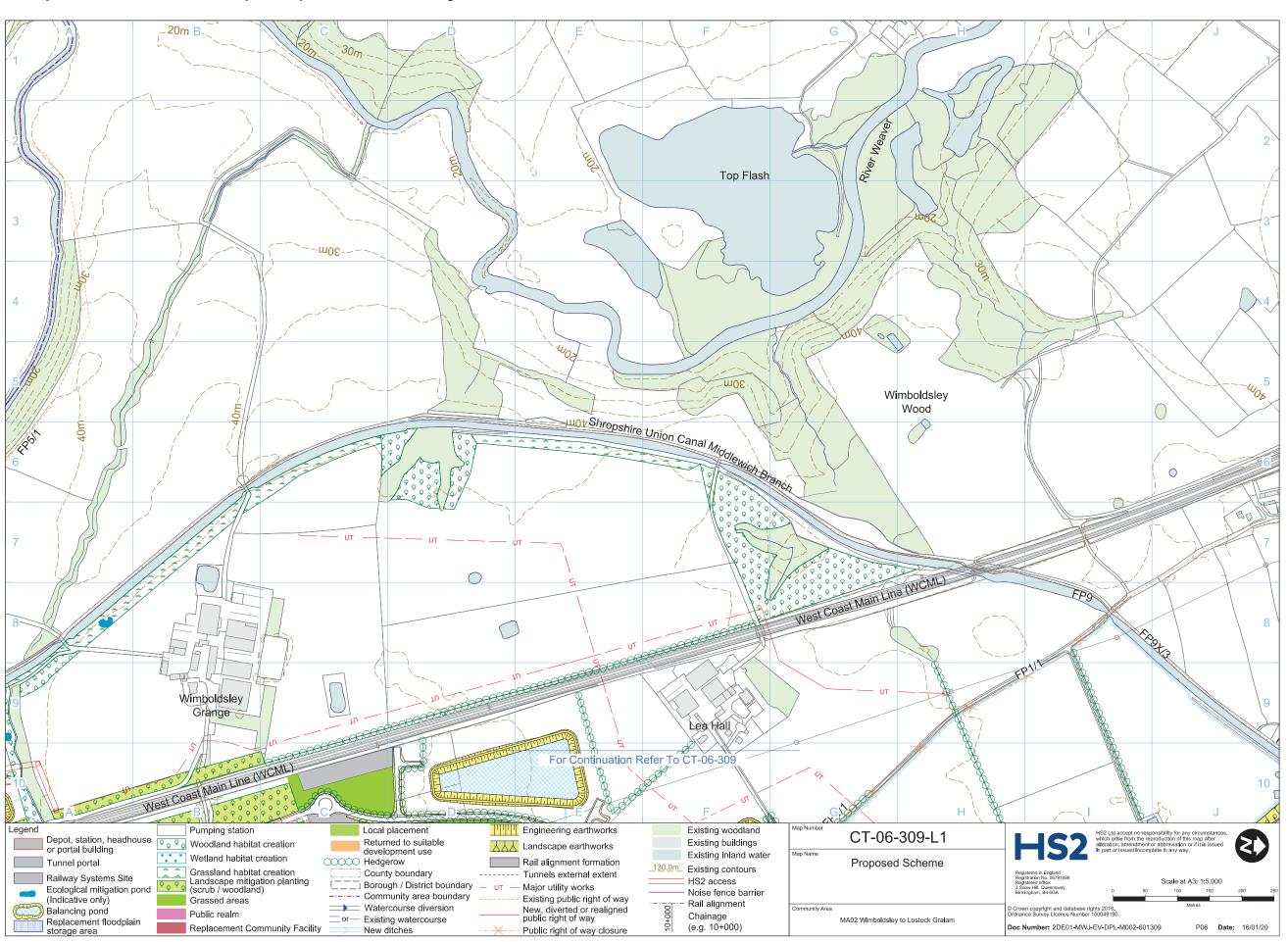
#### Proposed refinement (2020): Crewe Northern Connection (Parkfield Farm)



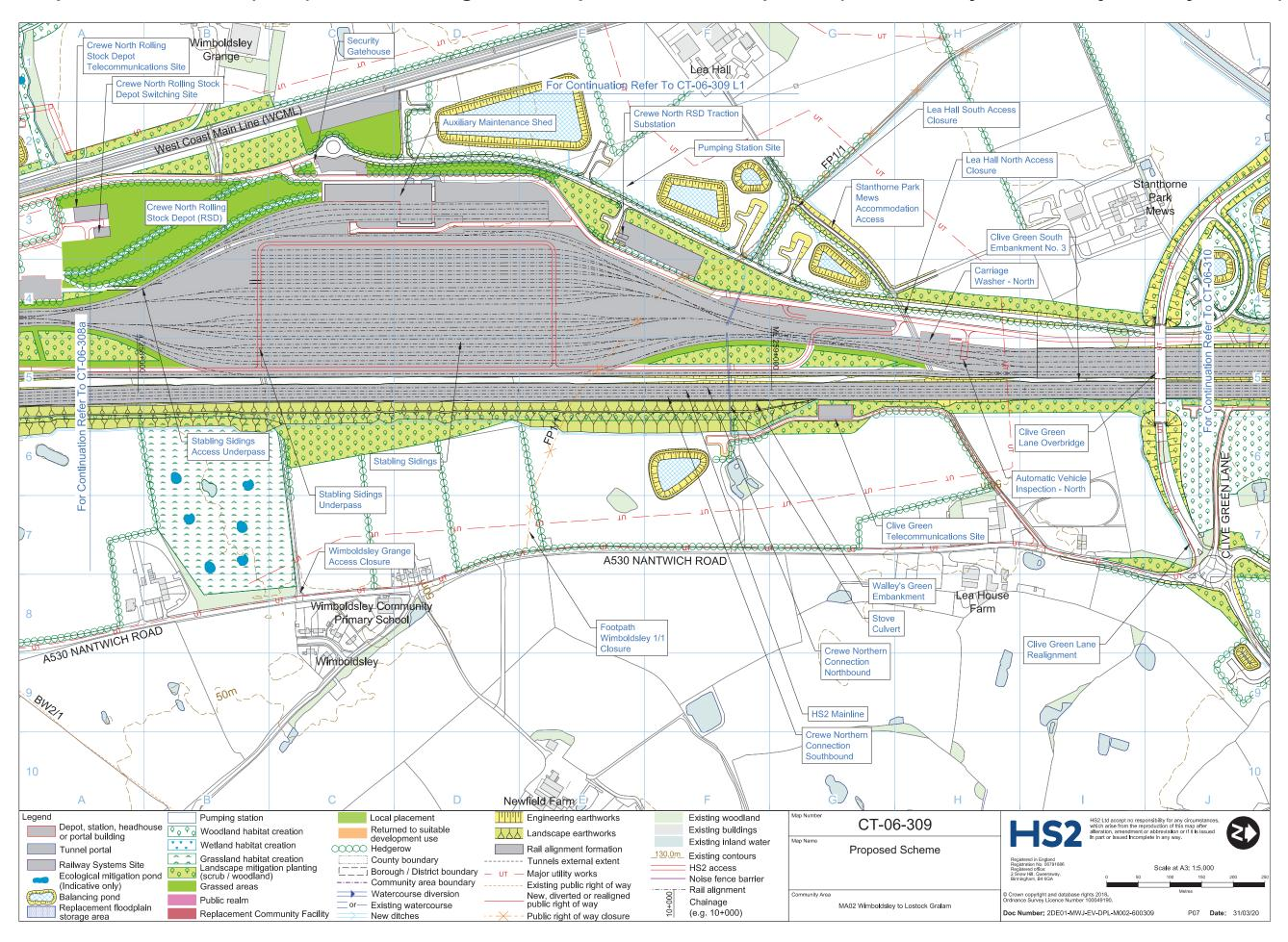
#### Proposed refinement (2020): Crewe North Rolling Stock Depot (Wimboldsley Hall)



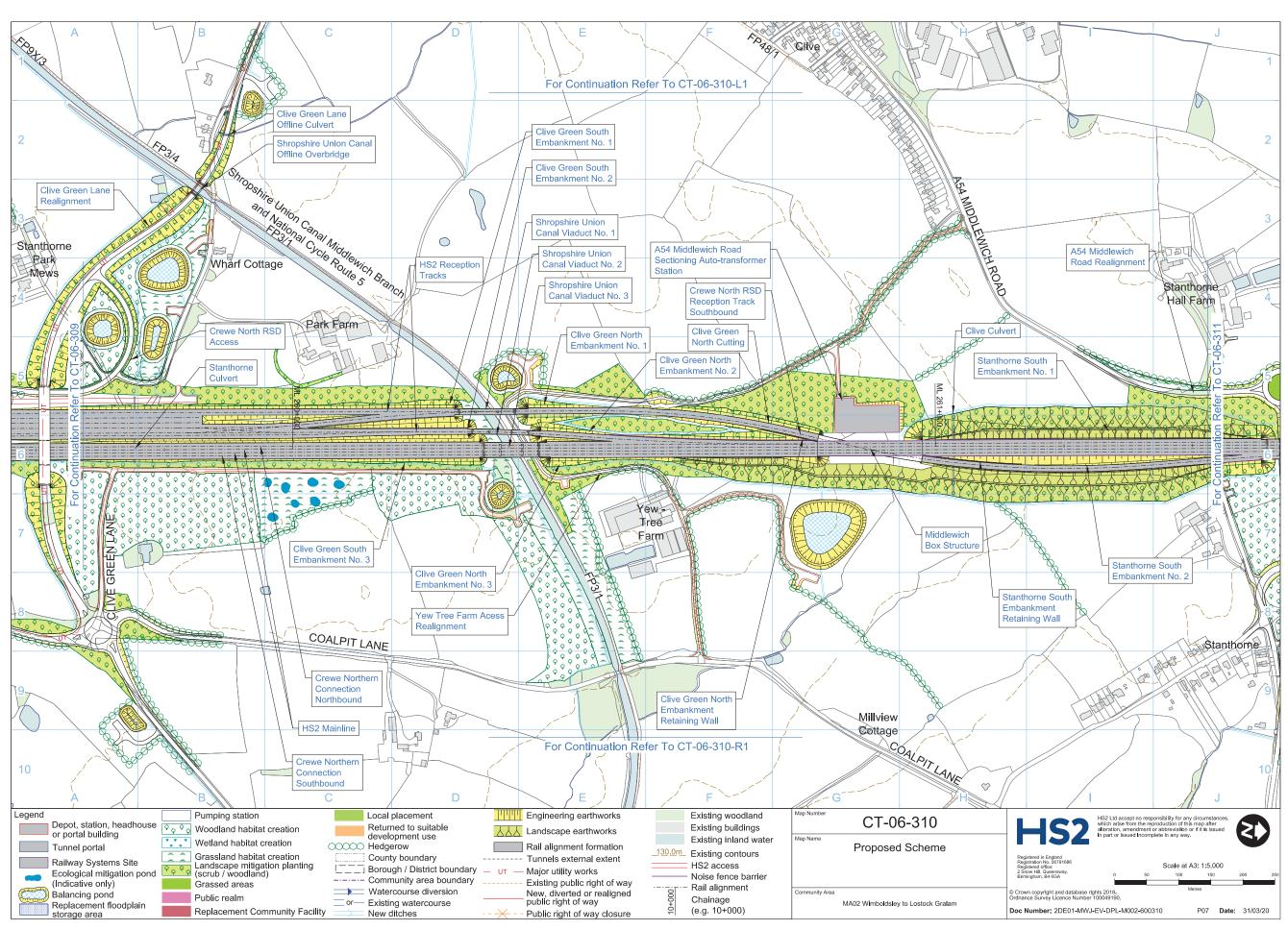
#### Proposed refinement (2020): Wimboldsley Wood WCML



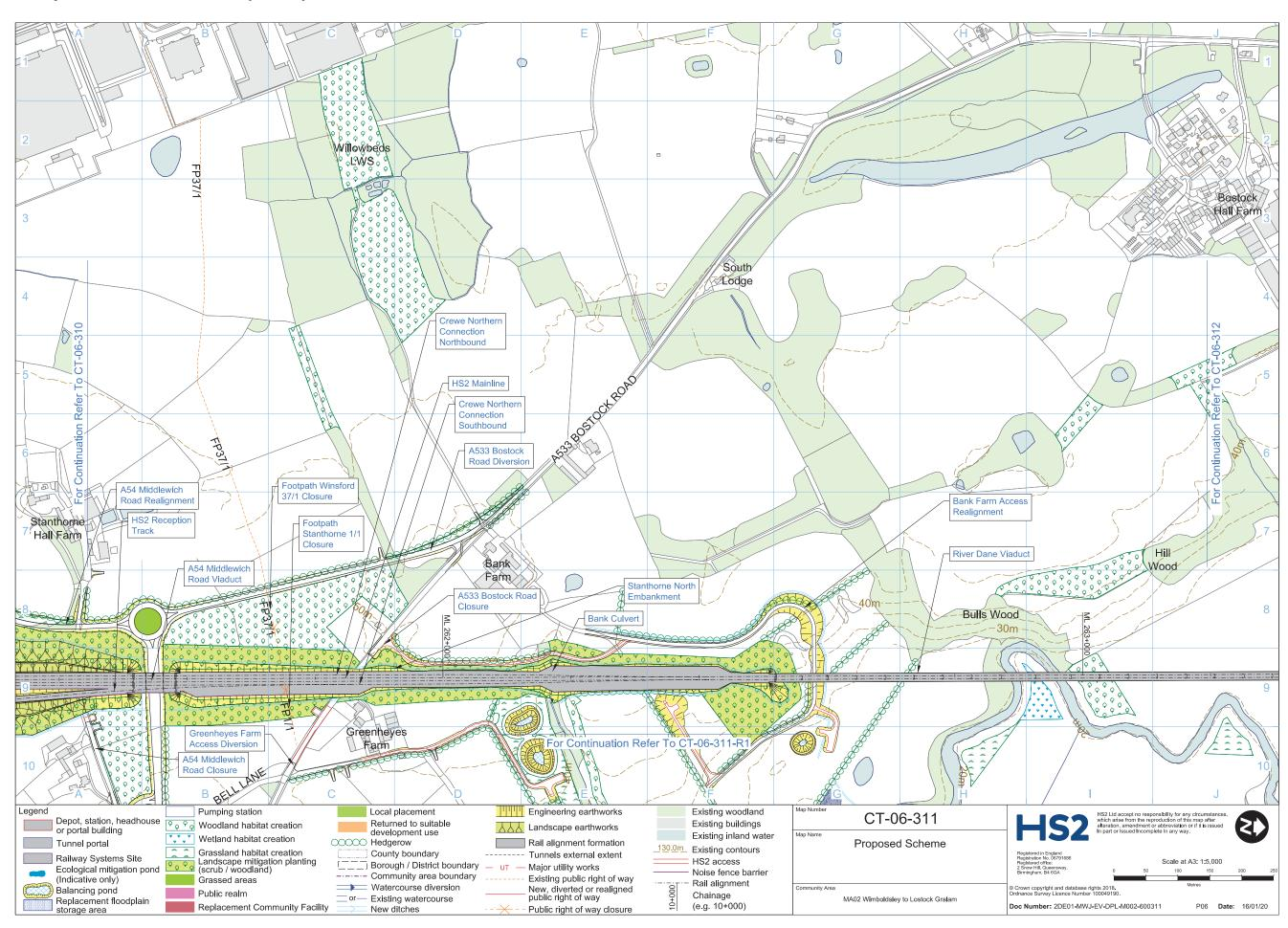
#### Proposed refinement (2020): Crewe Rolling Stock Depot Satellite Compound (Wimboldsley Community Primary School)



#### Proposed refinement (2020): HS2 Shropshire Union Canal Crossing, Wimboldsley



#### Proposed refinement (2020): River Dane Viaduct




#### 3.1.3 Visuations


## View East from Moss Lane/Leighton Footpath




## View east from Wimboldsley Footpath 1 and Stanthorne Footpath 3



## View east from Wimboldsley Footpath 5 adjacent to the Verdin Arms



## View east from Wimboldsley Footpath 9 close to Rookery Wood



## View west from A530, Nantwich Road north of Wimboldsley village



## View west from Parkers Road, Crewe



reator/Originator Neil Cooper Drawing No. 2DE01-MWJ-LS-DPH-M006-066008 P01

## View west from Stanthorne Footpath 3 along the Shropshire Union Canal



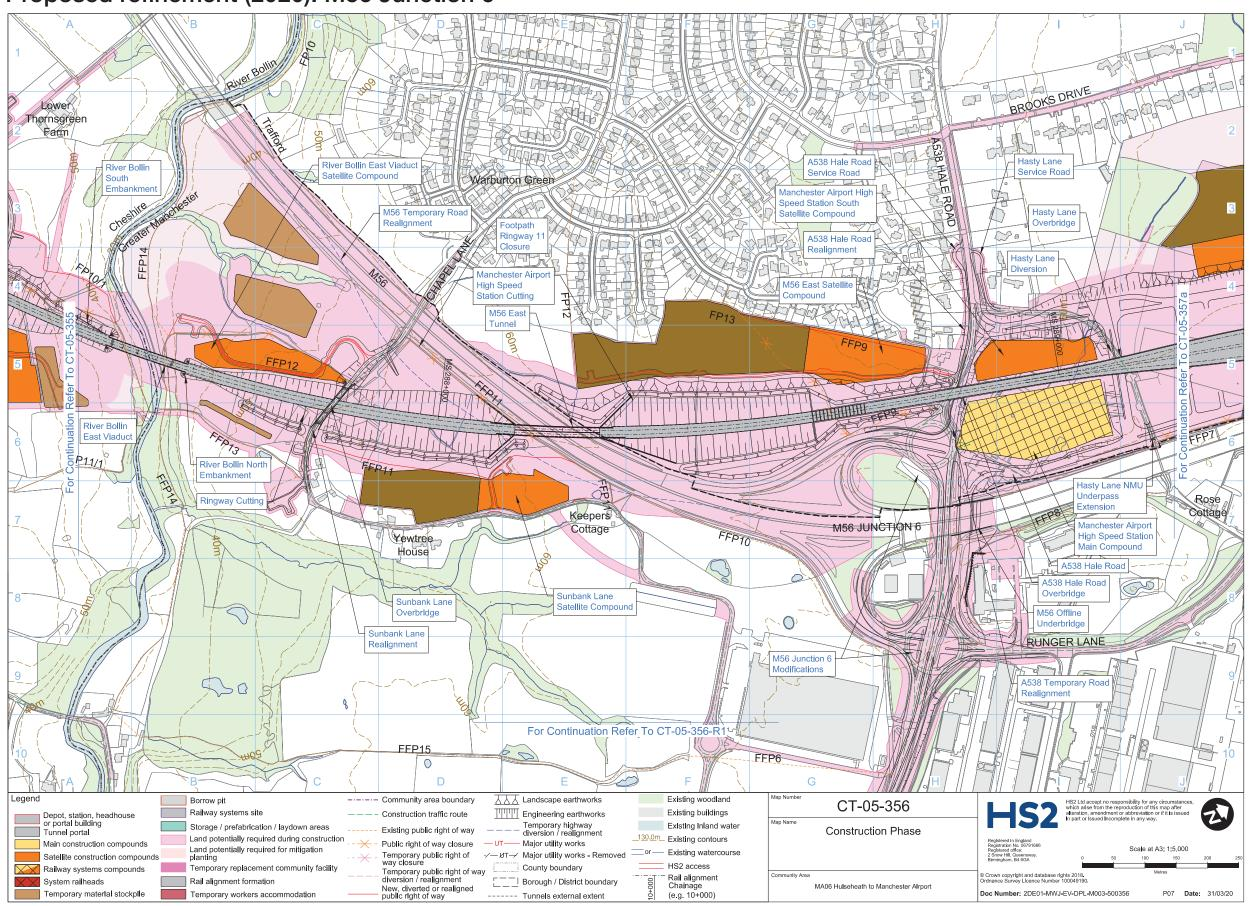
## View West from Warmingham Footpath 16



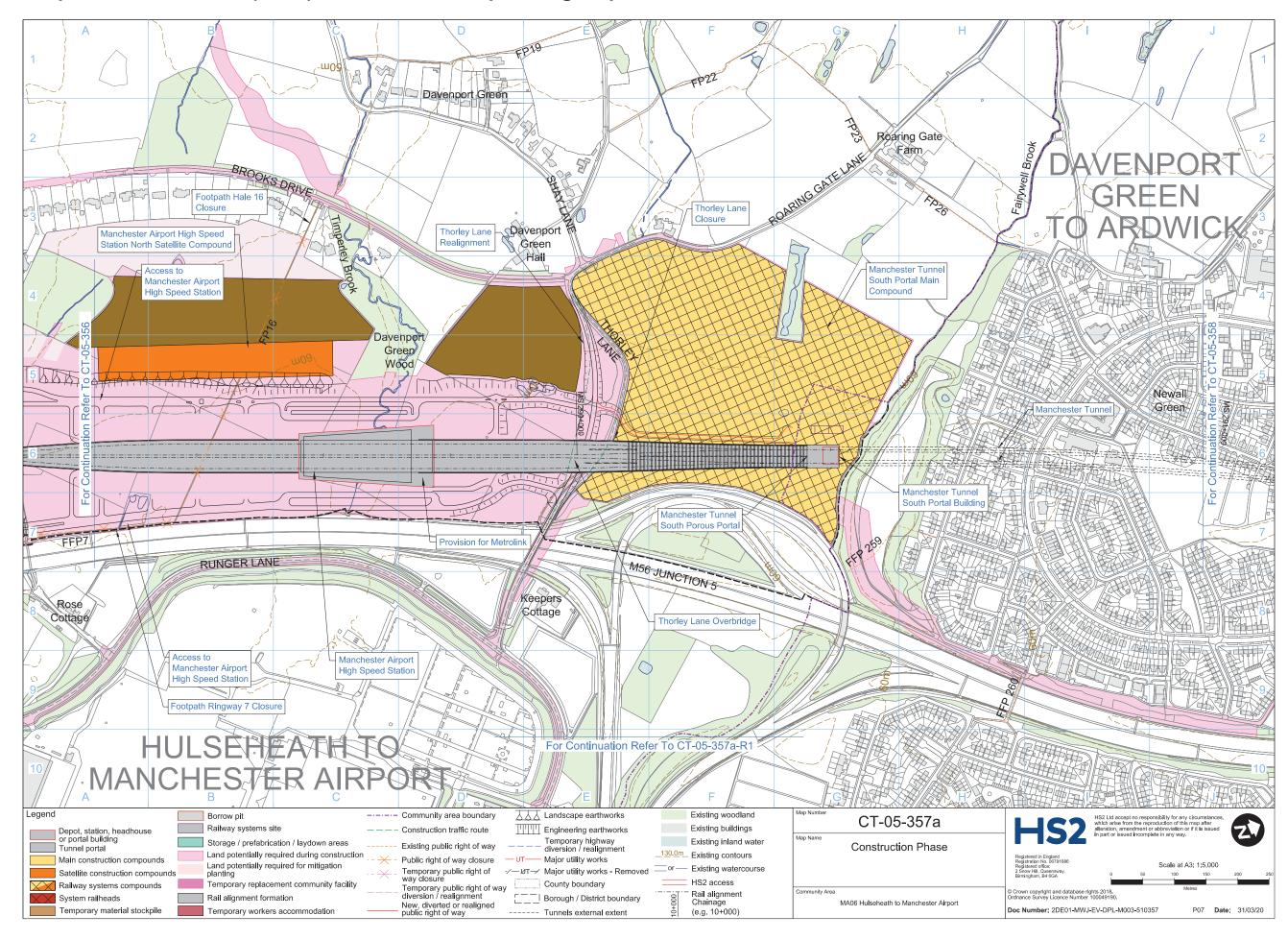
#### 3.2 Changes to the design of Manchester Airport High Speed station

#### 3.2.1 Construction Plans

Proposed refinement (2020): M56 Junction 6

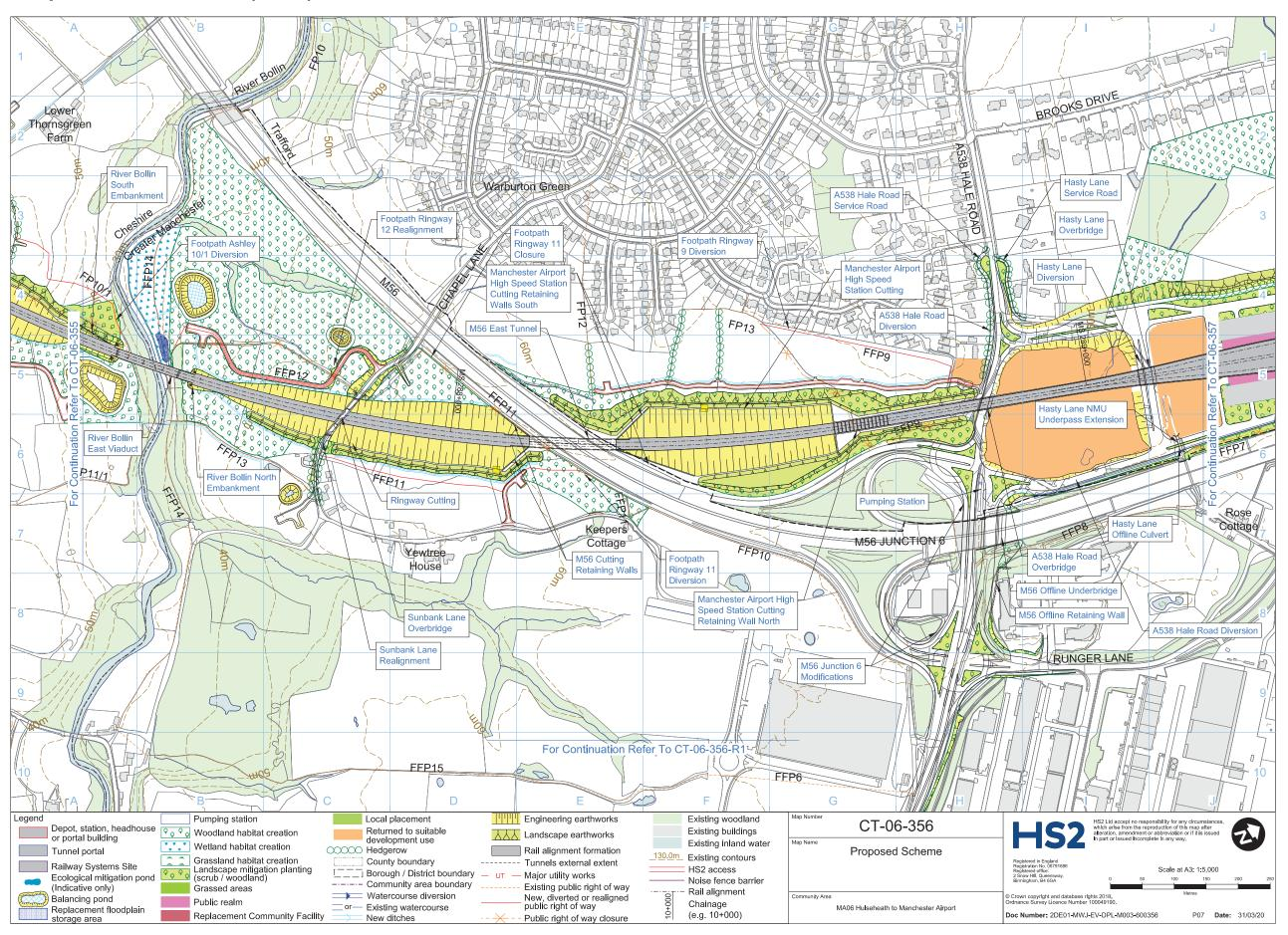


#### Proposed refinement (2020): Manchester Airport High Speed Station

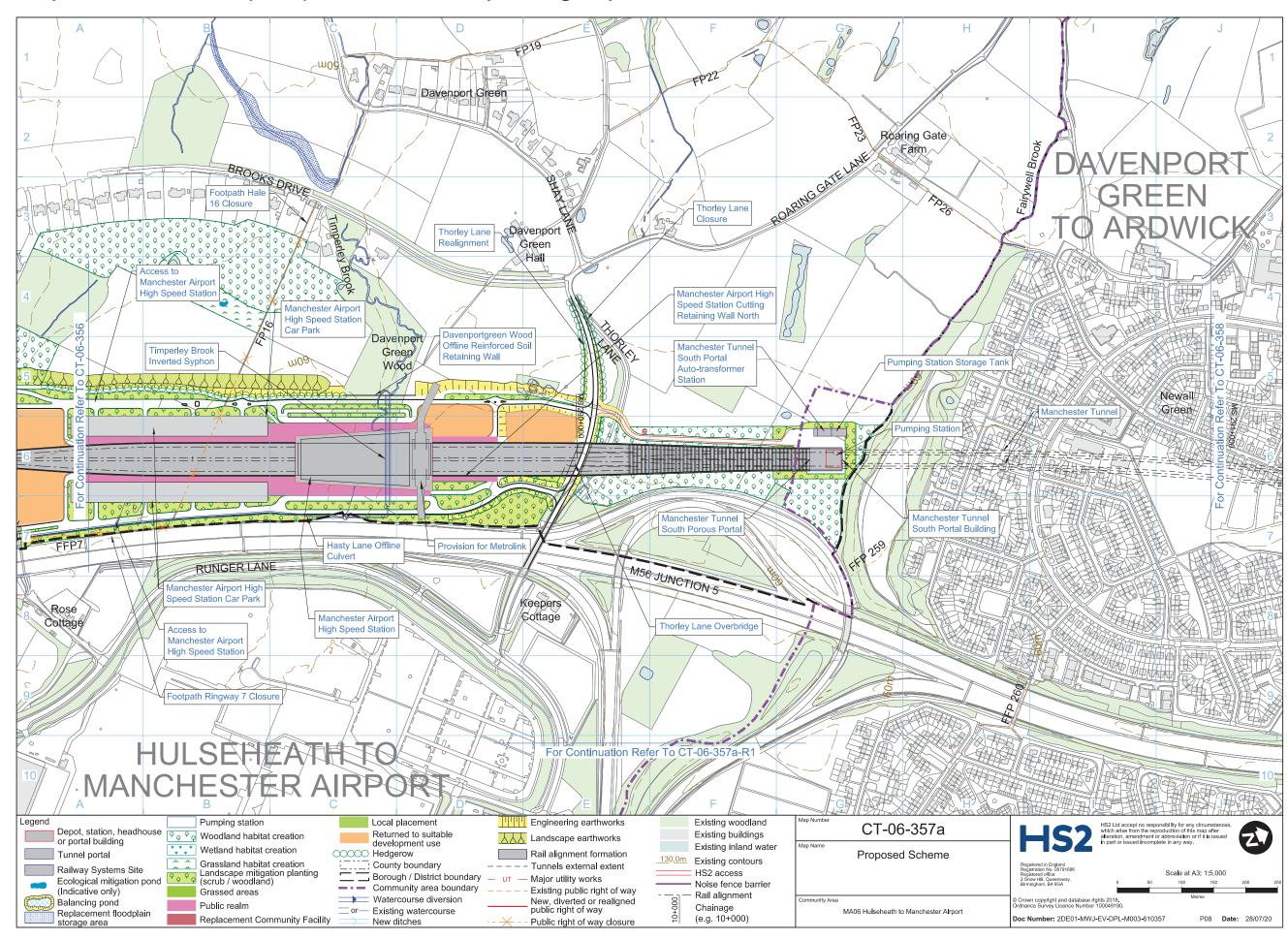


#### 3.2.2 Operational Plans

#### Proposed refinement (2020): M56 Junction 6



#### Proposed refinement (2020): Manchester Airport High Speed Station



## 3.2.3 Visualisations

#### View east from A538 Hale Road



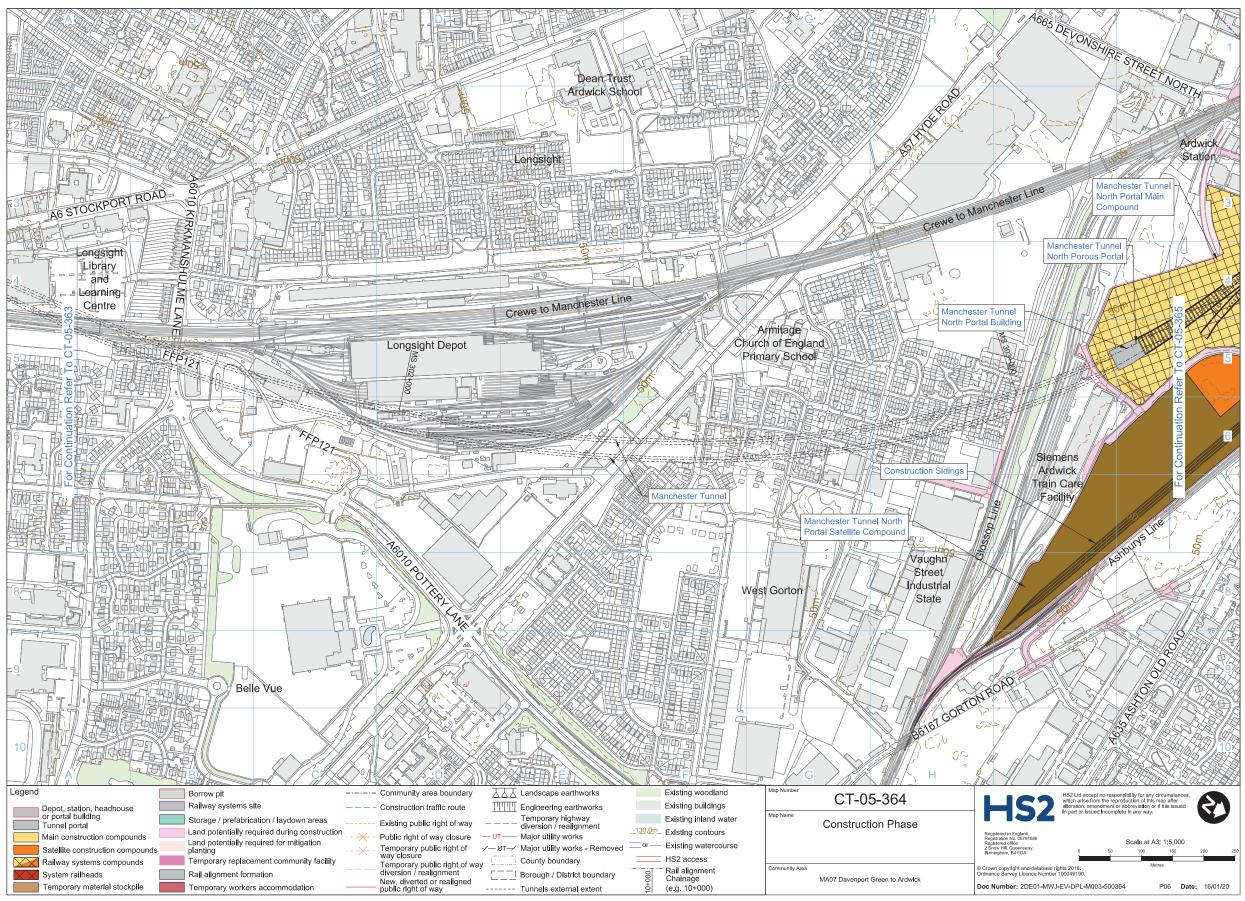
# View south and east from Hale Footpath 16 off Brooks Drive



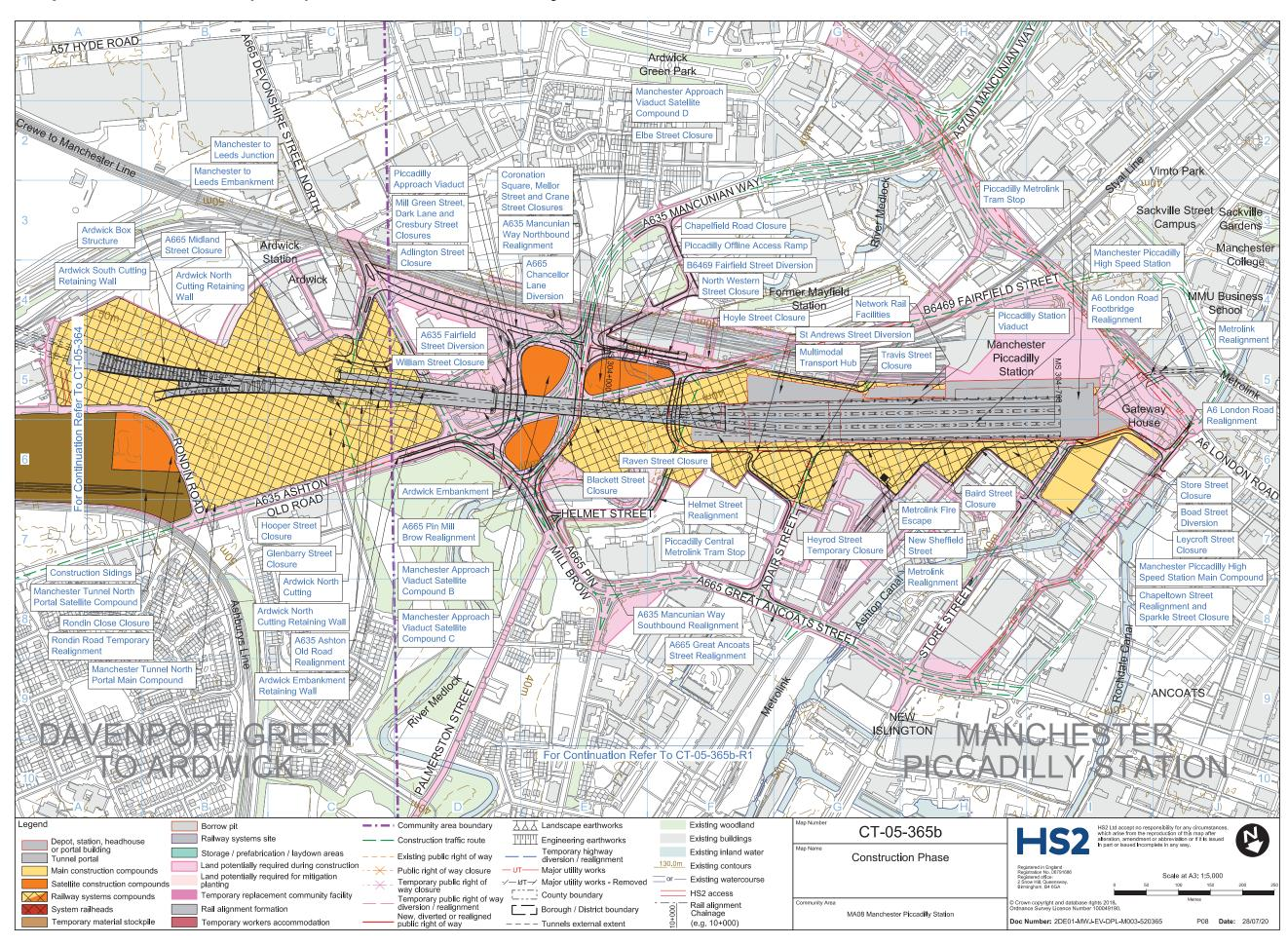
#### 3.3 Changes to the design around Manchester Piccadilly High Speed station

#### 3.3.1 Construction Plans

Proposed refinement (2020): Ardwick – West Gorton

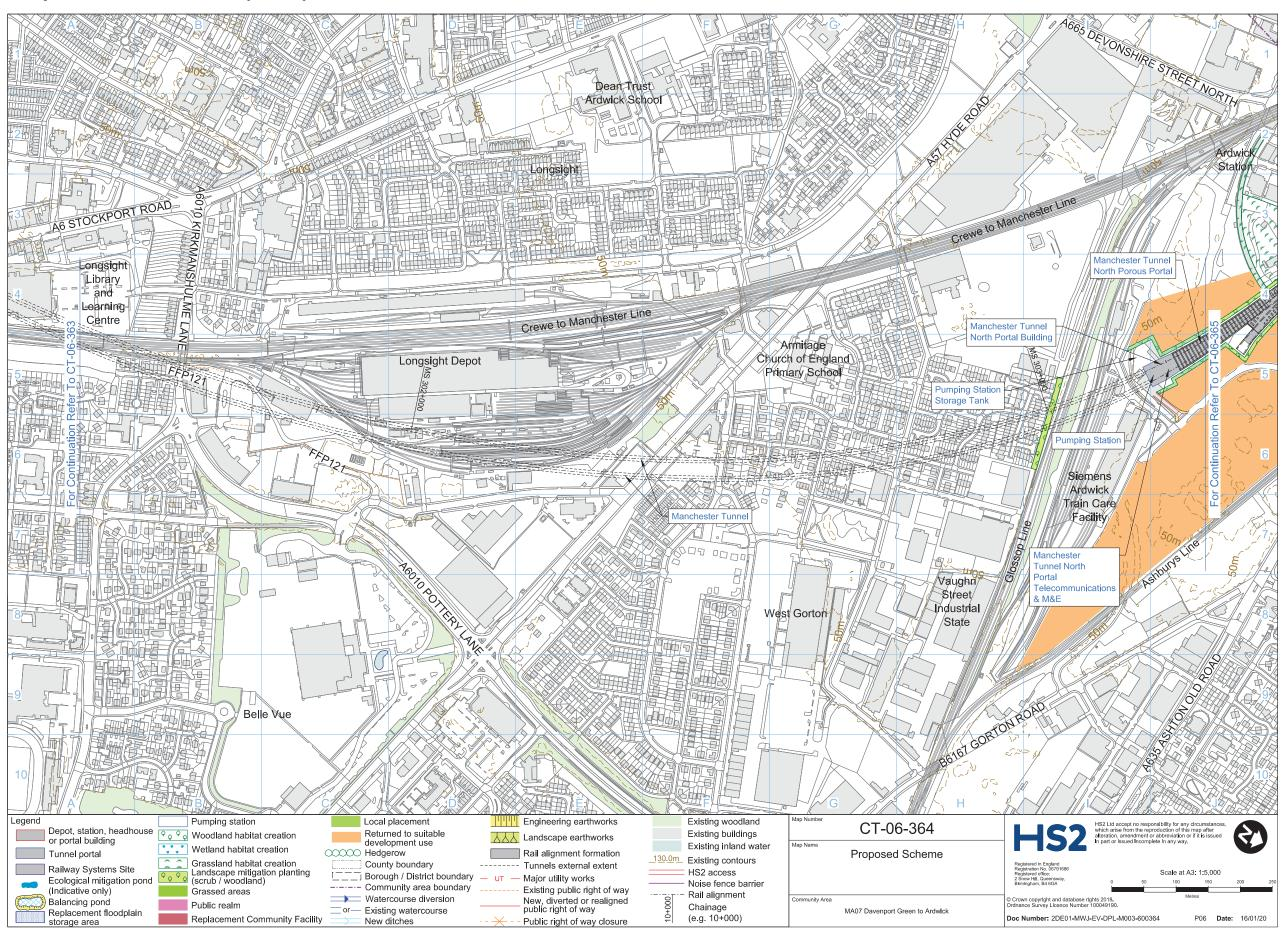


#### Proposed refinement (2020): Manchester Piccadilly Station

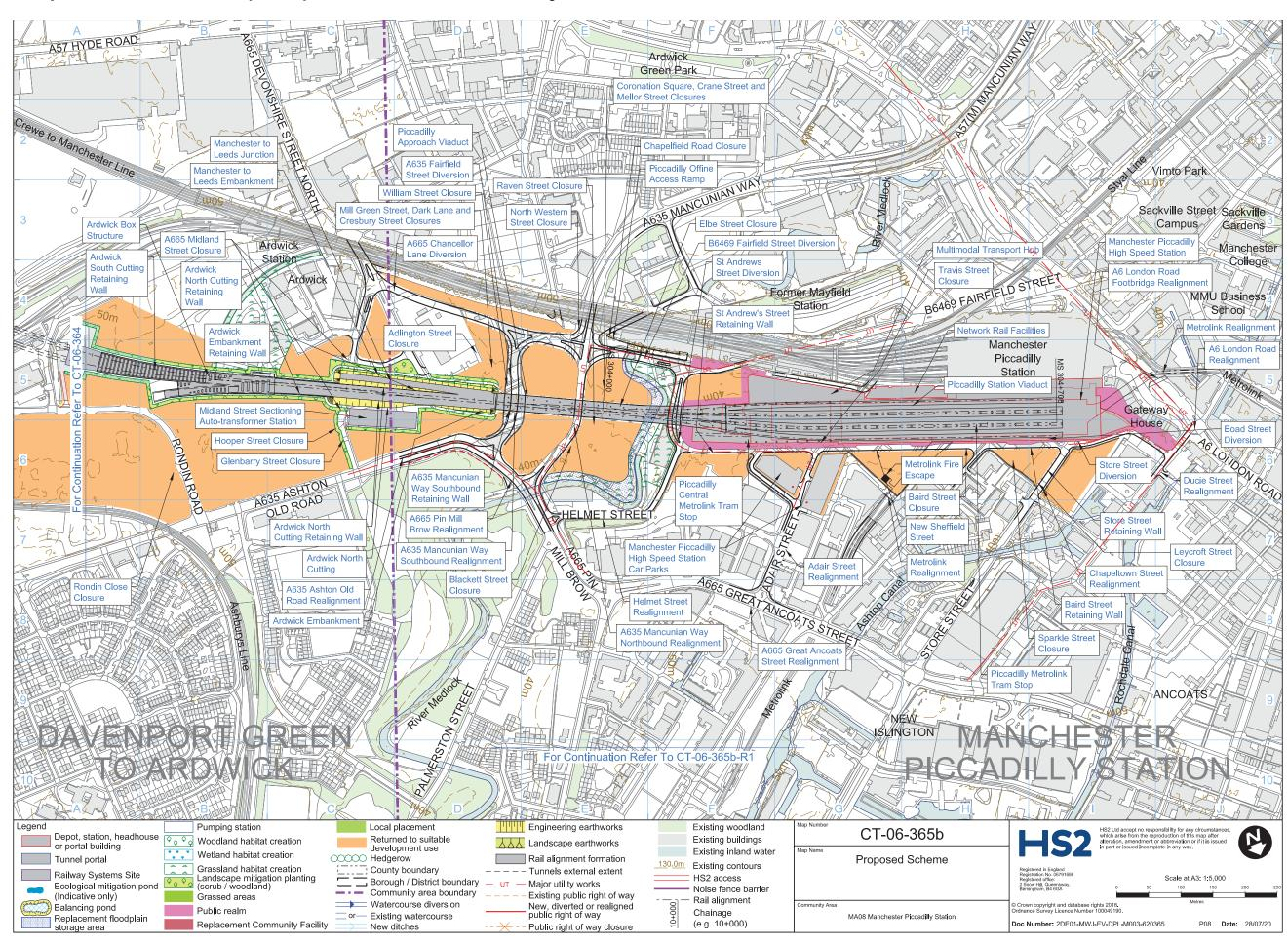


#### 3.3.2 Operational Plans

#### Proposed refinement (2020): Ardwick - West Gorton




#### Proposed refinement (2020): Manchester Piccadilly Station



#### 3.3.3 Visualisations

#### View south from A635 Ashton Old Road



# View south and west from Chapeltown Street



# Illustration: View south and west from Chapeltown Street



Technical Information

Description

This illustration captures the view south and west from Chapeltown Street illustrating the changes associated with Manchester Piccadilly station View south and west from




This drawing is provided for illustration purposes only to help inform the Design Refinement Consultation events. These are produced as a snapshot of the current work in progress as the Proposed Scheme may be subject to change through ongoing design development and in response to consultation At this scale, the illustration does not lend themselves to direct comparison out in the field:

ot o ition. on	HS2	
	Registered in England Registration No. 06791686 Registered office: 2 Snow Hill, Queensway, Birmingham, B4 6GA	
	Creator/Originator	
	MMM IV (Mott MooDonald and MSD Jair	

Zone	Project/Contract			
Manchester Piccadilly Station	CDES Area 1 (CE1)			
Design Stage	Discipline/Function			
Hybrid Bill - Interim Preliminary Design	Environmental			
Drawing Title	Drawn	Checked	Approved	
Illustration Produced For The Design Refinement	AHO	CPA	С	GI
	Date	Scale	Size	
Consultation 2 - View south and west from	12/08/2020	NTS	<i>A</i>	1
Chapeltown Street	Drawing No.	•		Rev.
)	2DE01-MW	J-EV-DSK-M005-0660	101	P01

#### View south from Ducie Street



## Illustration: View south from Ducie Street



Technical Information

Description


This illustration captures the view south from Store Street illustrating the change: associated with Manchester Piccadilly station

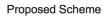
This drawing is provided for illustration purposes only to help inform the Design Refinement Consultation events. These are produced as a snapshot of the current work in progress as the Proposed Scheme may be subject to change through onging design development and in response to consultation. At this scale, the illustration does not lend themselves to direct comparison.


shot et to Itation. rison	HS2
	Registered in England Registration No. 06791686 Registered office: 2 Snow Hill, Queensway, Birmingham, B4 6GA
	Creator/Originator  MW JV (Mott MacDonald and WSP Joint \

Project/Contract			
CDES Area 1 (CE1)			
Discipline/Function			
Environmental			
Drawn Checked Approved			
AHO	CPA	CGI	
Date	Scale	Size	
. 12/08/2020 NTS		A	.1
Drawing No.			Rev.
2DE01-MWJ	-EV-DSK-M005-0660	02	P01
	Discipline/Function  Drawn  AHO  Date  12/08/2020  Drawing No.	CDES Area 1 (CE1	CDES Area 1 (CE1)

#### View south from Store Street







Technical Information

Description

View south from Store Street.

This visualisation captures the view south from Store Street illustrating the changes accepted with Manchester Piecedilly station.

Key Plan

This visualisation is provided for illustration purposes only to help inform the Design Refinement Consultation events. These are produced as a snapshot of the current work in progress as the Proposed Scheme may be subject to change through one in design design development and in response to consultation.

Where mitigation planting is proposed it has been shown as newly planted stock at Year 1 of operation, which would mature and establish over time.

For the Hybrid Bill submission, Volume 5 of the supporting Environmental Statement will present a full visual limpact assessment of representative viewpoints. To further inform the visual limpact assessment, a number of verifiable photomortages will be produced from selected viewpoints to simulate the likely visual change that would result from the Proposed Scheduring construction, at Year 1, and/or at Year 15.


s to direct comparison
Creatori
MW

HS2

MW JV (Mott MacDonald and WSP Joint \	/enture)
Creator/Originator	
Registered in England Registration No. 06791686 Registered office: 2 Snow Hill, Queensway, Birmingham, B4 6GA	

Zone	Project/Contract			
Manchester Piccadilly Station		CDES Area 1 (CE	1)	
Design Stage	Discipline/Function			
Hybrid Bill - Interim Preliminary Design		Environmental		
Drawing Title	Drawn	Checked	Approved	
Visualisation Produced For The Design Refinement	AHO	CPA	С	GI
Visualisation Floduced For The Design Relinement	Date	Scale	Size	
Consultation 2 - View south from Store Street.	04/08/2020	1:1	<i>A</i>	<b>\1</b>
	Drawing No.	-		Rev.
	2DE01-MW	J-EV-DPH-M005-066	013	P02

## Illustration: View south from Store Street



Technical Information

Description


This illustrations captures the view south from Ducie Street illustrating the changes associated with Manchester Piccadilly station


Access Ac

This drawing is provided for illustration purposes only to help inform the Design Refinement Consultation events. These are produced as a snapshot of the current work in progress as the Proposed Scheme may be subject to change through ongoing design development and in response to consultation. At this scale the illustration do not lend themselves to direct comparison



Zone	Project/Contract			
Manchester Piccadilly Station	CDES Area 1 (CE1)			
Design Stage	Discipline/Function			
Hybrid Bill - Interim Preliminary Design	Environmental			
Drawing Title	Drawn	Checked	Approved	
Illustration Produced For The Design Refinement	AHO	CPA	C	:GI
	Date	Scale	Size	
Consultation 2 - View south from Ducie Street.	12/08/2020	NTS	1	<b>A</b> 1
	Drawing No.	1		Rev.
	2DE01-MWJ-EV-DSK-M005-066003		86003	P01





HS2
Registered in England

MW JV (Mott MacDonald and WSP Joint Venture)

Project/Contract			
C	CDES Area 1 (CE1	I)	
Discipline/Function			
Environmental			
Drawn	Checked	Approved	
AHO	CPA	С	GI
Date	Scale	Size	
04/08/2020	1:1	Δ.	11
Drawing No.			Rev.
2DE01-MWJ	-EV-DPH-M005-0660	15	P02
	Discipline/Function  Drawn  AHO  Date  04/08/2020  Drawing No.	CDES Area 1 (CE*   DisciplineFunction	CDES Area 1 (CE1)

# Illustration: View west from Baird Street/Portugal Street East



Technical Information

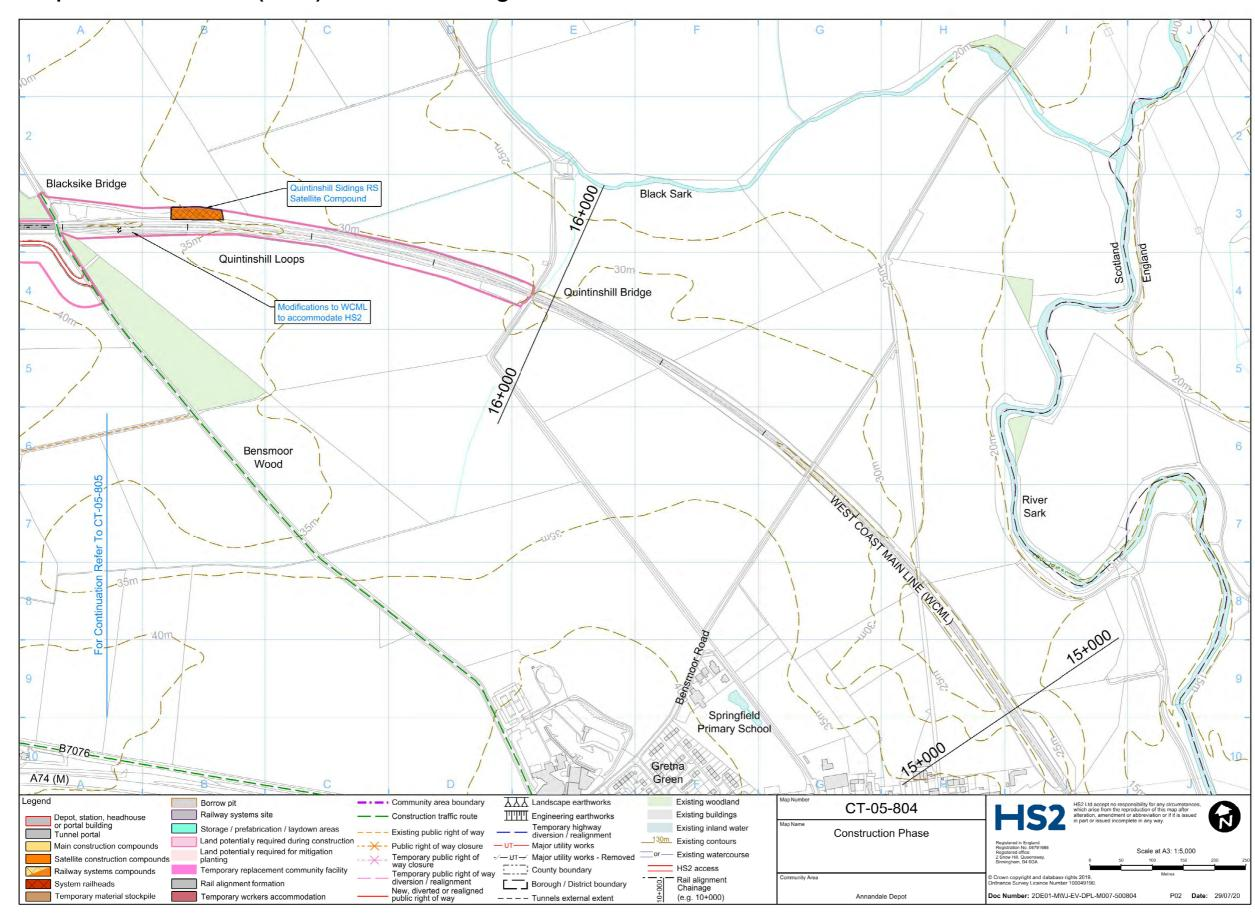
e hot t to Itation. ison	HS2
	Registered in England Registration No. 06791686 Registred office: 2 Snow Hill, Queensway, Birmingham, B4 6GA

Zone	Project/Contract			
Manchester Piccadilly Station	CDES Area 1 (CE1)		1)	
Design Stage	Discipline/Function			
Hybrid Bill - Interim Preliminary Design	Environmental			
Drawing Title	Drawn	Checked	Approved	
Illustration Produced For The Design Refinement	AHO	CPA	С	GI
	Date	Scale	Size	
Consultation 2 - View west from Baird Street/	12/08/2020	NTS	A1	
Portugal Street East	Drawing No.	1		Rev.
1 100	2DE01-MWJ-EV-DSK-M005-066004			P0

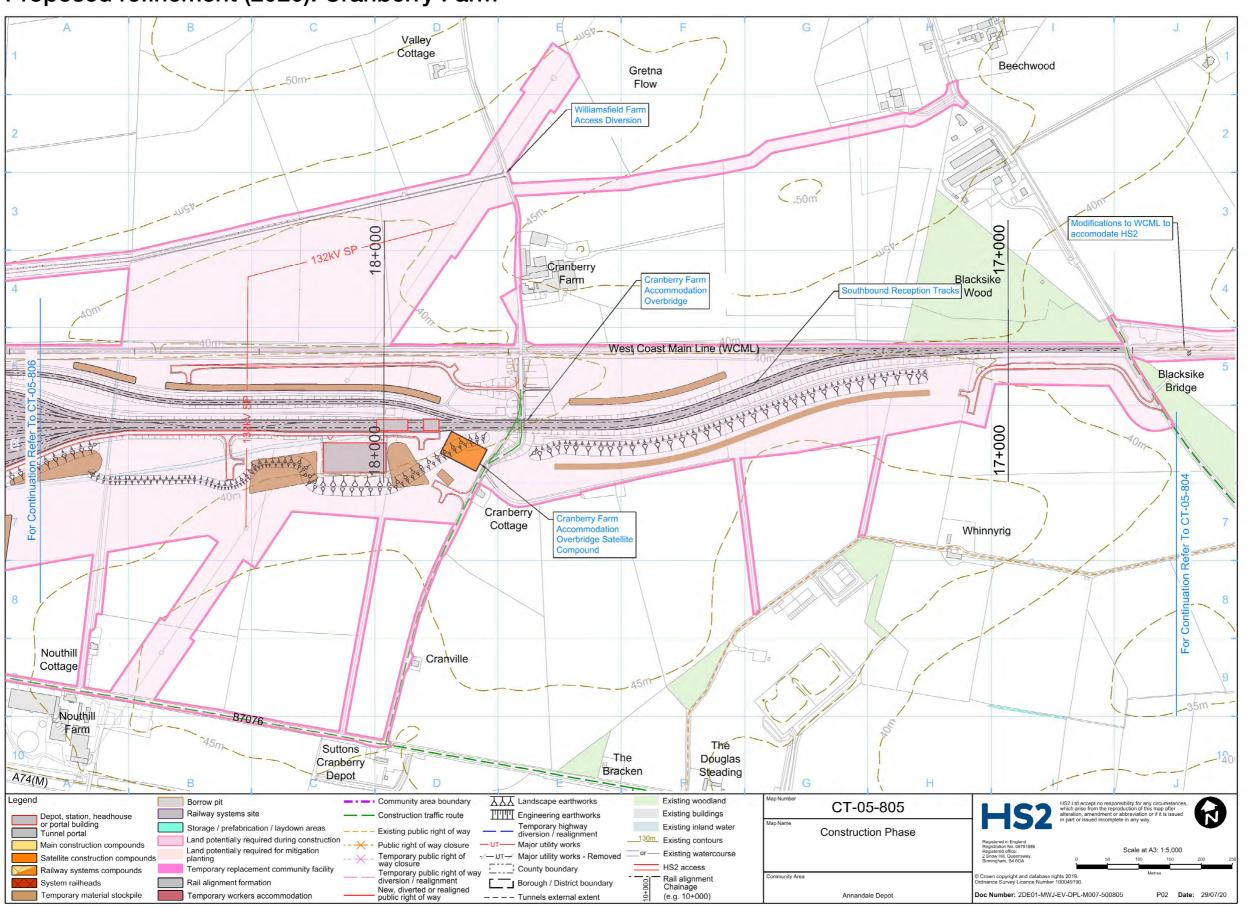
#### 3.4 Train stabling facility at the proposed Annandale Depot, Dumfries and Galloway

#### 3.4.1 Construction Plans

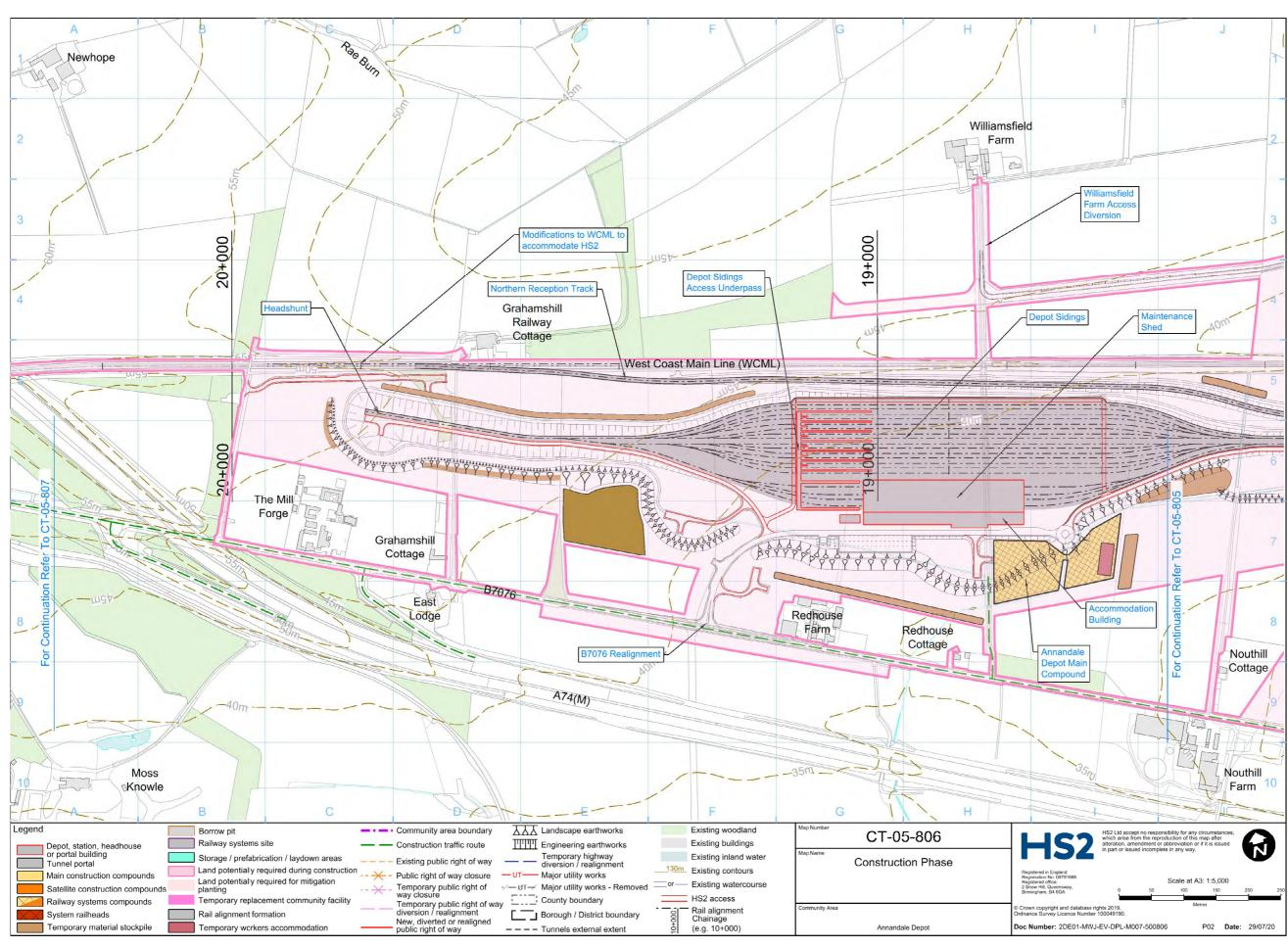
# Proposed refinement (2020): Blacksike Bridge



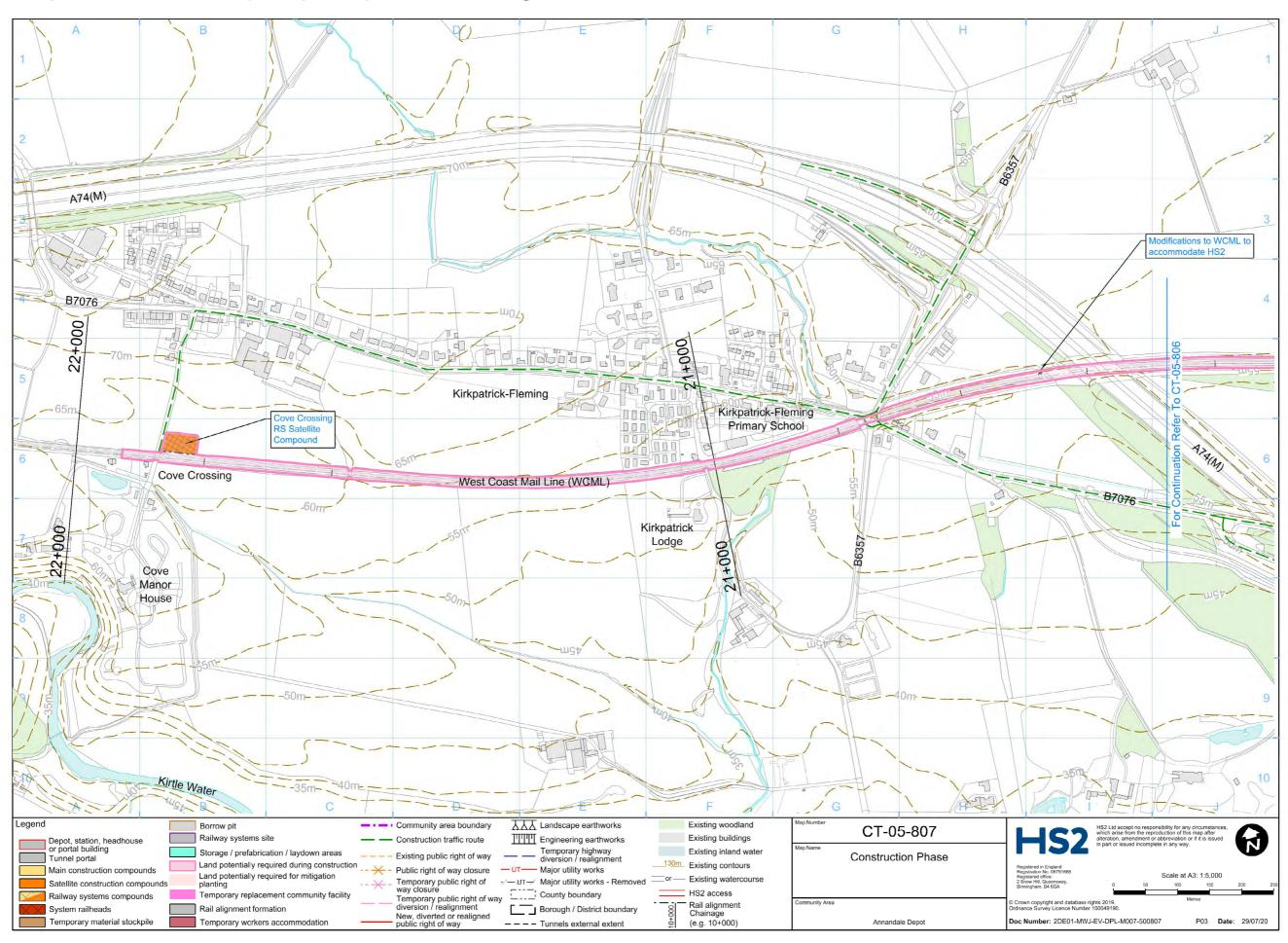
### Proposed refinement (2020): Cranberry Farm



### Proposed refinement (2020): Train stabling facility at the proposed Annandale depot

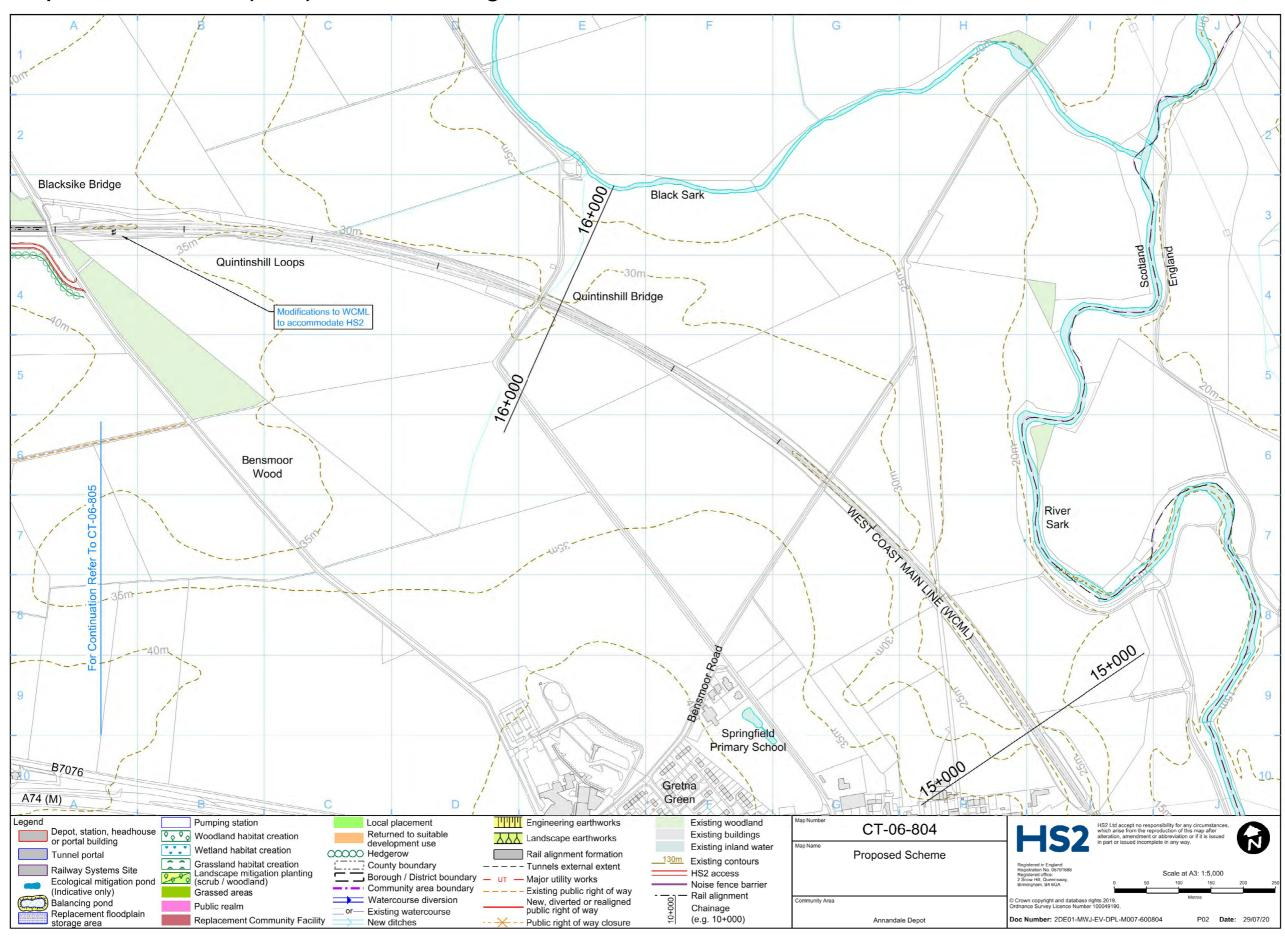


### Proposed refinement (2020): Kirkpatrick-Fleming

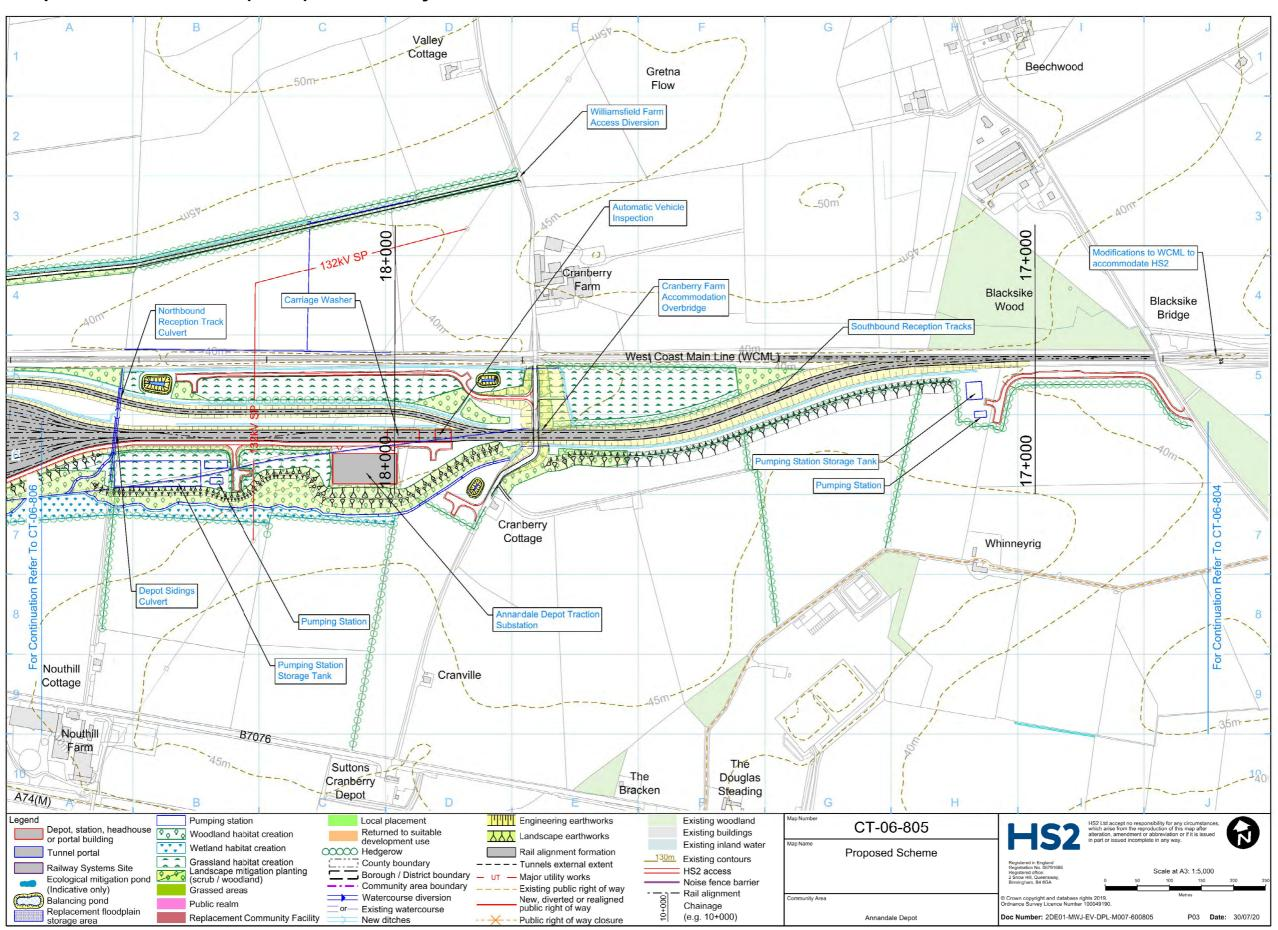


#### 3.4.2 Operational Plans

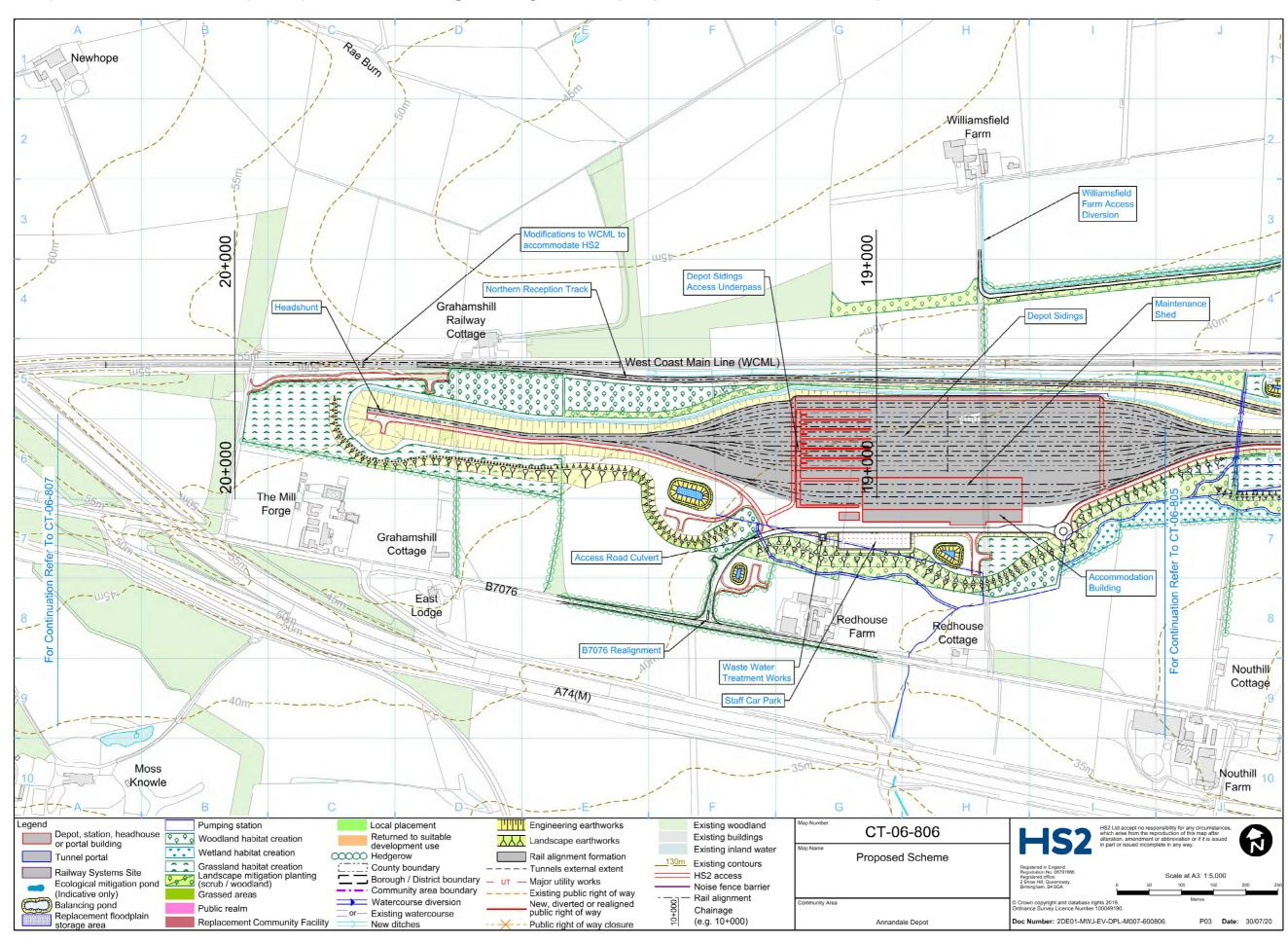
## Proposed refinement (2020): Blacksike Bridge



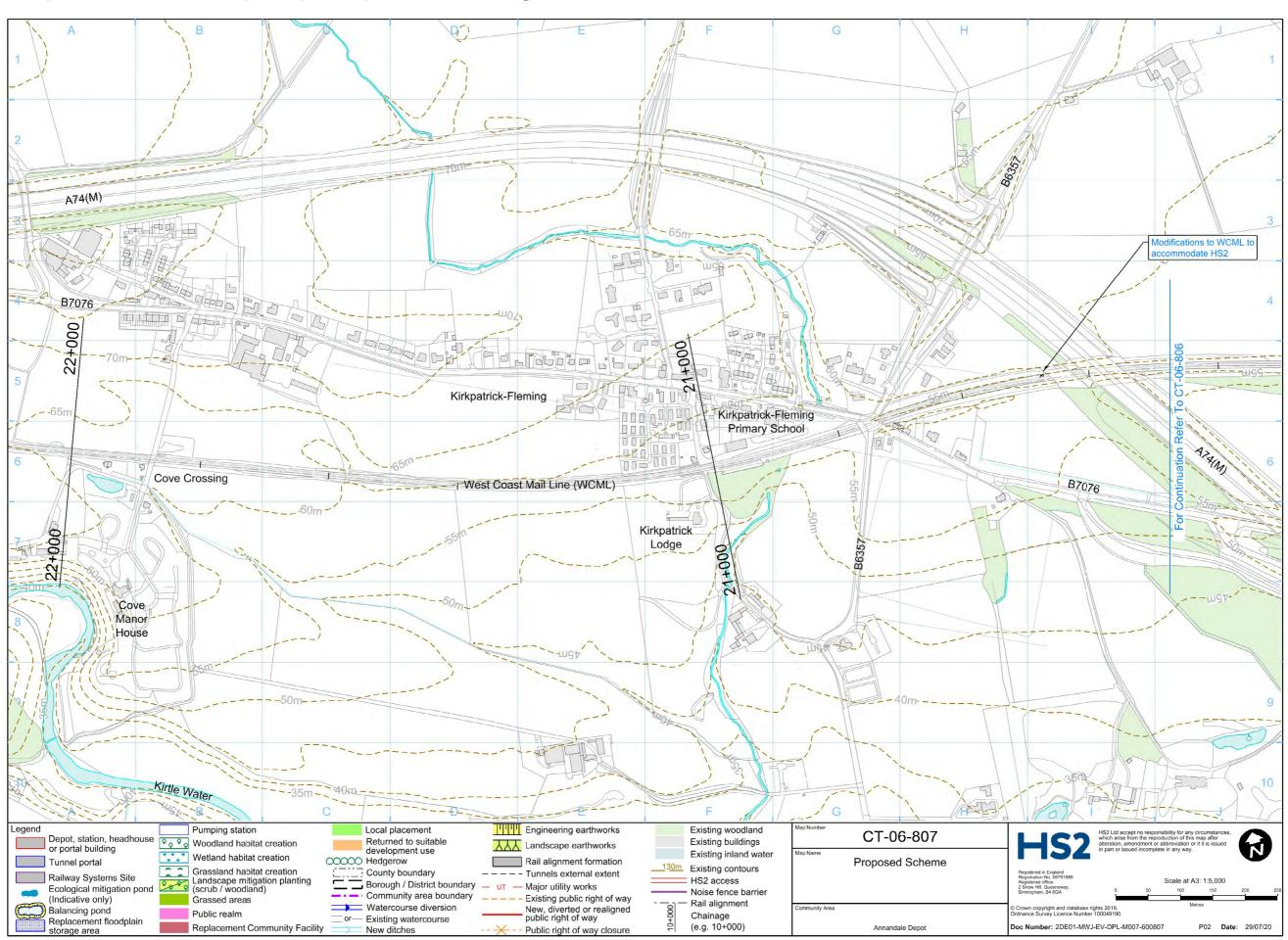
### Proposed refinement (2020): Cranberry Farm



### Proposed refinement (2020): Train stabling facility at the proposed Annandale depot

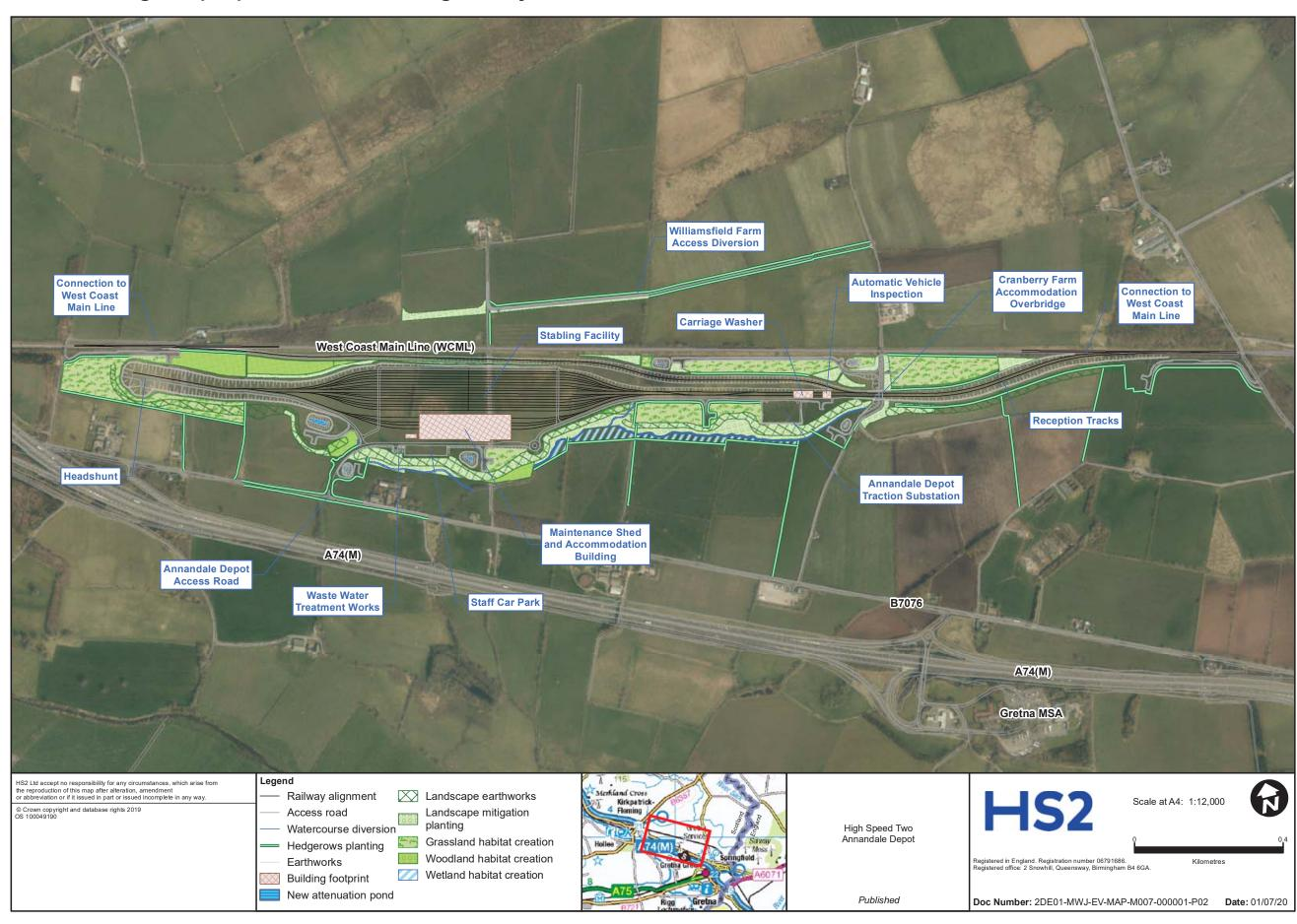


### Proposed refinement (2020): Kirkpatrick-Fleming



#### 3.4.3 Overview Plan

Plan showing the proposed train stabling facility at Annandale.



# 4. How to respond and next steps

#### Deadline for feedback

The deadline for responding to the Western Leg Design Refinement Consultation is 11:45pm on 11 December 2020. Please ensure that you send your response before that date to ensure that it is included in our analysis and consideration.

Email and online responses can be submitted until 11:45pm on the final day of the consultation. Postal responses must be posted on or before the final day of the consultation.

Please only use the channels listed below when responding to this consultation. We cannot guarantee that responses sent to any other addresses will be considered as part of this consultation.

You can access the consultation documents and the online response form at: https://www.gov.uk/government/consultations/hs2-phase-2b-western-leg-design-refinement-consultation.

#### How to respond

You can respond to the consultation in the following ways:

- Online: You can respond to the consultation at https://ipsos.uk/designrefinement2b
- Email: You can email your response to <a href="mailto:designrefinement2b@ipsos-mori.com">designrefinement2b@ipsos-mori.com</a>
- Post: You can post your response to FREEPOST HS2 PHASE 2B DESIGN REFINEMENT. Please note that you do not need to include any more information on the envelope than the full FREEPOST address on a single line. No stamp is required.

#### Helpdesk

If you have any questions about the information in this document or about the consultation, please get in touch via the HS2 Helpdesk on 08081 434 434, by Minicom on 08081 456 472, or via <a href="mailto:hs2enquiries@hs2.org.uk">hs2enquiries@hs2.org.uk</a>.

You can also request a copy of this consultation document in large print, braille or audio from the Helpdesk.

Please do not send your consultation responses to the Helpdesk. Instead use the methods set out above.