Department for Environment, Food and Rural Affairs

Selsey Bill and the Hounds MCZ

Feature Maps

May 2019

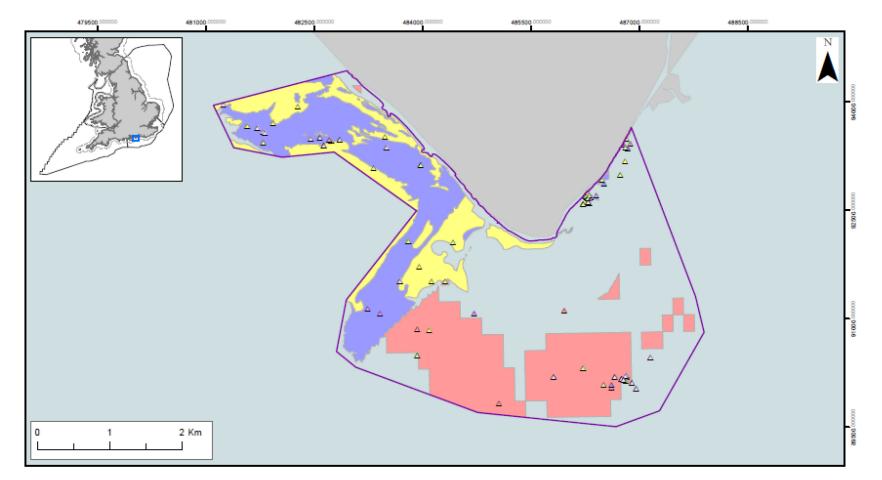
The following maps show where the features protected by this Marine Conservation Zone (MCZ) are located.

There are two separate maps, to make it easier to see the locations of features. One map shows the broad-scale habitats, and the second shows features of conservation importance. Broad scale habitats represent habitats, and associated species that live on and in the habitat. Features of conservation importance are specific habitats and species that are known to be rare, threatened or declining in our seas.

A range of different types of surveys have been used to create these maps. The symbols on the map show where a sample has been taken, or where a feature has been recorded in a specific location. For many features, there is also shading to show the extent of the area in which the feature is found. For the broad scale habitat maps, this is created from survey data and using mathematical models. On the FOCI maps, the extent is only shown where a survey has confirmed that the feature exists in this whole area. More detailed information on the techniques used and the features themselves can be found here:

http://publications.naturalengland.org.uk/publication/5703660445368320

Mapped data on features correct at the time of publishing, for the most up to date feature data please consult the MAGIC website (<u>https://magic.defra.gov.uk/</u>).



Selsey Bill and the Hounds MCZ Broad Scale Habitats



12nM Territorial Seas Limit

Sea

Land

Features designated in 2019

- High energy infralittoral rock (A3.1)
- Moderate energy infralittoral rock (A3.2)
- Low energy infralittoral rock (A3.3)
- Moderate energy circalittoral rock (A4.2)

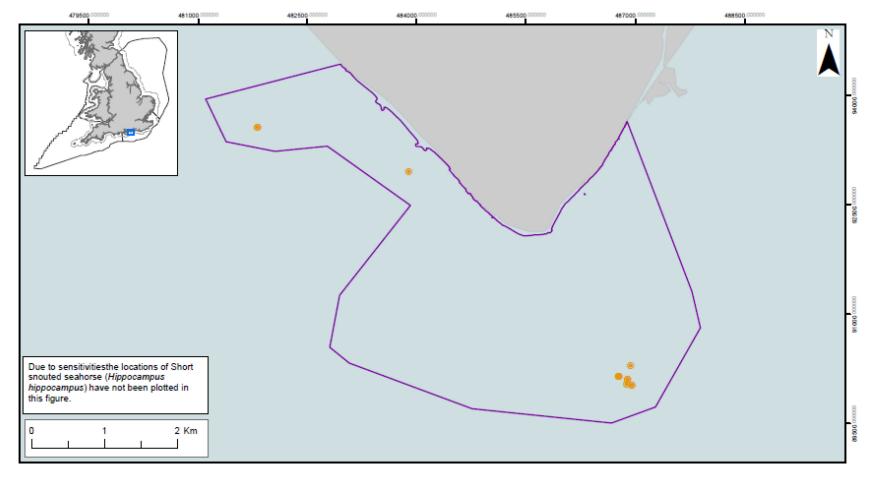
Subtidal sand (A5.2)

Subtidal mixed sediments (A5.4)

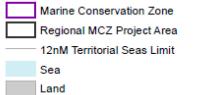
Δ diver survey, grab sampling, drop down Permission Number Defra 012019.001. This video, walk over survey or core sampling product has been derived in part from material

Shaded areas represent habitats mapped according to data originating from surveys and mathematical models

Contains information from the Ordnance Survey © Crown Copyright and database right 2019. Ordnance Survey 100022021. UKHO Data Groundtruthing sampling points, such as @ British Crown Copyright. All rights reserved. obtained from the UK Hydrographic Office with the permission of the Controller of Her Majesty's Stationery Office and UK Hydrographic Office (www.ukho.gov.uk). Map produced by Natural England 2019. Reference: Theme ID: 1477576 Map Projection: British National Grid



Selsey Bill and the Hounds MCZ Features of Conservation Importance



Features designated in 2019

Peat and clay exposures

Contains information from the Ordnance Survey © Crown Copyright and database right 2019. Ordnance Survey 100022021. UKHO Data © British Crown Copyright. All rights reserved. Permission Number Defra 012019.001. This product has been derived in part from material obtained from the UK Hydrographic Office with the permission of the Controller of Her Majesty's Stationery Office and UK Hydrographic Office (www.ukho.gov.uk). Map produced by Natural England 2019. Reference: Theme ID:1477576 Map Projection: British National Grid