# HS2

## Air Quality and Dust Monitoring Monthly Report – September 2018

**London Borough of Ealing** 



COSTAIN SKANSKA



High Speed Two (HS2) Limited has been tasked by the Department for Transport (DfT) with managing the delivery of a new national high speed rail network. It is a non-departmental public body wholly owned by the DfT.

High Speed Two (HS2) Limited, Two Snowhill Snow Hill Queensway Birmingham B4 6GA

Telephone: 08081 434 434

General email enquiries: HS2enquiries@hs2.org.uk

Website: www.gov.uk/hs2

A report prepared by Costain Skanska on behalf of HS2 Ltd.

High Speed Two (HS2) Limited has actively considered the needs of blind and partially sighted people in accessing this document. The text will be made available in full on the HS2 website. The text may be freely downloaded and translated by individuals or organisations for conversion into other accessible formats. If you have other needs in this regard please contact High Speed Two (HS2) Limited.

© High Speed Two (HS2) Limited, 2018, except where otherwise stated.

Copyright in the typographical arrangement rests with High Speed Two (HS2) Limited.

This information is licensed under the Open Government Licence v2.0. To view this licence, visit www.nationalarchives.gov.uk/doc/open-government-licence/ version/2 **OGL** or write to the Information Policy Team, The National Archives, Kew, London TW9 4DU, or e-mail: psi@nationalarchives.gsi.gov.uk. Where we have identified any third-party copyright information you will need to obtain permission from the copyright holders concerned.



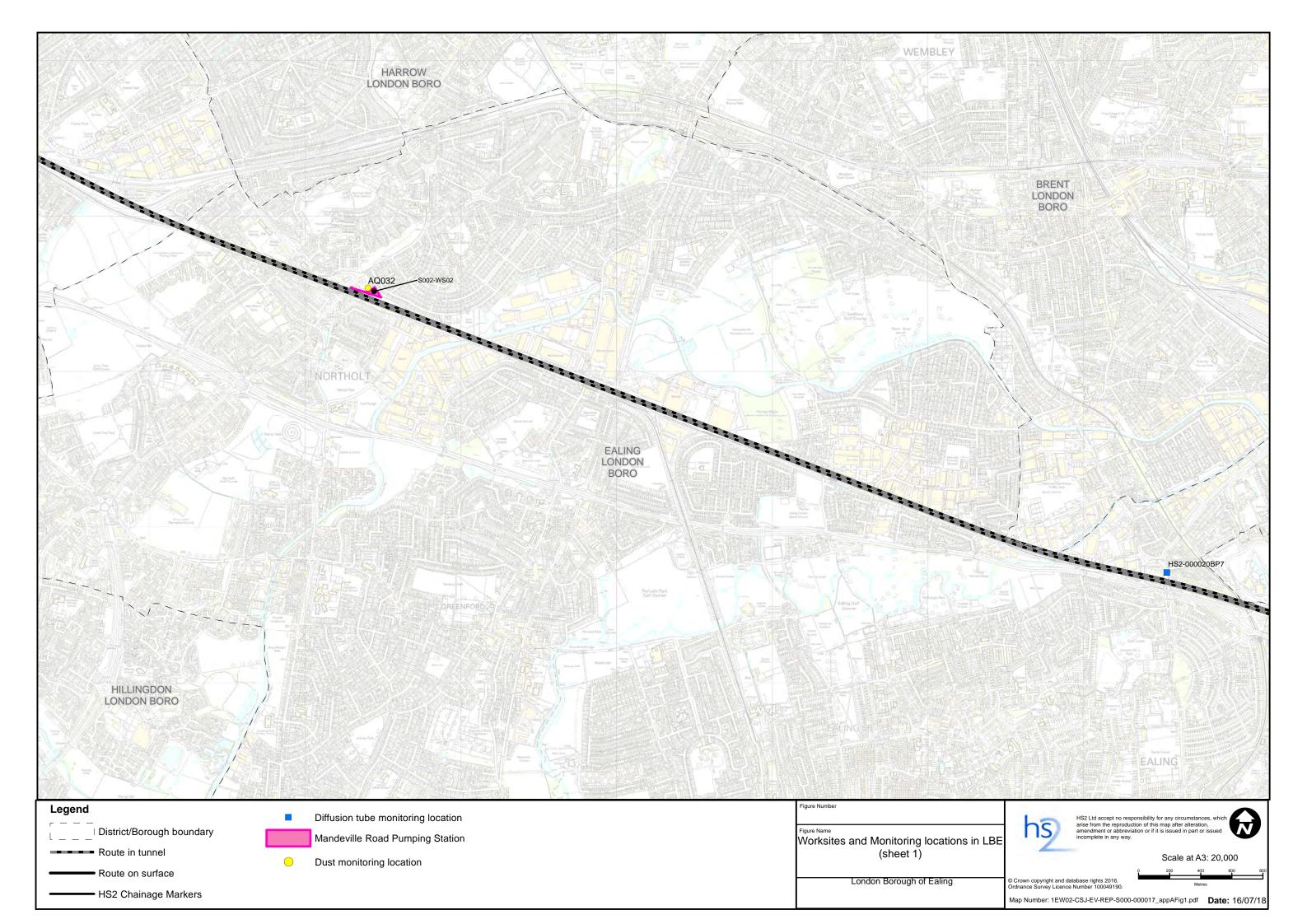
Printed in Great Britain on paper containing at least 75% recycled fibre.

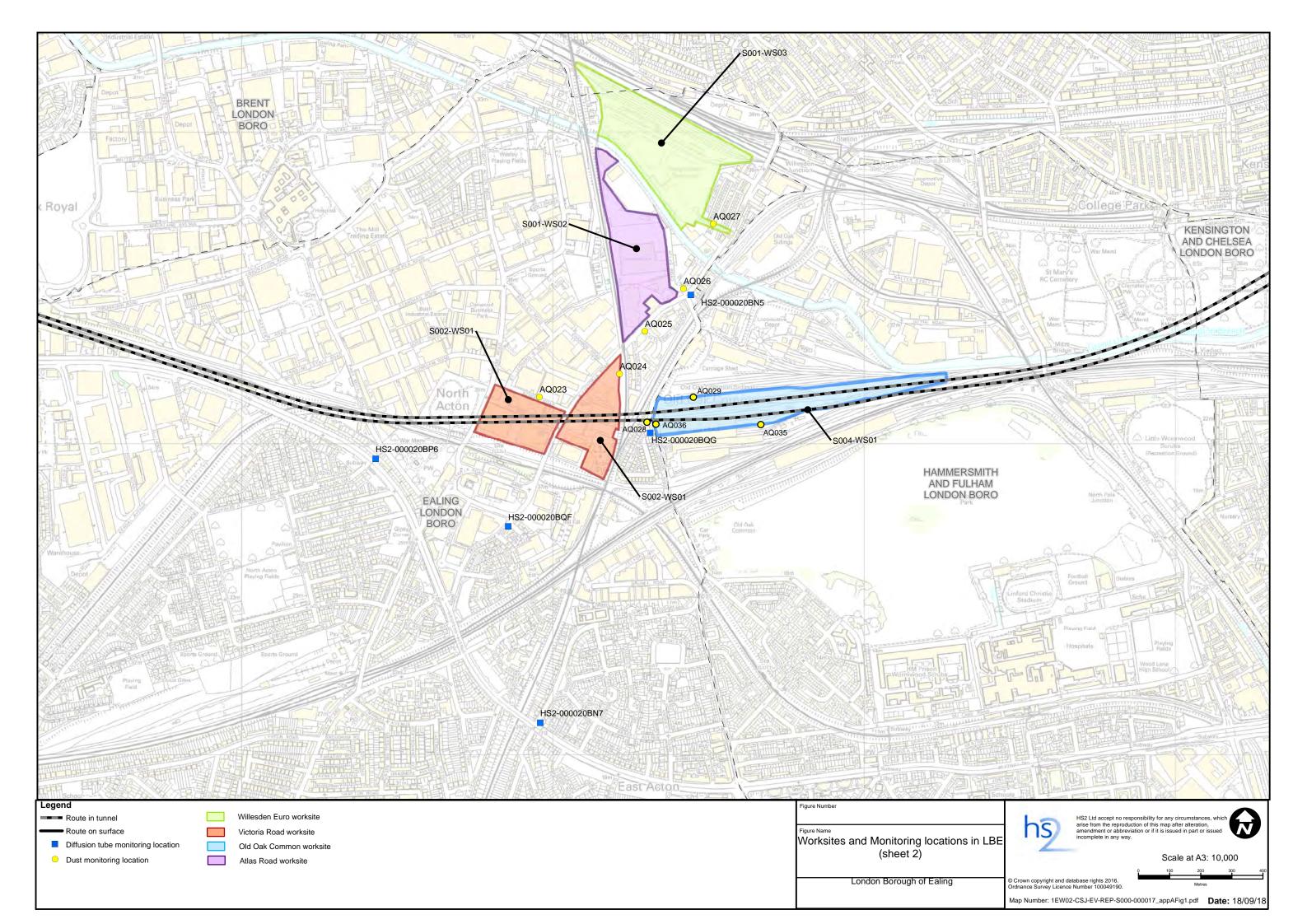
#### **Monthly Summary**

- 1.1.1 This Summary Report is published in fulfilment of commitments detailed in the High Speed Rail (London-West Midlands) Environmental Minimum Requirements, Annex 1: Code of Construction Practice, for the nominated undertaker to present the results of air quality and dust monitoring undertaken in the London Borough of Ealing (LBE) during August and September 2018 respectively.
- 1.1.2 Figure 1 and Figure 2 in Appendix A indicate the current work sites together with air quality and dust monitoring locations.
- 1.1.3 This summary should be read in conjunction with the overview monitoring report available from <a href="www.gov.uk/government/collections/monitoring-the-environmental-effects-of-hs2">www.gov.uk/government/collections/monitoring-the-environmental-effects-of-hs2</a>, which highlights: the applicable standards and guidance, as well as the air quality and dust monitoring methodologies to be implemented by nominated undertakers throughout construction.
- 1.1.4 The current phase of works commenced within the LBE during April 2018, and are expected to be completed by July 2019. The current worksites, as presented in Appendix A, Figure 1 and Figure 2, include:
  - Pre-demolition surveys and internal soft strip buildings on Victoria Road, worksite ref. S002-WS01.
  - Securing of and pre-demolition surveys of site on Atlas Road, worksite ref. S001-WS02.
  - Securing of and pre-demolition surveys of site at Willesden Euro Terminal, worksite ref. S001-WS03.
  - Demolition and groundworks at Old Oak Common Depot (located in the London Borough of Hammersmith and Fulham), worksite ref. S004-WS01.
  - Ground investigation works along Old Oak Common Lane, worksite ref. S004-WS01.
  - Future works site at Mandeville Road Pumping Station, worksite ref. S002-WS02.
- 1.1.5 Seven (7) dust monitors were installed around worksites, where pre-demolition works are underway. These sites returned a medium or high dust risk rating, in accordance with the methodology described in the Overview Monitoring Report, available from <a href="https://www.gov.uk/government/collections/monitoring-the-environmental-effects-of-hs2">www.gov.uk/government/collections/monitoring-the-environmental-effects-of-hs2</a>, in line with the IAQM Guidance (2014) on the assessment of dust from demolition and construction activities.
- 1.1.6 Dust monitoring locations and results are presented in Appendix B, Table 1, together with line charts of monthly data from each dust monitor.
- 1.1.7 There were no exceedances of the dust trigger level recorded during the month of September 2018.

- 1.1.8 Diffusion tube monitoring of Nitrogen Dioxide (NO<sub>2</sub>) was undertaken at six (6) locations in August 2018, around highways within the LBE as part of the management of air quality where significant effects may occur as a result the scheme.
- 1.1.9 Diffusion tube monitoring results were provided from the laboratory analysis, and therefore still require various analysis and adjustments to be undertaken. Final corrected results will be presented and described in the annual report. However, based on the results to date, no unexpected values were recorded during the monitoring period.
- 1.1.10 NO<sub>2</sub> monitoring locations and results are presented in Appendix C, Table 2, together with the 2018 running mean.
- 1.1.11 There were no complaints received, relating to dust or air quality, during this monitoring period.

### **Appendix A – Worksites and Monitoring Locations**



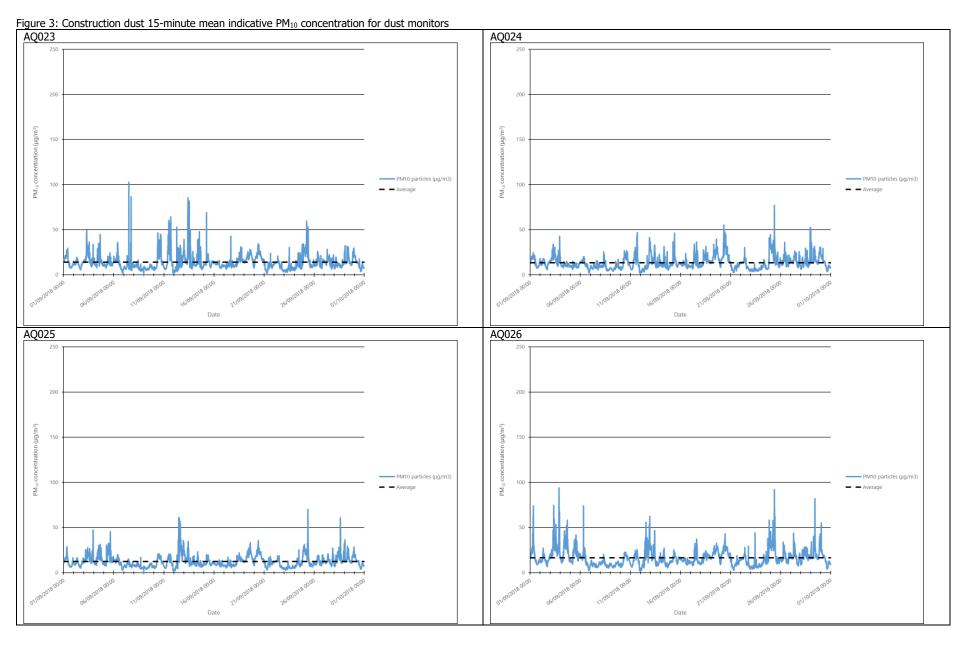


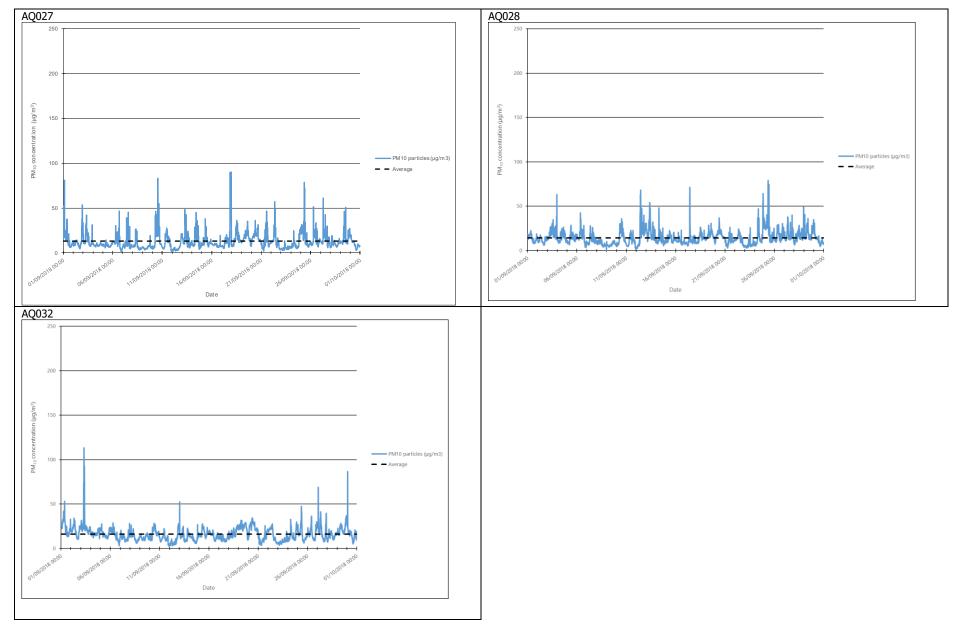
#### **Appendix B – Dust Monitoring Results**

Table 1: Dust monitoring locations and September 2018 Results

Monitoring site ID	Coordinates (X,Y)	Location description	Dust risk rating for site <sup>1</sup>	Monitoring site active during period	Change to site since previous period report	Mean 15-minute PM <sub>10</sub> concentration (μg/m³)	Minimum 15- minute PM <sub>10</sub> concentration (μg/m³)	Maximum 15- minute PM <sub>10</sub> concentration (μg/m³)	Number of 15- min periods exceeding trigger level of 250 µg/m <sup>3</sup>	15-min data capture (%)
AQ023	520956, 182149	School Road	Н	Yes	N	14.0	1.5	102.7	0	100.0
AQ024	521214, 182223	Braitrim House	Н	Yes	N	13.5	1.6	77.1	0	100.0
AQ025	521295, 182360	Victoria Road	Н	Yes	N	12.4	1.6	70.2	0	100.0
AQ026	521419, 182497	Old Oak Lane	Н	Yes	N	16.4	1.6	93.7	0	100.0
AQ027	521515, 182706	Stephenson Street	Н	Yes	N	12.9	1.4	90.2	0	100.0
AQ028	521302, 182067	Wells House Road	Н	Yes	Υ	14.4	1.7	78.8	0	100.0
AQ032	513402, 184536	Badminton Close	М	Yes	N	16.2	2.3	113.3	0	100.0

<sup>&</sup>lt;sup>1</sup> The dust risk rating (H – High, M – Medium, L – Low) has been assigned in accordance with the methodology described in the Overview Monitoring Report, available from <a href="https://www.gov.uk/government/collections/monitoring-the-environmental-effects-of-hs2">www.gov.uk/government/collections/monitoring-the-environmental-effects-of-hs2</a>, in line with the IAQM Guidance (2014) on the assessment of dust from demolition and construction activities.





#### **Appendix C – Air Quality Monitoring Results**

Table 2: NO<sub>2</sub> monitoring locations around highways, NO<sub>2</sub> concentrations and monthly monitoring results with running mean for 2018 (μg/m³)

Monitoring Site ID	Location description	Coordinates (X, Y)	Jan	Feb	Mar	Apr	May	Jun	Jul	Aug	Sep	Oct	Nov	Dec	Mean <sup>2</sup>
HS2- 000020BN5	Sign post on Victoria Road	521443, 182477	57	54	67	51	55	50	58	46					55
HS2- 000020BN7	The Approach street sign	520959, 181102	77	57	56	65	52	40	65	60					59
HS2- 000020BQF	Conway Drive sign post	520856, 181733	71	63	70	63	60	60	67	57					64
HS2- 000020BQG	Lamp post outside No 1. Wells House Road on Old Oak Common Lane	521312, 182033	75	76	57	70	58	48	64	49					62
HS2- 000020BP6	Triplicate site next to the Ealing, Western Avenue Acton roadside automatic monitoring station	520430, 181950	58	58	52	54	62	51	76	60					59
HS2- 000020BP7	Triplicate site next to the Ealing, Hangar Lane Gyratory roadside automatic monitoring station	518537, 182708	76	68	63	72	75	58	99	82					74

<sup>&</sup>lt;sup>2</sup> Note: to aid interpretation and conform with best practice, the monthly measurements in this table are reported rounded to the nearest whole number. The annual mean presented here is calculated based on laboratory data to 4 significant figures, rounded to a whole number, and therefore may differ slightly to a mean derived from averaging the rounded monthly measurements in the table.