



## North West Norfolk abstraction licensing strategy

A strategy to manage water resources sustainably

227\_10\_SD01 version 7

8 May 2017

We are the Environment Agency. We protect and improve the environment.

Acting to reduce the impacts of a changing climate on people and wildlife is at the heart of everything we do.

We reduce the risks to people, properties and businesses from flooding and coastal erosion.

We protect and improve the quality of water, making sure there is enough for people, businesses, agriculture and the environment. Our work helps to ensure people can enjoy the water environment through angling and navigation.

We look after land quality, promote sustainable land management and help protect and enhance wildlife habitats. And we work closely with businesses to help them comply with environmental regulations.

We can't do this alone. We work with government, local councils, businesses, civil society groups and communities to make our environment a better place for people and wildlife.

#### Published by:

Environment Agency
Horizon House, Deanery Road,
Bristol BS1 5AH
Email: enquiries@environment-agency.gov.uk
www.gov.uk/environment-agency

© Environment Agency 2017

All rights reserved. This document may be reproduced with prior permission of the Environment Agency.

Further copies of this report are available from our publications catalogue: <a href="https://www.gov.uk/government/publications">www.gov.uk/government/publications</a>

or our National Customer Contact Centre: T: 03708 506506

Email: enquiries@environment-agency.gov.uk.

## **Contents**

Contents	3
1. About the licensing strategy	4
2. Water resource availability of the North West Norfolk abstraction li	censing strategy4
2.1. Resource availability	4
2.2. Resource reliability	9
2.3. Other considerations for availability and reliability	11
2.4. Impoundments	11
3. How we manage abstraction in the North West Norfolk abstraction	licensing strategy11
3.1. Assessment points	11
3.2. Groundwater	13
3.3. Internal Drainage Boards	14
3.4. Coasts and estuaries	15
3.5. Heavily modified water bodies	15
3.6. Protected areas	15
4. Managing existing licences	16
4.1. Water rights trading	16
4.2. Taking action on unsustainable abstraction	17
Surface water licences	18
Groundwater licences	18
4.3. Regulating currently exempt abstraction	18
5. List of abbreviations	20
6 Glossary	21

### 1. About the licensing strategy

This strategy sets out our approach to managing new and existing abstraction and impoundment within the North West Norfolk catchment in the Anglian river basin district. The North West Norfolk catchment comprises an area of around 967 km2 stretching from Wisbech in the west to the village of East Bilney in the east, and from Hunstanton in the north to Downham Market in the south. The catchment covers both Chalk uplands in the east and fen to the west.

Our approach ensures that River Basin Management Plan (RBMP) objectives for water resources activities are met and we avoid deterioration within this catchment.

We apply this approach to the water body in which the abstraction is located. It also applies to all downstream surface water bodies that may be affected by any reduction in abstraction-related flow, or adjacent groundwater bodies affected by any reduction in groundwater level.

Please see <u>managing water abstraction</u> on GOV.UK for the technical explanation, legal and policy requirements behind the Abstraction Licensing Strategy (ALS).

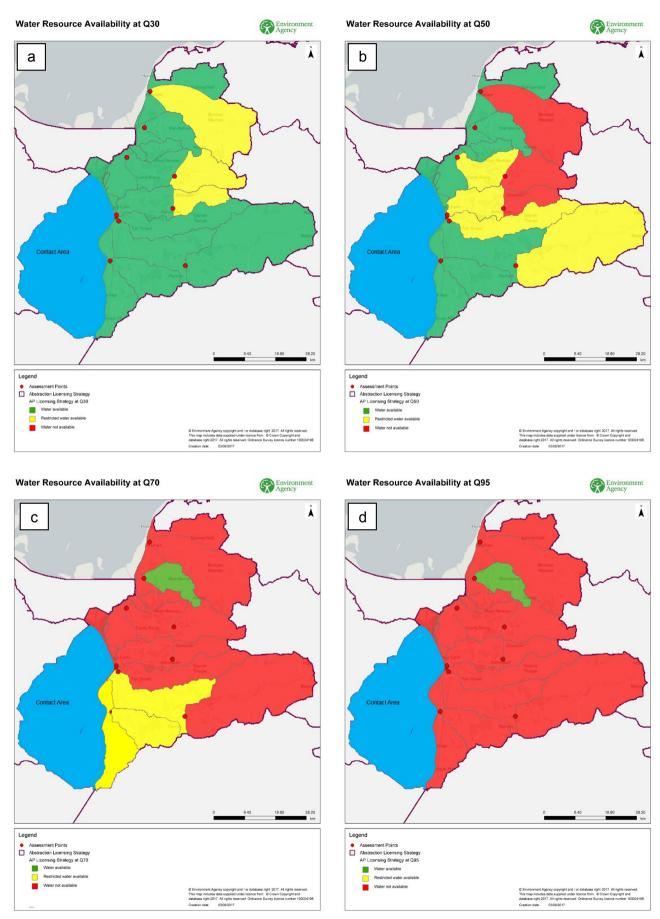
Please see the <u>abstraction pages</u> on GOV.UK for advice on who needs an abstraction or impoundment licence, and how to apply.

# 2. Water resource availability of the North West Norfolk abstraction licensing strategy

#### 2.1. Resource availability

The water resource availability, calculated at four different flows, Q95 (lowest flow), Q70, Q50, and Q30 (highest flow) for this ALS are presented and explained in map 1a-d and table 1 below.

Licence renewals will continue to be considered with regard to environmental sustainability, justification of need, and efficient use of water. We must ensure that the licensing of abstraction is sustainable and won't cause deterioration in the ecology of our rivers, wetlands and estuaries or deplete groundwater resources. Section 4.2 contains more information on how our approach to renewing time limited licences will manage the risk of deterioration.



Map 1a-1d. Water resource availability colours at a.) Q30, b.) Q50, c.) Q70 and d.) Q95 in the North West Norfolk Abstraction Licensing Strategy.

Table 1. Water resource availability colours and their implications for licensing.

Water resource availability colour	Implication for licensing
High hydrological regime	There is more water than required to meet the needs of the environment. However, due to the need to maintain the near pristine nature of the water body, further abstraction is severely restricted.
Water available for	There is more water than required to meet the needs of the environment.
licensing	New licences can be considered depending on local and downstream impacts. Some time limited licence renewals may require changes to reflect historic annual usage in order to manage the risk of deterioration to the environment.
	Abstractions for non-consumptive uses can still be permissible in catchments where there are sustainability issues.
Restricted water	Full Licensed flows fall below the Environment Flow Indicators (EFIs).
available for licensing	If all licensed water is abstracted there will not be enough water left for the needs of the environment. No new consumptive licences would be granted. Some time limited licence renewals may require changes to reflect historic annual usage in order to manage the risk of deterioration to the environment. It may also be appropriate to investigate the possibilities for reducing fully licensed risks. Water may be available if you can 'buy' (known as licence trading) the entitlement to abstract water from an existing licence holder.
	Abstractions for non-consumptive uses can still be permissible in catchments where there are sustainability issues.
Water not	Recent actual flows are below the EFI.
available for licensing	This scenario highlights water bodies where flows are below the indicative flow requirement to help support Good Ecological Status/Potential (GES/P) (as required by the Water Framework Directive).
	Note: we are currently taking action in water bodies that are not supporting GES / GEP). No further consumptive licences will be granted. Some time limited licence renewals may require changes to reflect historic annual usage in order to manage the risk of deterioration to the environment. Water may be available if you can buy (known as licence trading) the amount equivalent to recently abstracted from an existing licence holder.
	Abstractions for non-consumptive uses can still be permissible in catchments where there are sustainability issues.
HMWBs (and /or discharge rich water bodies)	These water bodies have a modified flow that is influenced by reservoir compensation releases or they have flows that are augmented. These are often known as 'regulated rivers'. They may be managed through an operating agreement, often held by a water company. The availability of water is dependent on these operating agreements. More detail if applicable can be found in section 4.2.1 Surface Water.
	Some time limited licence renewals may require changes to reflect historic annual usage in order to manage the risk of deterioration to the environment.
	There may be water available for abstraction in discharge rich catchments, you need to contact the Environment Agency to find out more.
	Abstractions for non-consumptive uses can still be permissible in catchments where there are sustainability issues.

Water availability is the same for surface water and groundwater in the North West Norfolk abstraction licensing strategy.

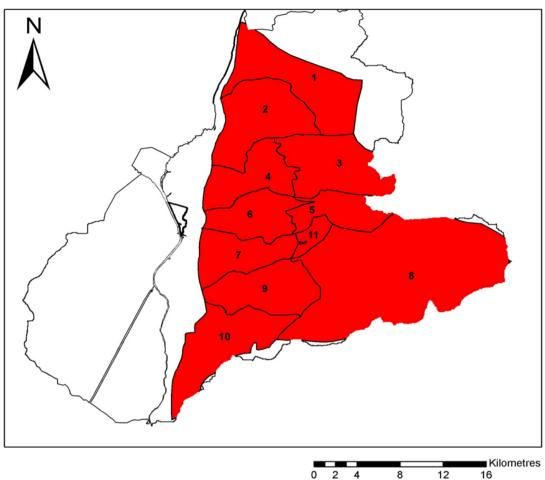
In certain areas, resource concerns over groundwater mean that the standard water resource availability colours have been overridden. Table 1a explains the groundwater resource availability colours, and map 1e shows these colours for groundwater in North West Norfolk area.

Table 1a. Groundwater resource availability colours and their implications for licensing.

GWMU resource availability colour	Implication for licensing
Water available for licensing	Groundwater unit balance shows groundwater available for licensing.  New licences can be considered depending on impacts on other abstractors and on surface water.
	Some time limited licence renewals may require changes to reflect historic annual usage in order to manage the risk of deterioration to the environment.
Restricted water available for licensing	Groundwater unit balance shows more water is licensed than the amount available, but that recent actual abstractions are lower than the amount available OR that there are known local impacts likely to occur on dependent wetlands, groundwater levels or cause saline intrusions but with management options in place.
	In restricted groundwater units no new consumptive licences will be granted. Some time limited licence renewals may require changes to reflect historic annual usage in order to manage the risk of deterioration to the environment. It may also be appropriate to investigate the possibilities for reducing fully licensed risks. Water may be available if you can 'buy' (known as licence trading) the entitlement to abstract water from an existing licence holder.
	In other units there may be restrictions in some areas, for example in relation to saline intrusion
Water not available for licensing	Groundwater unit balance shows more water has been abstracted based on recent amounts than the amount available.
	No further consumptive licences will be granted.
	Some time limited licence renewals may require changes to reflect historic annual usage in order to manage the risk of deterioration to the environment.

## North West Norfolk CAMS Groundwater Managment Units





#### Legend



No Water Available

#### **Ground Water Management Units**

- 1 Chalk/Sandringham Sands, Heacham
- 2 Chalk/Sandringham Sands, Ingol
- 3 Chalk, Babingley
- 4 Sandringham Sands, babingley
- 5 Chalk, Gaywood
- 6 Sandringham Sands, Gaywood
- 7 Sandringham Sands, Middleton Stop Drain
- 8 Chalk, Nar
- 9 Sandringham Sands, Nar
- 10 Sandringham Sands, polver
- 11 Chalk, Middleton Stop Drain

© Crown copyright. All rights reserved. Environment Agency 100026380. 2013.

Some features of this map are based on digital spatial data licensed from the Centre for Ecology and Hydrology, © CEH.

Creation date 3 January 2013

#### 2.2. Resource reliability

If you want to apply for a licence, it's worth considering the reliability of your abstraction.

By assessing the quantity of water available at different flows it's possible to see when there is a surplus or deficit of water and the associated reliability of an abstraction. This is an indication only; actual reliability of a licence will be discussed when you apply.

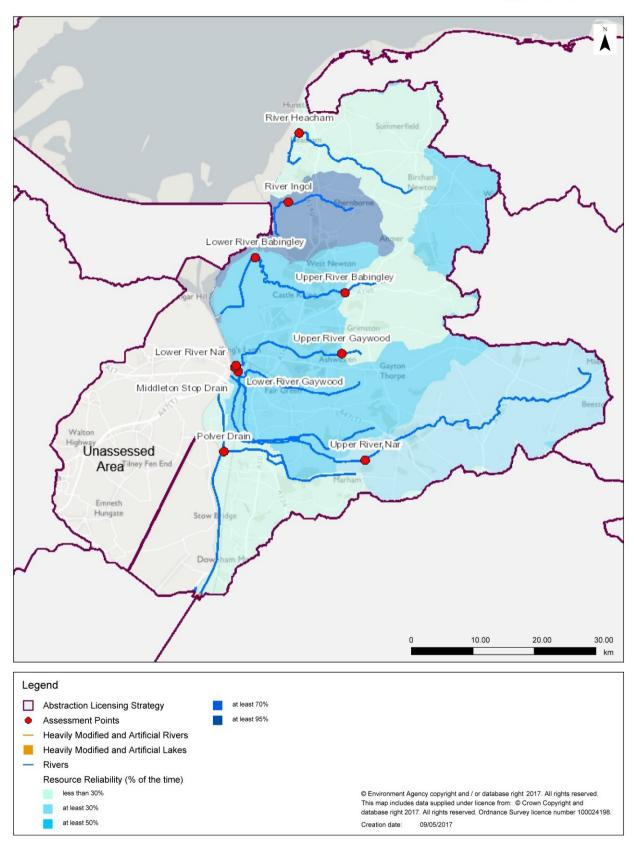
Table 2 shows the resource availability colour associated with the percentage reliability of consumptive abstraction. Map 2 gives an indication of the resource availability in the North West Norfolk area expressed as a percentage of time.

Table 2. Percentage reliability of consumptive abstraction.

Resource	Percentage of the time additional consumptive resource may be available
	Consumptive abstraction available less than 30% of the time.
	Consumptive abstraction available at least 30% of the time.
	Consumptive abstraction available at least 50% of the time.
	Consumptive abstraction available at least 70% of the time.
	Consumptive abstraction available at least 95% of the time.
	Not assessed

#### Resource Reliability (% of time) - North West Norfolk





Map 2. Water resource reliability expressed as percentage of time available.

#### 2.3. Other considerations for availability and reliability

When we grant a licence, it doesn't mean that we guarantee a supply of water. Because we have to protect the environment and the rights of other abstractors, we may have to add constraints to licences such as 'hands off flow' (HoF) conditions. These conditions specify that if the flow in the river drops below what's needed to protect the environment, abstraction must reduce or stop. So, in dry years, restrictions are likely to apply more often, which will affect the reliability of supply.

Whilst this document may say that water is available for abstraction, this doesn't guarantee that all applications will be successful. This is because we have to determine each application on its own merits, and local factors may mean we're either unable to grant a licence as applied for, or even at all.

New licences within an ALS are usually given a Common End Date (CED), which allows them to be reviewed at the same time. The next CED for this ALS is 31st March 2018 and the subsequent one is 31st March 2030.

#### 2.4. Impoundments

Applications for impoundments will be dealt with on a case by case basis. Find more information on GOV.UK.

# 3. How we manage abstraction in the North West Norfolk abstraction licensing strategy

#### 3.1. Assessment points

We assess surface water flows at Assessment Points (APs), which are significant points on a river, often where two major rivers join or at a gauging station. Assessment Points cover multiple surface water bodies.

Where groundwater abstractions directly impact on surface water flows, the impact is measured at the surface water AP.

Table 3 gives an indication of how much water is available for further abstraction and the associated restrictions we may have to apply to new and varied abstraction licences from the main river. Tributaries to the main river may be subject to different restrictions and quantities and will be assessed locally on a case by case basis.

Each HoF is linked to an AP and is dependent on the resource availability at that AP. In some cases additional restrictions may apply to licences where there is a more critical resource availability downstream to protect the ecological requirements of the river. This is detailed in the last column of table 3 if applicable.

All abstraction licence applications are subject to an assessment to take account of any local and downstream issues and may be subject to further restrictions.

Reading from top to bottom in table 3 are the APs in the North West Norfolk ALS area. Reading across the columns you can see the potential HoF that may be applied to a licence, the number of days water may be available under this restriction and the approximate volume of water in Ml/d that may be available etcetera. In cases where there is water available at all flows we may apply a Minimum Residual Flow (MRF) to protect very low flows. We'll decide this on a case by case basis.

Table 3. Summary of licensing approach for the assessment points in the North West Norfolk abstraction licensing strategy.

AP	Name	Water Resource Availability Colour	HOF Restric tion (MI/d)	Number of days per annum abstraction may be available	Approxim ate volume available at restriction (MI/d)	Is there a gauging station at this AP?	Additional restriction s
1	River Heacham	Q30 (yellow) Q50 (red) Q70 (red) Q95 (red)	27.6 (Q13)	47	1.2	Heacham	There are existing licences in ponded parts of the river where sufficient flow must be maintained to protect the rights of these licences.
2	River Ingol	Q30 (green) Q50 (green) Q70 (green) Q95 (green)	2.5 (Q100)	365	1.3	No gauging station	There are existing licences in ponded parts of the river where sufficient flow must be maintained to protect the rights of these licences.
3	River Upper Babingley	Q30 (yellow) Q50 (red) Q70 (red) Q95 (red)	47.6 (Q17)	62	0.8	Castle Rising	
4	Lower River Babingley	Q30 (green) Q50 (yellow) Q70 (red) Q95 (red)	50.4 (Q46)	167	2.8	No gauging station	There are existing licences in ponded parts of the river where sufficient flow must be maintained to protect the rights of these

							licences.
5	Upper River Gaywood	Q30 (yellow) Q50 (red) Q70 (red) Q95 (red)	26.1 (Q9)	328	2.4	No gauging station	
6	Lower River Gaywood	Q30 (green) Q50 (yellow) Q70 (red) Q95 (red)	30.3 (Q43)	156	1.4	Sugar Fen	
7	Middleton Stop Drain	Q30 (green) Q50 (yellow) Q70 (red) Q95 (red)	11.3 (Q45)	164	0.7	No gauging station	
8	Upper River Nar	Q30 (green) Q50 (yellow) Q70 (Yellow) Q95 (red)	99.2 (Q34)	124	4.2	Marham	
9	Lower River Nar	Q30 (green) Q50 (green) Q70 (yellow) Q95 (red)	110.1 (Q66)	240	0.8	No gauging station	
10	Polver Drain	Q30 (green) Q50 (green) Q70 (yellow) Q95 (red)	6.9 (Q68)	248	0.9	No gauging station	Local Polver drain condition may apply

#### 3.2. Groundwater

On major aquifers we may, where appropriate, divide the area into groundwater management units, which are sub-divisions of the groundwater bodies. In these cases we use the information and assessments on these units to determine water availability and licence restrictions.

Where groundwater abstractions directly impact on surface water flows, including reduction of base flow, the impact is measured at the surface water AP. In these cases, restrictions may be applied to licences, such as Hands off Level (HoL) conditions. The HoL is a groundwater level below which an abstractor is required to reduce or stop abstraction.

Other restrictions may apply where availability is limited or to protect the environment, for example to prevent saline intrusion.

Table 4 details the restrictions that might be applied to abstractions likely to impact on groundwater dependent environments.

Table 4. Licence restrictions on groundwater abstractions in the North West Norfolk abstraction licensing strategy area.

Groundwater management unit	Licence restriction
Chalk/Sandringham Sands, Heacham - GWMU 1	No water available for new
Chalk/Sandringham Sands, Ingol - GWMU 2	consumptive licences. Trading of recent actual quantities
Chalk, Babingley - GWMU 3	within groundwater management
Sandringham Sands, Babingley - GWMU 4	units may be possible. See section 4.1 for details.
Chalk, Gaywood - GWMU 5	1. Flor details.
Sandringham Sands, Gaywood - GWMU 6	
Sandringham Sands, Middleton Stop Drain - GWMU 7	
Chalk, Nar - GWMU 8	
Sandringham Sands, Nar - GWMU 9	
Sandringham Sands, Polver - GWMU 10	
Chalk, Middleton Stop Drain - GWMU 11	

Localised areas of sand and gravel (secondary aquifer) can be found in the North West Norfolk ALS area. Where these overlie principal aquifers the licensing policy for the underlying principal aquifer GWMU will apply. Where they lie within areas classed as 'unproductive strata' they will be treated on a case by case basis but are more likely to follow the surface water strategy for the catchment subject to local conditions and impacts.

#### 3.3. Internal Drainage Boards

Internal Drainage Boards (IDBs) operate within the North West Norfolk catchment. The 2 main IDBS are shown in table 5.

Table 5. Internal Drainage Boards within North West Norfolk abstraction licensing strategy.

Water Management Alliance	Downham Market Groups of IDBs
(previously Kings Lynn Consortium)	
Magdelen IDB	Downham and Stow Bardolk IDB
Marshland, Smeeth and Fen IDB	East of Ouse, Polver and Nar IDB
Gaywood IDB	Stoke Ferry IDB
West of Ouse IDB	
(collectively known as Kings Lynn IDB)	
Upper Nar IDB	7
(part of Norfolk rivers IDB)	

The main function of these IDBs is to drain the land, rather than elsewhere in the fens where they serve a dual purpose of drainage and irrigation. The areas are not level managed, the only inputs are rainfall and water is pumped out in a controlled manner to prevent flooding and at the other end of the scale, retain sufficient soil water levels for agriculture.

The IDB engineers manage the IDBs to maintain summer and winter water levels by controlling how much water enters and leaves the low level drains.

Land to the west of the River Great Ouse is drained but much of the drainage water is not suitable for abstraction as it is of poor quality, frequently being saline. Water from minor aquifers that may contain sufficient water to meet some abstraction needs, but are of insufficient significance for assessment under the Resource Assessment and Management (RAM) framework.

The Middle Level Main Drain (which is a high level drainage channel that carries water from the Middle Level to the Tidal Ouse) crosses this Catchment Abstraction Management Strategy (CAMS) area. The drain is owned and independently managed by the Middle Level Commissioners. It carries drainage water from the Middle Level during winter months, but little during the summer months. Water from it is not available for abstraction within the North West Norfolk CAMS area.

#### 3.4. Coasts and estuaries

Applications to abstract from the coastal fen margin (drains, and downstream of assessment points on the River Heacham, Ingol and Babingley), drains to the west of the Great Ouse, will be determined on a case by case basis. In these areas:

- It is unlikely that summer water will be available:
- Water may be available during periods of high winter flow and abstractors are encouraged to store water in reservoirs for summer use. Hands of Flow clauses may apply.

#### 3.5. Heavily modified water bodies

The main rivers in the North West Norfolk catchment are classified under the Water Framework Directive as heavily modified water bodies, due to the presence of flow control structures such as sluices and gauges on the channels. You can find more information in our RBMP.

To the west of the catchment, the drains are classified as Artificial Water Bodies and the Middle Level Drain is classed as a Canal. This watercourse transfers water from the Old Bedford including Middle Level CAMS catchment to the Tidal River Ouse. There are no transfers into or out of this channel in the north west Norfolk catchments.

#### 3.6. Protected areas

European law provides a very high level of protection to two types of designated sites due to their special environment. These are:

- Special Areas of Conservation (SAC), which contribute to biodiversity by maintaining and restoring habitats and species;
- Special Protection Area (SPA), which provides protection to birds and their nests, eggs and habitats

Ramsar sites and Sites of Special Scientific Interest (SSSI) also carry a high level of environmental importance.

The Wash (SPA, SSSI and Ramsar) and the Wash and North Norfolk Coast SAC are adjacent to the North West Norfolk CAMS and rivers flow into these protected sites. The Wash is an area of exceptional biological interest – intertidal mudflats and salt marshes form one of Britain's most important winter feeding grounds for waders and wildfowl. Salt marsh and shingle communities are of considerable botanical interest. Salt marsh forms a valuable breeding ground for birds. The Wash is also a breeding site for Common Seals.

The River Nar is an example of a southern Chalk stream combined with an eastern fen river and has many interest features.

The North West Norfolk CAMS area contains a diverse range of habitats from remnant fen and valley mire to Chalk river. Three water-dependent sites within the area form part of the Natura 2000 network of conservation areas, designated under the European Habitats Directive. These are Roydon Common, Dersingham Bog and East Walton and Adcocks Common. Roydon Common and Dersingham Bog together form a SAC. Individually each site is designated as a SSSI under the 1981 Wildlife and Countryside Act. East Walton and Adcocks Common, also a SSSI, is part of

the Norfolk Valley Fens SAC. These sites support a variety of complex plant communities dependent on a supply of water from the underlying aguifers.

A supply of freshwater from the ALS area also has the potential to influence a fourth Natura 2000 site, the Wash. This European Marine Site is designated both a SAC for its shingle communities and diverse habitats of intertidal mudflats and saltmarshes, and a SPA because it supports very large populations of both breeding and overwintering waders and wildfowl. The Wash is also a Ramsar site.

The North West Norfolk ALS area also supports additional dependent sites designated as SSSIs under the 1981 Wildlife and Countryside Act. Leziate, Sugar and Derby Fens in the Gaywood catchment are the remnants of a valley fen system supporting a range of habitats from dry calcareous to damp acidic grassland and heath. It is thought to be influenced by groundwater.

East Winch Common is also potentially influenced by springs from the Chalk aquifer as well as perched water tables and springs from sand and gravel deposits. It supports fen and mire communities. Finally the River Nar, although not typical, (having headwaters which are fed by surface run off, and heavily modified lower reaches) is designated as a Chalk river SSSI. Base flow from the Chalk aquifer is therefore important. Rainwater is purified as it percolates through the Chalk, to emerge as alkaline, crystal clear water at a fairly constant cool temperature. This supports characteristic plant communities, a great diversity of aquatic insects, fish, including trout, salmon and lamprey, and frequently larger animals such as water vole and otter.

Worldwide, Chalk rivers are rare. Of the 161 Chalk streams and rivers in the UK, only 10 are designated as SSSIs. Few such rivers are in an entirely natural state due to a long history of human intervention dating back to prehistoric times. The Nar is no exception - the lower reaches are embanked and abstraction was a feature of the catchment long before it was designated.

Other, non-designated wildlife sites are also found across the area with varying degrees of dependency on water resources. These sites form an important part of the natural heritage of North West Norfolk.

### 4. Managing existing licences

#### 4.1. Water rights trading

We want to make it easier to trade water rights. A water rights trade is where a person sells all or part of their water right, as defined by their abstraction licence(s), to another person on a permanent or temporary basis. In the majority of cases a trade will involve a change in abstraction location and/or use which we will need to approve through the issue or variation of abstraction licences.

In licensing trades, as with new abstraction licences, we need to make sure that we don't cause any deterioration in water body status both within the water body / bodies where the trade will take place or to downstream water bodies. The table below provides a guide to the potential for trading in water bodies of a particular ALS water resource availability colour, as shown on map 1a-1d.

Table 6. Water resource availability colours and their implications for trading.

ALS water resource availability colour	Our approach to trading
High hydrological regime	Opportunities for trading water rights will be limited
Water available for licensing	Allow trades of recent actual abstraction and licensed abstraction, but little demand for trading expected within water body as water available for new abstractions.
Restricted water available for licensing	There may be opportunities for licence holders to trade up to their full licensed quantities, but the quantities of water available to trade may be restricted once levels of actual abstraction reach sustainable limits. We will not permit licence trades in water bodies where we are taking action to prevent deterioration unless the trade is consistent with achieving water body objectives.
Water not available for licensing	We will only trade recent actual abstraction but no increase in recent actual abstraction is permitted in water body. Licensed abstraction will be recovered for the environment.
HMWBs	Opportunities for trading will depend on local operating agreements and local management.

To find out more about licence trading go to GOV.UK.

#### 4.2. Taking action on unsustainable abstraction

Actions to tackle unsustainable abstraction in the North West Norfolk ALS on surface water bodies where flow does not support good ecological status, or potential if the water body is heavily modified and on managing the risk of deterioration or correct instances of serious damage include:

- actions under the water industry national environment programme
- revocations of licences for non-use
- · reductions of under-used and unused licences
- changes to licences time-limited until 2018 as detailed in the paragraphs below:

#### Abstraction licence renewals

During the renewal process we will take into account the current licence conditions, for example, whether there is a Hands off Flow (HoF) condition protecting low flows, and past licence use when deciding if changes are required. A HoF specifies that if the flow in the river drops below that which is required to protect the environment, abstraction must stop until flows recover.

We will aim to issue renewed licences to our Abstraction Licensing strategies, (previously known as Catchment Abstraction Management Strategies - CAMS) common end date where:

- all the sustainability issues in the catchment are resolved
- renewal of time-limited licences does not pose a risk of deterioration in ecological status
- the quantities are justified
- the water is used efficiently

A shorter time limit may be required where there are residual risks to the sustainability of catchments.

Our approach will depend on whether it is a surface water or a groundwater time-limited licence.

#### Surface water licences

Surface water licences will be renewed on the following broad principles around environmental sustainability:

As a minimum, all surface water licences will need a HoF to protect the ecological needs of a river at low flows. Low flows are defined as the Q95, which is the amount of flow in a river that is exceeded 95% of the time. To calculate the amount of water required to support the ecology of a river at low flows we use a tool called the Environmental Flow Indicator (EFI).

Subject to having a HoF condition that protects low flows, where there are no other sustainability issues in the surface water bodies influenced by the abstraction, the quantities are justified and the applicant has demonstrated that the water is being used efficiently, then the application would be renewed on same terms to the relevant CAMS common end date.

In surface water bodies where a low flow HoF doesn't help to resolve all of the sustainability issues in the catchment, renewed licences will be time-limited to 31 March 2024. Further changes may be needed after 2024 to protect the ecology at higher flows.

Alternative management arrangements may be needed for some locally specific catchments. For example, in level controlled areas like the Fens, a Hands off Level may be applied upon renewal.

#### Groundwater licences

Groundwater licences will be renewed on the following broad principles around environmental sustainability:

We will consider renewing the licence at the same quantities when the aquifer, overlying rivers and associated wetland habitats have environmentally sustainable rates of water abstraction both now, and at times when abstractors take their full licensed quantities of water.

If there is a risk that the ecology could be adversely affected at fully licensed rates of abstraction, then we will cap the licence at the historic maximum uptake to reduce the risk of ecological deterioration from the 2015 RBMP baseline. The standard period for assessing the historic maximum rate of an abstraction will be the last 10 years, or longer where appropriate. This means that for agricultural licences, annual differences in climate and cropping patterns are taken into account.

If both the groundwater and/or surface water bodies are already subject to unsustainable rates of abstraction, we will need to renew the licence with measures to help restore that waterbody/groundwater body to a sustainable level of abstraction. These measures could be licence reductions or Hands off Flow/level conditions. Where measures are still under investigation, then a licence would be renewed with a cap at historic maximum uptake and time-limited to 31 March 2024. Further licence changes may be required after 2024.

If you wish to discuss the renewal of your current licence then please contact your local Environment Agency office.

#### 4.3. Regulating currently exempt abstraction

As the abstraction licensing system in England and Wales developed over the past 50 years, certain abstractions have remained lawfully exempt from licensing control. This means that unlimited supplies of water can be abstracted, even in areas that are water stressed.

Defra, the Welsh Government, the Environment Agency and Natural Resources Wales have consulted jointly on an intended approach to remove most exemptions from abstraction licensing and to bring these abstractions under licensing control (New Authorisations).

A light-touch, risk based approach is proposed to bring the majority of exempt abstractors into the licensing system to help balance the needs of all abstractors and the environment. This will enable more effective water management by ensuring that all significant activities influencing the availability of water and its impact on the environment are undertaken in a sustainable way. Defra propose to begin bringing New Authorisations into the licensing system. Some abstractions that are considered low risk will remain exempt.

The main activities that will be impacted by the changes include:

- transferring water from one inland water system to another by a navigation, harbour or conservancy authority
- · abstraction of water into internal drainage districts
- dewatering mines, quarries and engineering works
- warping
- all forms of irrigation (other than spray irrigation, which is already licensable), and the use of land drainage systems in reverse (including transfers into managed wetland systems) to maintain field water levels
- geographically exempt areas
- the majority of abstractions covered by Crown and visiting forces exemptions

Defra are still developing their policies to resolve some of the issues raised during the consultation process. They will publish their proposals before new regulations are implemented and expect to do this at least 3 months before commencement so that we can issue guidance to those affected by the changes.

Where we have details of these abstractions, we've included them in our assessments to consider how they impact on the catchment.

## 5. List of abbreviations

ALS	Abstraction Licensing Strategy
AP	Assessment Point
CED	Common End Date
Defra	Department of Environment Fisheries and Rural Affairs
EFI	Ecological Flow Indicator
GEP	Good Ecological Potential
GES	Good Ecological Status
GW	Groundwater
HMWB	Heavily Modified Water Body
HoF	Hands off Flow
HoL	Hands off Level
MI/d	Megalitres per day
Q95	The flow of a river which is exceeded on average for 95% of the time.
SAC	Special Areas of Conservation
SPA	Special Protection Areas
SSSI	Sites of Special Scientific Interest
UKTAG	United Kingdom's Technical Advisory Group
WB	Water body
WFD	Water Framework Directive

## 6. Glossary

Abstraction	Removal of water from a source of supply (surface or groundwater).
Abstraction licence	The authorisation granted by the Environment Agency to allow the removal of water.
Assessment Point	A significant point on a river, often where two major rivers join or at a gauging station.
Catchment	The area from which precipitation and groundwater will collect and contribute to the flow of a specific river.
Consumptive abstraction	Abstraction where a significant proportion of the water is not returned either directly or indirectly to the source of supply after use. For example for the use of spray irrigation.
Discharge	The release of substances (such as water and sewage) into surface waters.
Environmental flow indicator	Flow indicator to prevent environmental deterioration of rivers, set in line with new UK standards set by UKTAG.
Groundwater	Water that is contained in underground rocks.
Hands off flow	A condition attached to an abstraction licence which states that if flow (in the river) falls below the level specified on the licence, the abstractor will be required to reduce or stop the abstraction.
Hands off level	A river flow or borehole (groundwater) level below which an abstractor is required to reduce or stop abstraction.
Impoundment	An impoundment is a structure that obstructs or impedes the flow of inland water, such as a dam, weir or other constructed works.
Surface water	This is a general term used to describe all water features such as rivers, streams, springs, ponds and lakes.
Water body	Units of either surface water or groundwater at which assessments are completed for WFD.

## Would you like to find out more about us or about your environment?

Then call us on

03708 506 506 (Monday to Friday, 8am to 6pm)

email

enquiries@environment-agency.gov.uk

or visit our website

www.gov.uk/environment-agency

incident hotline 0800 807060 (24 hours) floodline 0345 988 1188 (24 hours)

Find out about call charges (www.gov.uk/call-charges)



Environment first: Are you viewing this on screen? Please consider the environment and only print if absolutely necessary. If you are reading a paper copy, please don't forget to reuse and recycle if possible.