

High Speed Rail (West Midlands - Crewe)

Plans and Sections

Volume 2: Sections

Secretary of State for Transport

Department for Transport Great Minster House 33 Horseferry Road London SW1P 4DR Winckworth Sherwood LLP

Minerva House
5 Montague Close
London SE1 9BB
(Parliamentary Agents)

Eversheds Sutherland (International) LLP

1 Wood Street London EC2V 7WS (Parliamentary Agents) High Speed Two (HS2) Ltd.

Two Snowhill
Snow Hill Queensway
Birmingham
B4 6GA



High Speed Rail (West Midlands - Crewe)

Plans and Sections

Volume 2: Sections

Secretary of State for Transport

Department for Transport Great Minster House 33 Horseferry Road London SW1P 4DR Winckworth Sherwood LLP

Minerva House
5 Montague Close
London SE1 9BB
(Parliamentary Agents)

Eversheds Sutherland (International) LLP

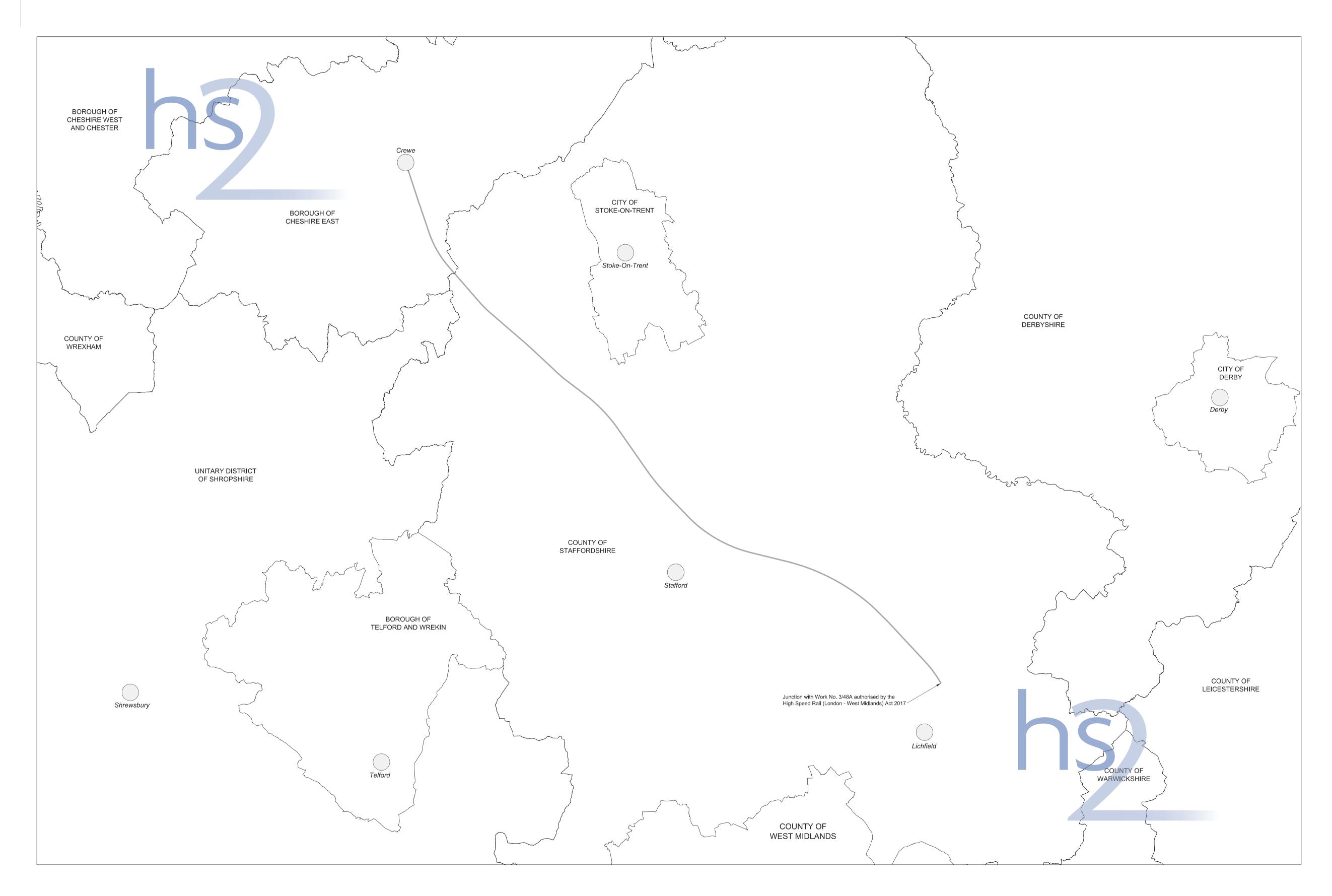
1 Wood Street London EC2V 7WS (Parliamentary Agents) High Speed Two (HS2) Ltd.

Two Snowhill Snow Hill Queensway Birmingham B4 6GA

IN PARLIAMENT - SESSION 2017-19

HIGH SPEED RAIL
(WEST MIDLANDS - CREWE)

SCHEME DIAGRAM





KEY TO PLANS

Centre Line of Surface Work ----- Limit of Deviation for New and Diverted Public Right of Way ----- Centre Line of Tunnel or other Subsurface Work — — — Combined Limit of Deviation for Work and Limit of Deviation for New and Diverted Public Right of Way Combined Limit of Land to be Acquired or Used and Limit of Deviation for New and Diverted Public Right of Way **— — — — —** Limit of Deviation for Work Limit of Land to be Acquired or Used

----- Existing Public Right of Way ----- New Public Right of Way Overhead Power Line — — New/Diverted Overhead Power Lines

Commencement of Work Termination of Work Commencement and Termination of Work

A New / Improved Access

Sheet 1 of 2

IN PARLIAMENT - SESSION 2017-19

INDEX OF WORKS

		Sheet Numbers	
County of St	taffordshire - District of Lichfield	Plans	Sections
Vork No. 1	• • • • • • • • • • • • • • • • • • • •		
Vork No. 2	Access road		
Vork No. 3	, , , ,		
/ork No. 4	1 1		
/ork No. 5			
/ork No. 6			
/ork No. 6A			
/ork No. 6B	Realignment of Crawley Lane		
/ork No. 7/ork No. 7A		•	
ork No. 7A	Access road Access road		
ork No. 76	Access road Access road		2-06 2-06
ork No. 8			
ork No. 9			
ork No. 9A	Access road	•	
ork No. 10	Watercourse diversion		
ork No. 11	Temporary diversion of the A513 Rugeley Road		
/ork No. 12	Temporary bridge		2-07
ork No. 13	Temporary bridge		2-07
ork No. 14	Diversion of a gas main		
ork No. 15	Diversion of Pipe Lane		
ork No. 15A	Realignment of Pipe Lane and Common Lane		2-08
/ork No. 15B	Realignment of Uttoxeter Road		2-08
/ork No. 15C	Realignment of Uttoxeter Road		2-09
ork No. 16	Access road		2-09
ork No. 17	Railway	1-14, 1-15, 1-19, 1-20, 1-21	2-10, 2-11, 2-12
ork No. 18	Diversion of Uttoxeter Road	1-14	2-14
ork No. 18A	Diversion of Stonyford Lane	1-14	2-14
ork No. 18B	Access road		2-14
ork No. 18C	Road	1-14	2-14
ork No. 18D	Realignment of Uttoxeter Road and Blithbury Road		2-14
ork No. 18E	Realignment of Uttoxeter Road		
ork No. 19	Access road		
ork No. 20	Diversion of Blithbury Road		
ork No. 20A	Diversion of Stonyford Lane		
ork No. 20B	Diversion of Hadley Gate Lane		
ork No. 20C	Diversion of Hadley Gate Lane		
ork No. 20D	Diversion of Blithbury Road		
ork No. 21	Bridge		
ork No. 22	Diversion of Newlands Lane.		
ork No. 22A	Access road		
ork No. 22B Ork No. 23	Access road		
ork No. 23	Access road Realignment of Newlands Lane		
ork No. 24A	Diversion of Moor Lane		
ork No. 24B	Realignment of Moor Lane.		
ork No. 246	Diversion of a watercourse		
ork No. 25	Diversion of a watercourse. Diversion of Uttoxeter Road		
ork No. 26A	Road	·	
ork No. 26B	Access road	•	
ork No. 27	Diversion of Moreton Brook	•	
ork No. 28	Access road		
ork No. 29.			

County of Staffordshire - Borough of Stafford

Work No. 17	Railway	1-21, 1-23, 1-24, 1-26	2-12, 2-13
Work No. 30	Realignment of Bishton Lane	1-21, 1-22	2-20
Work No. 30A	Access road		2-20
Work No. 30B	Access road	1-21	
Work No. 31		1-23	
Work No. 32	Diversion of a gas main	1-23	
Work No. 33	Diversion of a gas main	1-23, 1-24	
Work No. 34	Access road	1-23	
Work No. 35	Diversion of fuel pipeline	1-23, 1-24	2-21
Work No. 36	Realignment of the A51 Lichfield Road	1-24	2-22
Nork No. 36A	Diversion of Tolldish Lane	1-23, 1-24	2-22
Nork No. 36B	Temporary diversion of Tolldish Lane	1-23, 1-24	
Vork No. 37	Temporary bridge	1-24	2-22
Nork No. 38	Temporary bridge	1-24	2-22
Vork No. 39	Temporary bridge	1-24	2-22
Vork No. 40	Temporary bridge	1-24	2-22
Vork No. 41	Temporary bridge	1-24	2-23
Vork No. 42	Diversion of a gas main	1-24	2-23
Vork No. 43		1-24	
Vork No. 43A		1-26, 1-27	
		1-27 [.]	
Nork No. 44	Diversion of fuel pipeline	1-26, 1-28	2-24
Vork No. 45		1-26	
Vork No. 46	Diversion of a gas main	1-26, 1-28	2-24
Vork No. 47			
Vork No. 48		1-28, 1-30, 1-31, 1-32, 1-33,1-34	
Vork No. 49	Access road		2-28
Vork No. 49A	Access road	4.20	2-28

Sheet Numbers

County of Staffordshire - Borough of Stafford		Plans	Sections
Work No. 50	Access road.	1-30	2-28
Work No. 51	Diversion of the A518 Weston Road	1-30	2-28
Work No. 51A	Access road	1-30.	2-28
Work No. 51B	Access road		
Work No. 52	Access road		
Work No. 53	Footbridge.		
Work No. 53A			
Work No. 54	Diversion of Sandon Road		
Work No. 54A	Road		
Work No. 54B	Diversion of Hopton Lane		
Work No. 55	Access road		
Work No. 56.	Access road.		
Work No. 56A	Access road.		
Work No. 57	Diversion of fuel pipeline	1-32	2-30
Work No. 58.	Diversion of a gas main	1-32	2-30
Work No. 59.			
Work No. 60	Diversion of Marston Lane	1-32, 1-33	
Work No. 60A	Realignment of Marston Lane and Yarlet Lane.		2-31
Work No. 60B	Realignment of Marston Lane		2-31
Work No. 61	Realignment of the A34 Stone Road		
Work No. 61A			
Work No. 62	Railway		
Work No. 63			2-35
Work No. 64		1-35	2-35
Work No. 65			
Work No. 66			
Work No. 67	Railway		
Work No. 67A	Railway siding		
Work No. 67B	Railway siding		
Work No. 67C	Railway	1-37, 1-38	2-38
Work No. 67D	Railway	•	
Work No. 68	Diversion of Eccleshall Road	,	
Work No. 68A	Access road	1-37	
Work No. 68B			
Work No. 69			
Work No. 69A		1-40.	
Work No. 69B			
Work No. 70	······································		
Work No. 70A		·	
Work No. 70B			
Work No. 71	· · · · · · · · · · · · · · · · · · ·		
Work No. 72			
Work No. 72A			
Work No. 73		•	
Work No. 74			
Work No. 75			
Work No. 75A			
Work No. 76			
Work No. 77			
Work No. 78	· · · · · · · · · · · · · · · · · · ·		
Work No. 78A			
Work No. 78B	· ·		
Work No. 78C			
Work No. 79	1 7 0		
Work No. 80			
Work No. 81	······································	,	
Work No. 82			
Work No. 83			
Work No. 84			
Work No. 85			
Work No. 86	<u> </u>		
Work No. 87			
Work No. 88	• • • • • • • • • • • • • • • • • • • •		
Work No. 89			
Work No. 90	Diversion of Bent Lane	1-46	2-51

INDEX OF WORKS

. . .2-57

Sheet Numbers County of Staffordshire - Borough of Newcastle-under-Lyme Plans Sections ..1-46, 1-47, 1-48. ..1-46, 1-47. Railway Diversion of Dog Lane and Bent Lane Work No. 81. . . .2-47, 2-48 . . .2-50 . . .2-50 Work No. 88. Work No. 88A. Diversion of Meece Brook. 1-47 1-46 1-46, 1-47 1-47, 1-48 . . .2-51 Work No. 89. . Access road... . Diversion of Bent Lane . . .2-51 Work No. 90. . Diversion of the A53 Newcastle Road. . 2-51 Work No. 91. .Temporary diversion of the A53 Newcastle Road. . 2-51 Work No. 91A. Work No. 91B. . Access road.2-51 ...2-52 ...2-52 Work No. 92. . .Road. . . .1-48. . . .1-49. . . Work No. 92A. . Access road. Work No. 92B. . Access road. . . .2**-**52 .1-49, 1-51, 1-53, 1-57. . . . 2-53, 2-54 Work No. 93. ..Railway.. Work No. 94. . Temporary bridge over the West Coast Main Line . . .2-55 . .1-51. . . .1-51. . Work No. 95. . Access road... . . .2-55 Work No. 96. . Access road. . . .2-55 . .1-51, 1-53 Work No. 97. ..Diversion of Manor Road . .2-55 Work No. 97A. . Access road. Work No. 97B. . .Road. . Work No. 98. . . Access road. 1-51 1-53 1-53 1-53 1-53, 1-54 1-54 1-54 1-55 1-55 Work No. 99. . Access road. Work No. 100. . Access road. Work No. 101. ..Diversion of the A525 Bar Hill Road. Work No. 101A . .2-56 . Access road. Work No. 101B. . . .2-56 . Realignment of the A525 Bar Hill Road. Work No. 101C ..Realignment of the A525 Bar Hill Road... . . .2-56 Work No. 101D. ..Realignment of the A525 Bar Hill Road.. . . .2-57 Work No. 101E. ..Realignment of the A525 Bar Hill Road and the A525 Woore Road2-57 Work No. 102. Bridge . Road . . .2-58 . .1-53, 1-57 ...2-58 Work No. 103. ...1-57... ...1-58... ...2-58 Work No. 104. . Access road. . . .2-59 Work No. 105. ..Railway.. Unitary District of Shropshire ...2-57 ...2-57 ...2-57 . Realignment of the A525 Bar Hill Road and the A525 Woore Road . Work No. 101E

Realignment of the A525 Newcastle Road and the A525 Woore Road.

..Realignment of the A525 Newcastle Road ...

..Realignment of the A525 Newcastle Road.

Work No. 101F.

Work No. 101G.

Work No. 101H.

Sheet Numbers

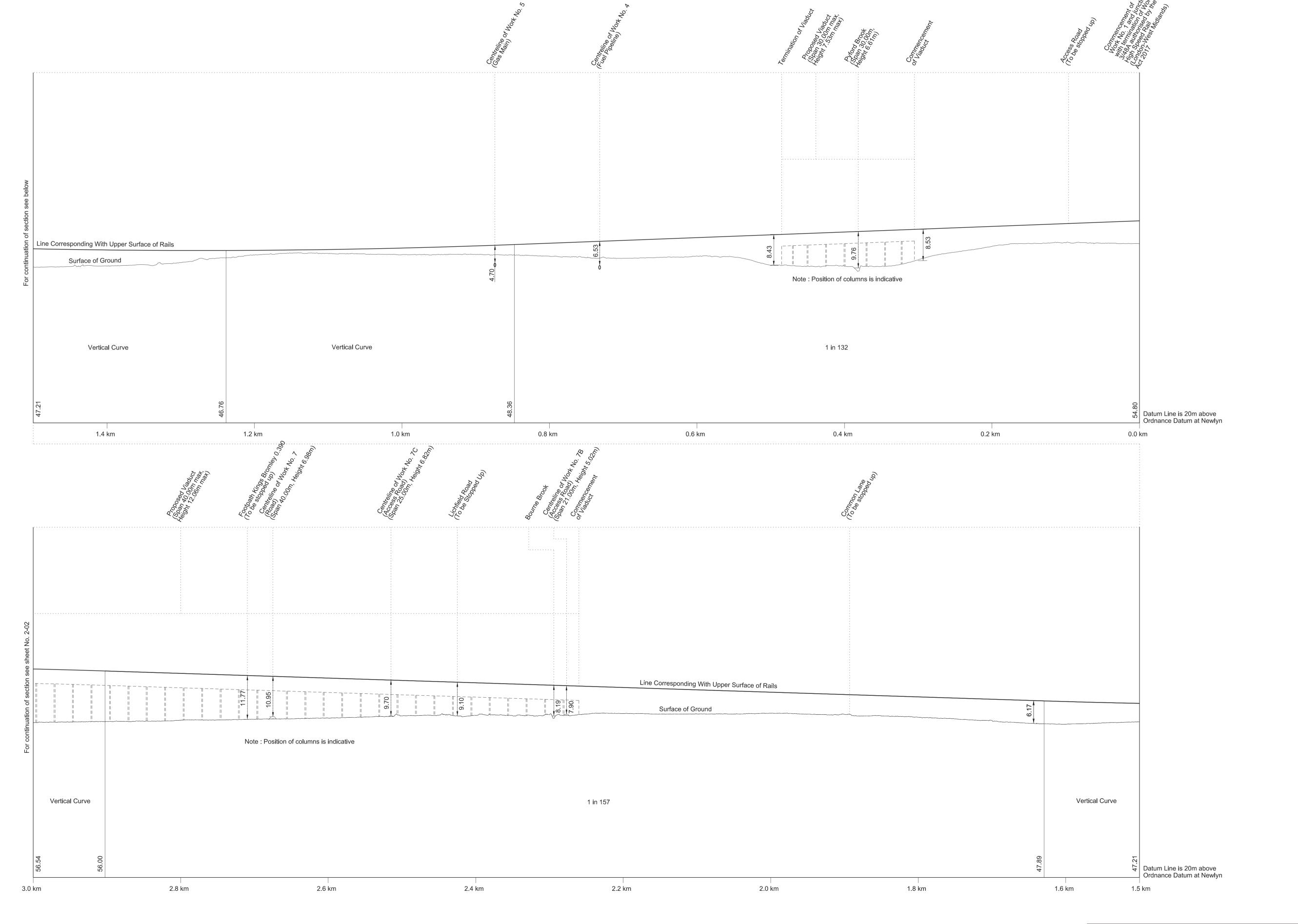
County of Cheshire - Borough of Cheshire East		Plans	Sections
Work No. 105	Railway		2-59, 2-60, 2-61
Work No. 106	Railway		
Work No. 107	Railway	, ,	
Work No. 108	Diversion of Checkley Lane		
Work No. 108A	Access road		2-65
Work No. 108B	Access road		2-65
Work No. 108C	Access road	1-58.	2-66
Nork No. 109	Diversion of a gas main.		2-66
Nork No. 110	Diversion of a gas main.		2-66
Nork No. 111	Diversion of Den Lane and Wrinehill Road		2-66
Nork No. 111A	Access road		2-66
Work No. 112	Railway		
Nork No. 113	Railway	, , ,	•
Nork No. 114	Access road	'	
Vork No. 115	Access road	1-59. 1-60	2-69
Vork No. 116	Access road	1-60	2-70
Vork No. 116A		1-60, 1-61	2-70
Vork No. 117	Access road	1-60, 1-61	2-70
Nork No. 117A	Access road	1-61	2-71
Nork No. 118	Road	1-61, 1-62	2-71
Nork No. 118A			2-71
Work No. 119	Diversion of a gas main.	1-61	2-71
Nork No. 120	Footbridge		2-71
Nork No. 121			
Vork No. 122	Diversion of Newcastle Road		2-72
Nork No. 122A	Road	1-62	2-73
Nork No. 122B	Road	1-62	2-73
Nork No. 123	Road	1-62	2-73
Nork No. 124	Access road	1-62	2-73
Nork No. 125	Access road		2-73
Nork No. 126	Road	1-62	2-73
Vork No. 126A	Diversion of Casey Lane	1-62	2-73
Vork No. 127	Access road	1-64	2-74
Nork No. 128	Railway		2-74
Vork No. 129			2-74
Vork No. 130	Railway improvements.		
Work No. 131		·	

FOR PLAN OF WORK SEE SHEET No. 1-02 and 1-05

IN PARLIAMENT - SESSION 2017-19

HIGH SPEED RAIL
(WEST MIDLANDS - CREWE)


Work No. 1 (Railway)



FOR PLAN OF WORK SEE SHEET No. 1-10 and 1-11

SECTIONS

IN PARLIAMENT - SESSION 2017-19 HIGH SPEED RAIL (WEST MIDLANDS - CREWE) Work No. 1 (Railway)



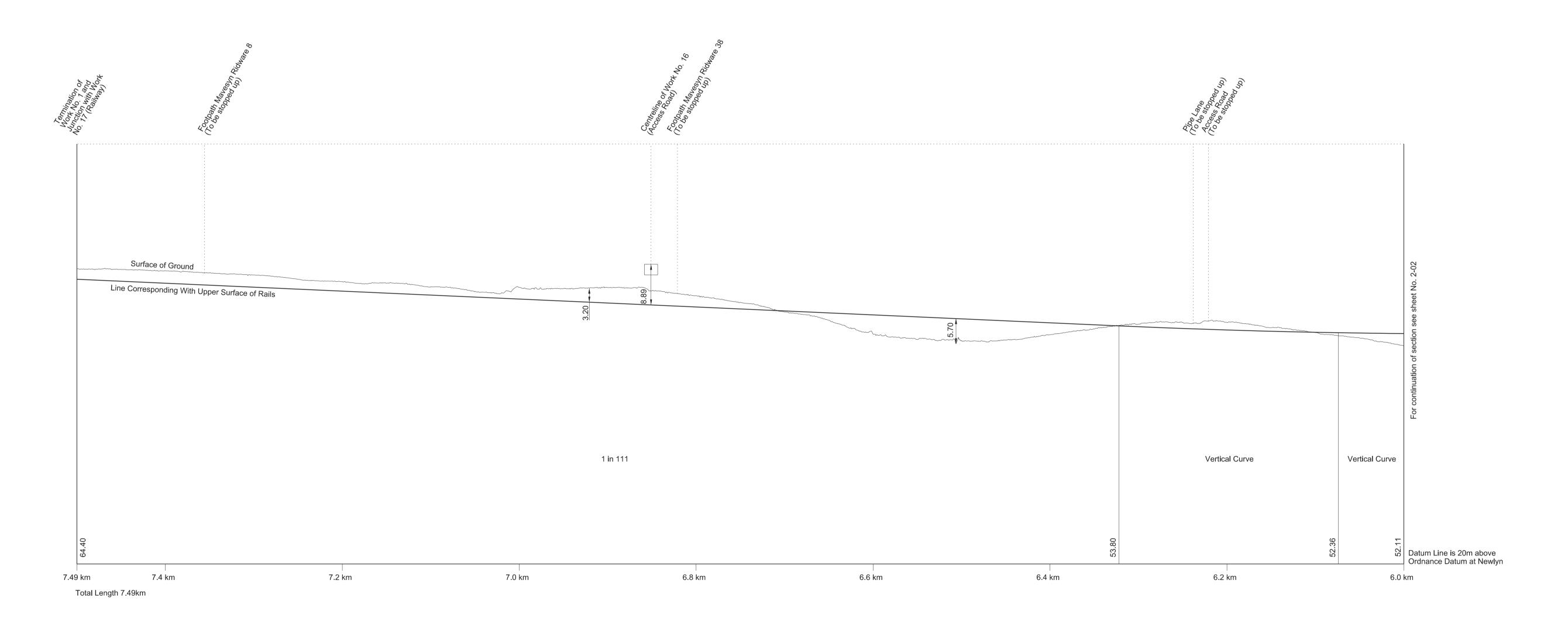
IN PARLIAMENT - SESSION 2017-19

HIGH SPEED RAIL
(WEST MIDLANDS - CREWE)

Work No. 1 (Railway)

SECTIONS


FOR PLAN OF WORK SEE SHEET No. 1-13



IN PARLIAMENT - SESSION 2017-19

HIGH SPEED RAIL
(WEST MIDLANDS - CREWE)

Work No. 2 (Access Road)



SHEET No. 2-05

IN PARLIAMENT - SESSION 2017-19

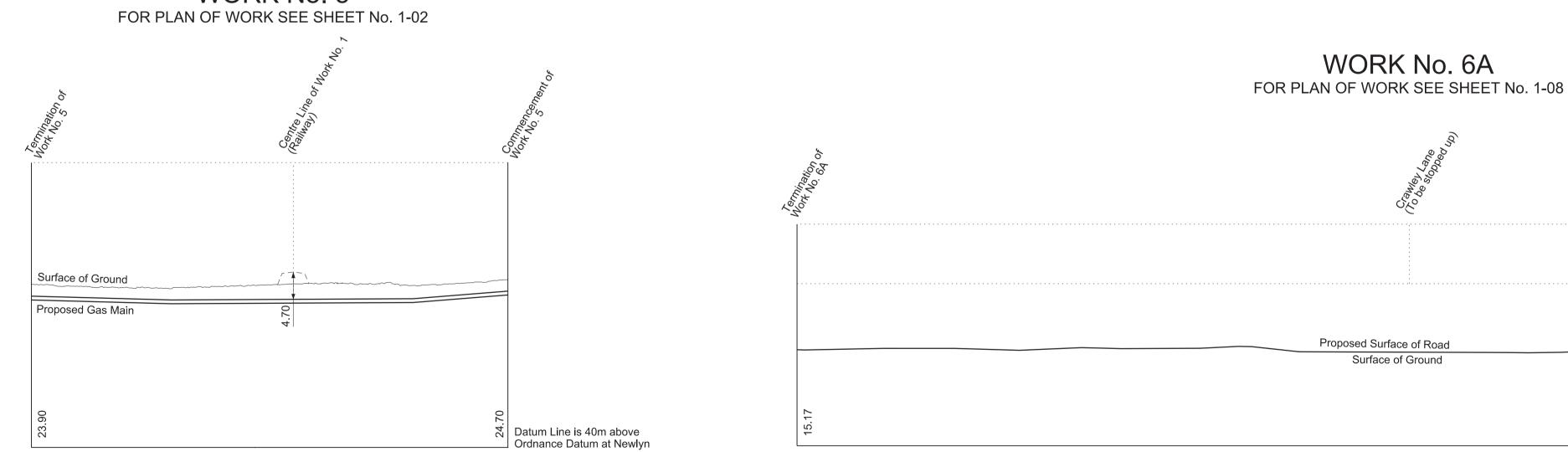
HIGH SPEED RAIL (WEST MIDLANDS - CREWE)

Work No. 3 (Temporary Bridge)
Work No. 4 (Fuel Pipeline)
Work No. 5 (Gas Main)
Work No. 6 (Access Road)
Work No. 6A (Road)



WORK No. 3 WORK No. 4 FOR PLAN OF WORK SEE SHEET No. 1-02 FOR PLAN OF WORK SEE SHEET No. 1-02 Proposed Surface of Bridge Surface of Ground Proposed Surface of Road Proposed Fuel Pipeline Surface of Ground Surface of Ground Datum Line is 40m above Ordnance Datum at Newlyn Datum Line is 40m above
Ordnance Datum at Newlyn Datum Line is 35m above Ordnance Datum at Newlyn Greatest inclination of proposed road 1 in 50

WORK No. 5



Greatest inclination of proposed road 1 in 46

300

RevHB01

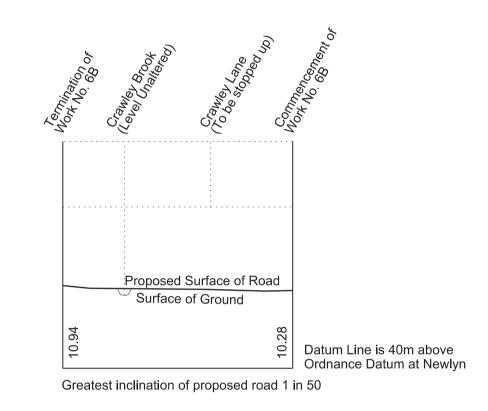
Datum Line is 45m above Ordnance Datum at Newlyn

IN PARLIAMENT - SESSION 2017-19

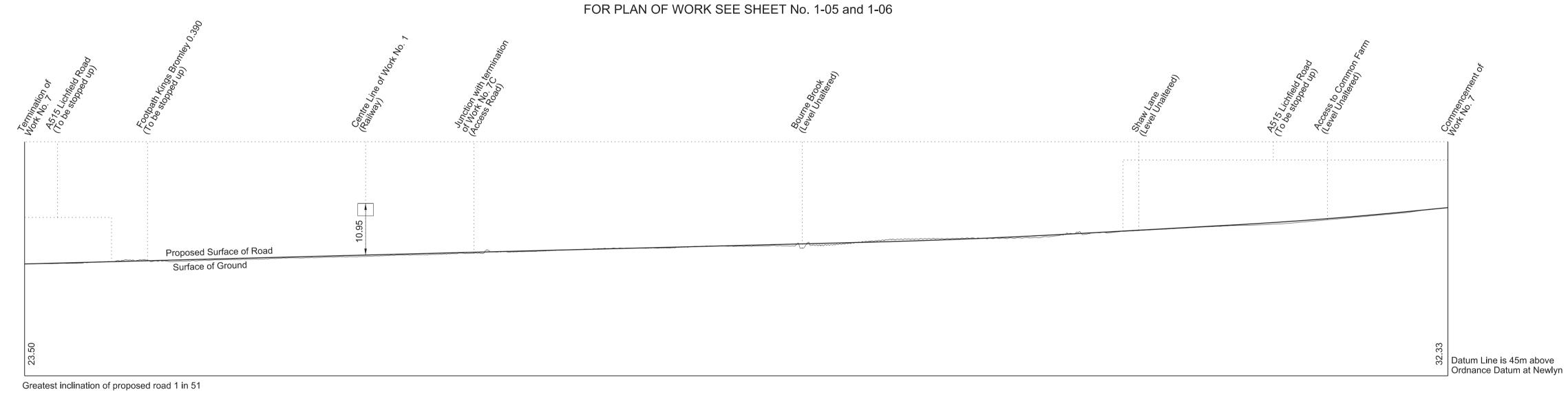
HIGH SPEED RAIL (WEST MIDLANDS - CREWE) Works Nos. 6B and 7 (Roads) Works Nos. 7A, 7B and 7C (Access Roads)

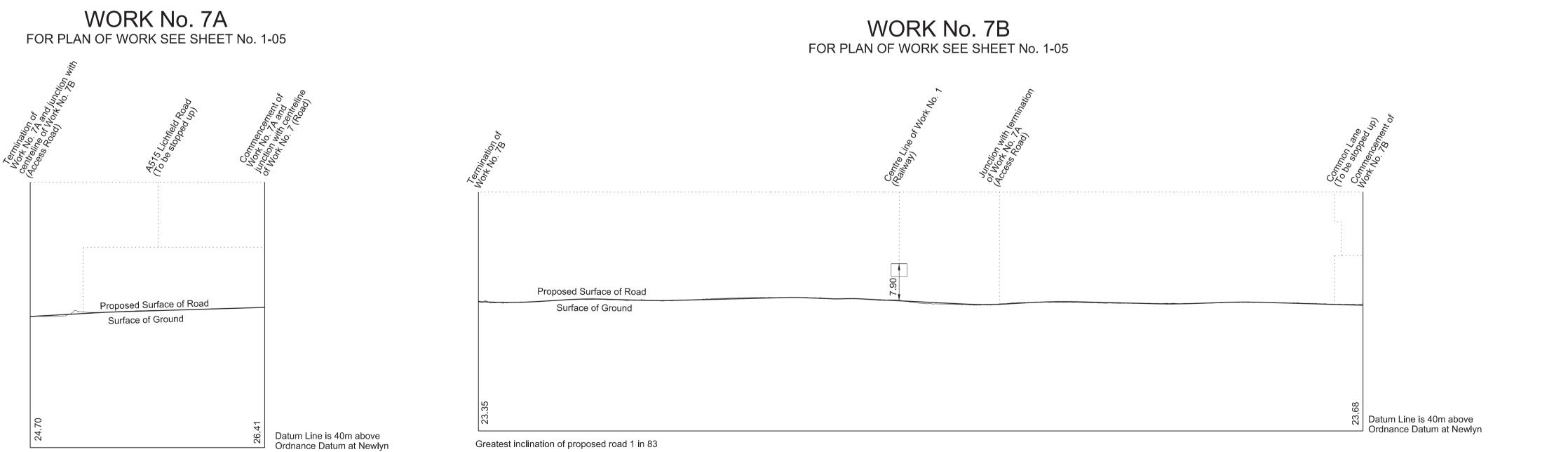
WORK No. 7

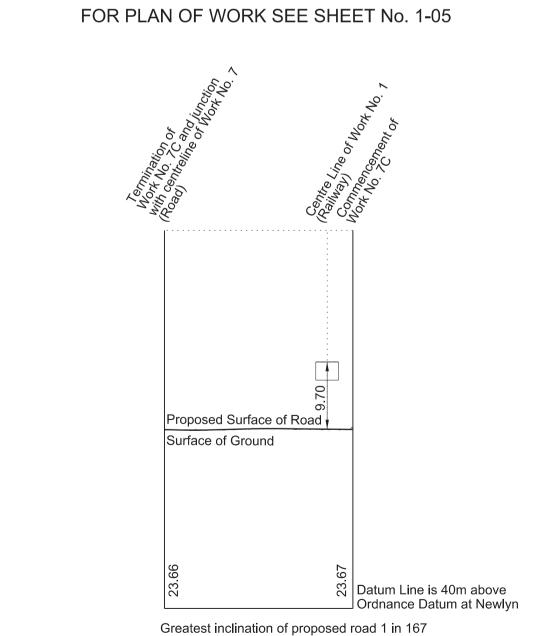
WORK No. 6B FOR PLAN OF WORK SEE SHEET No. 1-08



Greatest inclination of proposed road 1 in 91







WORK No. 7C

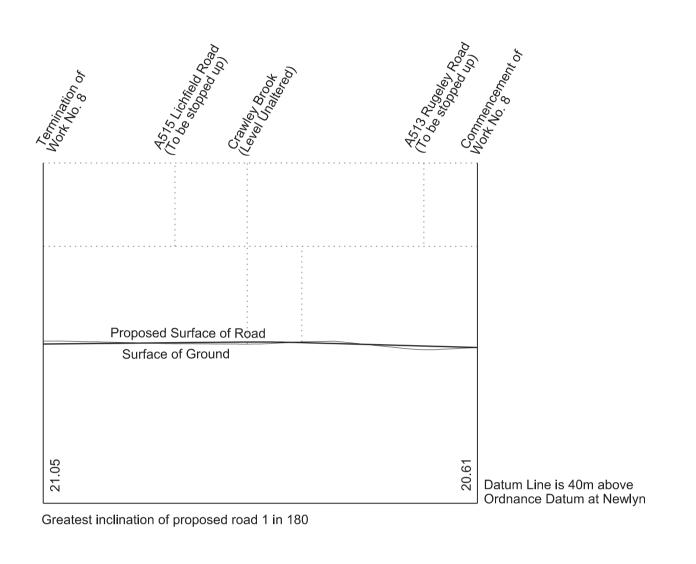
Datum Line is 40m above Ordnance Datum at Newlyn

IN PARLIAMENT - SESSION 2017-19

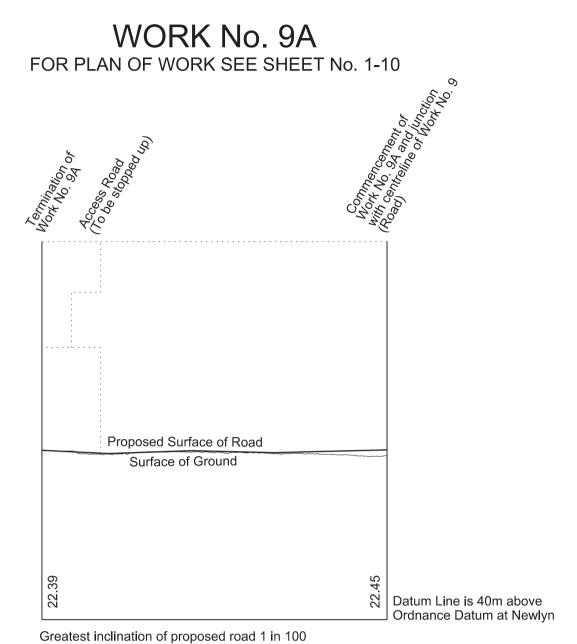
HIGH SPEED RAIL (WEST MIDLANDS - CREWE)

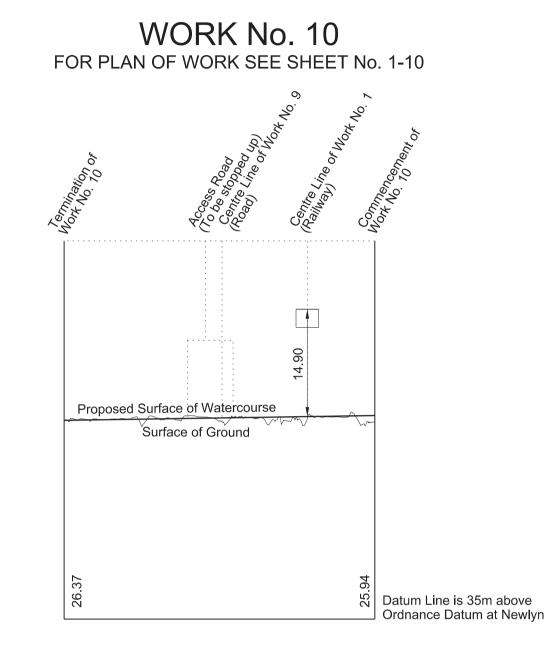
Works Nos. 8 and 9 (Roads)
Work No. 9A (Access Road)
Work No. 10 (Watercourse)
Work No. 11 (Temporary Road)
Works Nos. 12 and 13 (Temporary Bridges)
Work No. 14 (Gas Main)

WORK No. 8 FOR PLAN OF WORK SEE SHEET Nos. 1-05,1-08 and 1-10

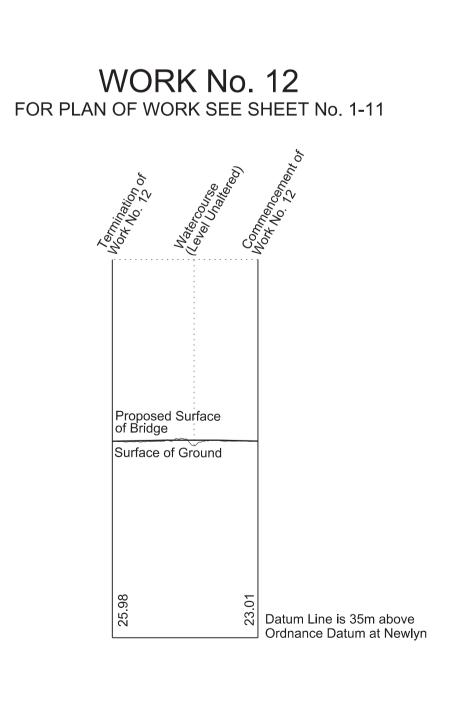


WORK No. 9 FOR PLAN OF WORK SEE SHEET Nos. 1-05 and 1-10 Proposed Surface of Road Surface of Ground

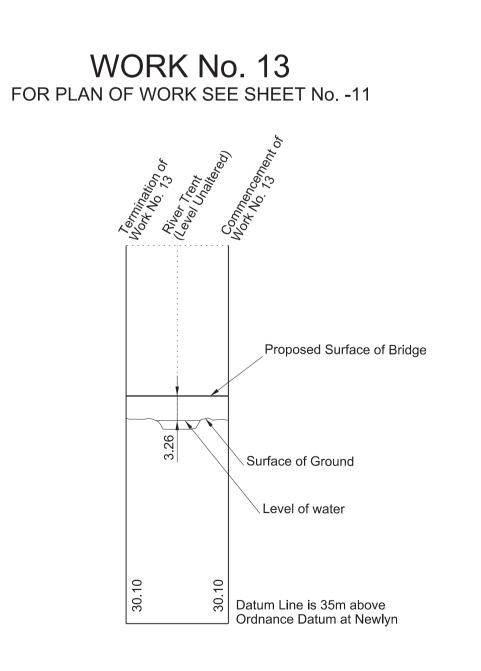


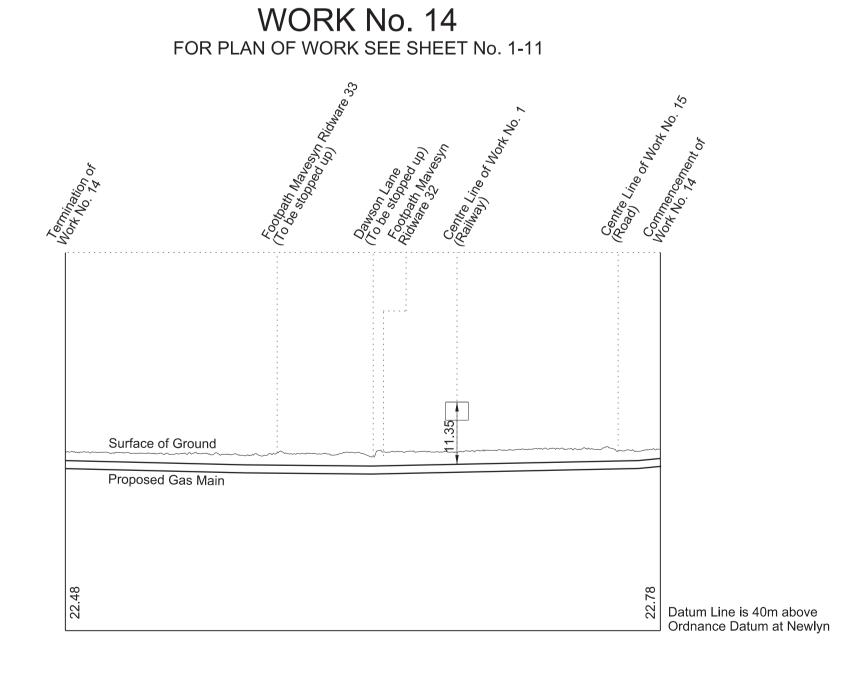


WORK No. 11 FOR PLAN OF WORK SEE SHEET No. 1-10 Proposed Surface of Road Surface of Ground Datum Line is 35m above
Ordnance Datum at Newlyn Greatest inclination of proposed road 1 in 31



300





Greatest inclination of proposed road 1 in 200

RevHB01


SHEET No. 2-08

IN PARLIAMENT - SESSION 2017-19

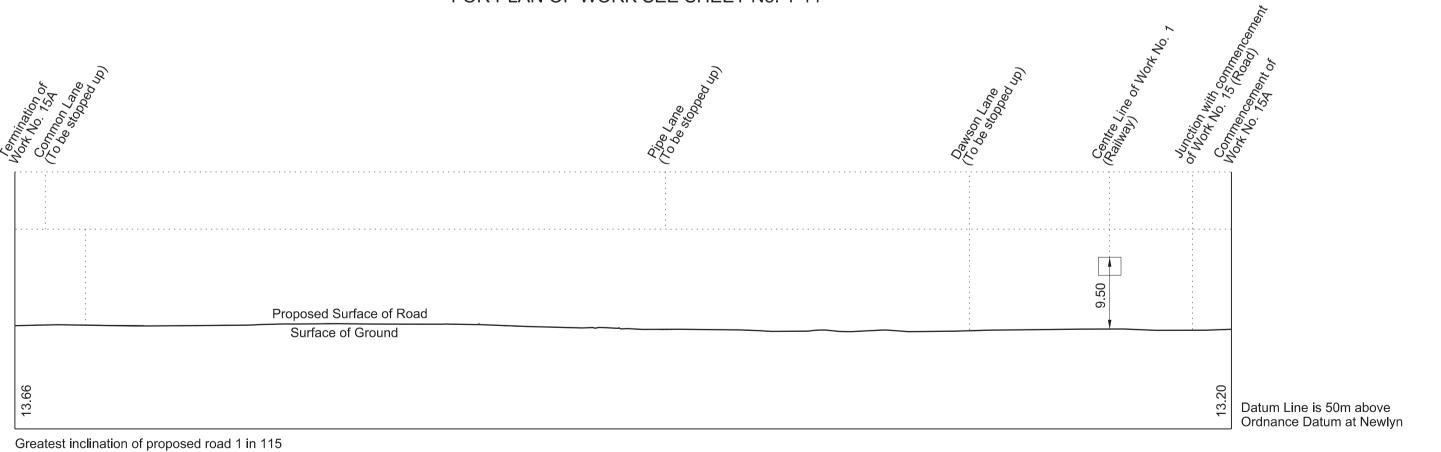
HIGH SPEED RAIL
(WESR MIDLANDS - CREWE)

Works Nos. 15, 15A and 15B (Roads)

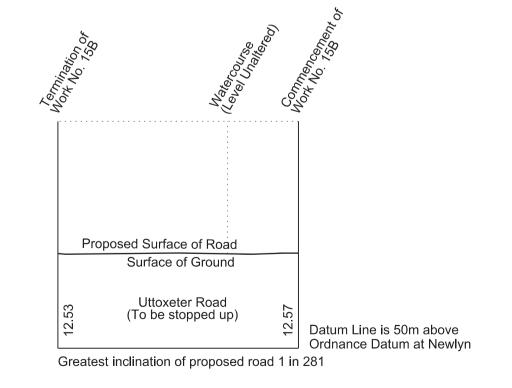




WORK No. 15A FOR PLAN OF WORK SEE SHEET No. 1-11



WORK No. 15B FOR PLAN OF WORK SEE SHEET No. 1-12




SHEET No. 2-09

IN PARLIAMENT - SESSION 2017-19

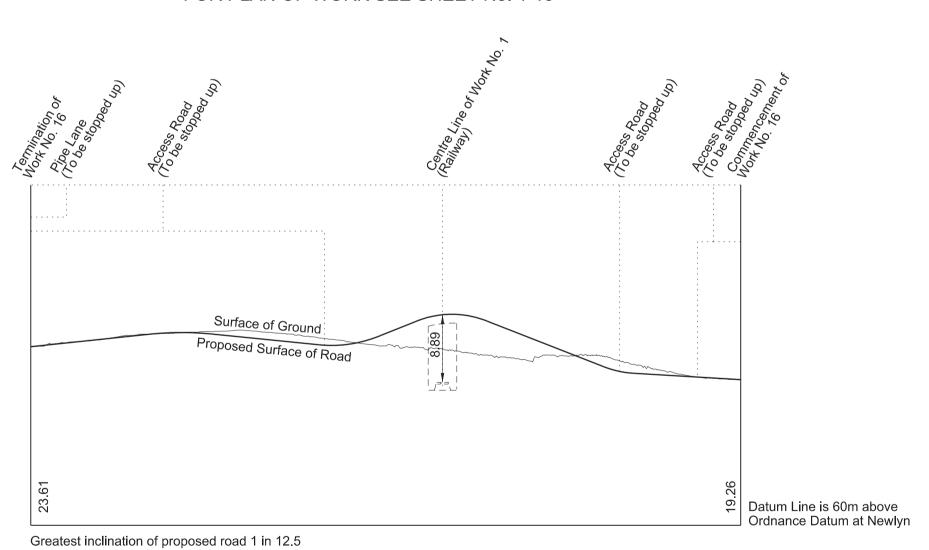
HIGH SPEED RAIL
(WEST MIDLANDS - CREWE)

Work No. 15C (Road)
Work No. 16 (Access Road)





WORK No. 16 FOR PLAN OF WORK SEE SHEET No. 1-13




FOR PLAN OF WORK SEE SHEET No. 1-14 and 1-15

IN PARLIAMENT - SESSION 2017-19

HIGH SPEED RAIL
(WEST MIDLANDS - CREWE)

Work No. 17 (Railway)




FOR PLAN OF WORK SEE SHEET No. 1-19 and 1-20

IN PARLIAMENT - SESSION 2017-19

HIGH SPEED RAIL
(WEST MIDLANDS - CREWE)

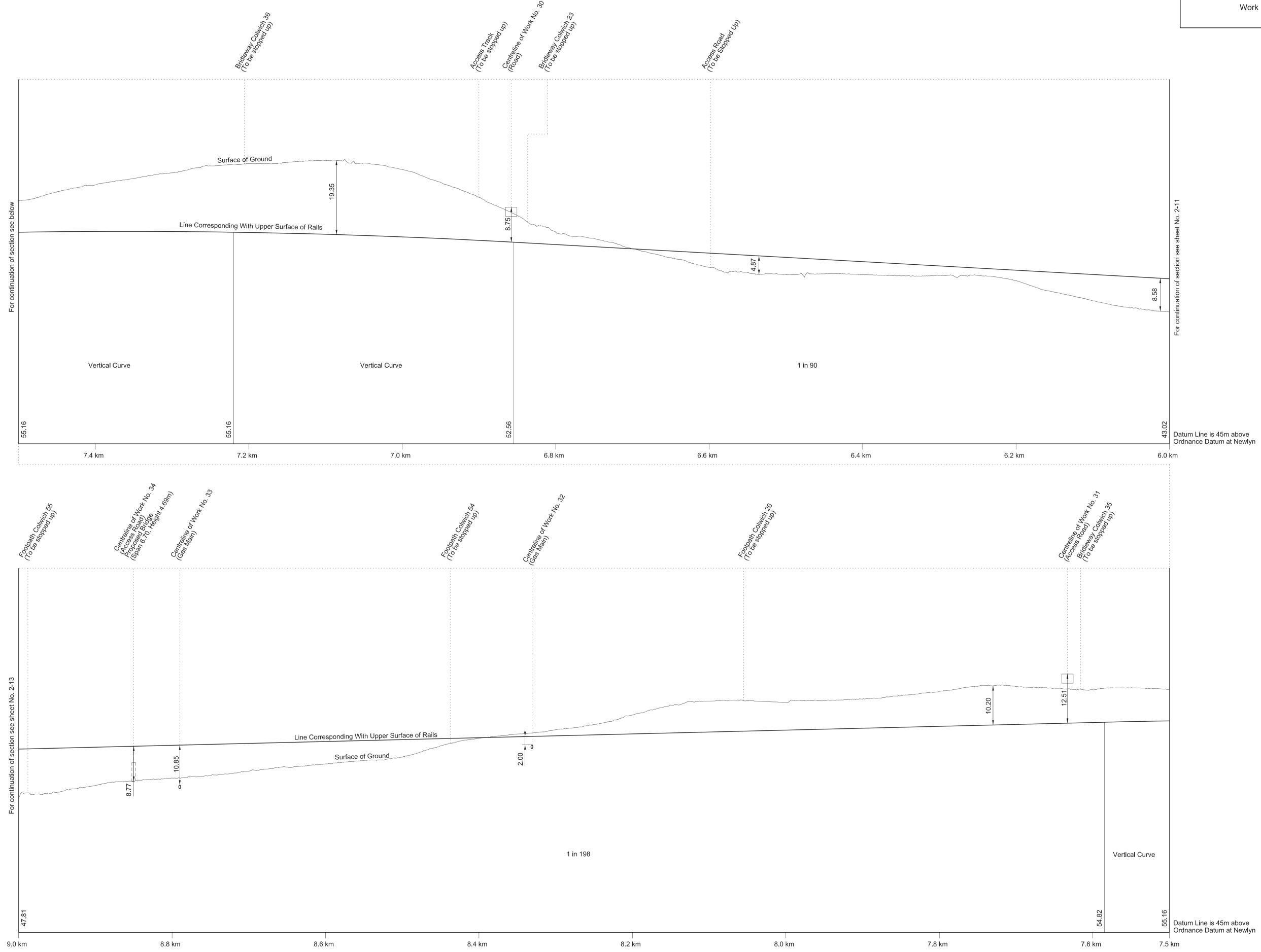
Work No. 17 (Railway)



SHEET No. 2-12

IN PARLIAMENT - SESSION 2017-19 HIGH SPEED RAIL (WEST MIDLANDS - CREWE)






SECTIONS

FOR PLAN OF WORK SEE SHEET No. 1-21 and 1-23

FOR PLAN OF WORK SEE SHEET No. 1-24 and 1-26

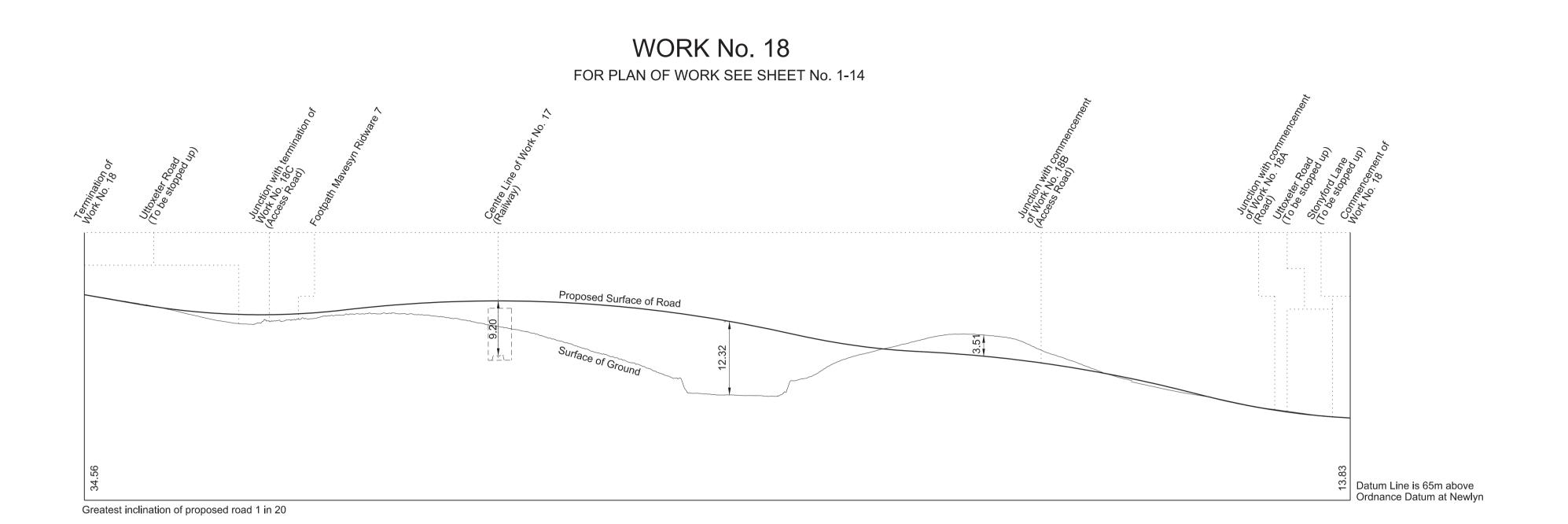
IN PARLIAMENT - SESSION 2017-19 HIGH SPEED RAIL (WEST MIDLANDS - CREWE) Work No. 17 (Railway)

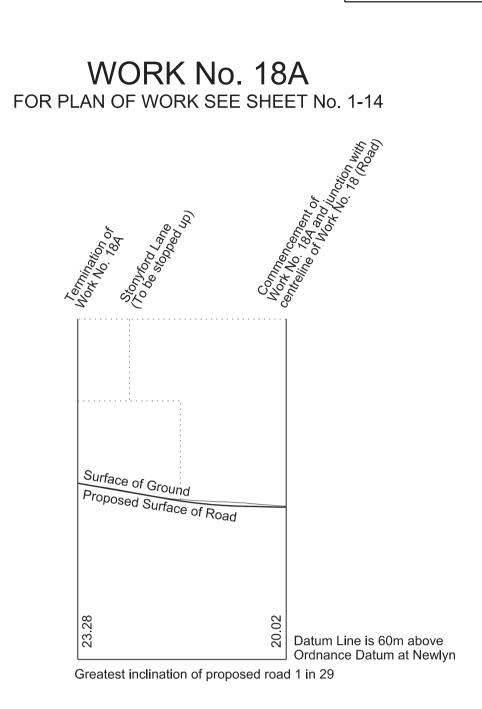



IN PARLIAMENT - SESSION 2017-19


HIGH SPEED RAIL (WEST MIDLANDS - CREWE)

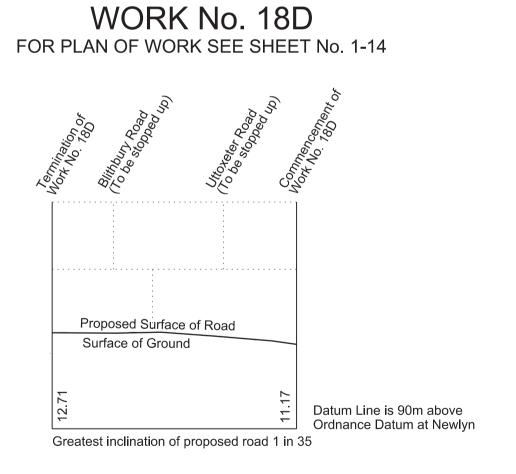
Works Nos. 18, 18A, 18C and 18D (Roads)
Work No. 18B (Access Road)







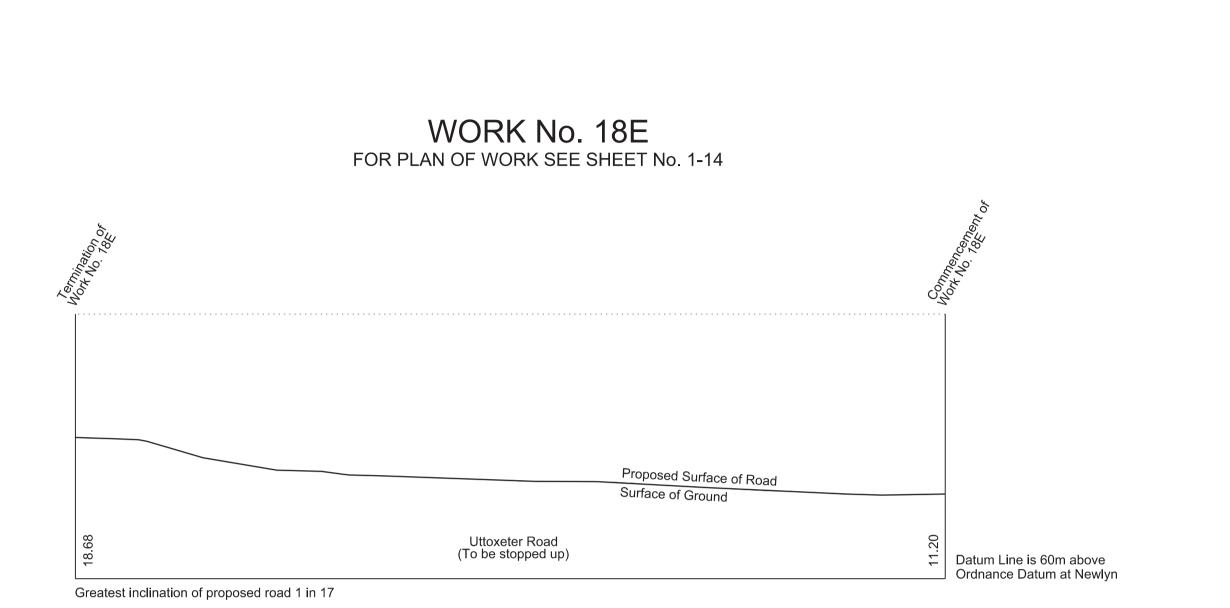


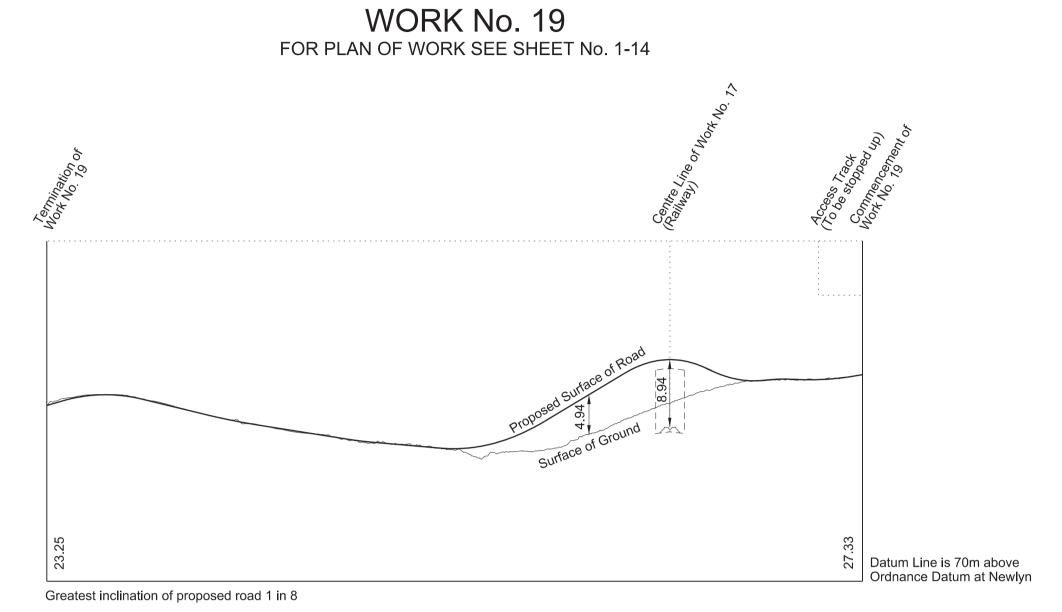


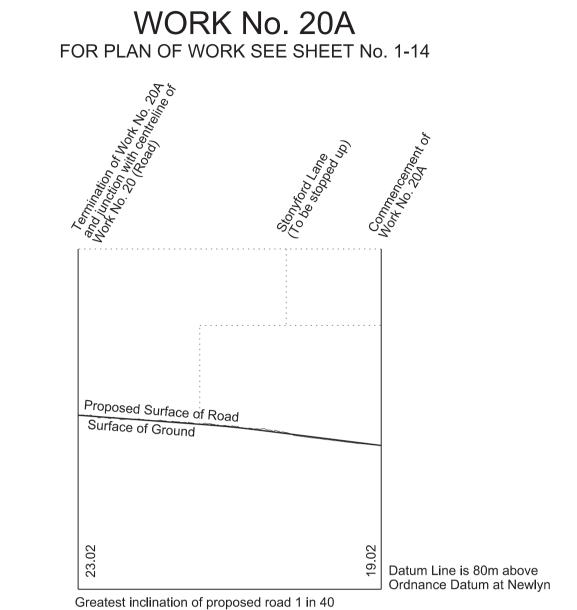
SHEET No. 2-15


IN PARLIAMENT - SESSION 2017-19 HIGH SPEED RAIL (WEST MIDLANDS - CREWE)

Works Nos. 18E, 20 and 20A (Roads) Work No. 19 (Access Road)

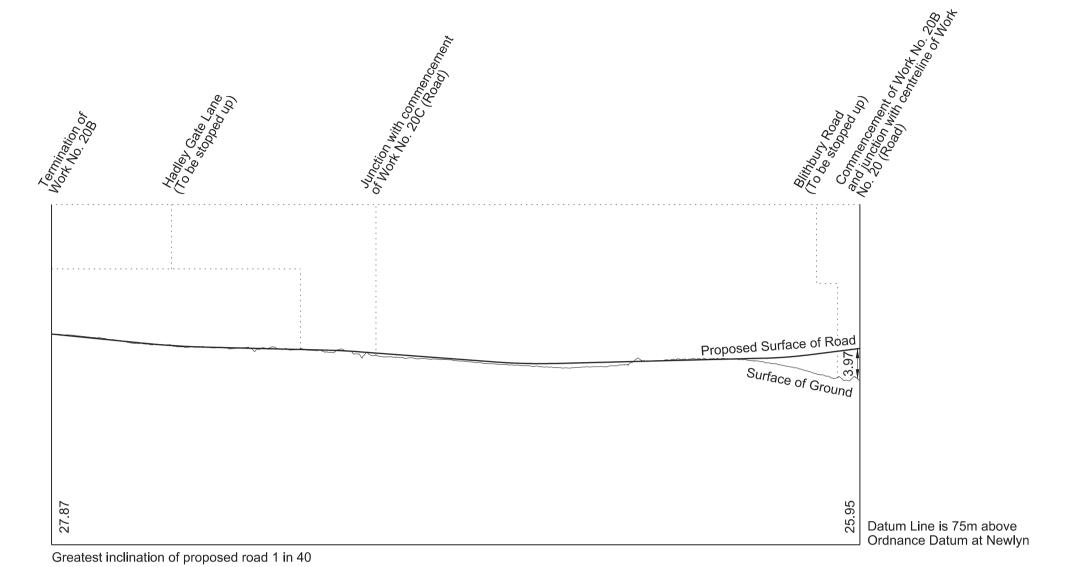




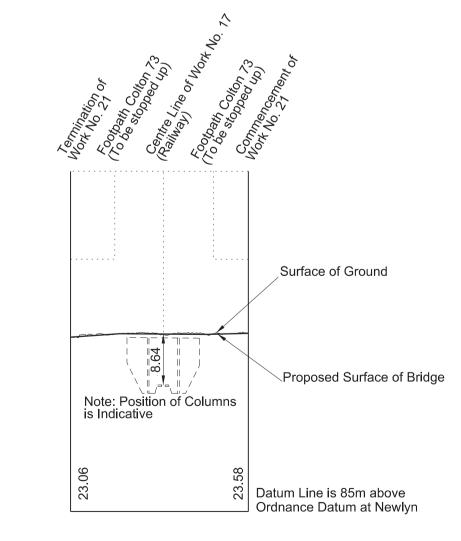




WORK No. 20B FOR PLAN OF WORK SEE SHEET No. 1-14 and 1-15



WORK No. 21
FOR PLAN OF WORK SEE SHEET No. 1-15



Horizontal scale 1:2500 at A1 size res 100 0 100 200 300

SECTIONS

WORK No. 20C

FOR PLAN OF WORK SEE SHEET No. 1-14

Surface of Ground

➤ Proposed Surface of Road

Datum Line is 75m above
Ordnance Datum at Newlyn

Greatest inclination of proposed road 1 in 40

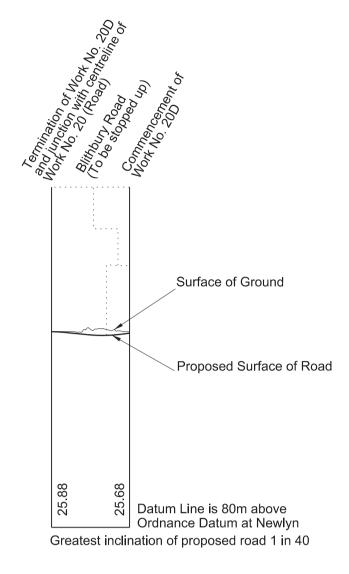
IN PARLIAMENT - SESSION 2017-19

HIGH SPEED RAIL
(WEST MIDLANDS - CREWE)

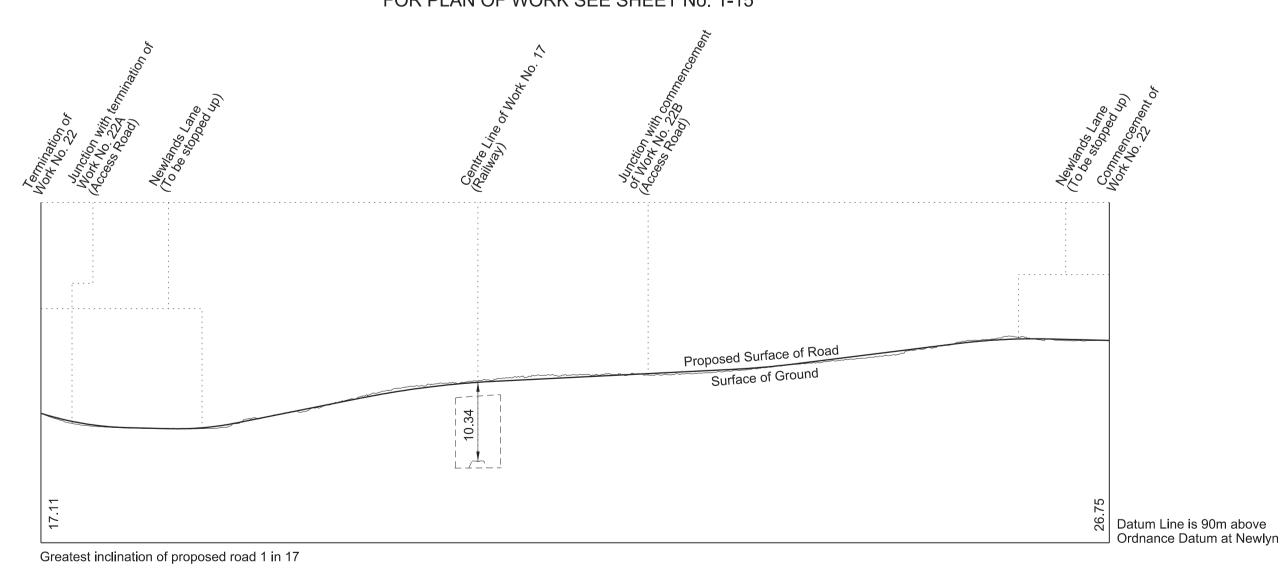
SHEET No. 2-16

Works Nos. 20B, 20C, 20D and 22 (Roads)
Work No. 21 (Bridge)

WORK No. 20D FOR PLAN OF WORK SEE SHEET No. 1-15







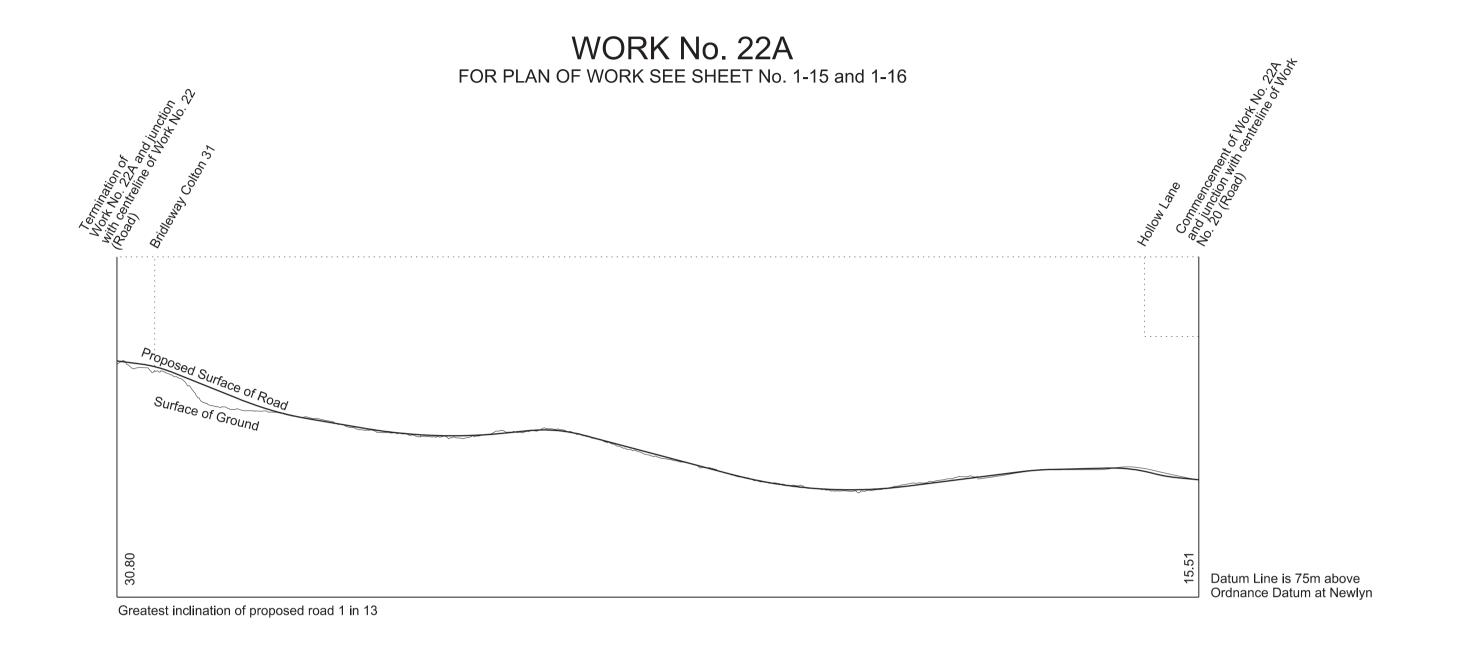
Vertical scale 1:500 at A1 size

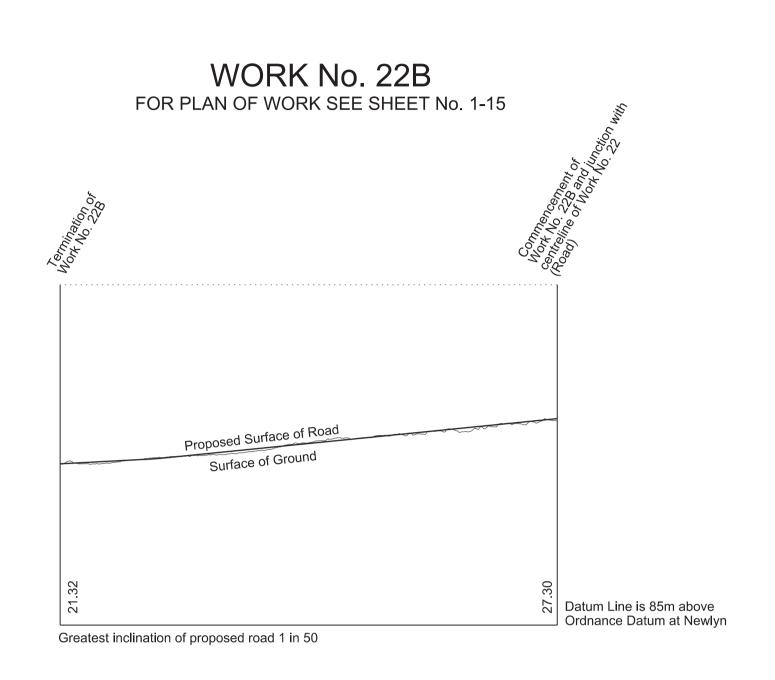
RevHB01


SHEET No. 2-17

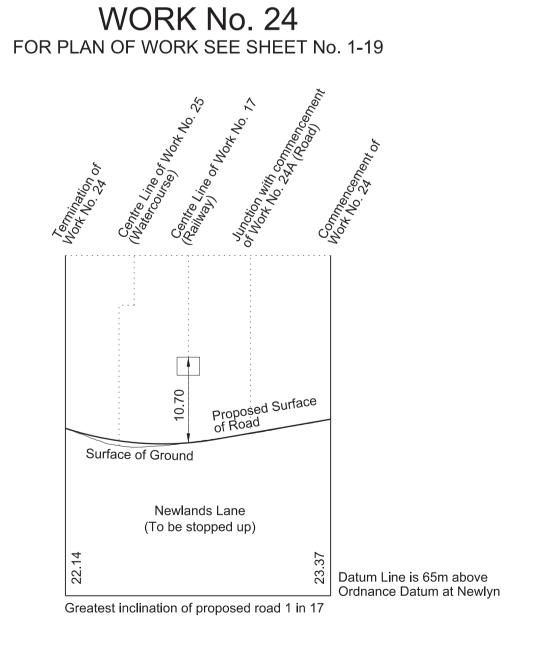
IN PARLIAMENT - SESSION 2017-19 HIGH SPEED RAIL (WEST MIDLANDS - CREWE)

Works Nos. 22A, 22B and 23 (Access Roads) Work No. 24 (Road)





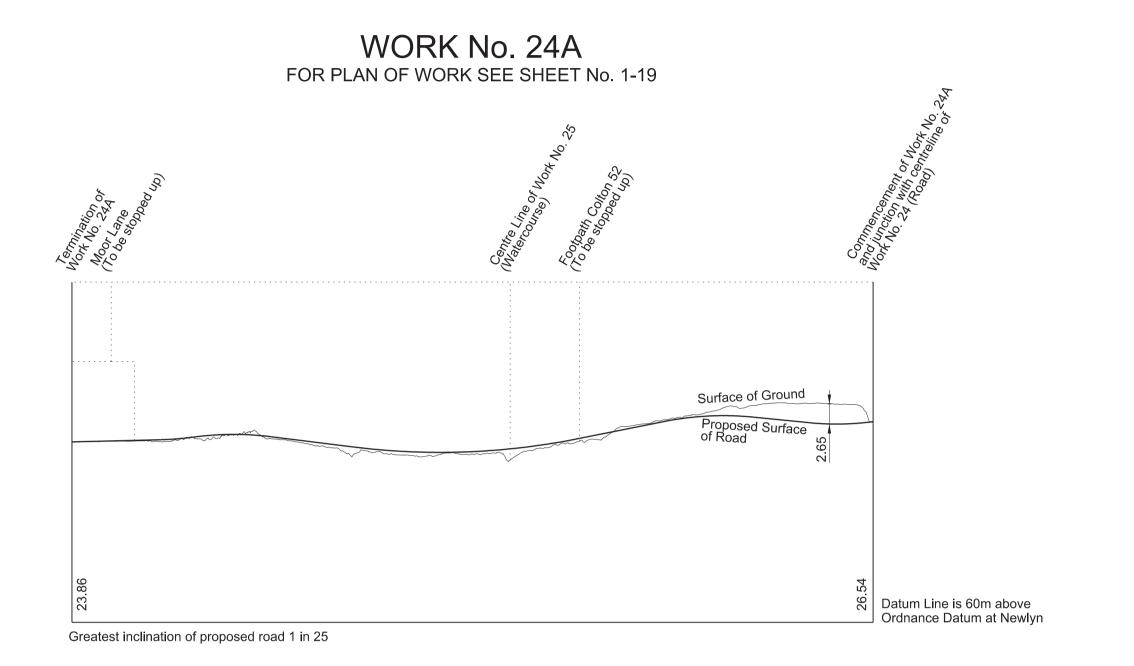





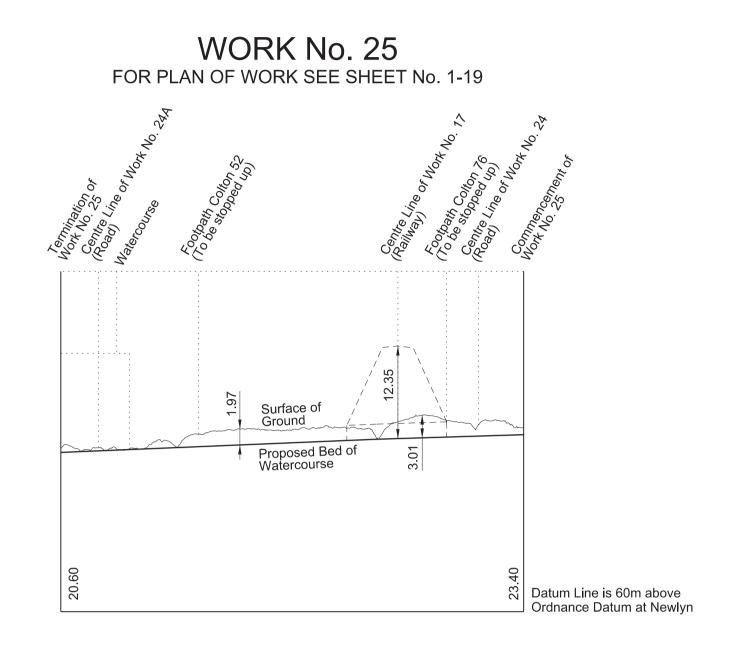
SHEET No. 2-18

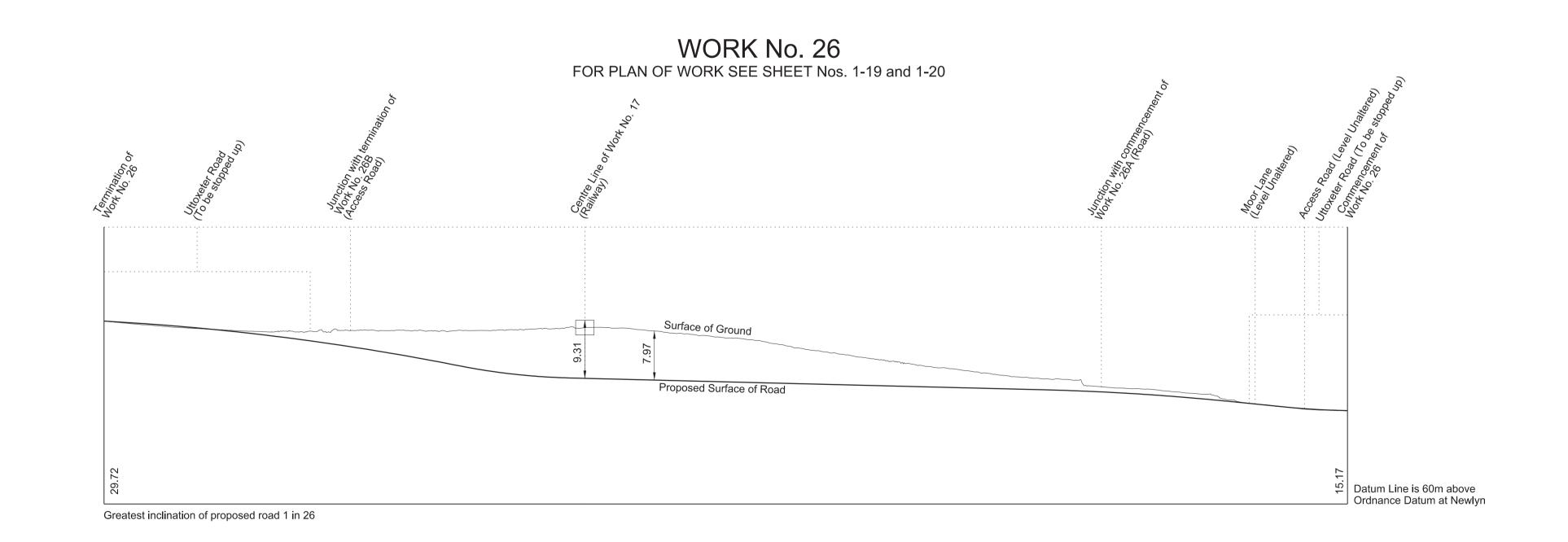
IN PARLIAMENT - SESSION 2017-19

HIGH SPEED RAIL (WEST MIDLANDS - CREWE) Works Nos. 24A, 24B and 26 (Roads) Work No. 25 (Watercourse)








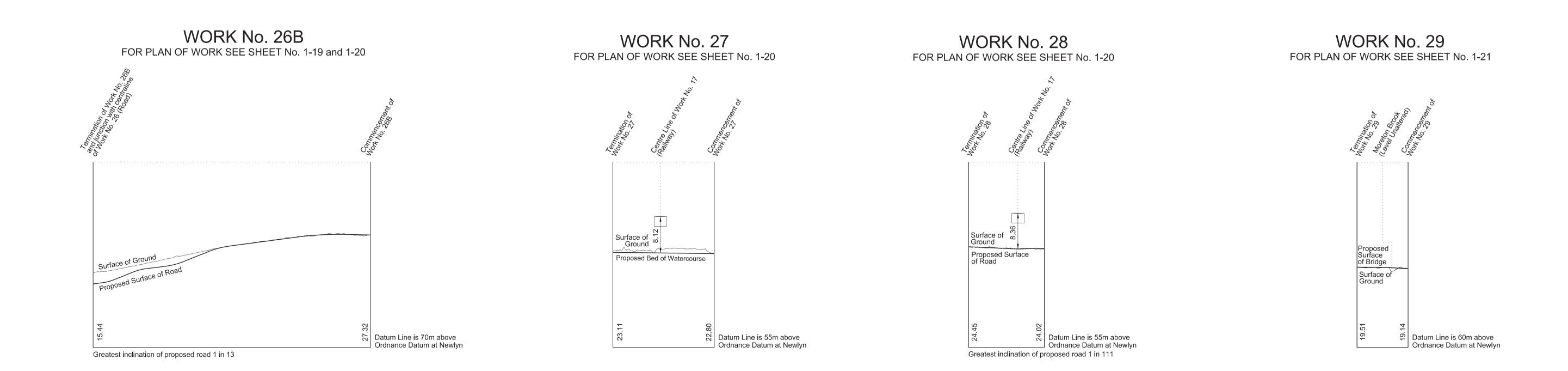


SHEET No. 2-19

IN PARLIAMENT - SESSION 2017-19

HIGH SPEED RAIL (WEST MIDLANDS - CREWE) Work No. 26A (Road)
Works Nos. 26B and 28 (Access Roads)
Work No. 27 (Watercourse)
Work No. 29 (Temporary Bridge)





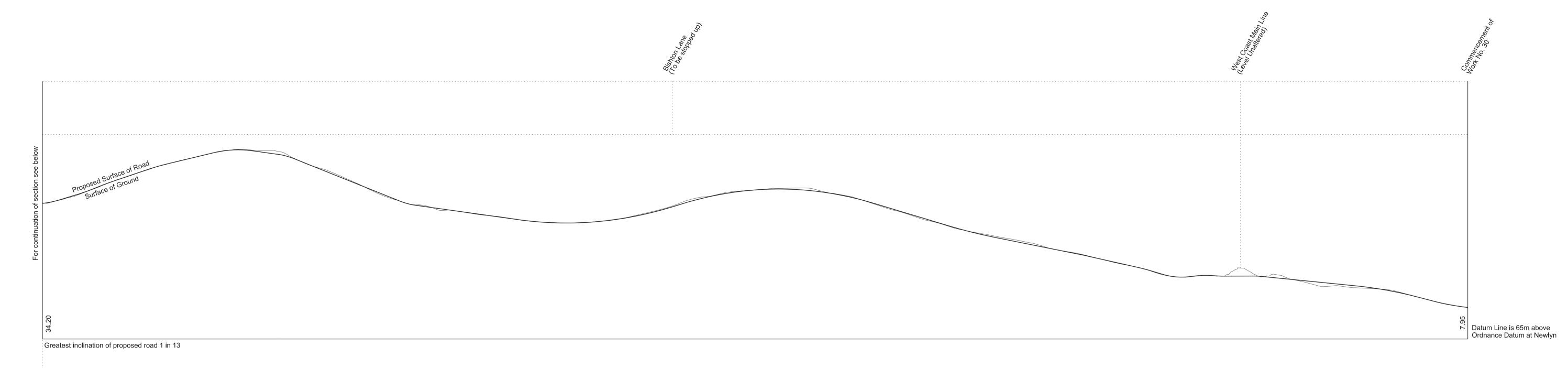
RevHB01

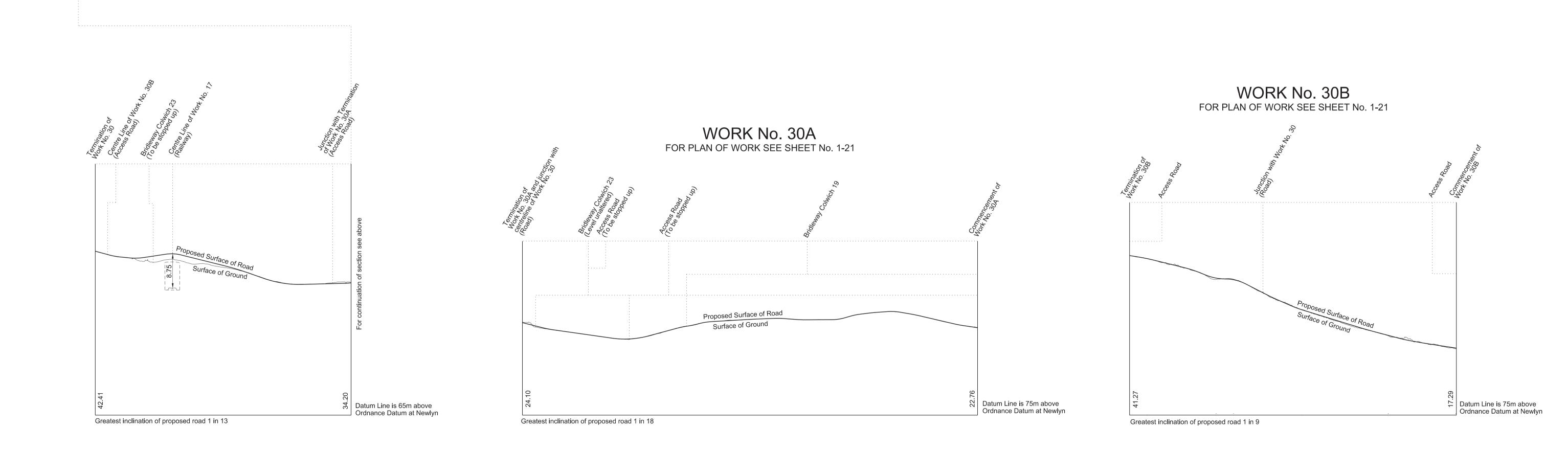
IN PARLIAMENT - SESSION 2017-19

SHEET No. 2-20

HIGH SPEED RAIL (WEST MIDLANDS - CREWE) Work No. 30 (Road) Works Nos. 30A and 30B (Access Roads)

WORK No. 30
FOR PLAN OF WORK SEE SHEET No. 1-21 and 1-22



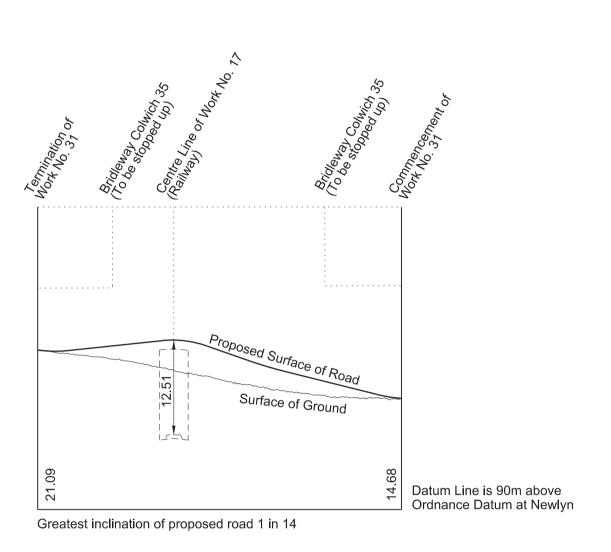


IN PARLIAMENT - SESSION 2017-19

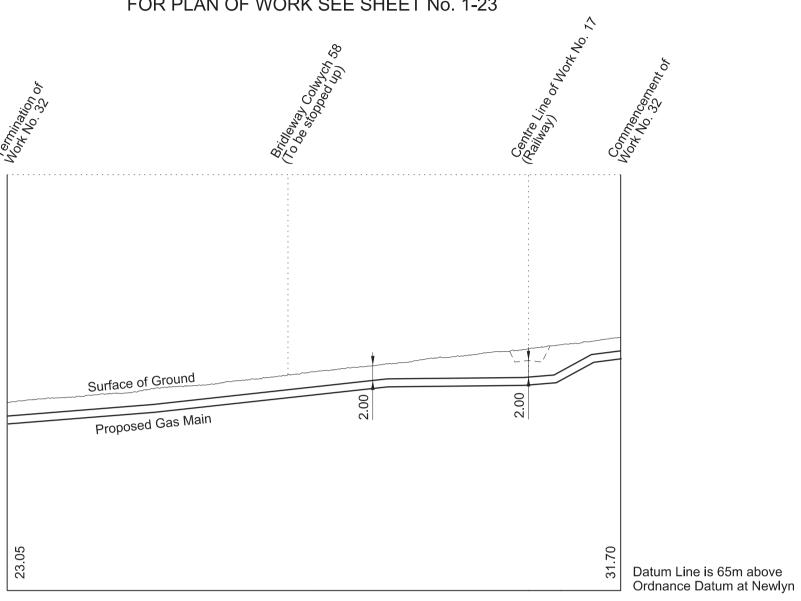
HIGH SPEED RAIL (WEST MIDLANDS - CREWE)

Works Nos. 31 and 34 (Access Roads)
Works Nos. 32 and 33 (Gas Mains)
Work No. 35 (Fuel Pipeline)

WORK No. 31 FOR PLAN OF WORK SEE SHEET No. 1-23




WORK No. 32 FOR PLAN OF WORK SEE SHEET No. 1-23

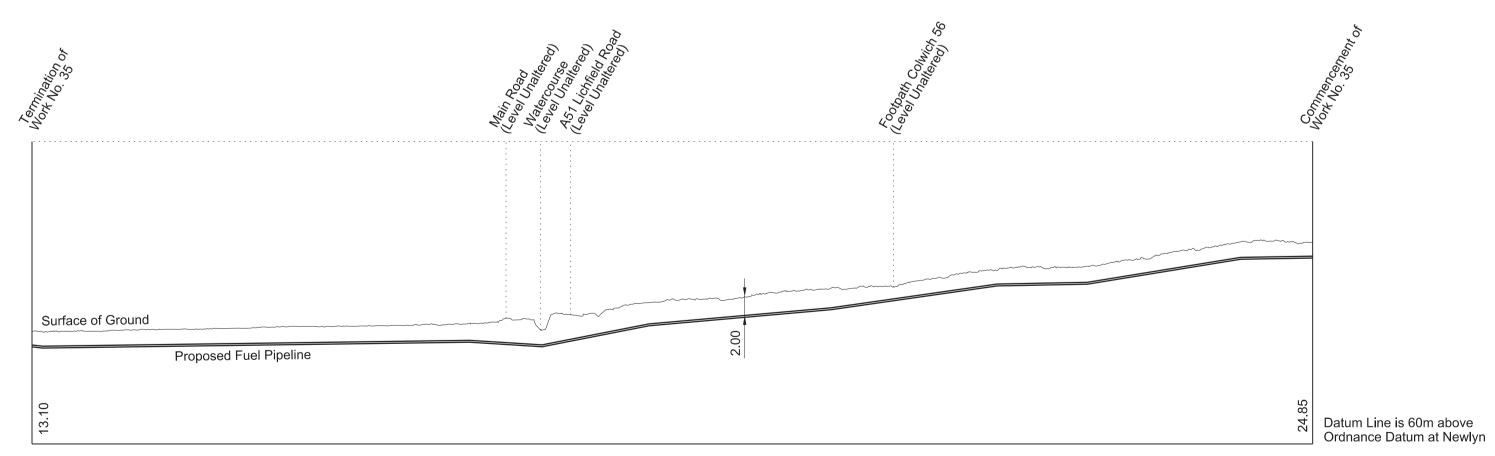


WORK No. 33 FOR PLAN OF WORK SEE SHEET No. 1-23 and 1-24 Surface of Ground Proposed Gas Main Datum Line is 55m above Ordnance Datum at Newlyn

WORK No. 34



WORK No. 35 FOR PLAN OF WORK SEE SHEET No. 1-23 and 1-24



IN PARLIAMENT - SESSION 2017-19

HIGH SPEED RAIL
(WEST MIDLANDS - CREWE)

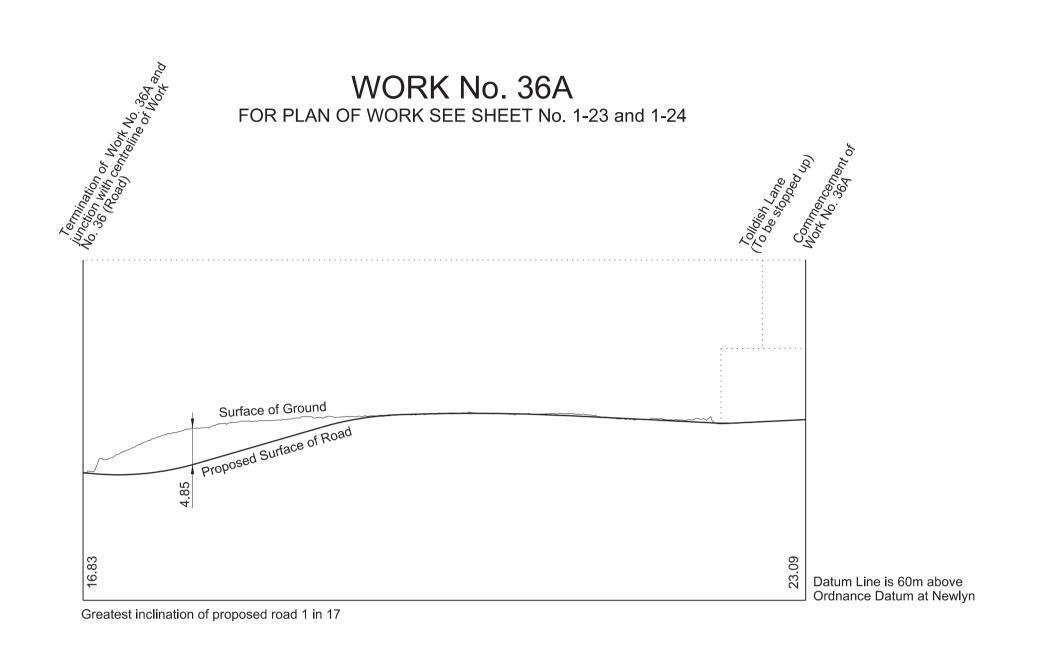
Works Nos. 36 and 36A (Roads)
Work No. 36B (Temporary Road)
Works Nos. 37, 38, 39 and 40 (Temporary Bridges)

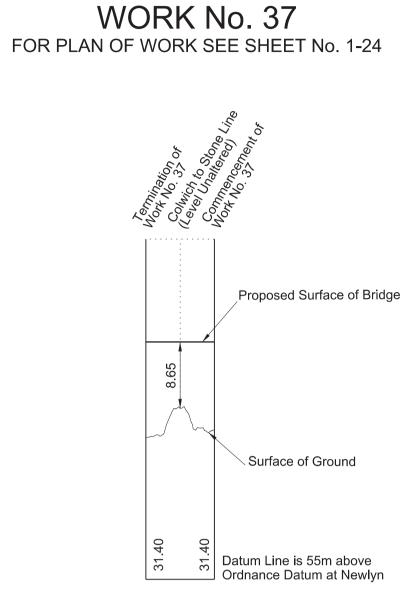
WORK No. 36
FOR PLAN OF WORK SEE SHEET No. 1-24

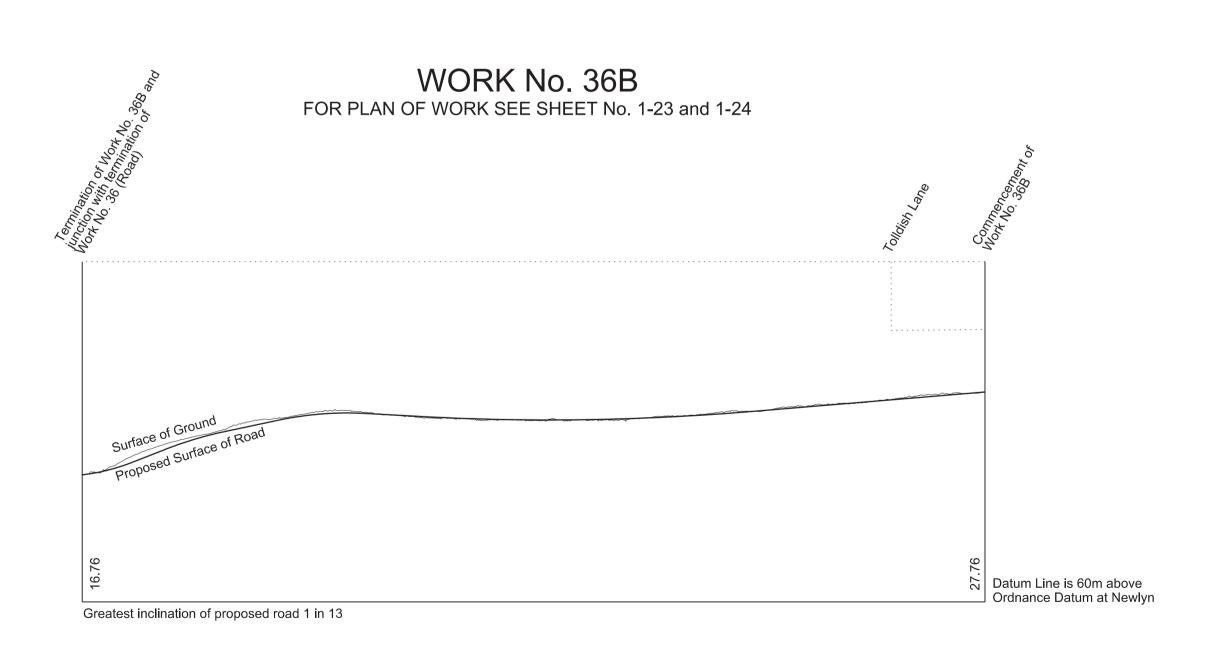
Surface of Ground
Proposed Surface of Road

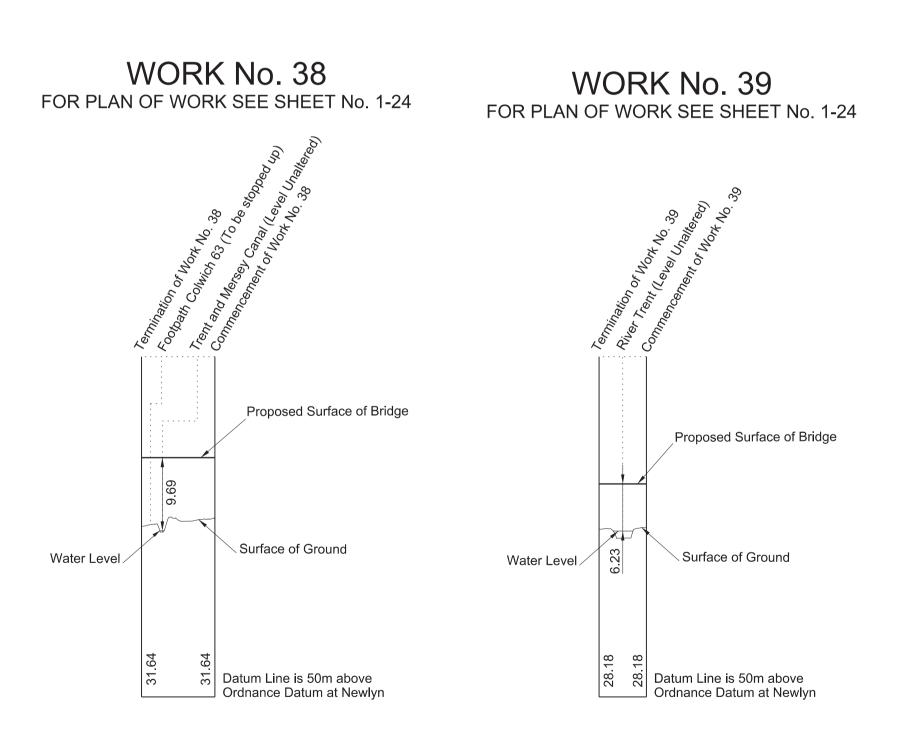
A51 Lichfield Road
(To be stopped up)

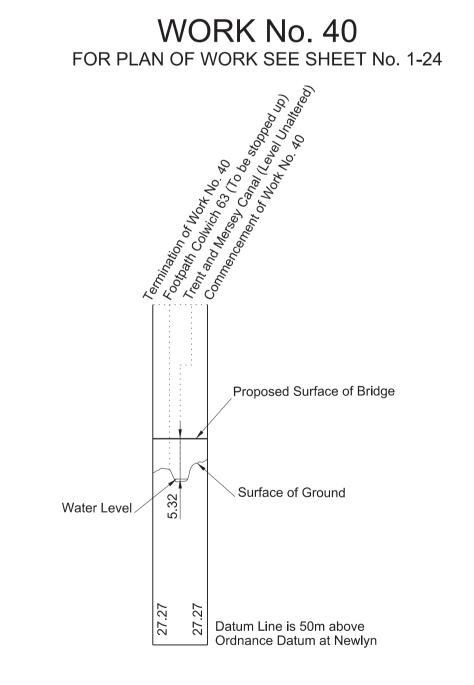
Greatest inclination of proposed road 1 in 180











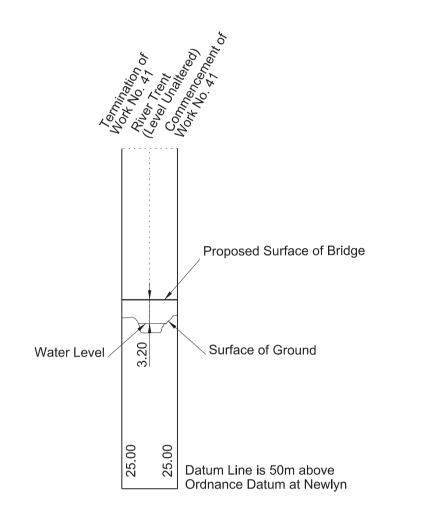
SHEET No. 2-23

IN PARLIAMENT - SESSION 2017-19

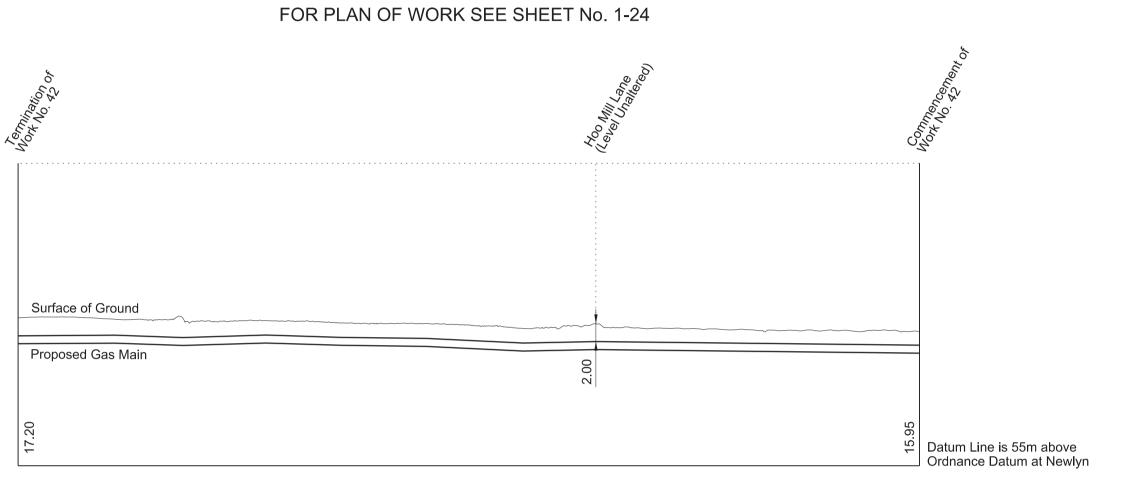
HIGH SPEED RAIL (WEST MIDLANDS - CREWE)

Work No. 41 (Temporary Bridge)
Work No. 42 (Gas Main)
Works Nos. 43, 43A and 43B (Roads)

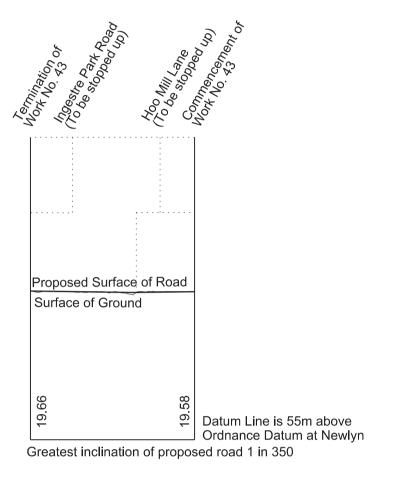
WORK No. 41
FOR PLAN OF WORK SEE SHEET No. 1-24



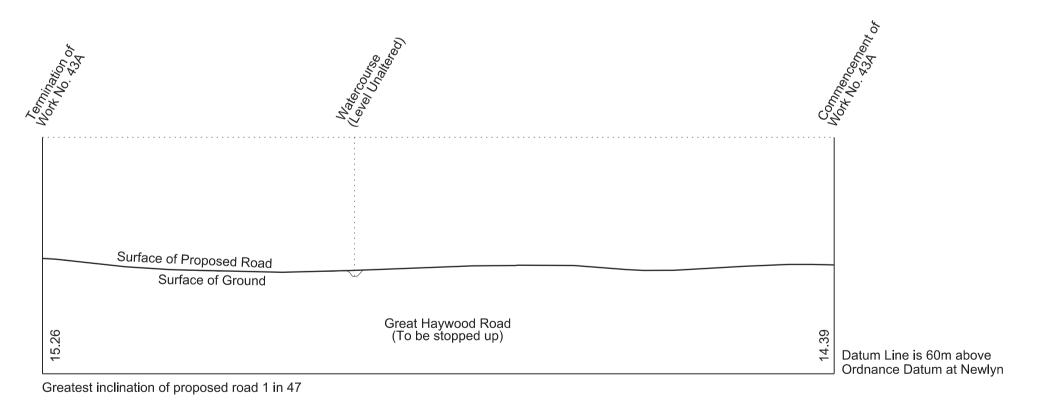
WORK No. 42



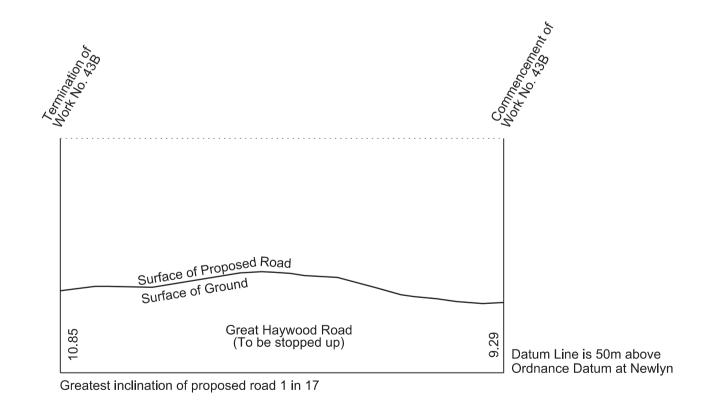
WORK No. 43
FOR PLAN OF WORK SEE SHEET No. 1-24



WORK No. 43A
FOR PLAN OF WORK SEE SHEET No. 1-26 and 1-27

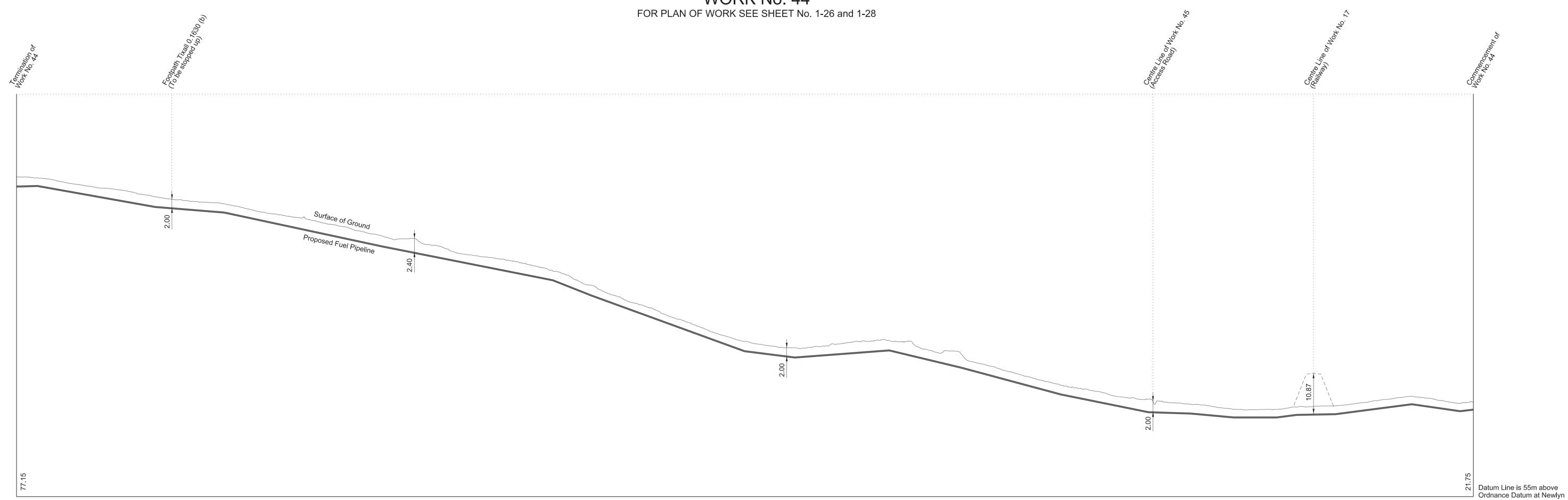


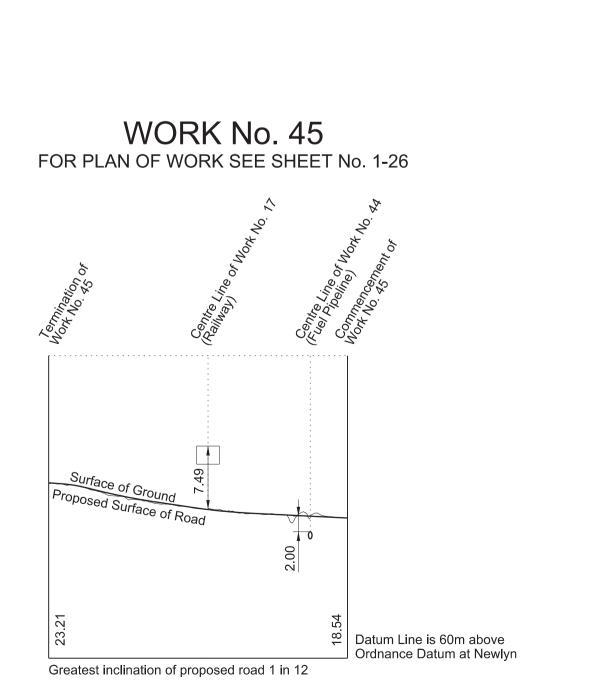
WORK No. 43B FOR PLAN OF WORK SEE SHEET No. 1-27




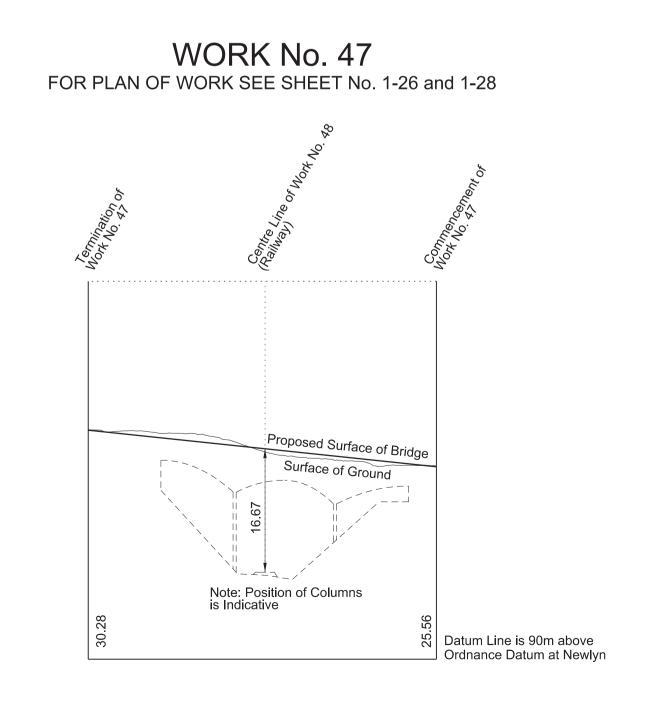
SHEET No. 2-24 IN PARLIAMENT - SESSION 2017-19 HIGH SPEED RAIL (WEST MIDLANDS - CREWE) Work No. 44 (Fuel Pipeline) Work No. 45 (Access Road) Work No. 46 (Gas Main) Work No. 47 (Bridge)











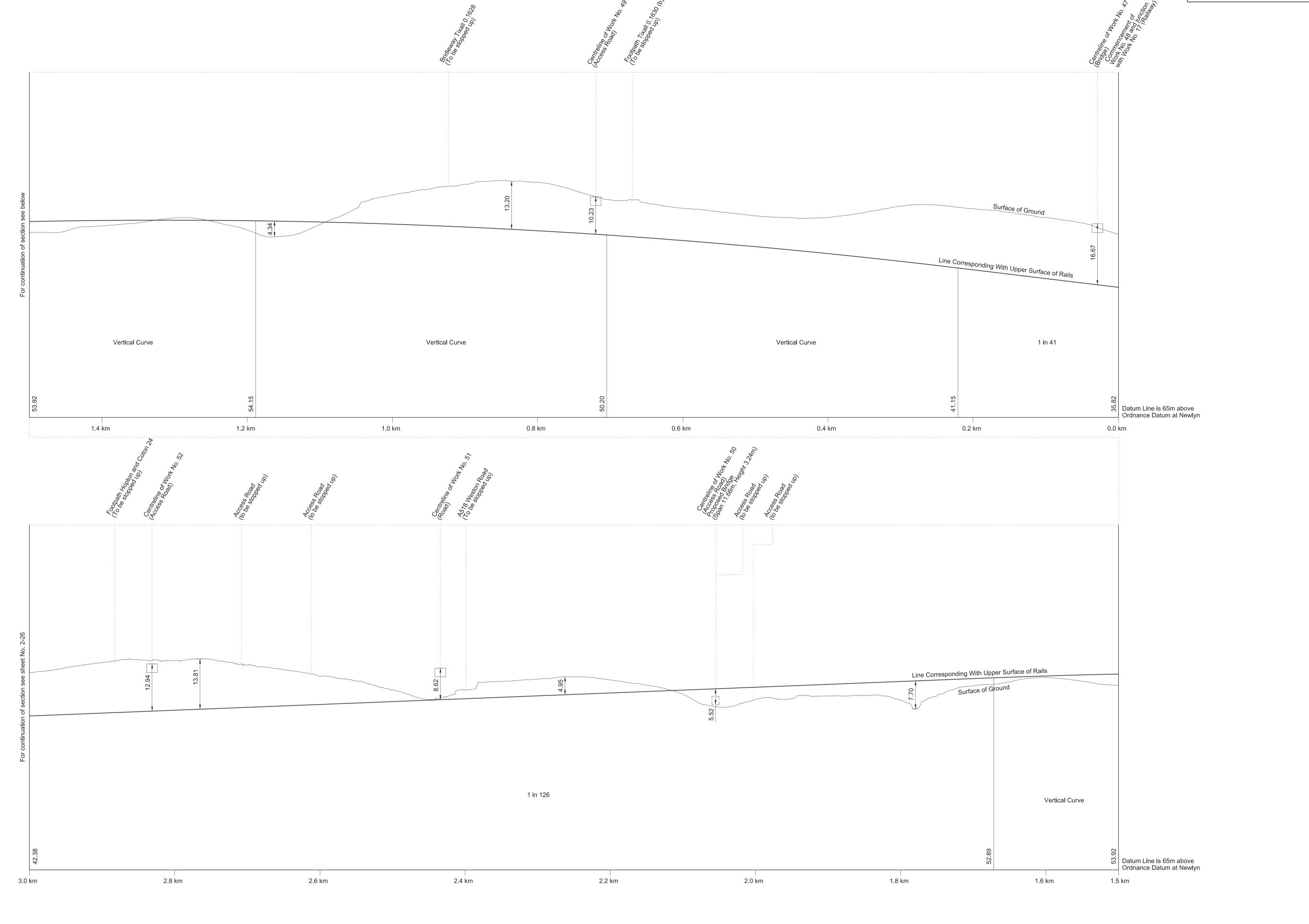
SHEET No. 2-25

IN PARLIAMENT - SESSION 2017-19

HIGH SPEED RAIL
(WEST MIDLANDS - CREWE)

Work No. 48 (Railway)





SHEET No. 2-26 SECTIONS IN PARLIAMENT - SESSION 2017-19 HIGH SPEED RAIL (WEST MIDLANDS - CREWE) FOR PLAN OF WORK SEE SHEET No. 1-31 and 1-32 Work No. 48 (Railway) Line Corresponding With Upper Surface of Rails 1 in 126 Vertical Curve Datum Line is 65m above
Ordnance Datum at Newlyn 4.4 km 4.2 km 4.0 km 3.8 km 3.2 km 3.6 km 3.4 km 3.0 km Surface of Ground Line Corresponding With Upper Surface of Rails Vertical Curve 1 in 113 Datum Line is 65m above
Ordnance Datum at Newlyn 5.4 km 5.0 km 5.2 km 6.0 km 5.8 km 5.6 km 4.8 km 4.6 km 4.5 km Vertical scale 1:500 at A1 size

10 20 30 Horizontal scale 1:2500 at A1 size

C861-ARP-HY-DSE-000-120026

RevHB01

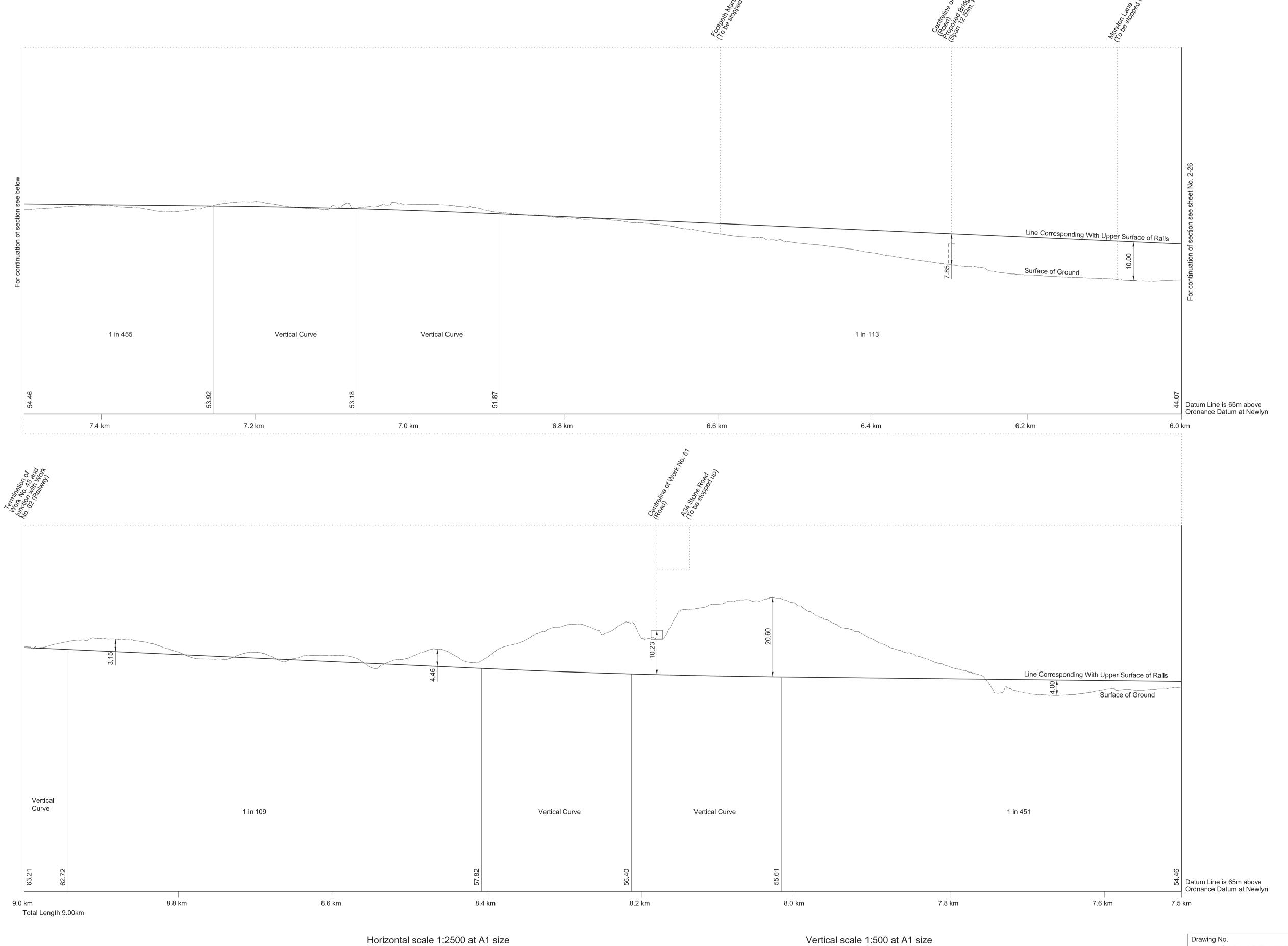
IN PARLIAMENT - SESSION 2017-19

HIGH SPEED RAIL
(WEST MIDLANDS - CREWE)

Work No. 48 (Railway)

SECTIONS

FOR PLAN OF WORK SEE SHEET No. 1-33 and 1-34



300

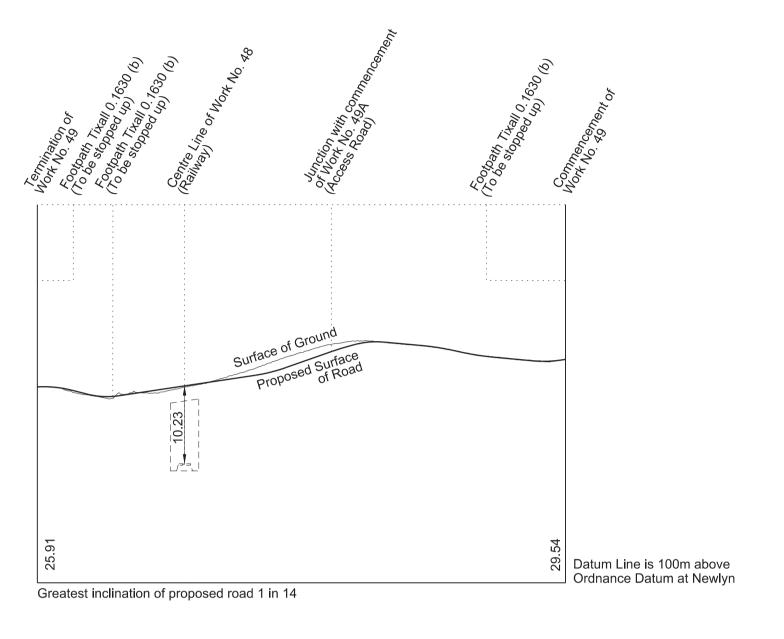
SHEET No. 2-28

IN PARLIAMENT - SESSION 2017-19

HIGH SPEED RAIL
(WEST MIDLANDS - CREWE)

Works Nos. 49, 49A, 50, 51A and 51B (Access Roads)
Work No. 51 (Road)

WORK No. 49
FOR PLAN OF WORK SEE SHEET No. 1-28




WORK No. 49A
FOR PLAN OF WORK SEE SHEET No. 1-28

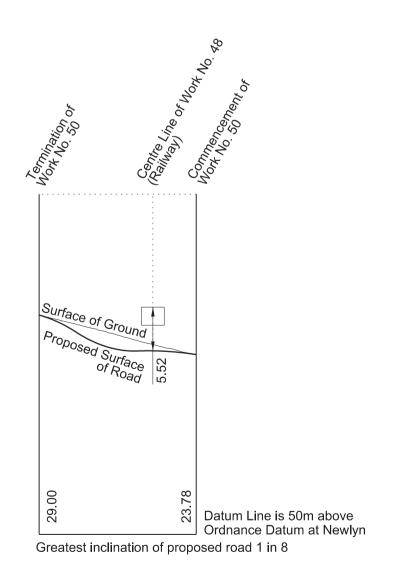
Surface of Ground
Proposed Surface of Road

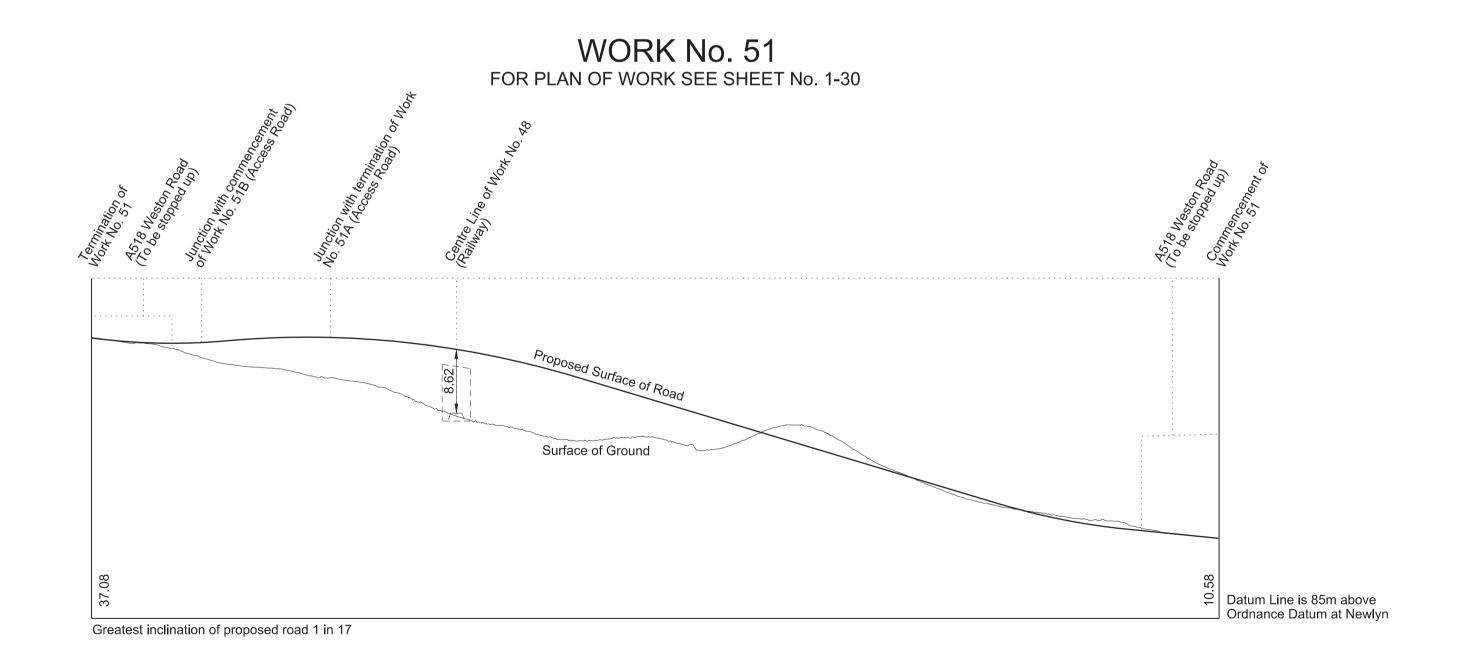
Datum Line is 105m above Ordnance Datum at Newlyn

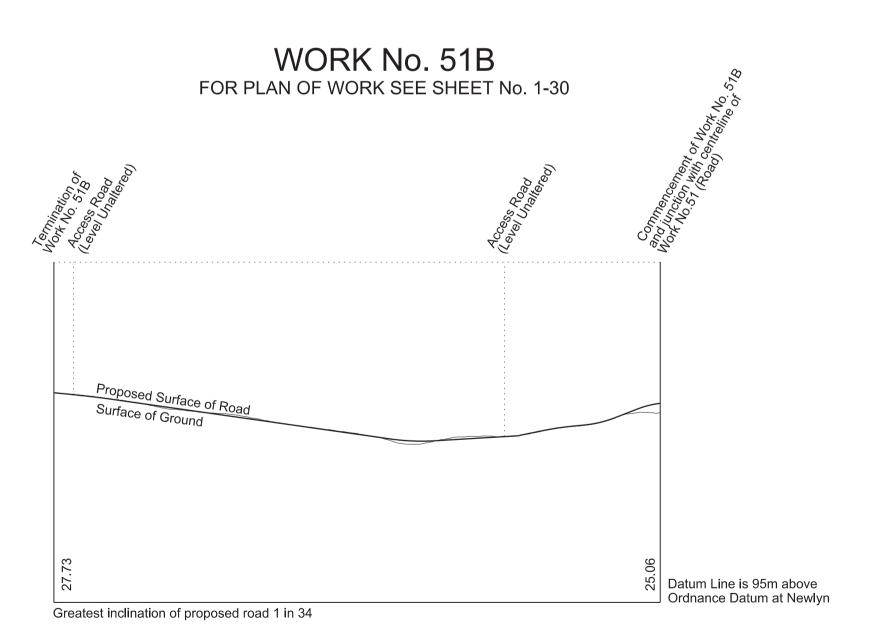
Greatest inclination of proposed road 1 in 20



WORK No. 50 FOR PLAN OF WORK SEE SHEET No. 1-30





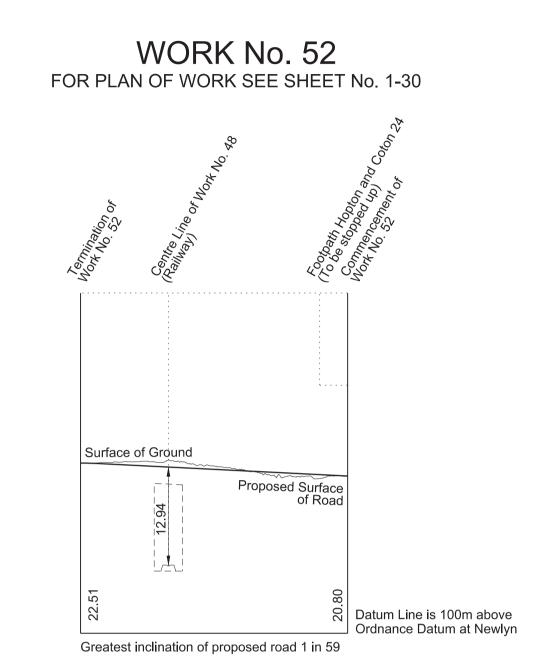


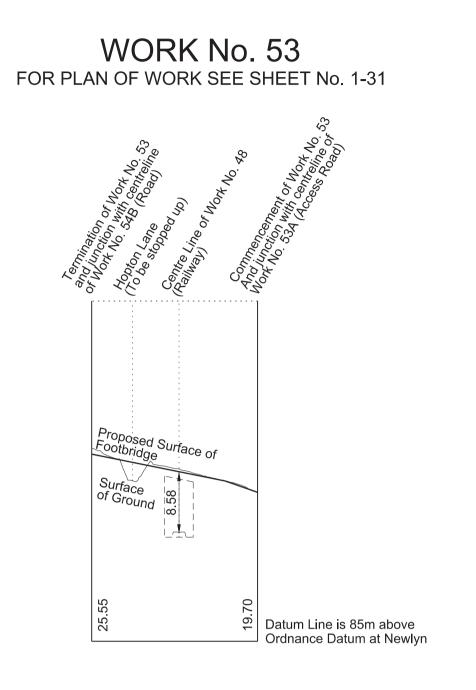
RevHB01

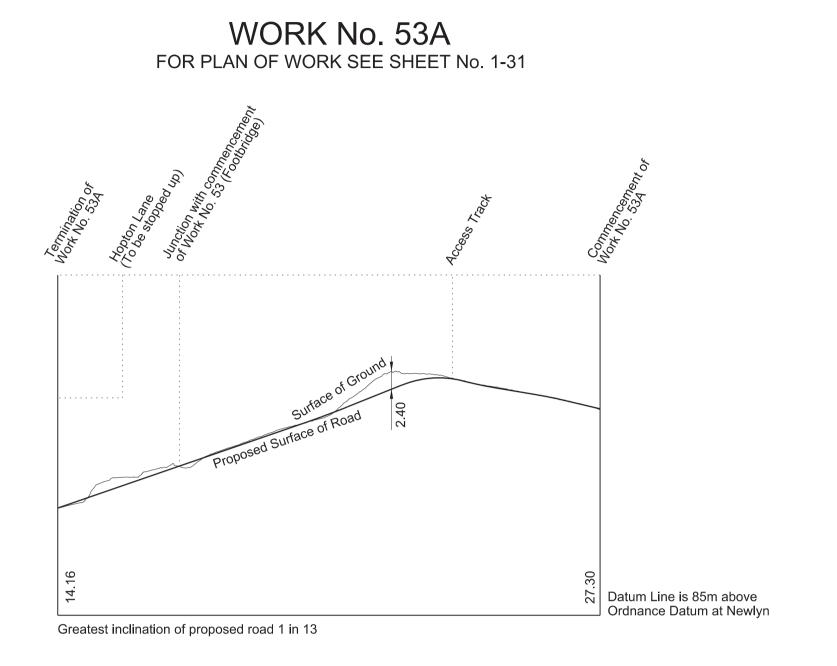
IN PARLIAMENT - SESSION 2017-19

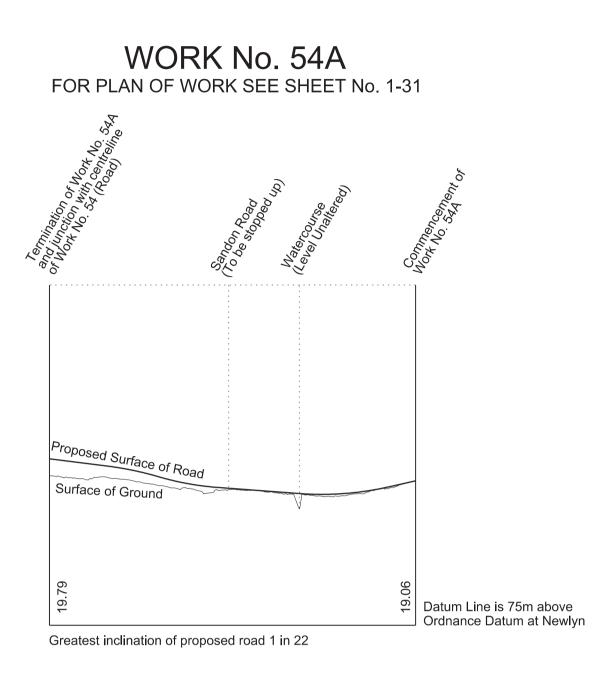
HIGH SPEED RAIL
(WEST MIDLANDS - CREWE)

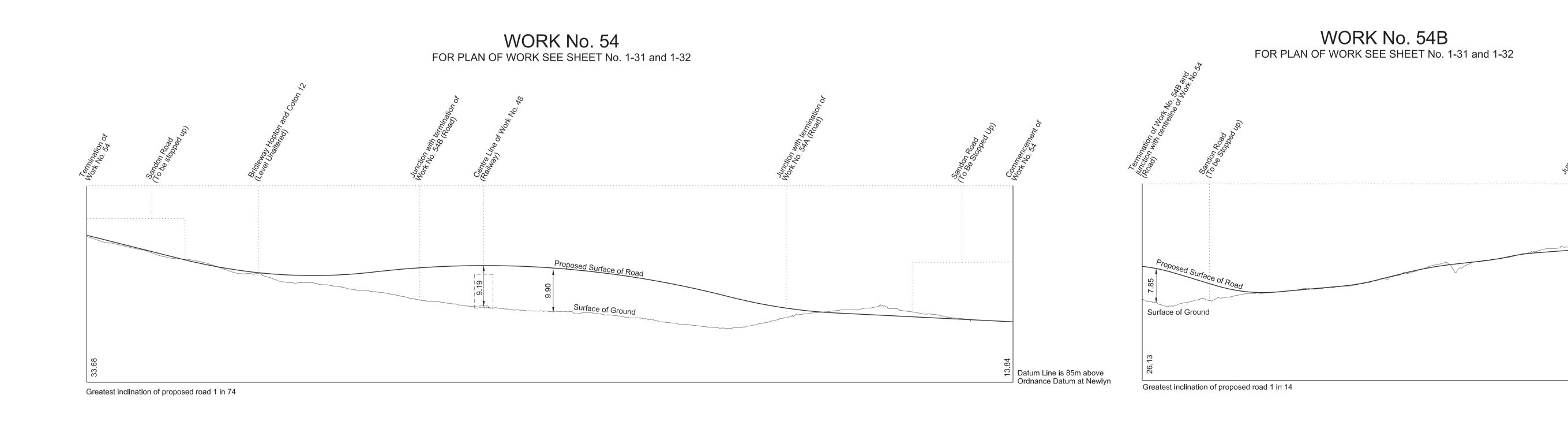
Works Nos. 52 and 53A (Access Roads) Work No. 53 (Footbridge) Works Nos. 54, 54A and 54B (Roads)











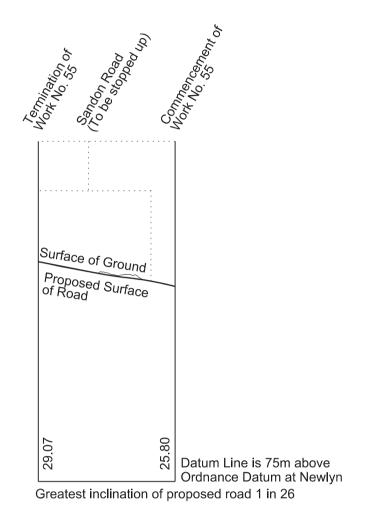
Datum Line is 80m above Ordnance Datum at Newlyn

IN PARLIAMENT - SESSION 2017-19 HIGH SPEED RAIL (WEST MIDLANDS - CREWE)

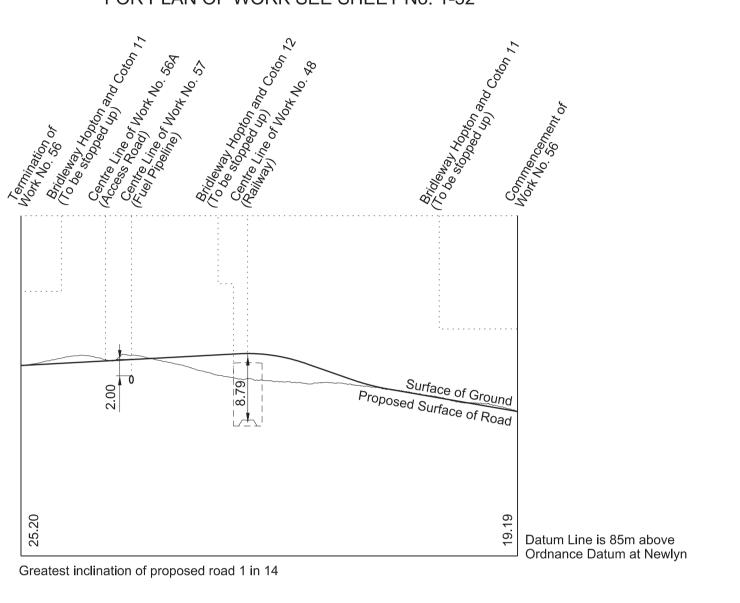
Works Nos. 55, 56, 56A and 59 (Access Roads) Work No. 57 (Fuel Pipeline) Work No. 58 (Gas Main)

SECTIONS

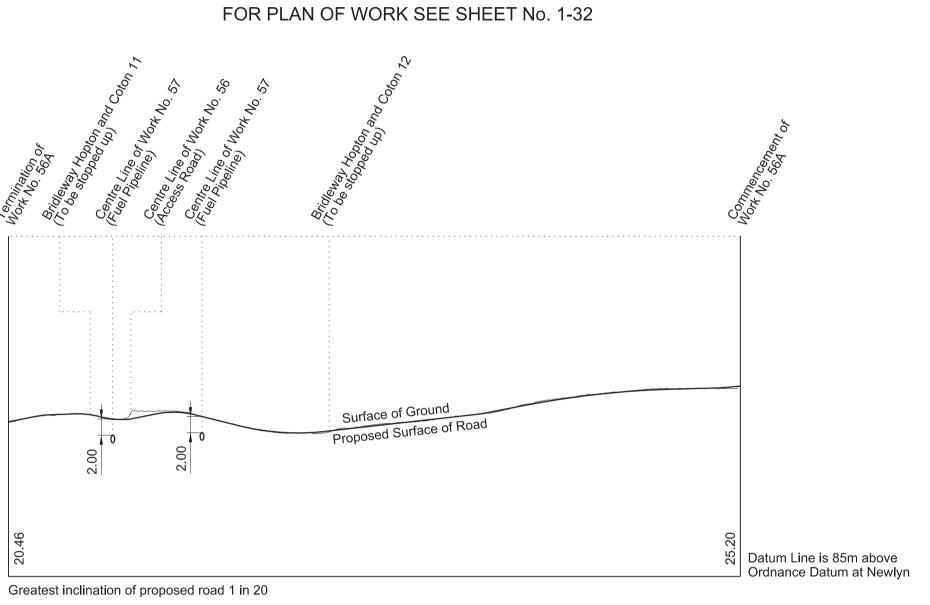
WORK No. 55 FOR PLAN OF WORK SEE SHEET No. 1-31



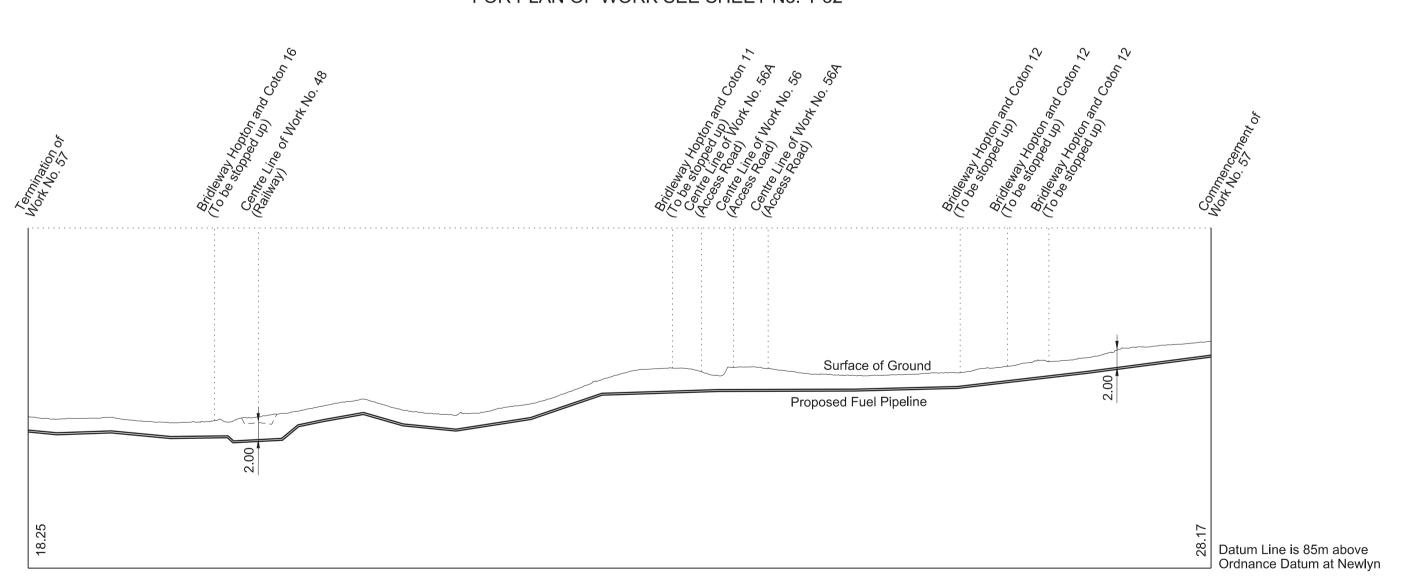
WORK No. 56 FOR PLAN OF WORK SEE SHEET No. 1-32



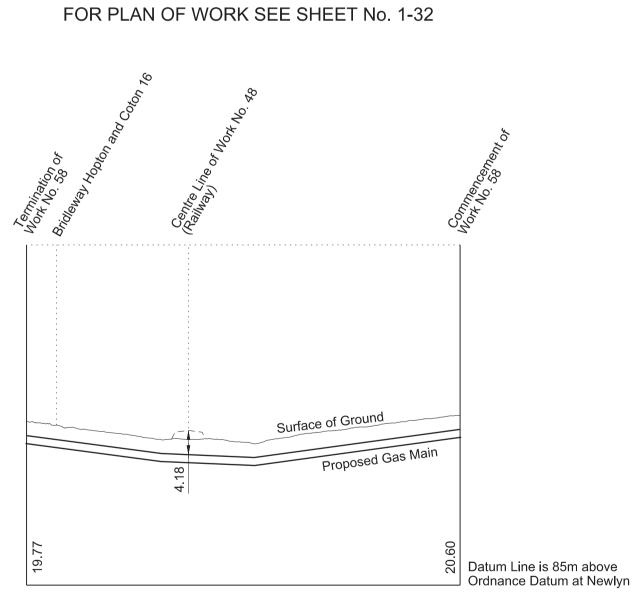
WORK No. 56A

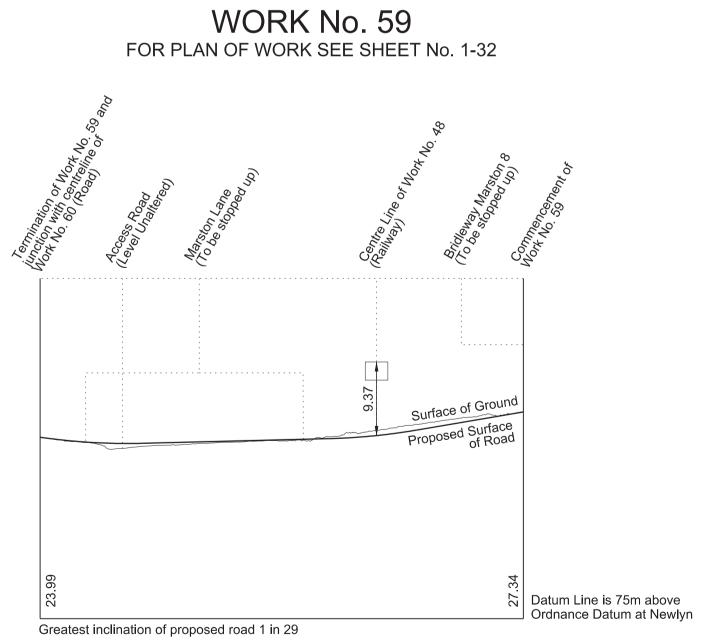


WORK No. 57 FOR PLAN OF WORK SEE SHEET No. 1-32



WORK No. 58

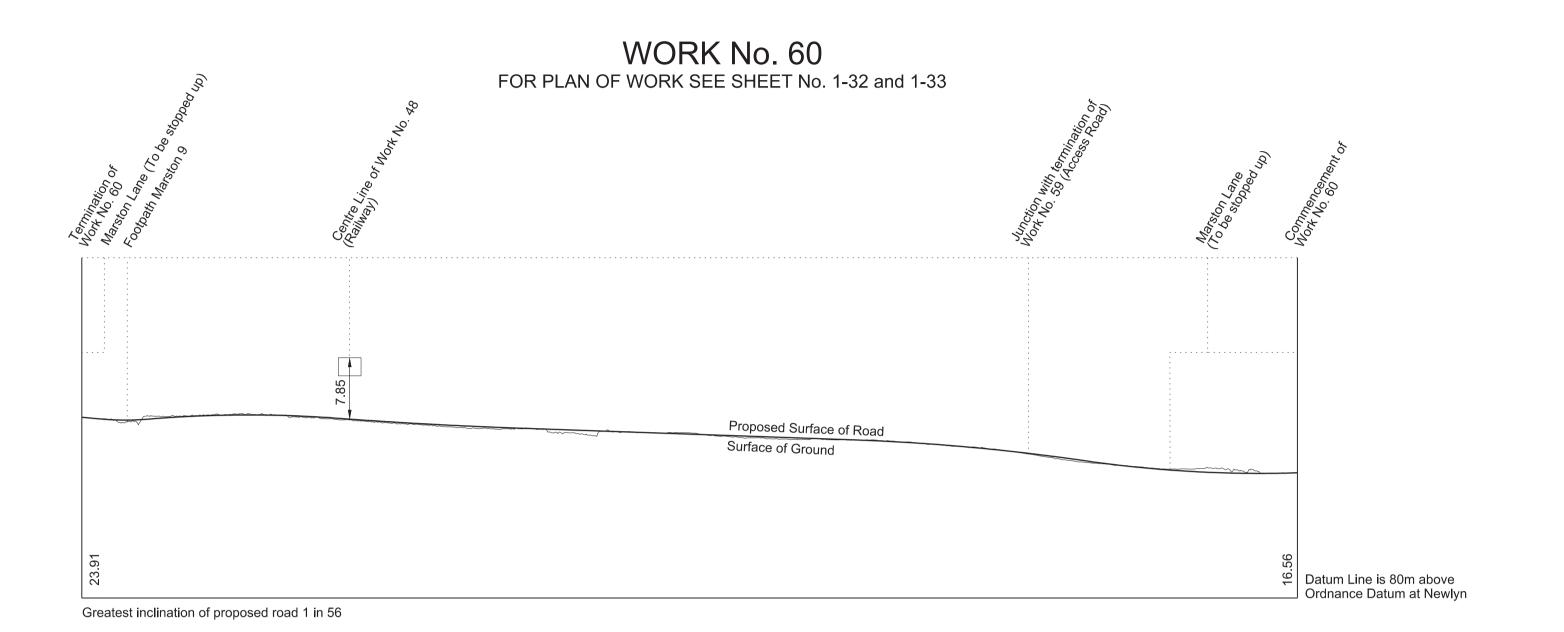


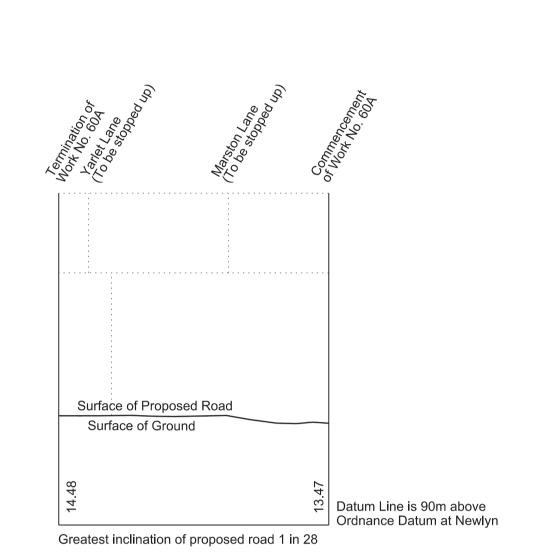


IN PARLIAMENT - SESSION 2017-19

HIGH SPEED RAIL
(WEST MIDLANDS - CREWE)

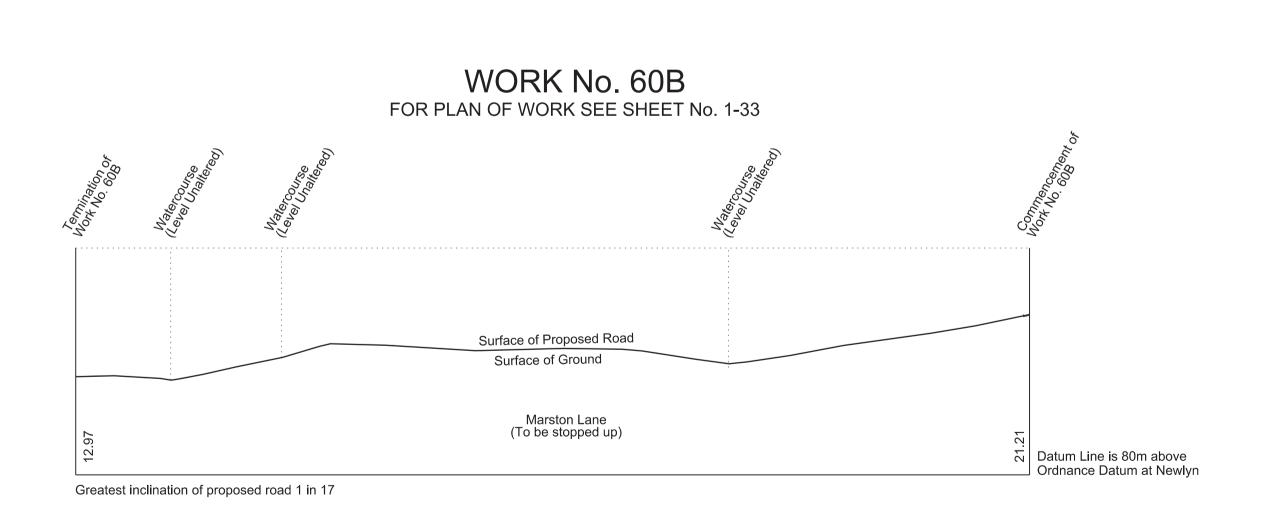
Works Nos. 60, 60A, 60B and 61 (Roads)






WORK No. 60A

FOR PLAN OF WORK SEE SHEET No. 1-33





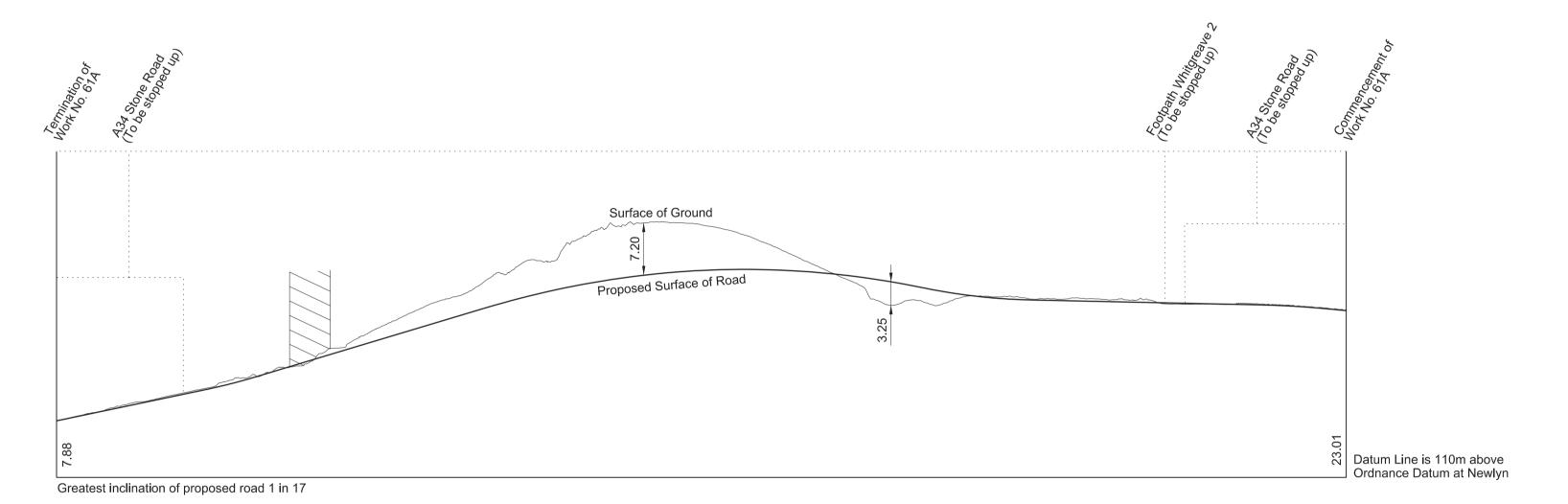
SHEET No. 2-32

IN PARLIAMENT - SESSION 2017-19

HIGH SPEED RAIL
(WEST MIDLANDS - CREWE)

Work No. 61A (Temporary Road)

WORK No. 61A FOR PLAN OF WORK SEE SHEET No. 1-34




IN PARLIAMENT - SESSION 2017-19

HIGH SPEED RAIL
(WEST MIDLANDS - CREWE)

Work No. 62 (Railway)

SECTIONS

FOR PLAN OF WORK SEE SHEET No. 1-35 and 1-36




FOR PLAN OF WORK SEE SHEET No. 1-37 and 1-39

IN PARLIAMENT - SESSION 2017-19

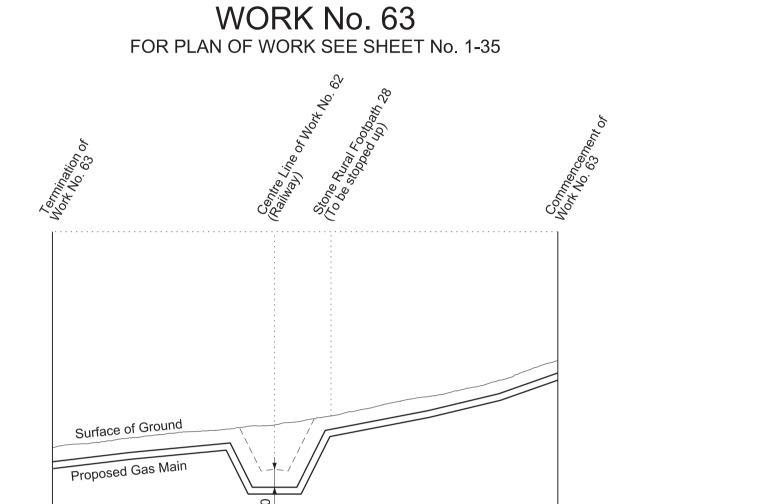
HIGH SPEED RAIL
(WEST MIDLANDS - CREWE)

Work No. 62 (Railway)



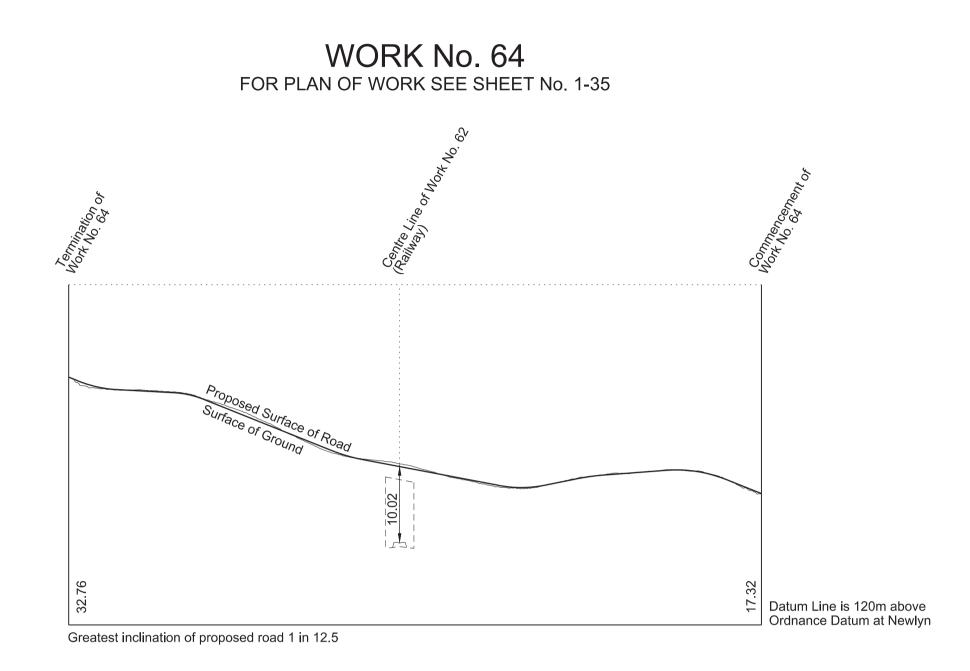
IN PARLIAMENT - SESSION 2017-19 HIGH SPEED RAIL (WEST MIDLANDS - CREWE)

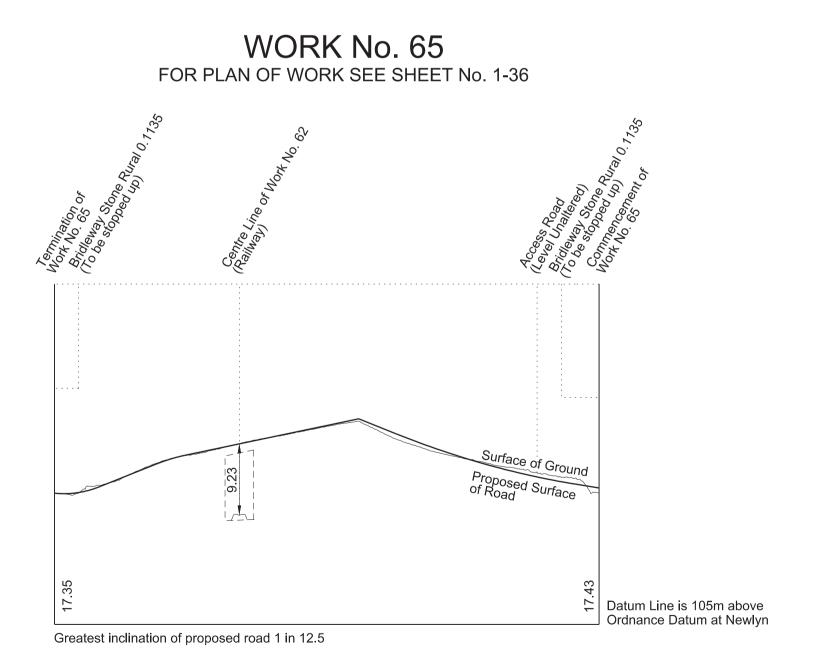
Work No. 63 (Gas Main) Works Nos. 64 and 66 (Access Roads) Work No. 65 (Road)




Datum Line is 115m above
Ordnance Datum at Newlyn

Horizontal scale 1:2500 at A1 size





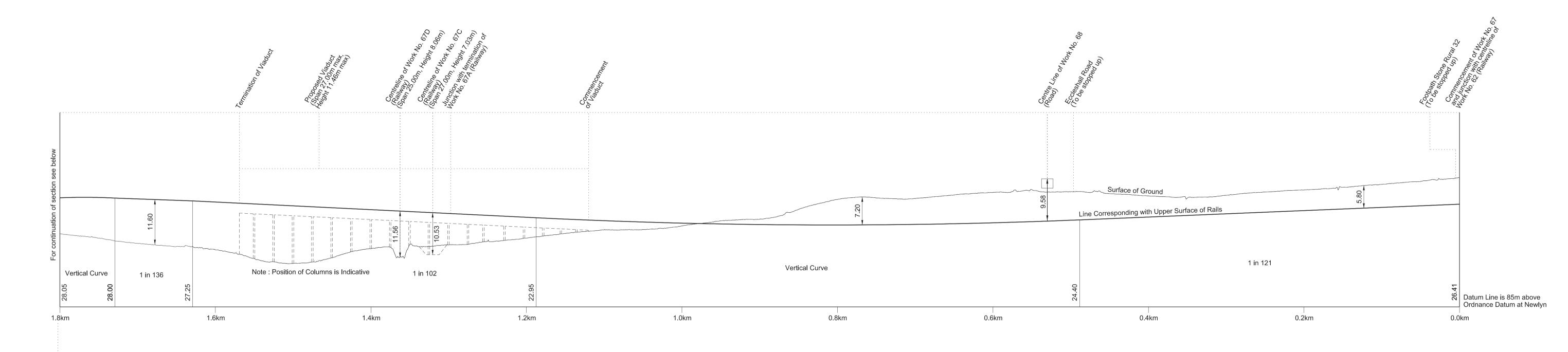


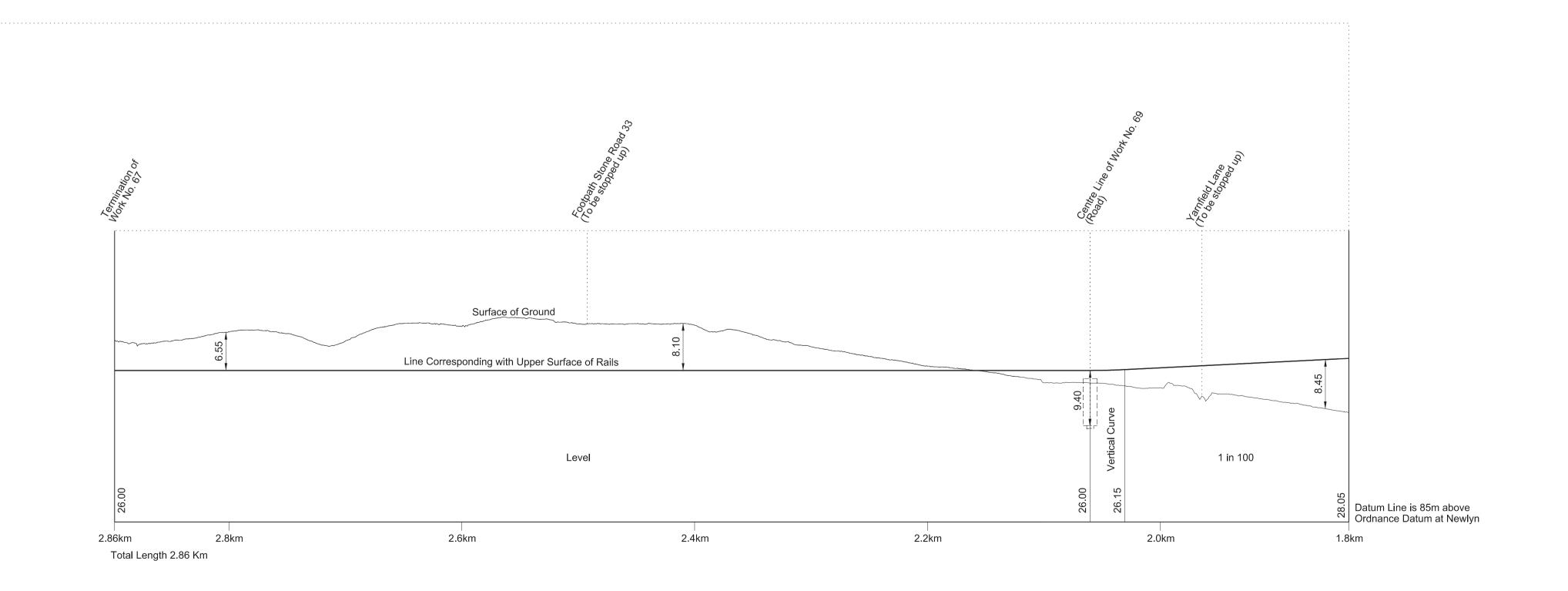
IN PARLIAMENT - SESSION 2017-19

HIGH SPEED RAIL
(WEST MIDLANDS - CREWE)

Work No. 67 (Railway)

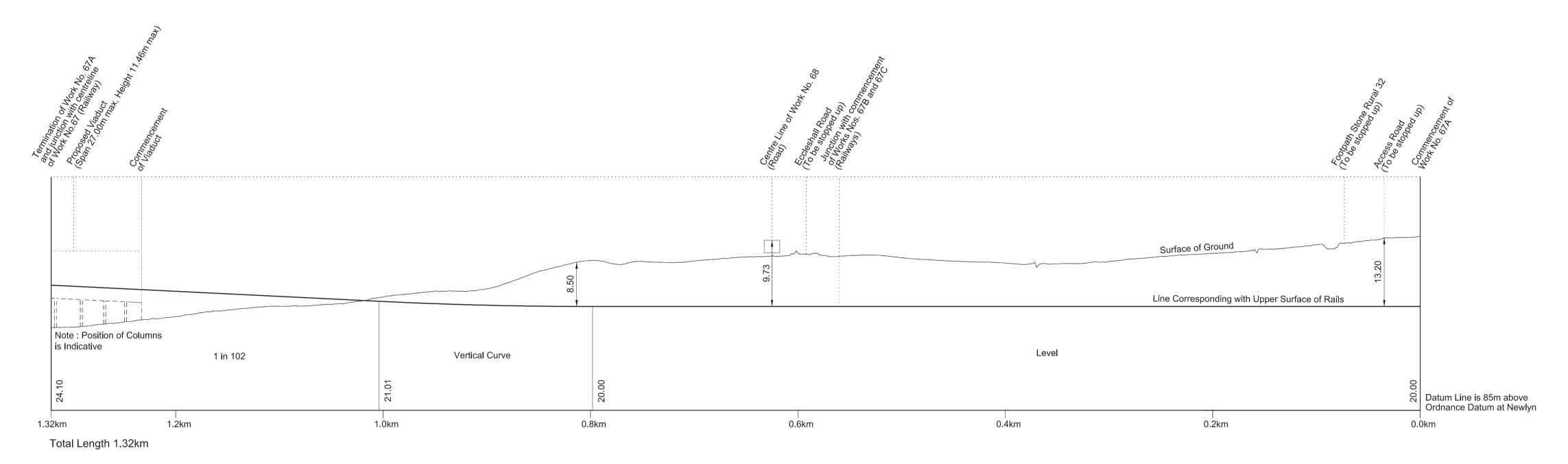


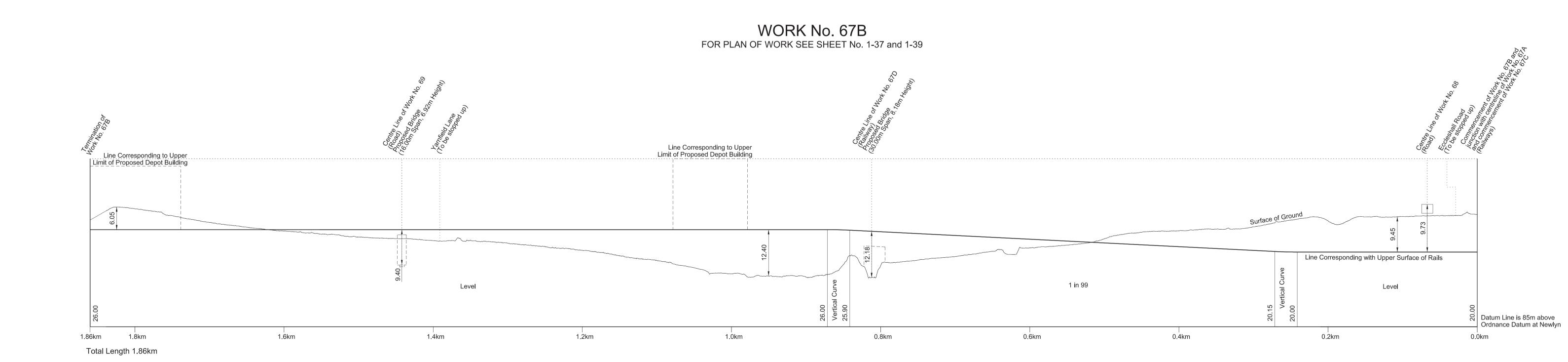




HIGH SPEED RAIL
(WEST MIDLANDS - CREWE)
Works Nos. 67A and 67B (Railways)

WORK No. 67A FOR PLAN OF WORK SEE SHEET No. 1-36 and 1-37






SHEET No. 2-38
RLIAMENT - SESSION 2017-19

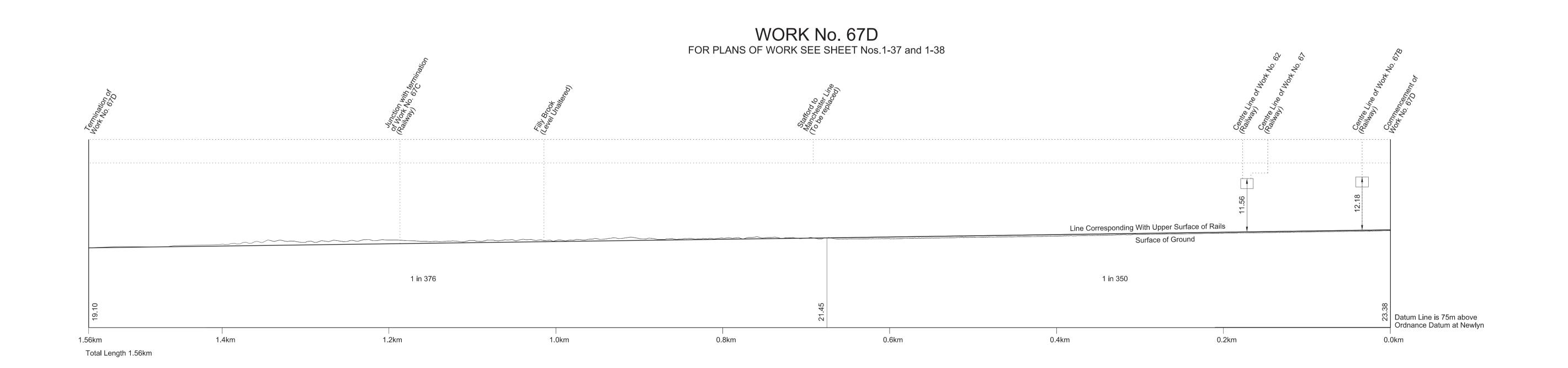
SECTIONS

IN PARLIAMENT - SESSION 2017-19

HIGH SPEED RAIL
(WEST MIDLANDS - CREWE)

Works Nos. 67C and 67D (Railways)

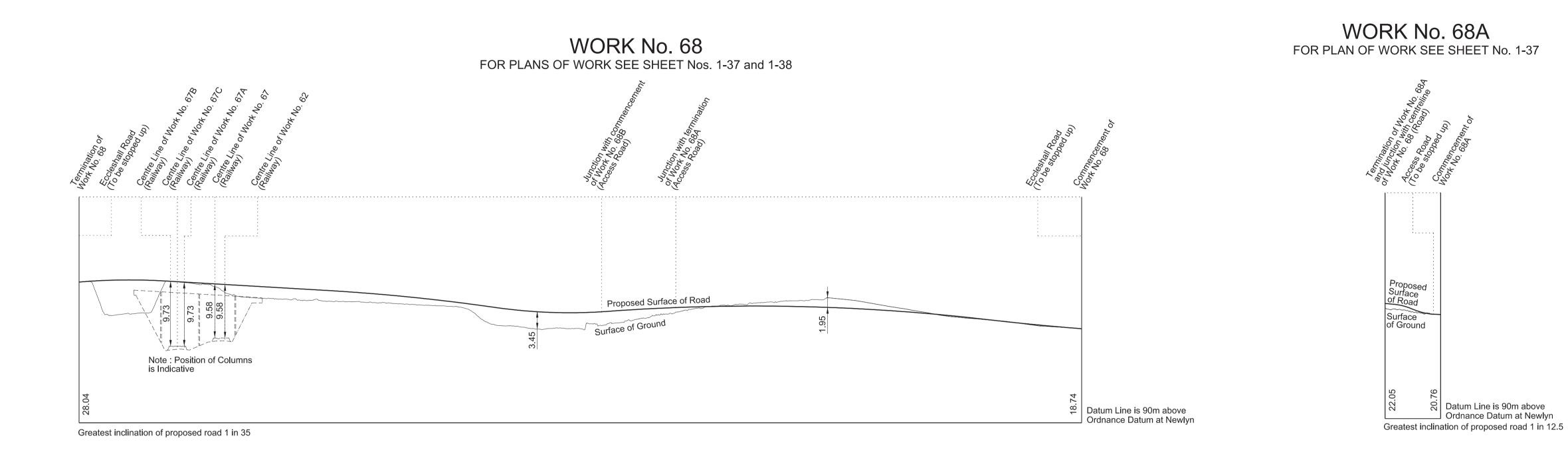


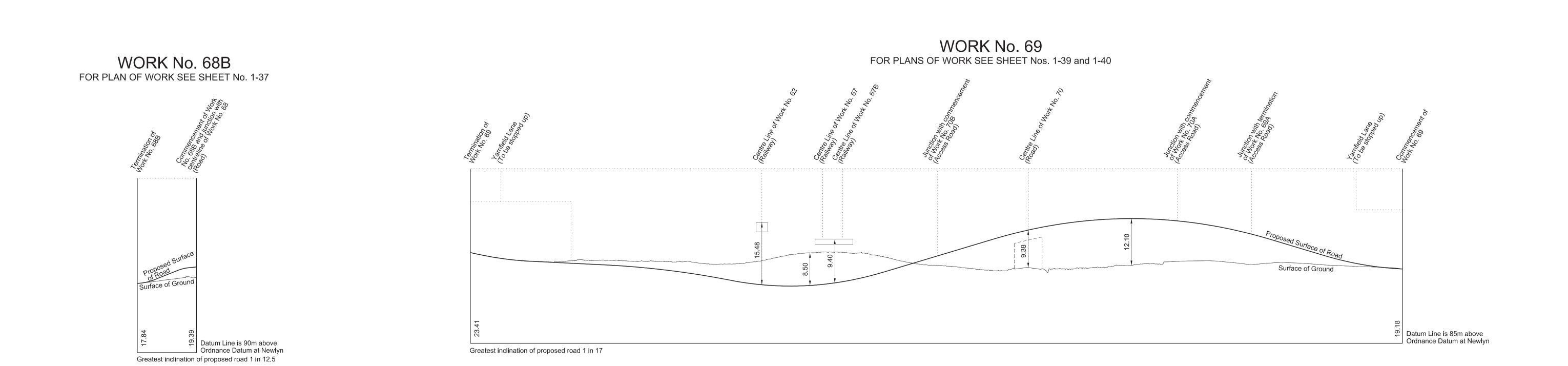


IN PARLIAMENT - SESSION 2017-19

HIGH SPEED RAIL
(WEST MIDLANDS - CREWE)

Works Nos. 68 and 69 (Roads)
Works Nos. 68A and 68B (Access Roads)






RevHB01

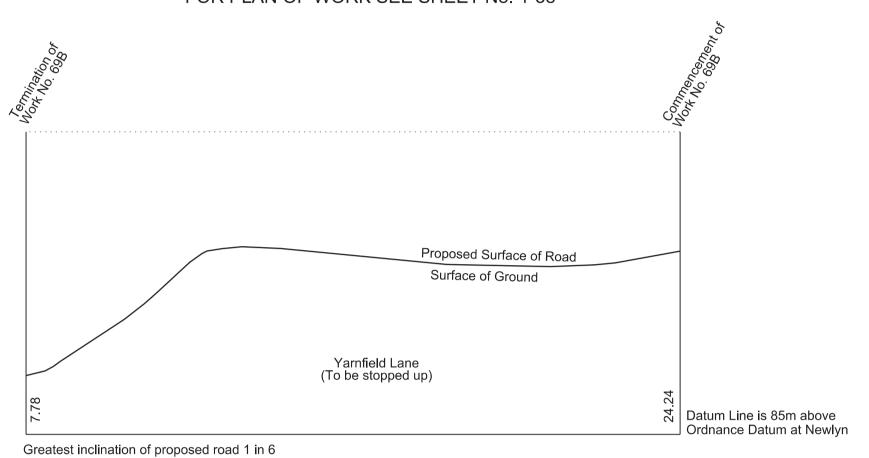
SHEET No. 2-40

HIGH SPEED RAIL (WEST MIDLANDS - CREWE) Work No. 69A (Access Road) Works Nos. 69B and 70 (Roads)






WORK No. 69B FOR PLAN OF WORK SEE SHEET No. 1-38



WORK No. 70



Greatest inclination of proposed road 1 in 85

RevHB01

SHEET No. 2-41

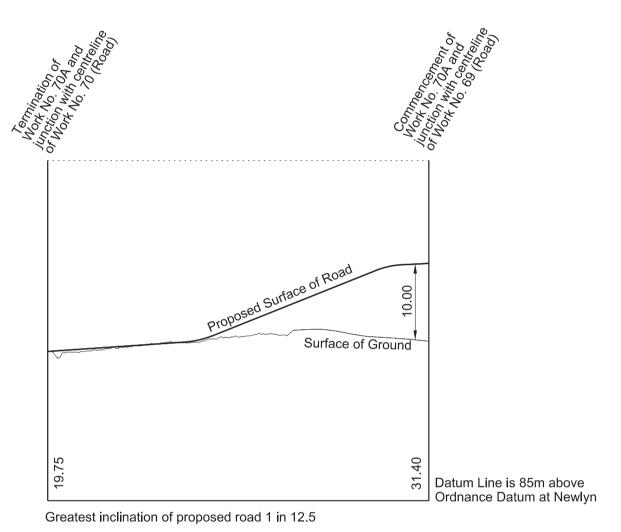
IN PARLIAMENT - SESSION 2017-19

HIGH SPEED RAIL
(WEST MIDLANDS - CREWE)

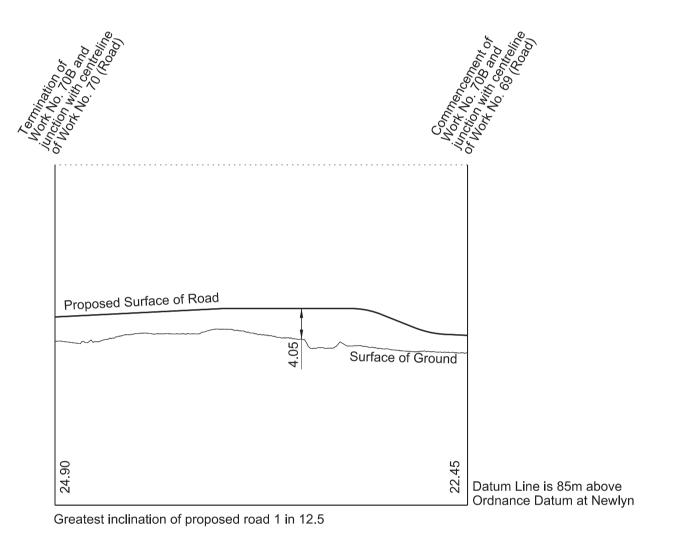
Works Nos. 70A and 70B (Access Roads)

SECTIONS





WORK No. 70B FOR PLAN OF WORK SEE SHEET No. 1-39




FOR PLAN OF WORK SEE SHEET No. 1-41 and 1-43

IN PARLIAMENT - SESSION 2017-19

HIGH SPEED RAIL
(WEST MIDLANDS - CREWE)

Work No. 71 (Railway)



300

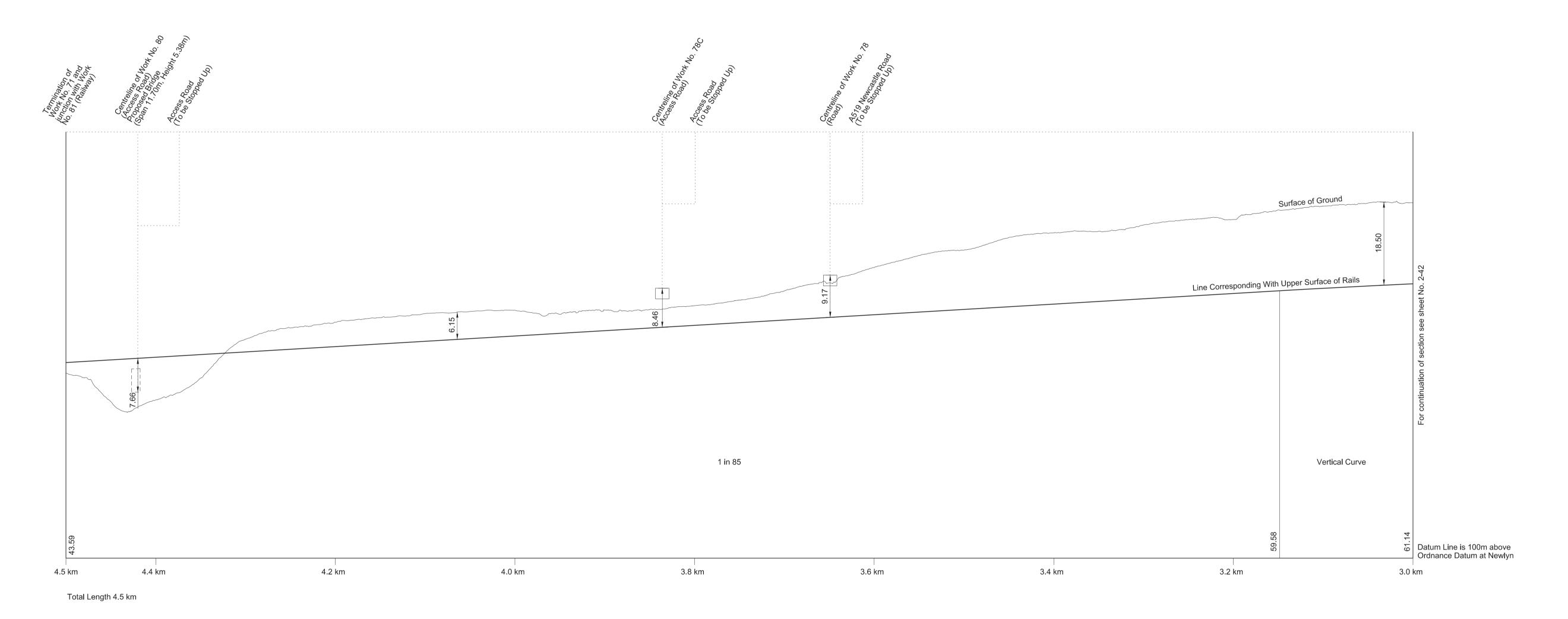
IN PARLIAMENT - SESSION 2017-19

HIGH SPEED RAIL
(WEST MIDLANDS - CREWE)

Work No. 71 (Railway)

SECTIONS

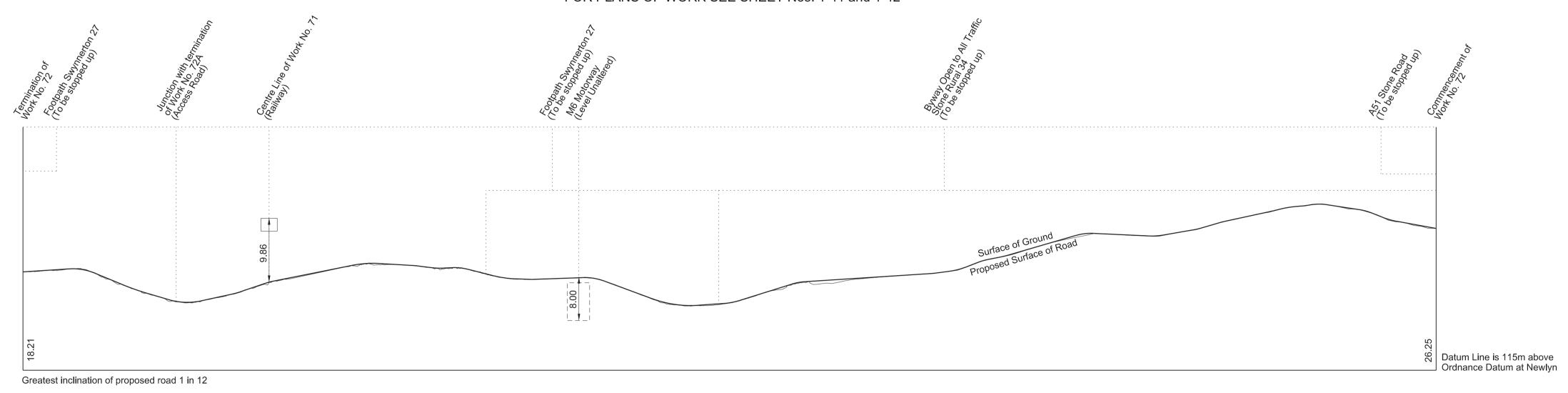
FOR PLAN OF WORK SEE SHEET No. 1-44




SHEET No. 2-44
IN PARLIAMENT - SESSION 2017-19

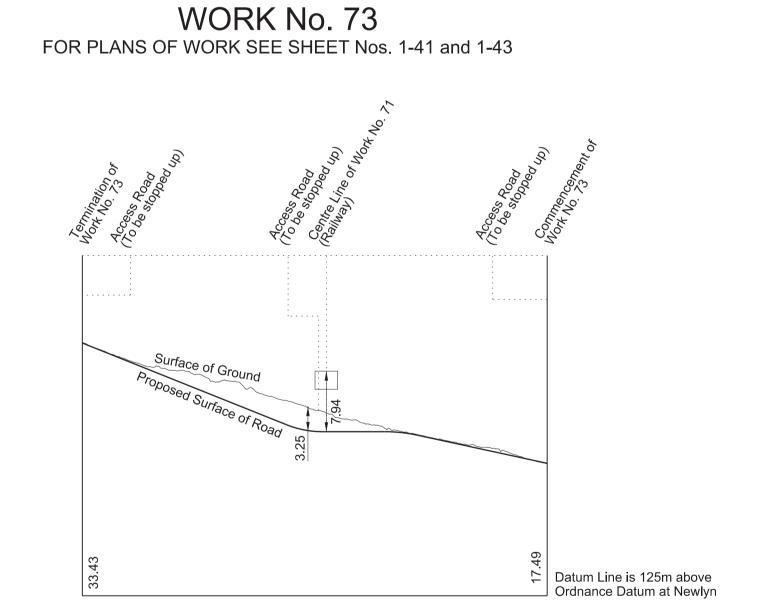
HIGH SPEED RAIL (WEST MIDLANDS - CREWE) Works Nos. 72, 72A and 73 (Access Roads)







Greatest inclination of proposed road 1 in 33

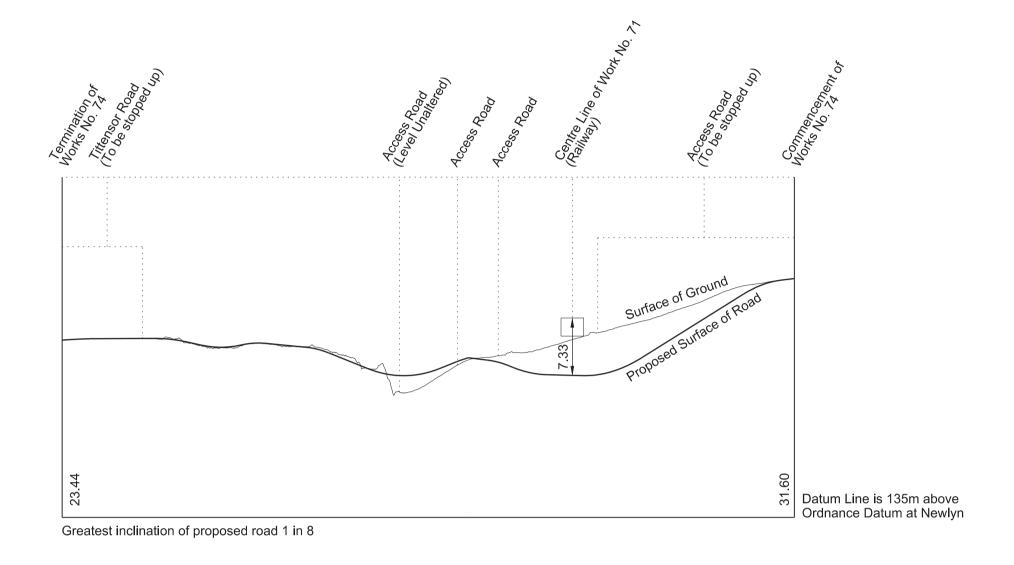


Greatest inclination of proposed road 1 in 12.5

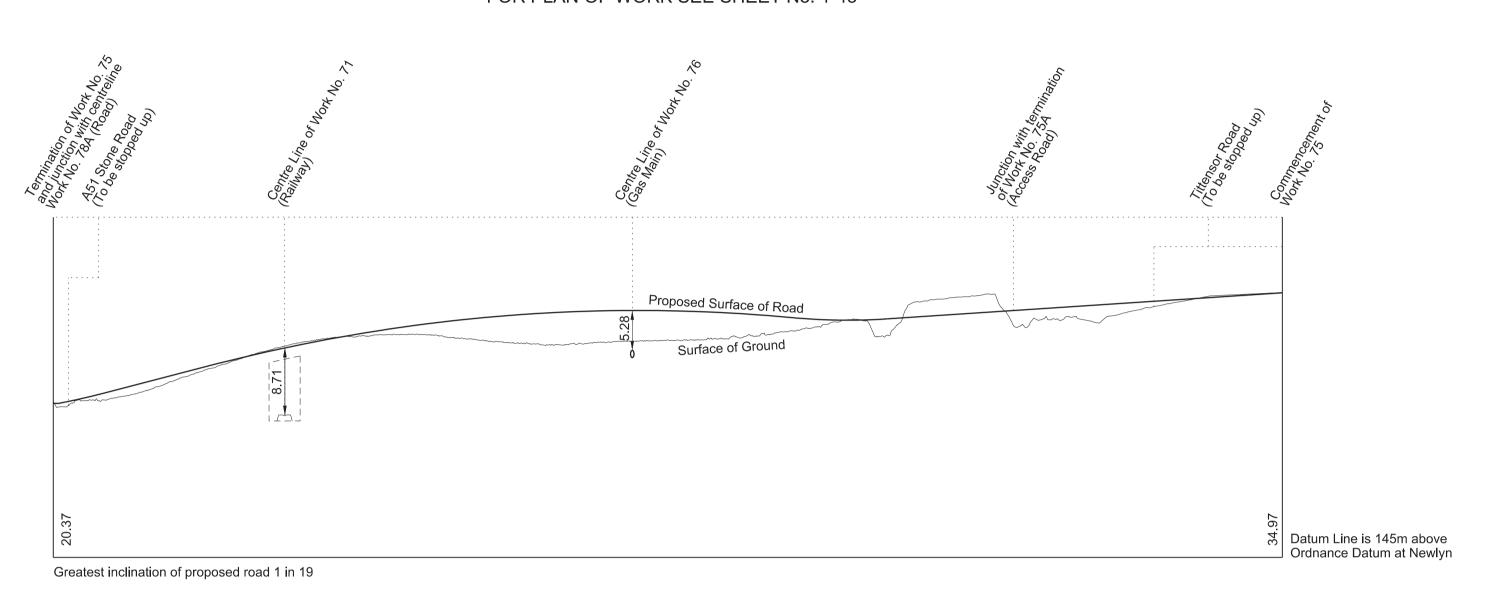
IN PARLIAMENT - SESSION 2017-19 HIGH SPEED RAIL (WEST MIDLANDS - CREWE)

Works Nos. 74 and 75A (Access Roads) Works Nos. 75 and 78 (Roads) Works Nos. 76 and 77 (Gas Mains)

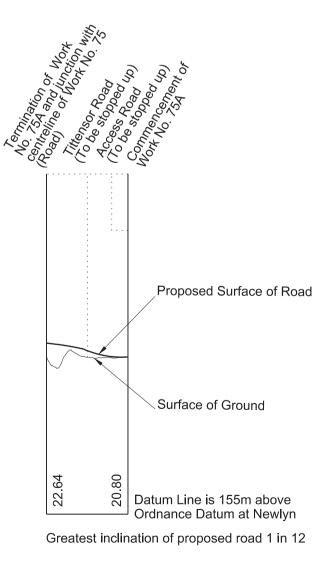
WORK No. 74 FOR PLAN OF WORK SEE SHEET No. 1-43



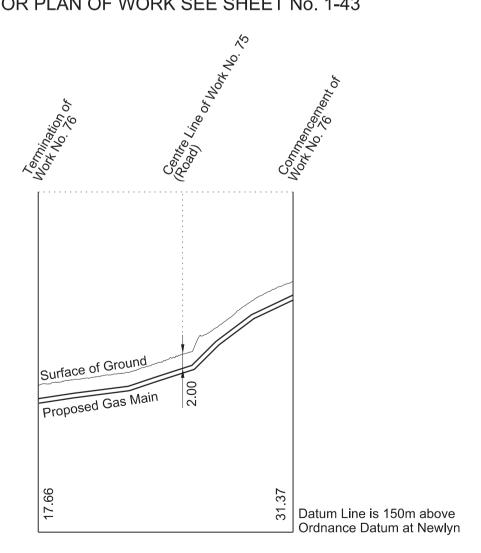
WORK No. 75 FOR PLAN OF WORK SEE SHEET No. 1-43



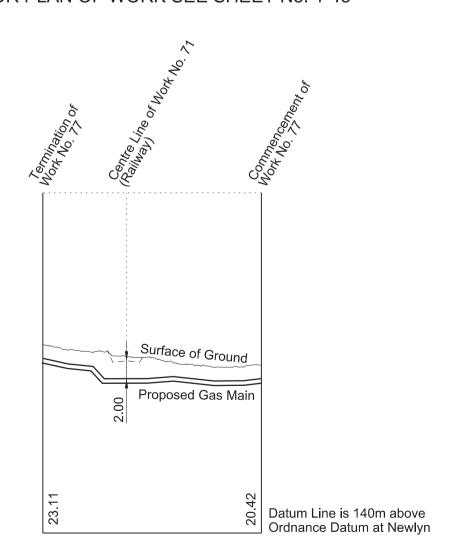
WORK No. 75A FOR PLAN OF WORK SEE SHEET No. 1-43



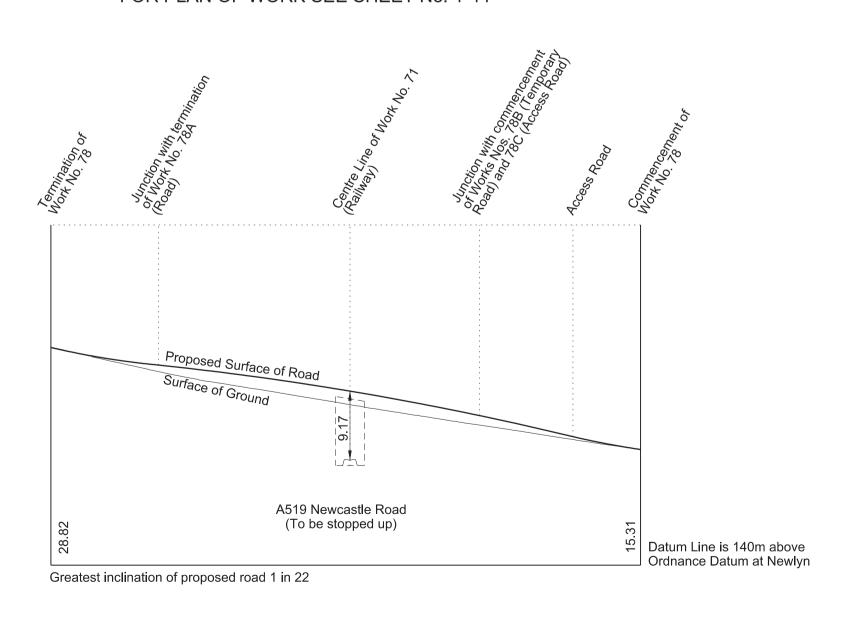
WORK No. 76 FOR PLAN OF WORK SEE SHEET No. 1-43



WORK No. 77 FOR PLAN OF WORK SEE SHEET No. 1-43



WORK No. 78 FOR PLAN OF WORK SEE SHEET No. 1-44



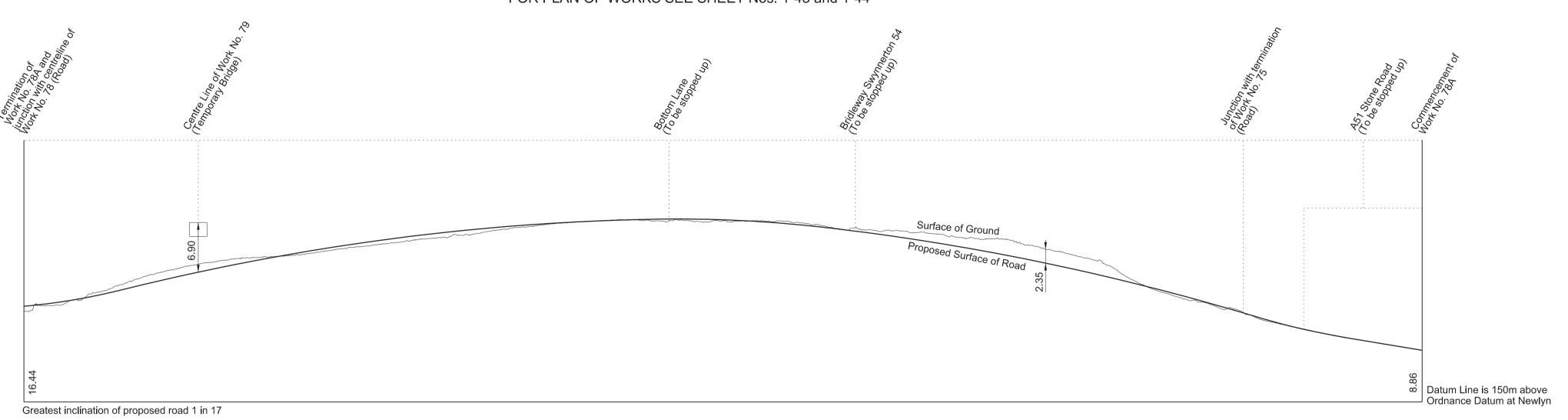
IN PARLIAMENT - SESSION 2017-19


HIGH SPEED RAIL (WEST MIDLANDS - CREWE)


SHEET No. 2-46

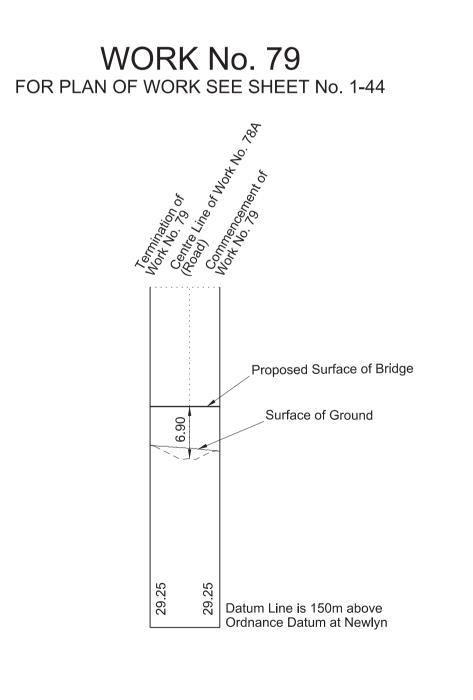
Work No. 78A (Road) Work No. 78B (Temporary Road) Works Nos. 78C and 80 (Access Roads) Work No. 79 (Temporary Bridge)

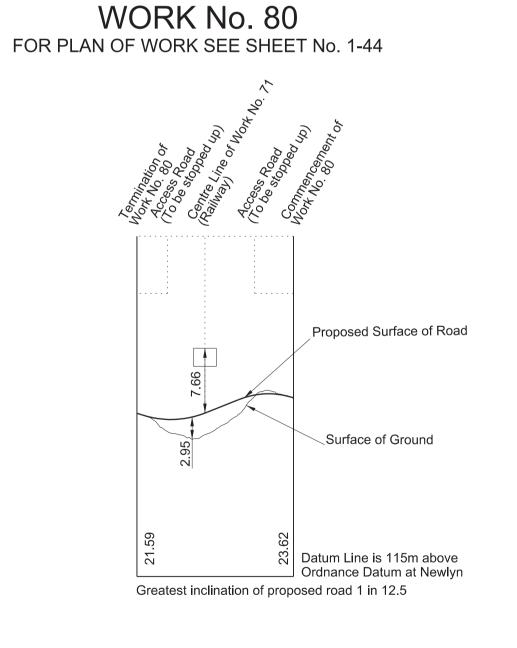













RevHB01

SECTIONS
FOR PLAN OF WORK SEE SHEET No. 1-45 and 1-46

IN PARLIAMENT - SESSION 2017-19

HIGH SPEED RAIL
(WEST MIDLANDS - CREWE)



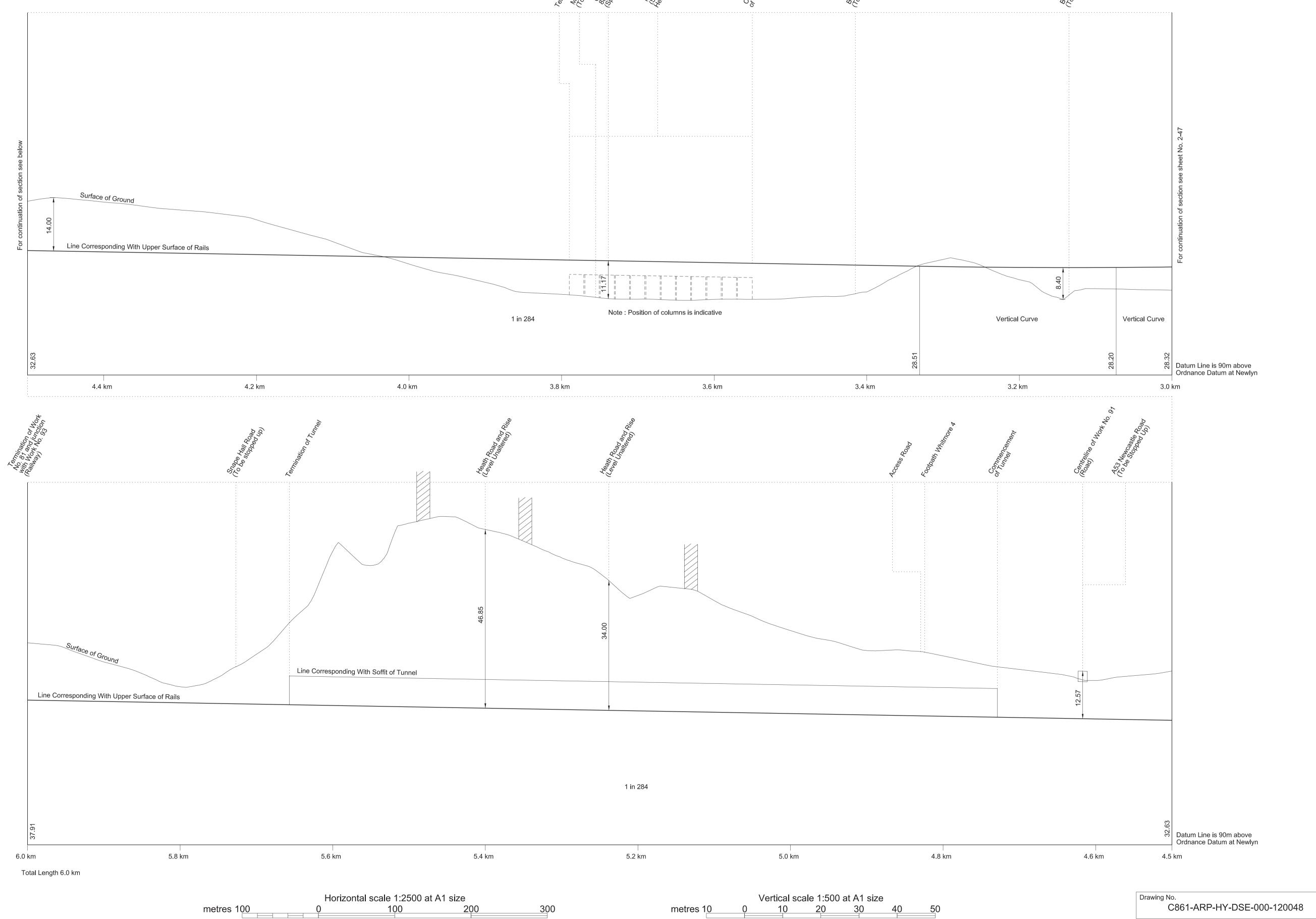
SHEET No. 2-48

IN PARLIAMENT - SESSION 2017-19 HIGH SPEED RAIL (WEST MIDLANDS - CREWE)

Work No. 81 (Railway)

SECTIONS

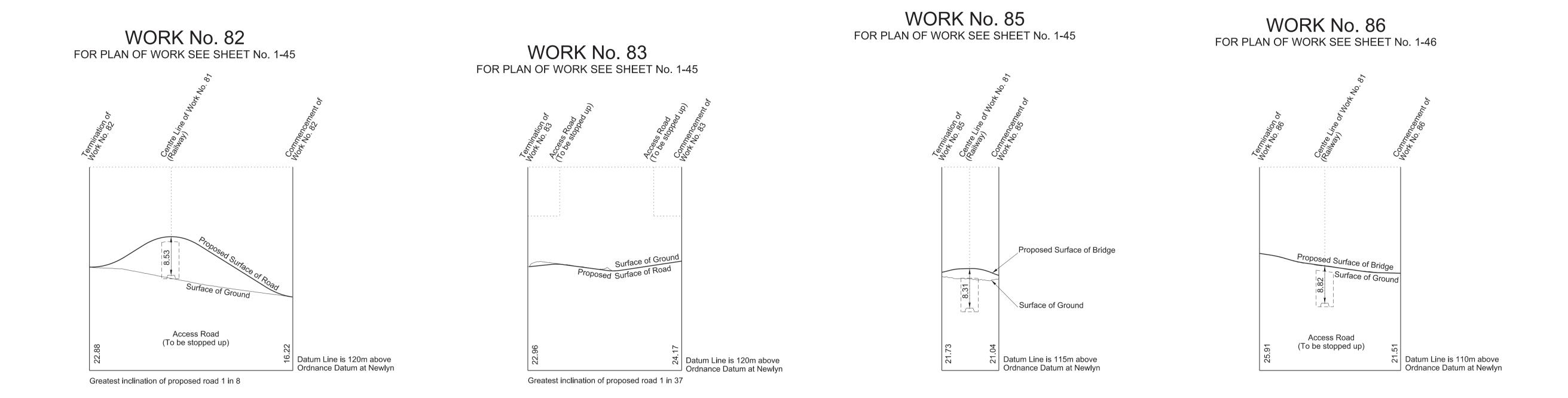
FOR PLAN OF WORK SEE SHEET No. 1-47 and 1-48

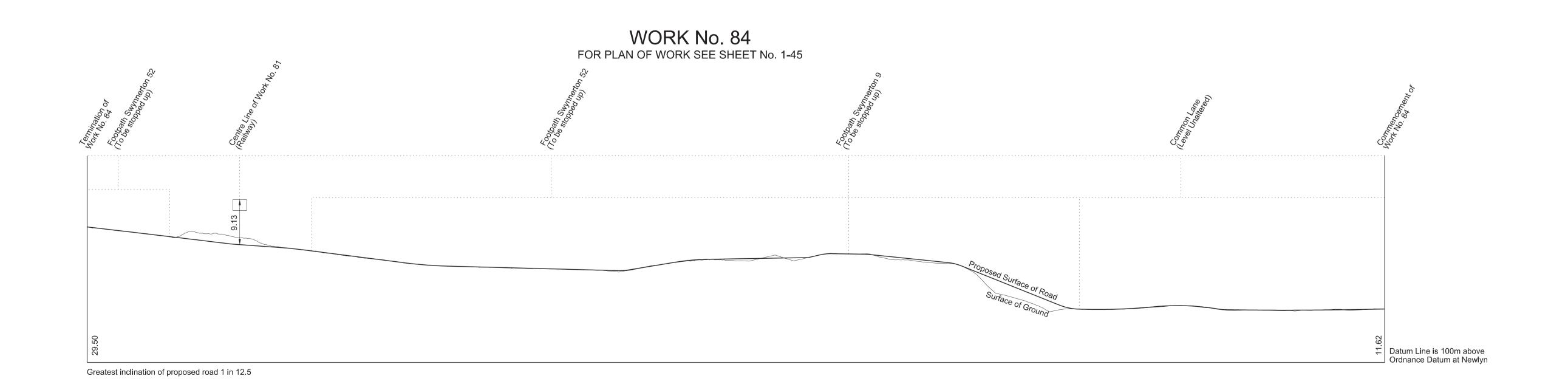


RevHB01

SHEET No. 2-49
IN PARLIAMENT - SESSION 2017-19
HIGH SPEED RAIL
(WEST MIDLANDS - CREWE)

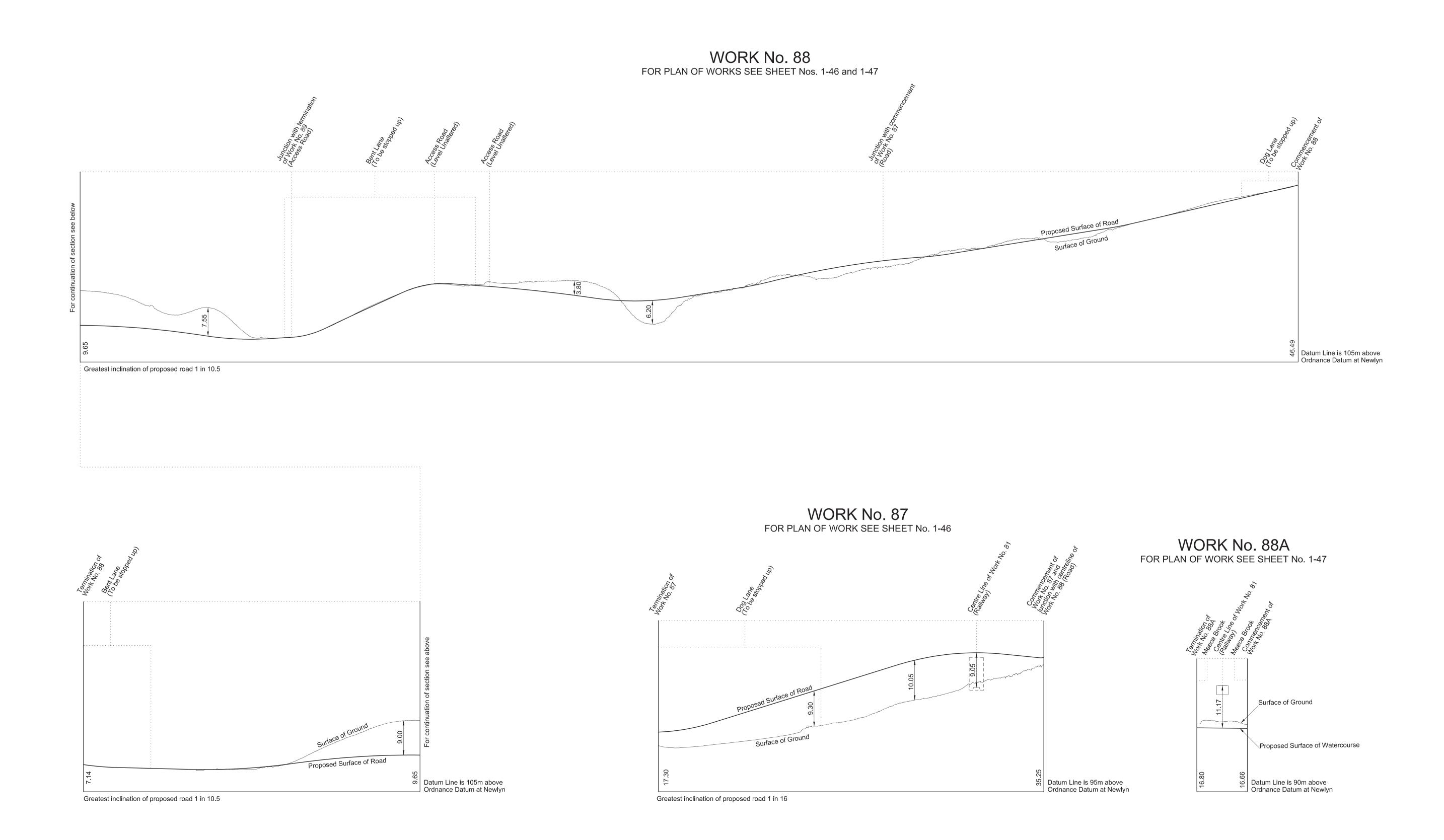
Works Nos. 82 and 83 (Access Roads) Work No. 84 (Road) Works Nos. 85 and 86 (Bridges)





HIGH SPEED RAIL
(WEST MIDLANDS - CREWE)

Works Nos. 87 and 88 (Roads)
Work No. 88A (Watercourse)

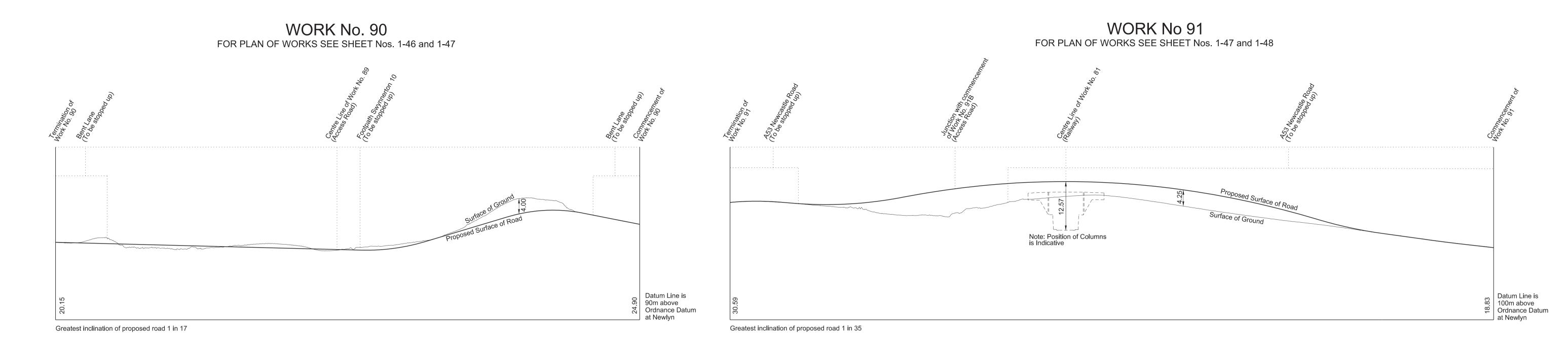



SHEET No. 2-51

IN PARLIAMENT - SESSION 2017-19

HIGH SPEED RAIL
(WEST MIDLANDS - CREWE)

Works Nos. 89 and 91B (Access Roads)
Works Nos. 90 and 91 (Roads)
Work No. 91A (Temporary Road)






SHEET No. 2-52

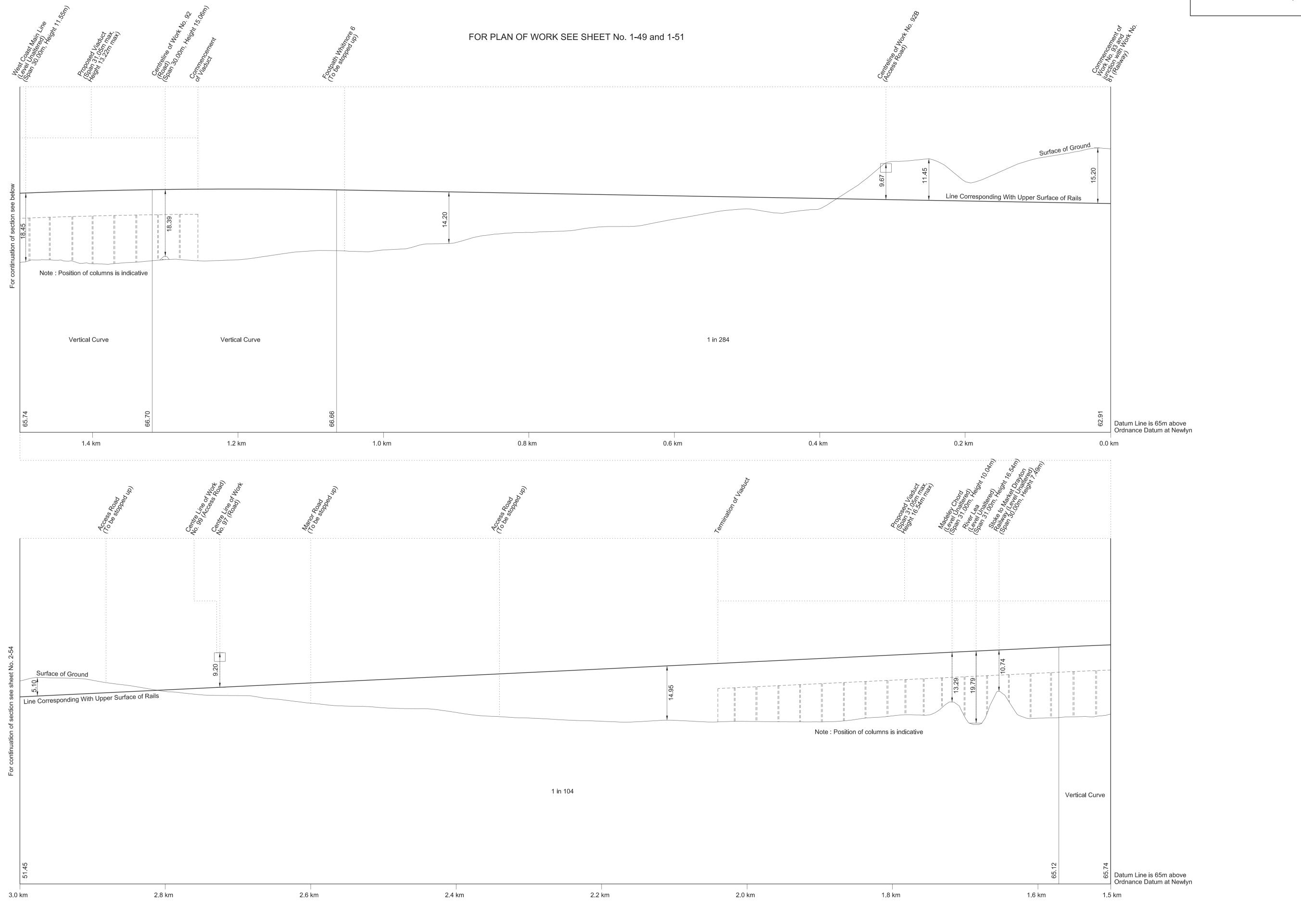
HIGH SPEED RAIL (WEST MIDLANDS - CREWE)

Works Nos. 92 and 92A (Roads)
Works No. 92B (Access Road)



SHEET No. 2-53
IN PARLIAMENT - SESSION 2017-19

HIGH SPEED RAIL (WEST MIDLANDS - CREWE) Work No. 93 (Railway)



Horizontal scale 1:2500 at A1 size

300

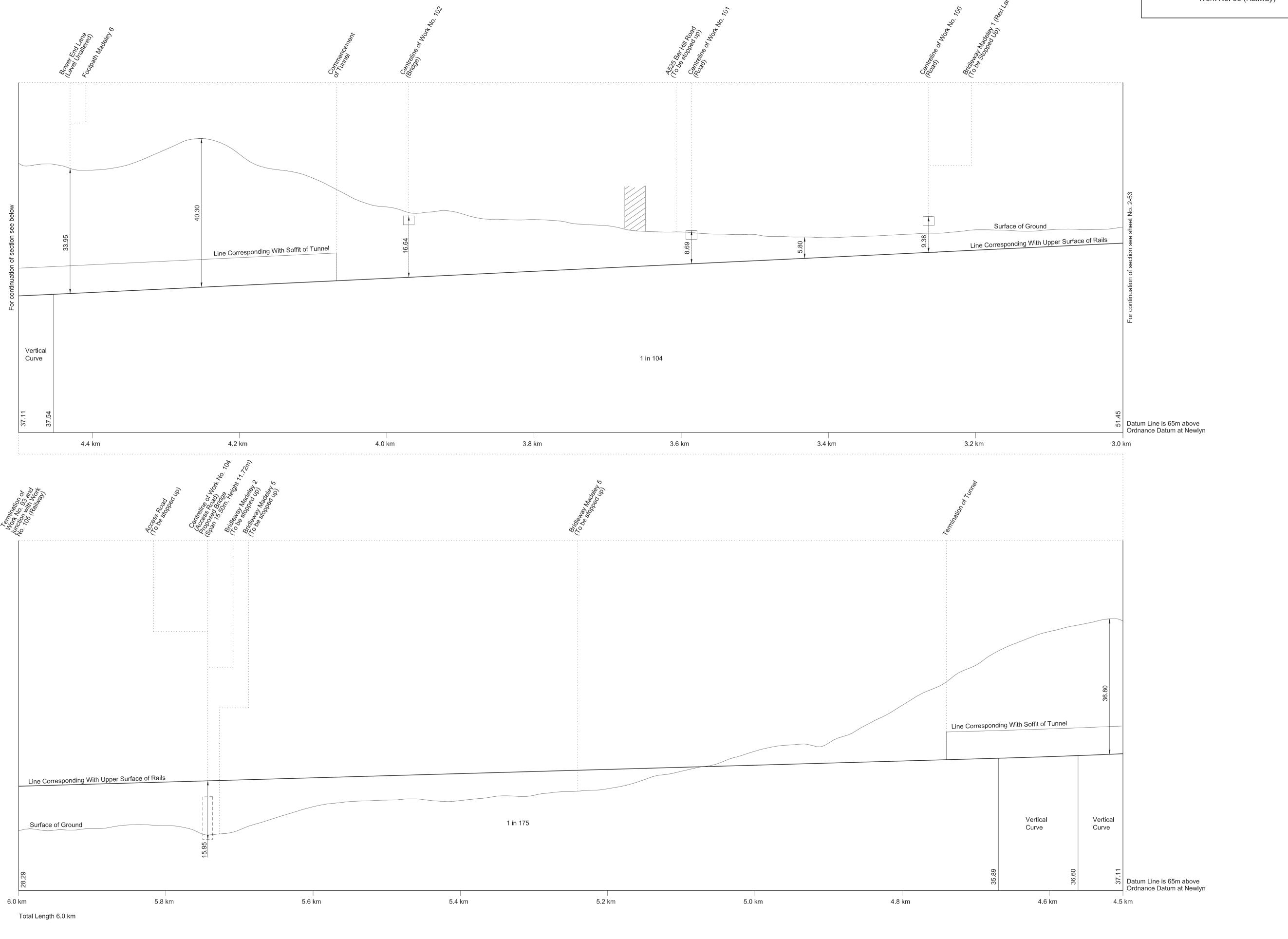
FOR PLAN OF WORK SEE SHEET No. 1-53 and 1-57

IN PARLIAMENT - SESSION 2017-19

HIGH SPEED RAIL
(WEST MIDLANDS - CREWE)

Work No. 93 (Railway)

SHEET No. 2-54

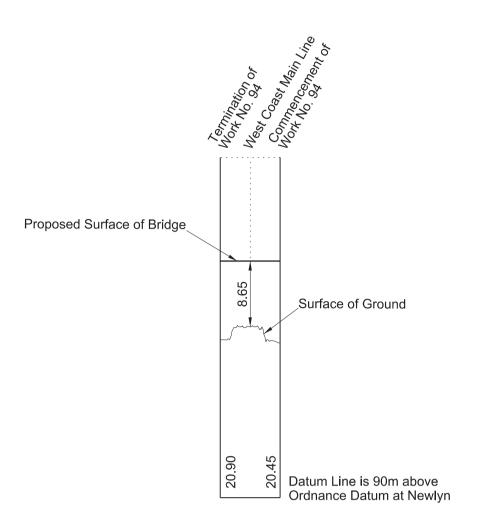


IN PARLIAMENT - SESSION 2017-19

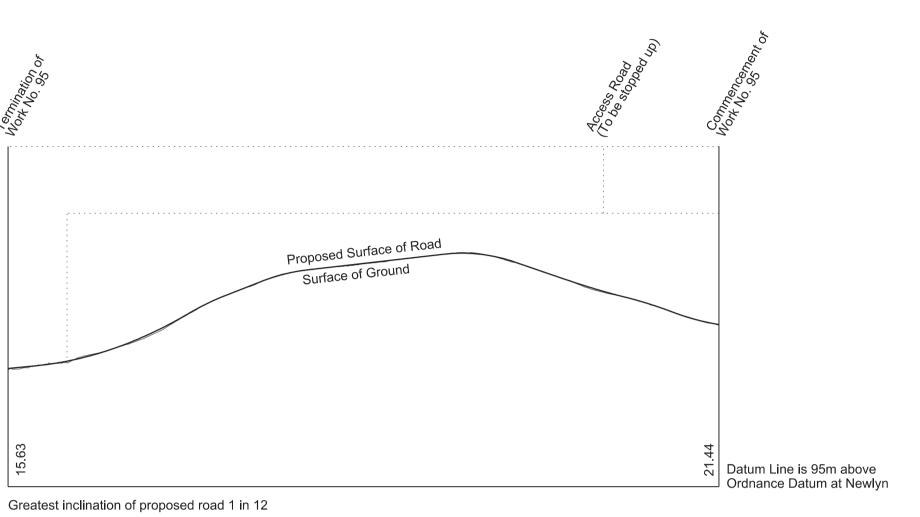
HIGH SPEED RAIL
(WEST MIDLANDS - CREWE)

Work No. 94 (Temporary Bridge)
Works Nos. 95, 96, 97A and 98 (Access Roads)
Works Nos. 97 and 97B (Roads)

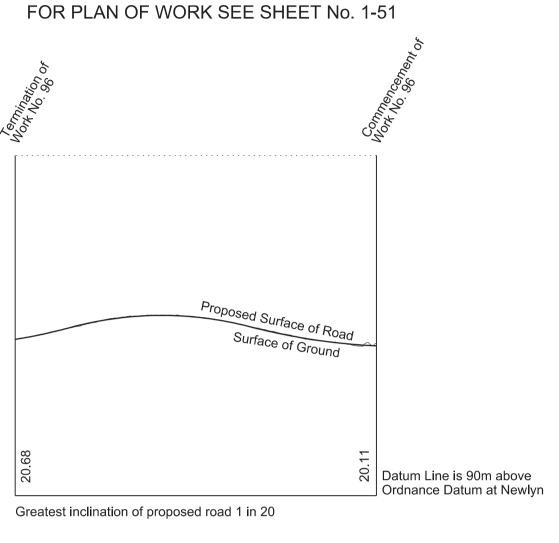




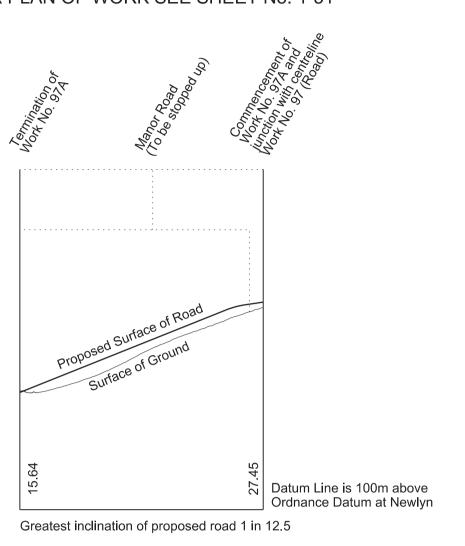
WORK No. 95
FOR PLAN OF WORK SEE SHEET No. 1-51



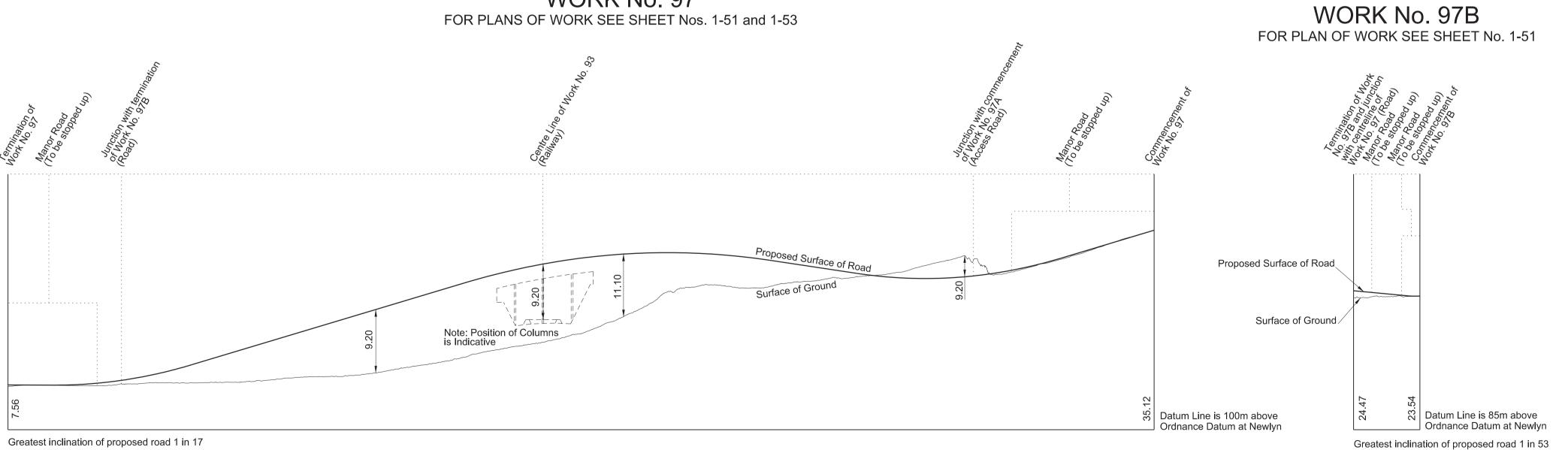
WORK No. 96



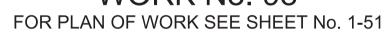
WORK No. 97A
FOR PLAN OF WORK SEE SHEET No. 1-51

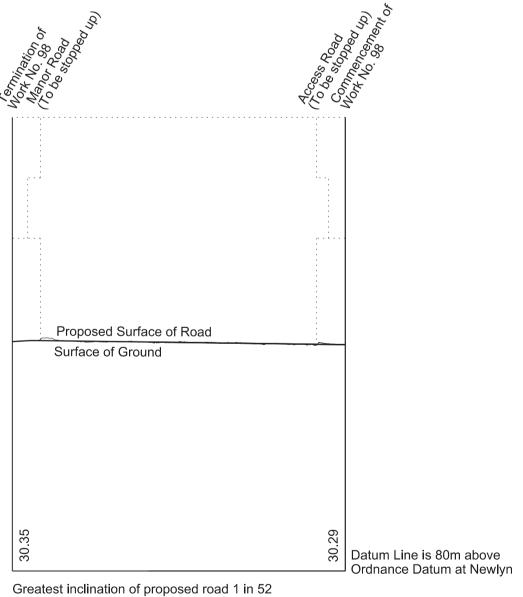


WORK No. 97



WORK No. 98







SHEET No. 2-56


IN PARLIAMENT - SESSION 2017-19

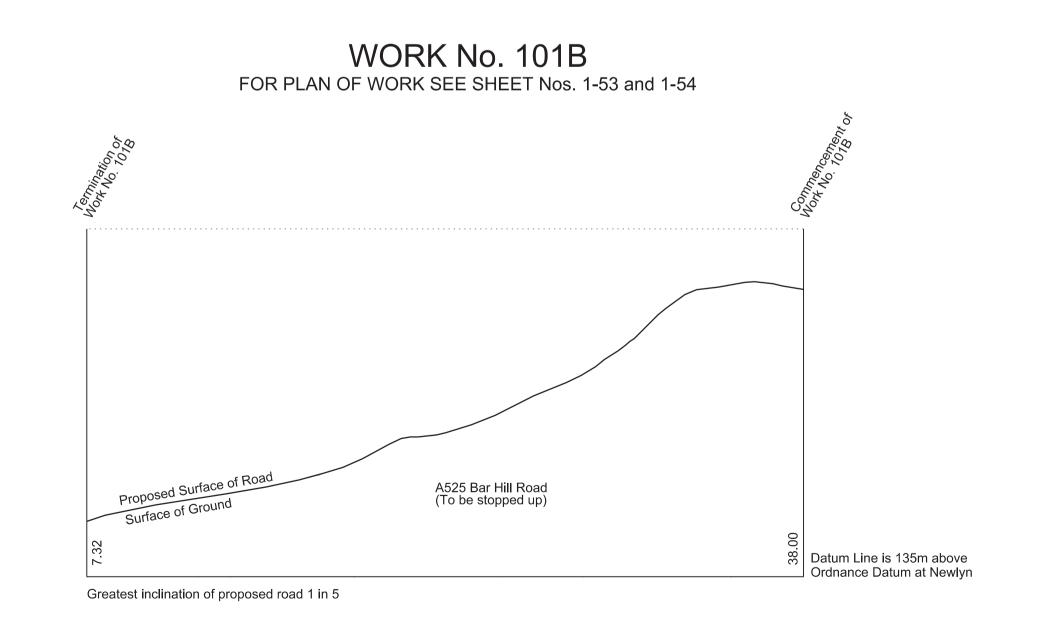
HIGH SPEED RAIL
(WEST MIDLANDS - CREWE)

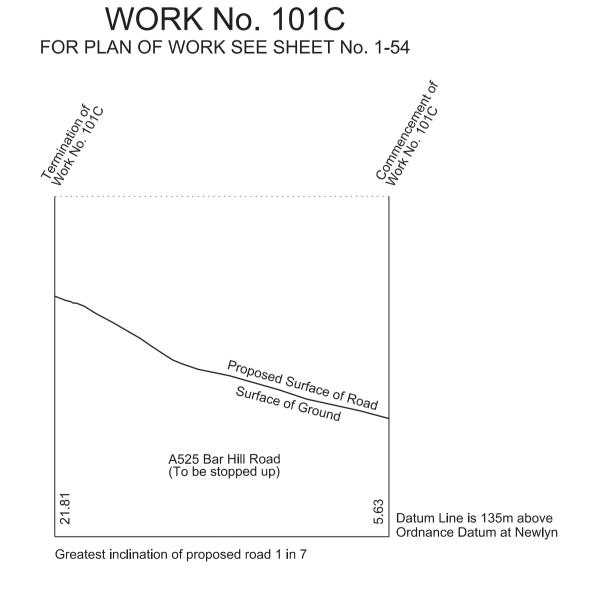
Works Nos. 99, 100 and 101A (Access Roads) Works Nos. 101,101B and 101C (Roads)













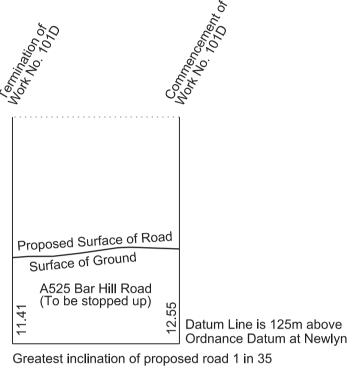
SHEET No. 2-57

IN PARLIAMENT - SESSION 2017-19

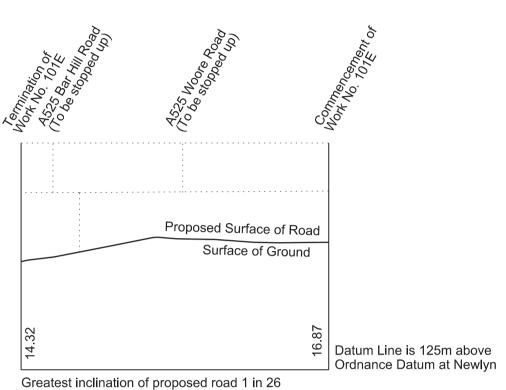
HIGH SPEED RAIL
(WEST MIDLANDS - CREWE)

Works Nos. 101D, 101E, 101F, 101G and 101H (Roads)

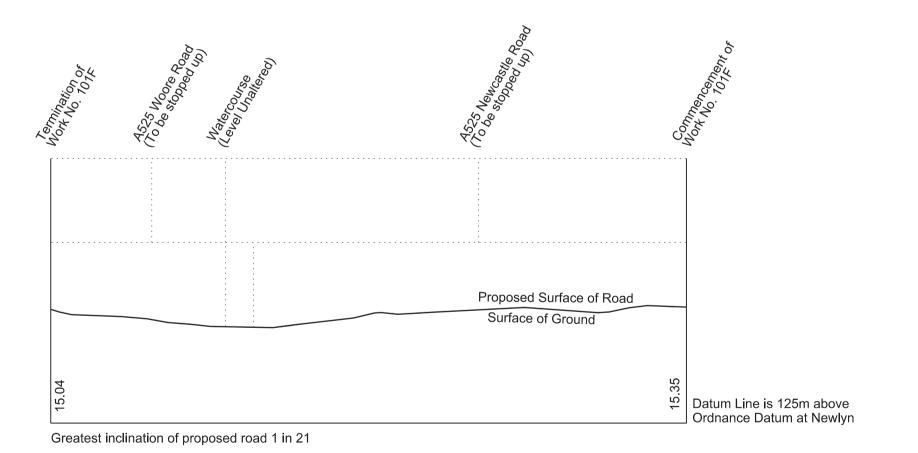
WORK No. 101D
FOR PLAN OF WORK SEE SHEET No. 1-54



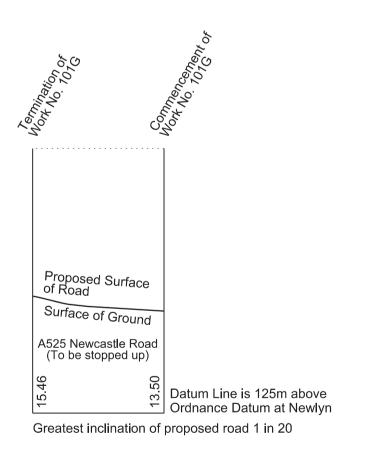
WORK No. 101E FOR PLAN OF WORK SEE SHEET No. 1-55




WORK No. 101F FOR PLAN OF WORK SEE SHEET No. 1-55



WORK No. 101G FOR PLAN OF WORK SEE SHEET No. 1-55



WORKS No. 101H



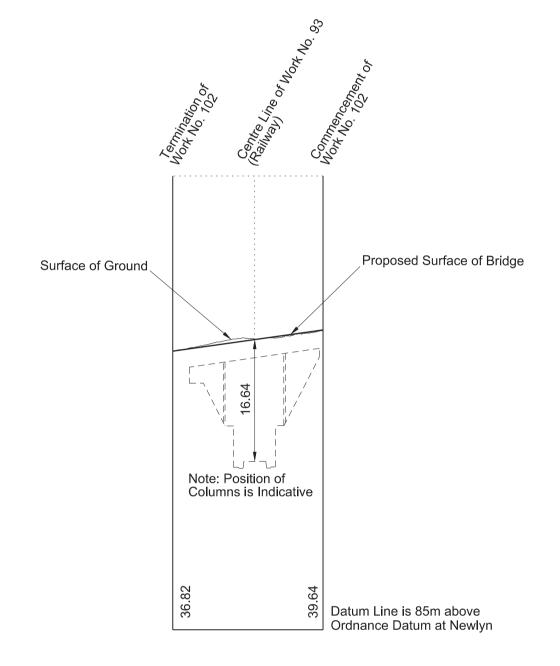
RevHB01

SHEET No. 2-58

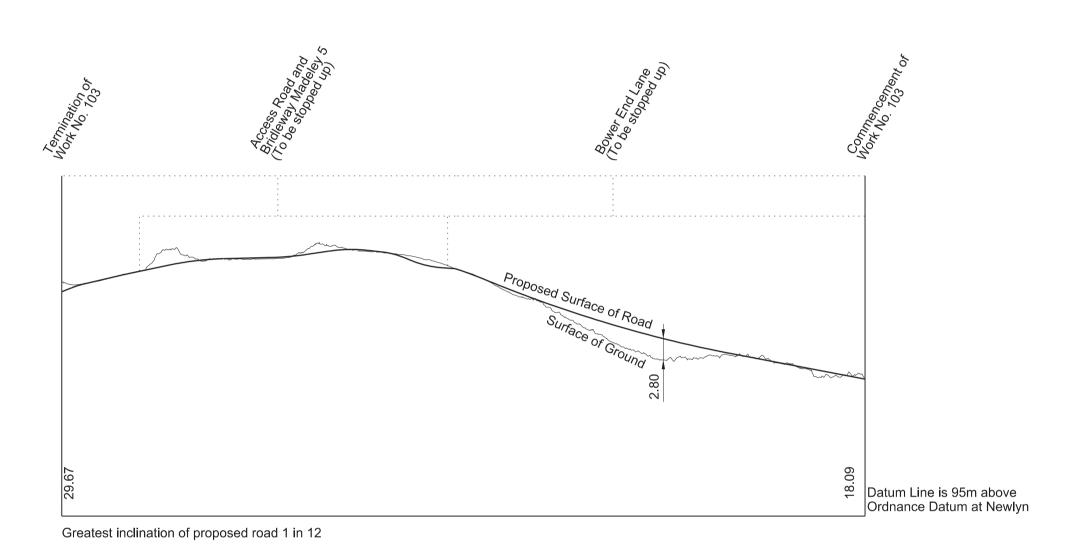
IN PARLIAMENT - SESSION 2017-19 HIGH SPEED RAIL (WEST MIDLANDS - CREWE)

Work No. 102 (Bridge) Work No. 103 (Road) Work No. 104 (Access Road)

WORK No. 102 FOR PLAN OF WORK SEE SHEET No. 1-53

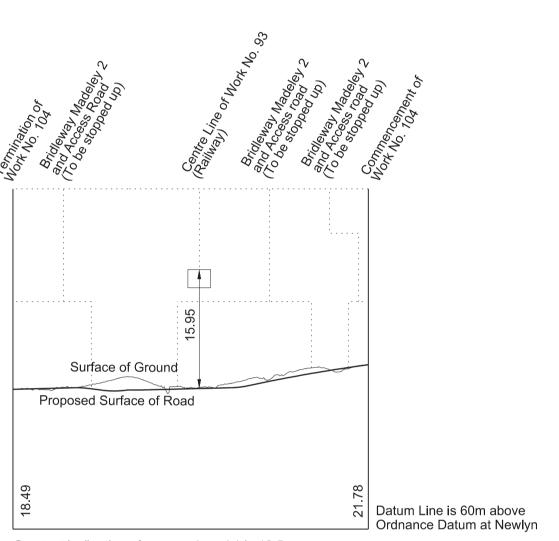


WORK No. 103 FOR PLAN OF WORK SEE SHEET Nos. 1-53 and 1-57



300

WORK No. 104 FOR PLAN OF WORK SEE SHEET No. 1-57



Greatest inclination of proposed road 1 in 12.5

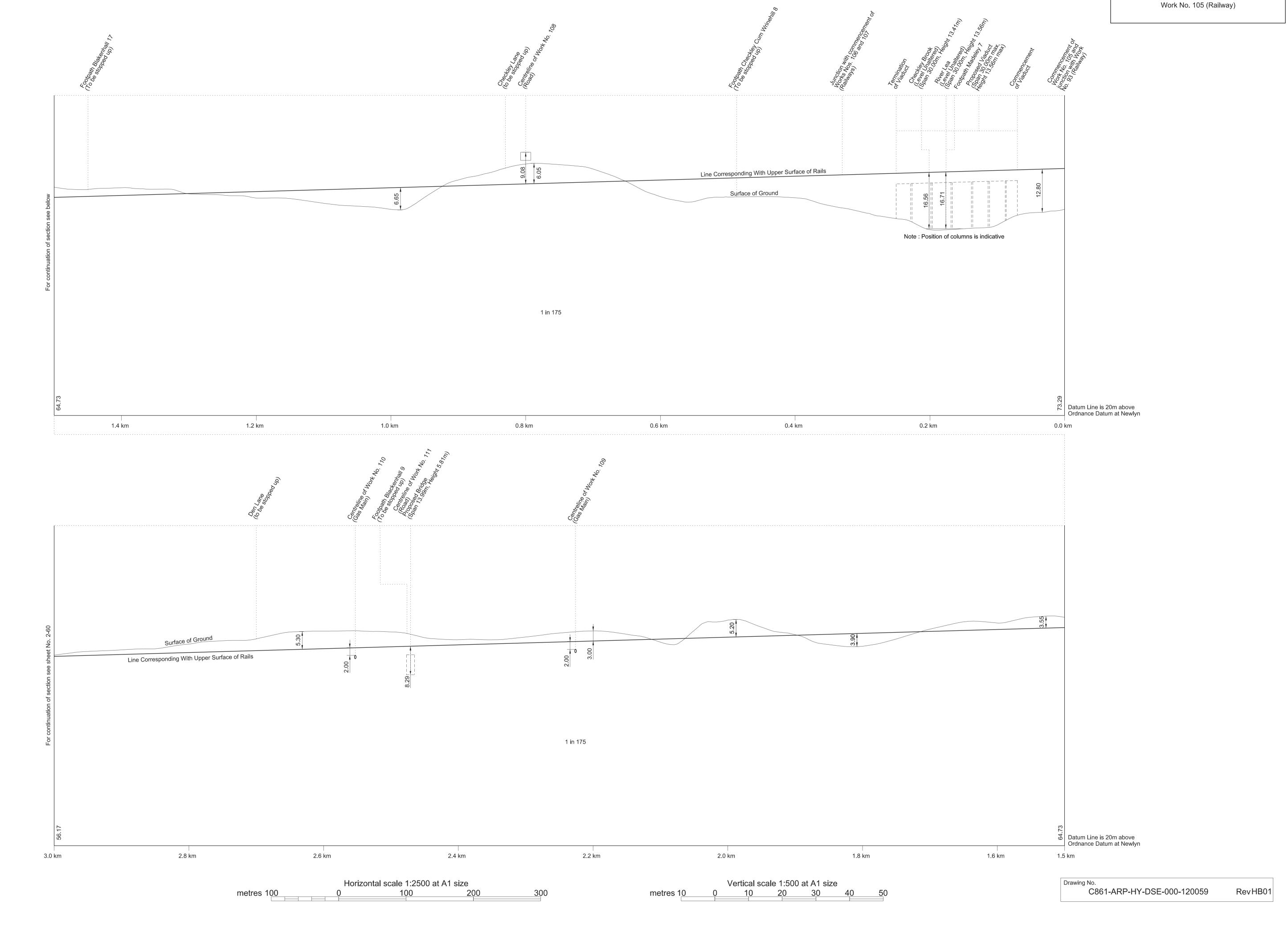
SHEET No. 2-59

IN PARLIAMENT - SESSION 2017-19

HIGH SPEED RAIL
(WEST MIDLANDS - CREWE)




FOR PLAN OF WORK SEE SHEET No. 1-58 and 1-59



FOR PLAN OF WORK SEE SHEET No. 1-60 and 1-61

SHEET No. 2-60
IN PARLIAMENT - SESSION 2017-19
HIGH SPEED RAIL
(WEST MIDLANDS - CREWE)

Work No. 105 (Railway)




SHEET No. 2-61

IN PARLIAMENT - SESSION 2017-19
HIGH SPEED RAIL
(WEST MIDLANDS - CREWE)

Work No. 105 (Railway)

FOR PLAN OF WORK SEE SHEET No. 1-62

SECTIONS



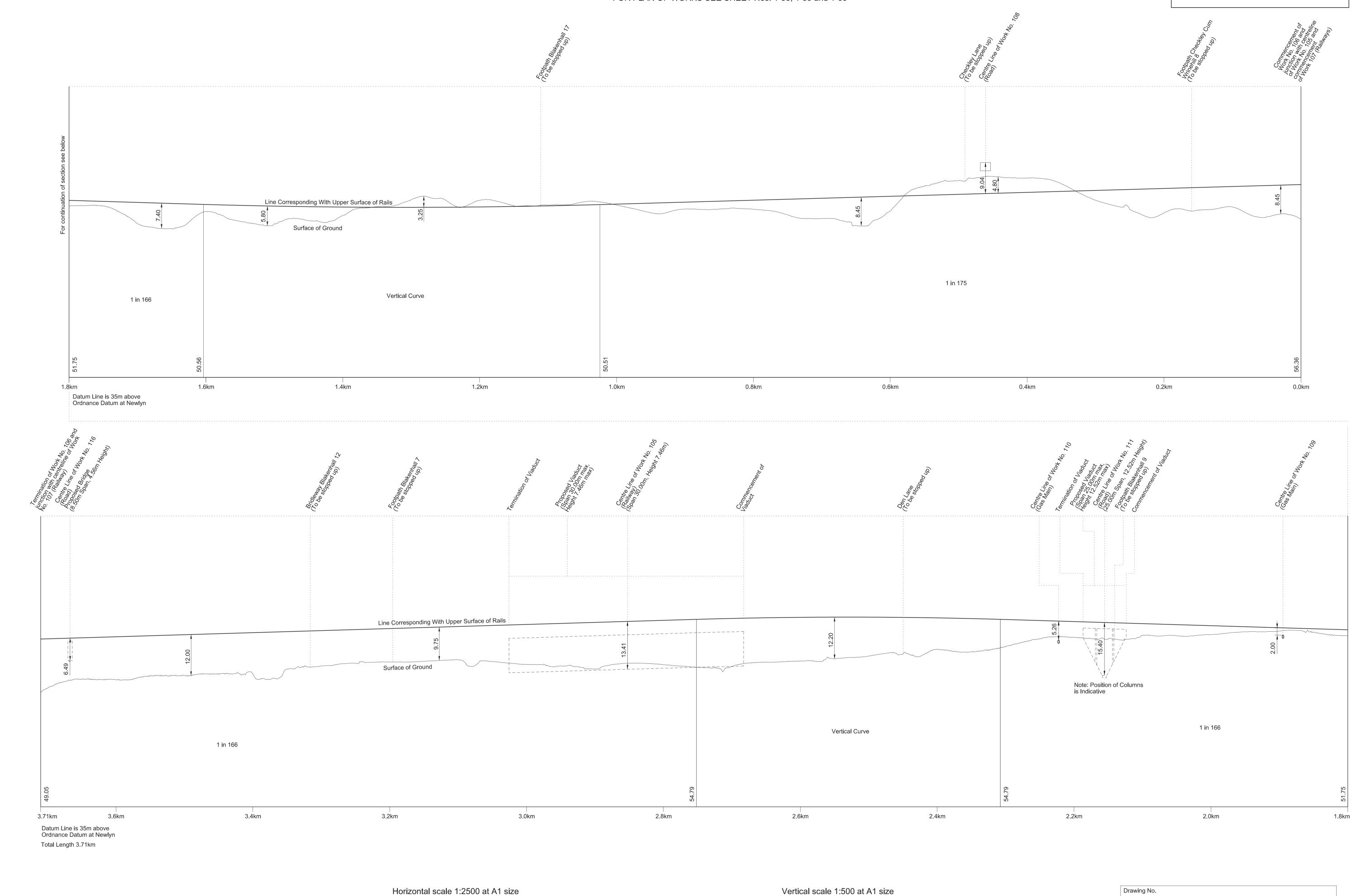
WORK No.106

SHEET No. 2-62 IN PARLIAMENT - SESSION 2017-19 HIGH SPEED RAIL (WEST MIDLANDS - CREWE) Work No. 106 (Railway)

C861-ARP-HY-DSE-000-120062

RevHB01

FOR PLAN OF WORKS SEE SHEET Nos. 1-58, 1-59 and 1-60



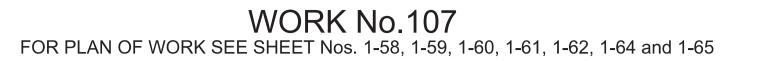
IN PARLIAMENT - SESSION 2017-19 HIGH SPEED RAIL (WEST MIDLANDS - CREWE)


SHEET No. 2-63

Work No. 107 (Railway)

C861-ARP-HY-DSE-000-120063

RevHB01

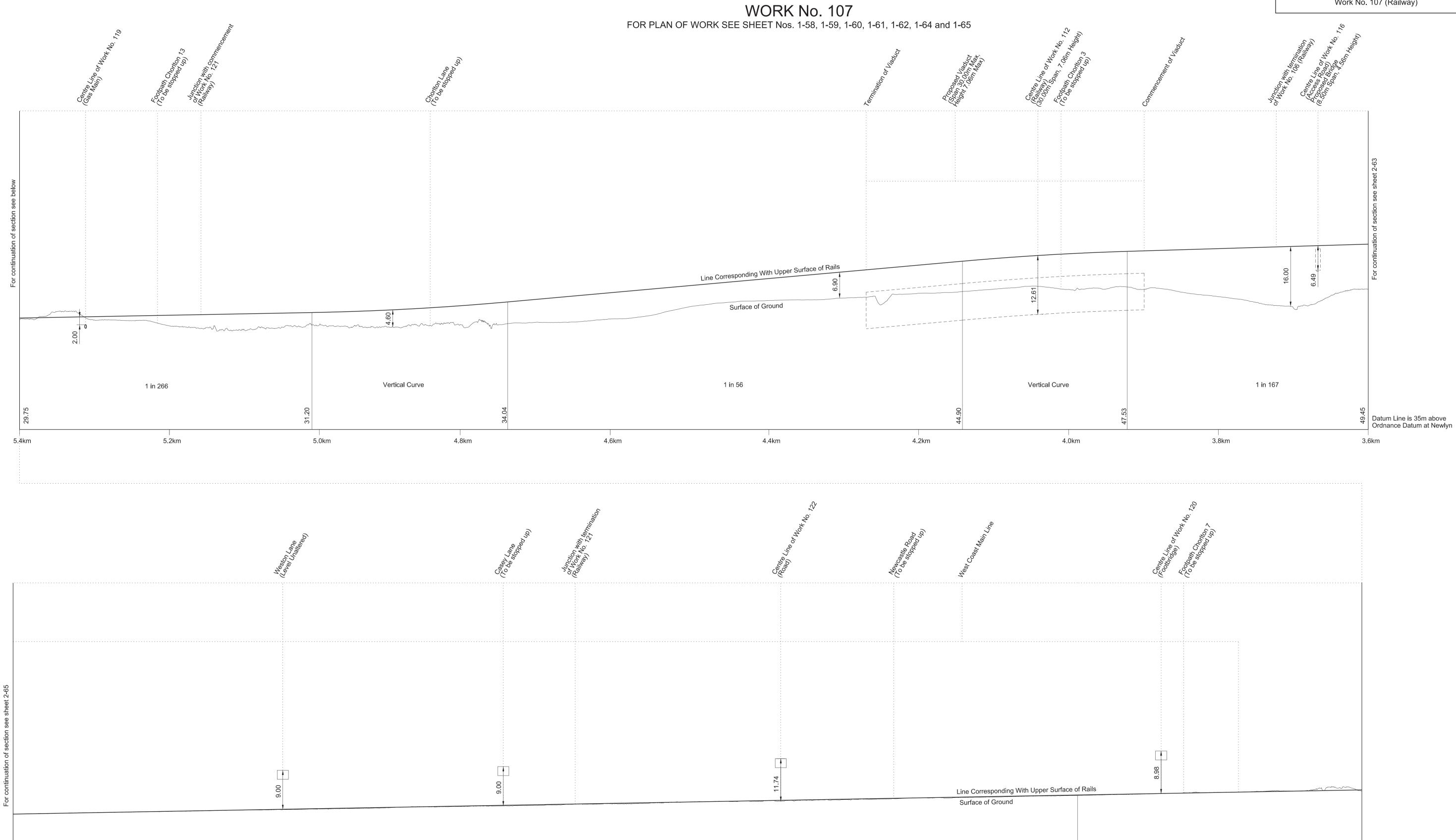





Vertical scale 1:500 at A1 size

Horizontal scale 1:2500 at A1 size





6.2km



6.6km

6.8km

7.0km

7.2km

1 in 281

6.4km

6.0km

5.8km

5.4km

Datum Line is 35m above
Ordnance Datum at Newlyn

1 in 266

5.6km

SHEET No. 2-65

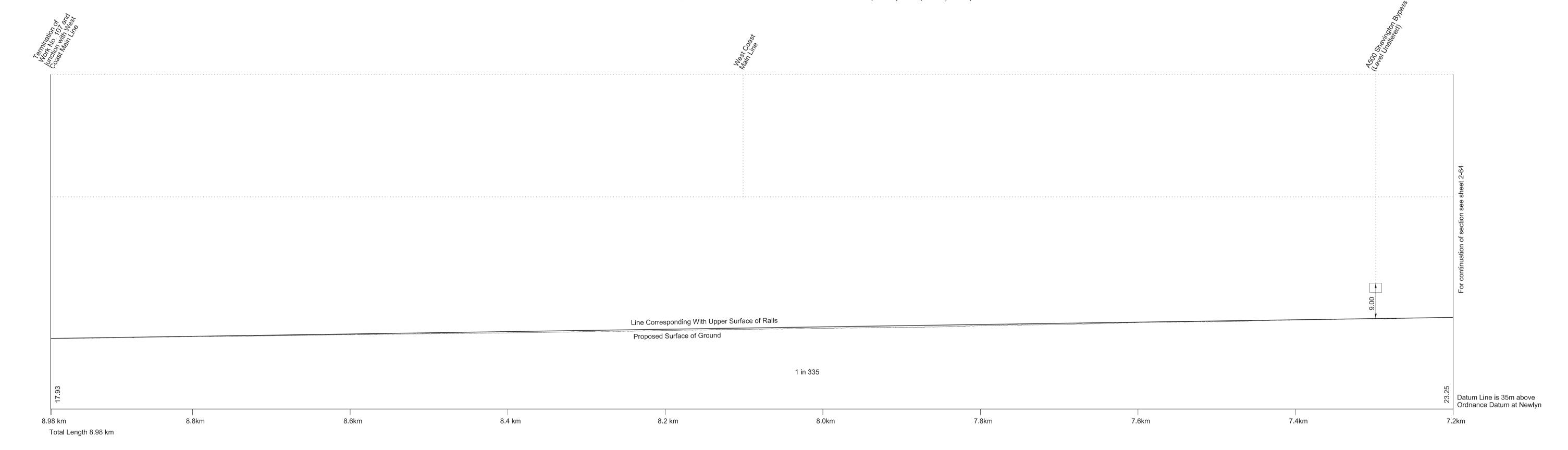
IN PARLIAMENT - SESSION 2017-19

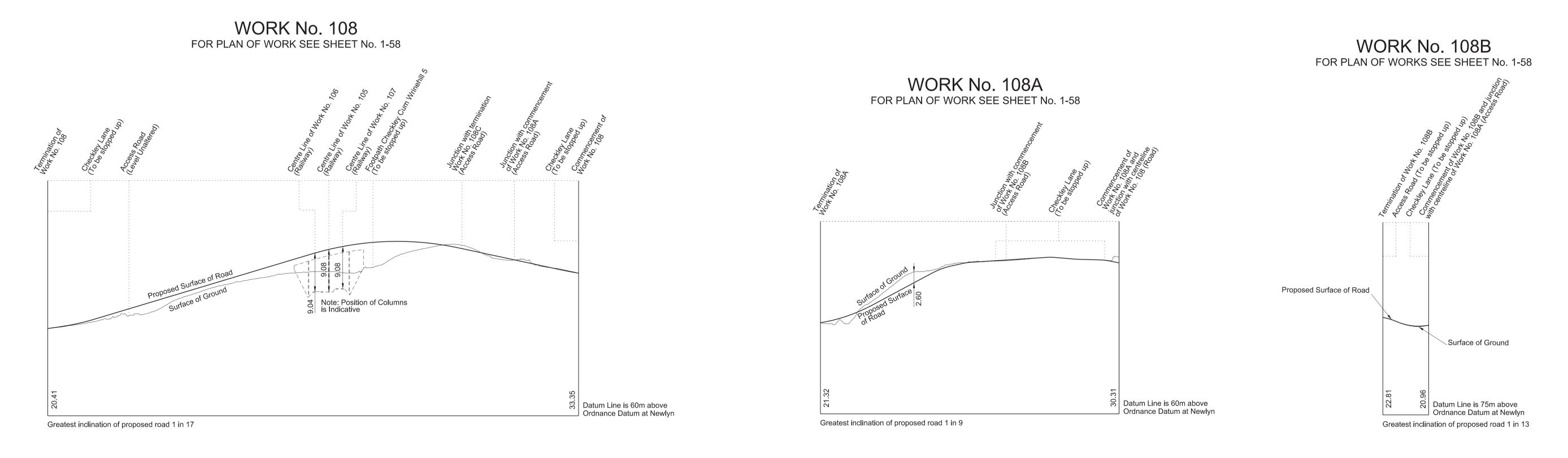
HIGH SPEED RAIL
(WEST MIDLANDS - CREWE)

Work No. 107 (Railway)
Work No. 108 (Road)
Works Nos. 108A and 108B (Access Roads)

WORK No. 107

FOR PLAN OF WORK SEE SHEET Nos. 1-58, 1-59, 1-60, 1-61, 1-62, 1-64 and 1-65





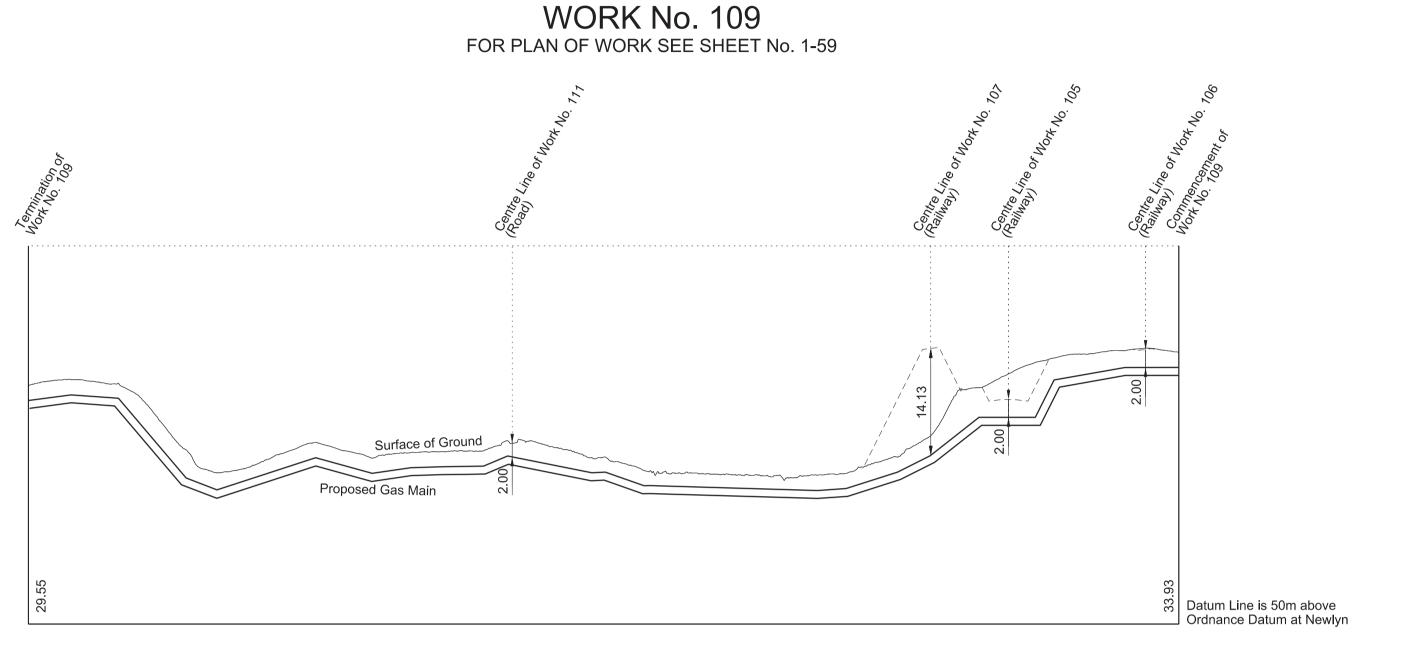
N PARI IAMENT - SESSION 2017-19


SHEET No. 2-66

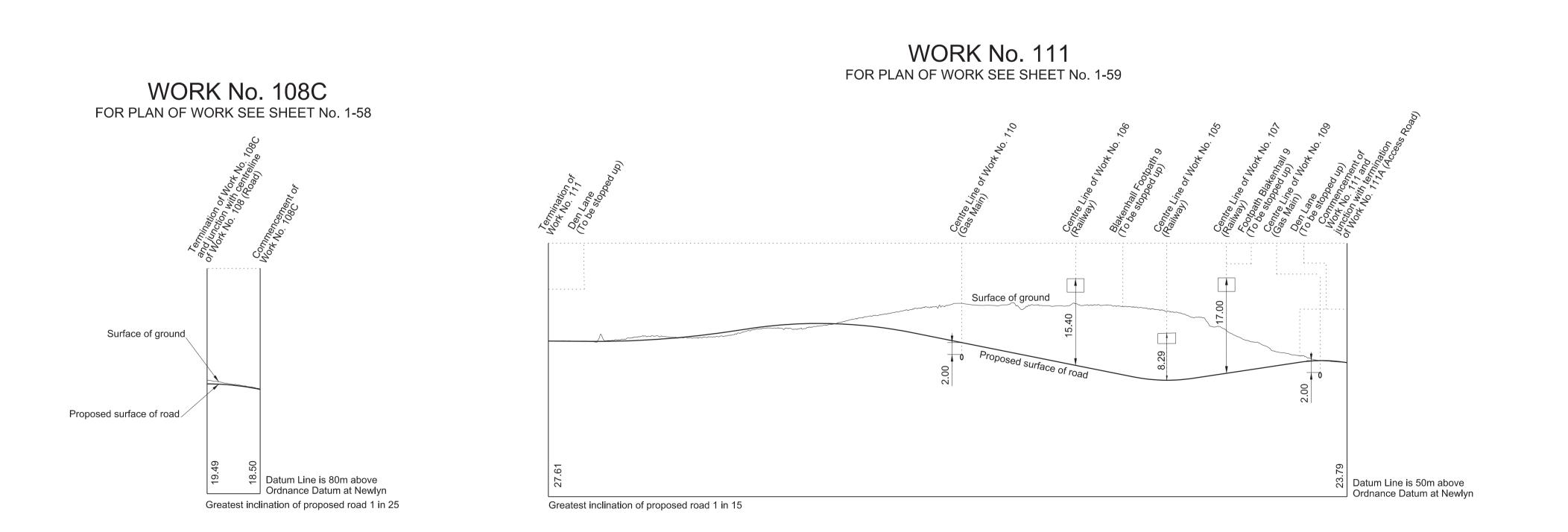
IN PARLIAMENT - SESSION 2017-19


HIGH SPEED RAIL (WEST MIDLANDS - CREWE) Works Nos. 108C and 111A (Access Roads) Works Nos. 109 and 110 (Gas Mains) Work No. 111 (Road)











IN PARLIAMENT - SESSION 2017-19

HIGH SPEED RAIL
(WEST MIDLANDS - CREWE)


Work No. 112 (Railway)

C861-ARP-HY-DSE-000-120067

RevHB01

SECTIONS

WORK No. 112
FOR PLAN OF WORK SEE SHEET Nos. 1-59, 1-60, 1-61 and 1-62



Vertical scale 1:500 at A1 size

Horizontal scale 1:2500 at A1 size

300

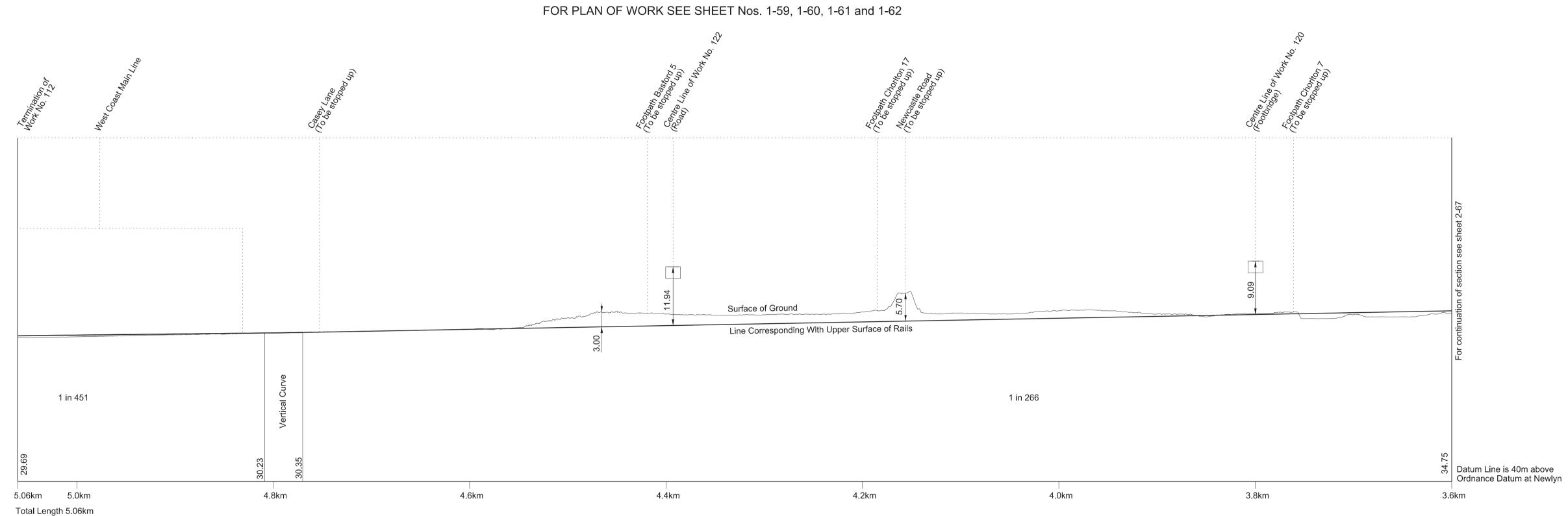
SHEET No. 2-68

IN PARLIAMENT - SESSION 2017-19

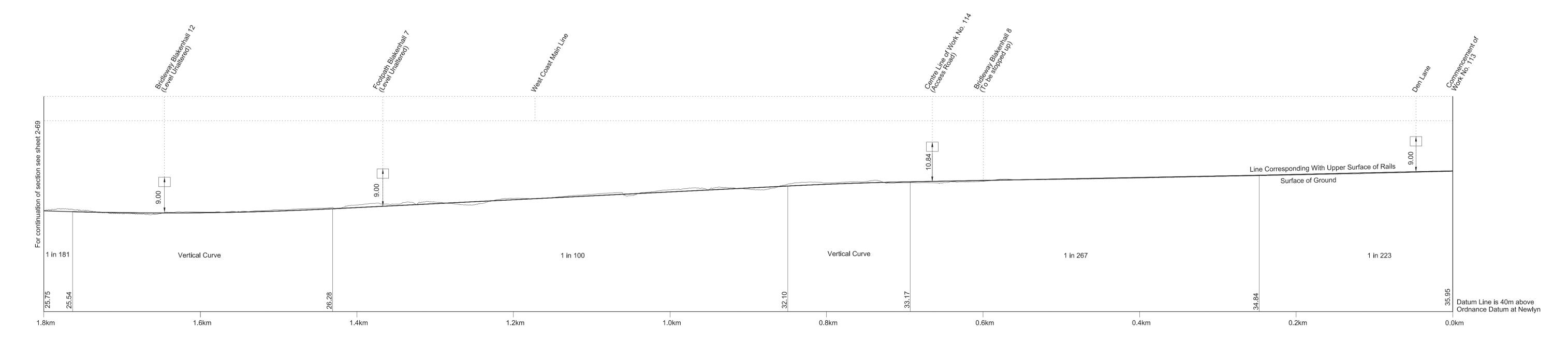
HIGH SPEED RAIL
(WEST MIDLANDS - CREWE)

Works Nos. 112 and 113 (Railways)





WORK No. 113 FOR PLAN OF WORK SEE SHEET Nos. 1-59 and 1-60



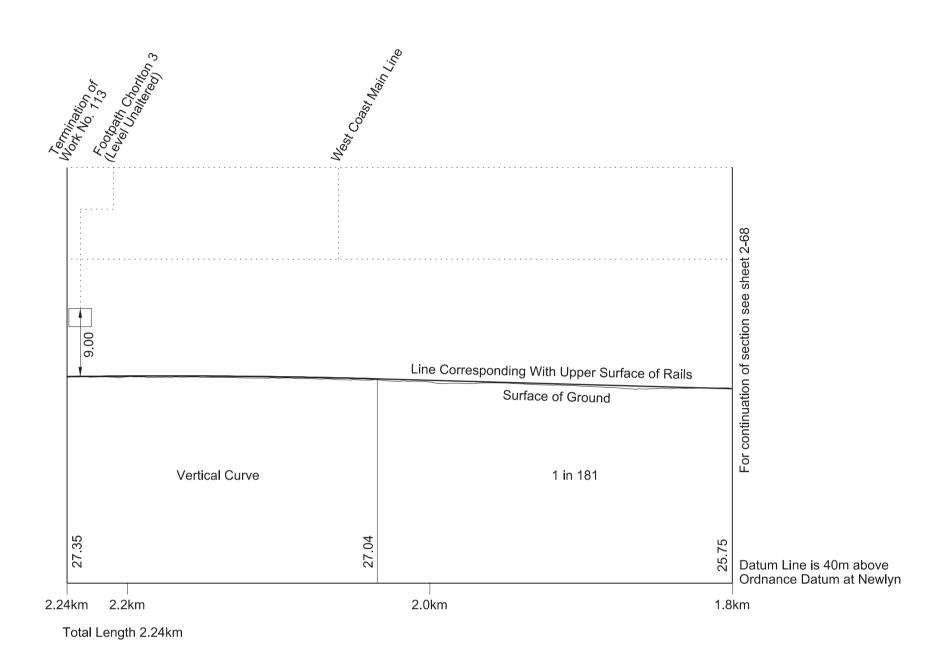
SHEET No. 2-69

IN PARLIAMENT - SESSION 2017-19

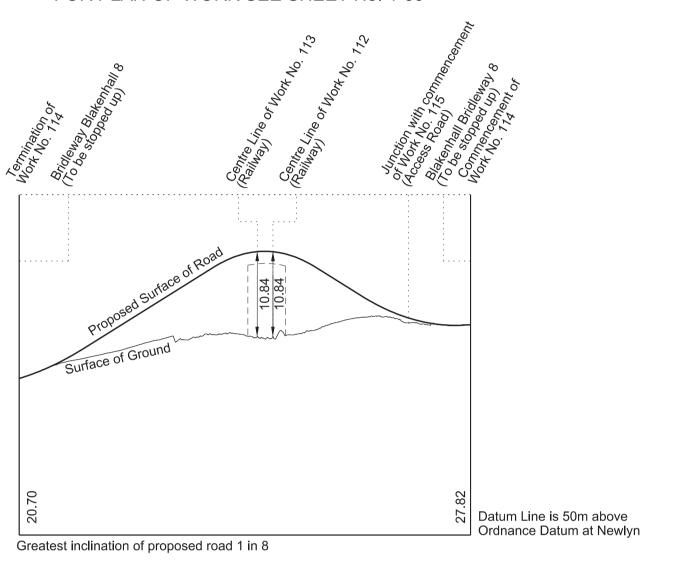
HIGH SPEED RAIL
(WEST MIDLANDS - CREWE)

Work No. 113 (Railway)
Works Nos. 114 and 115 (Access Roads)


WORK No. 113
FOR PLAN OF WORK SEE SHEET Nos. 1-59 and 1-60



WORK No. 114
FOR PLAN OF WORK SEE SHEET No. 1-59



WORK No. 115

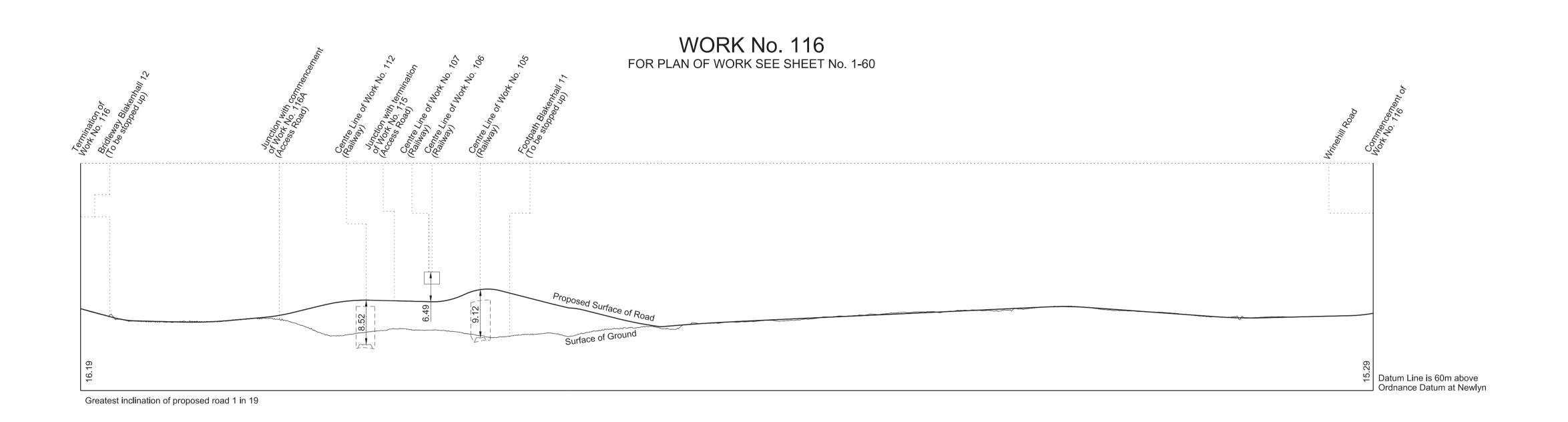


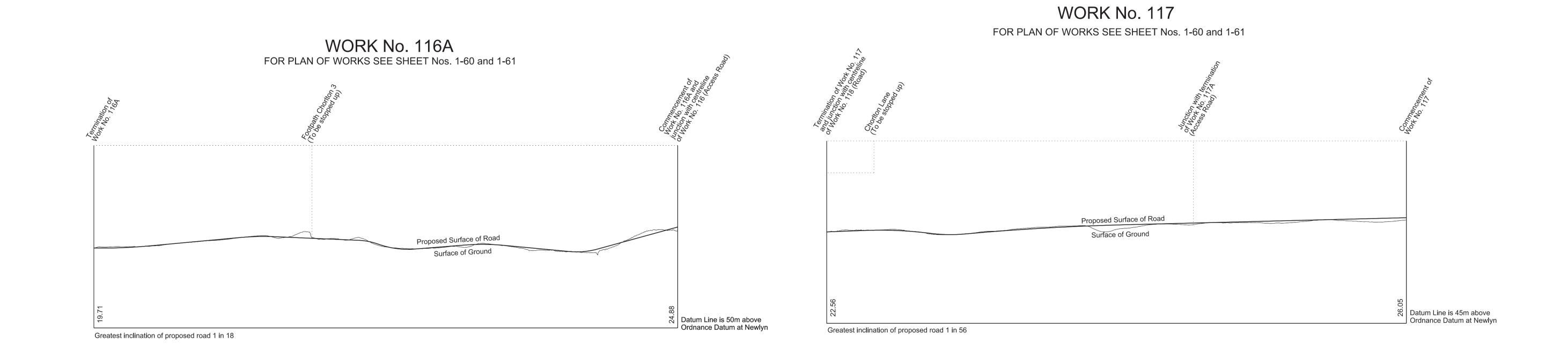
SHEET No. 2-70

IN PARLIAMENT - SESSION 2017-19

HIGH SPEED RAIL
(WEST MIDLANDS - CREWE)

Works Nos. 116, 116A and 117 (Access Roads)



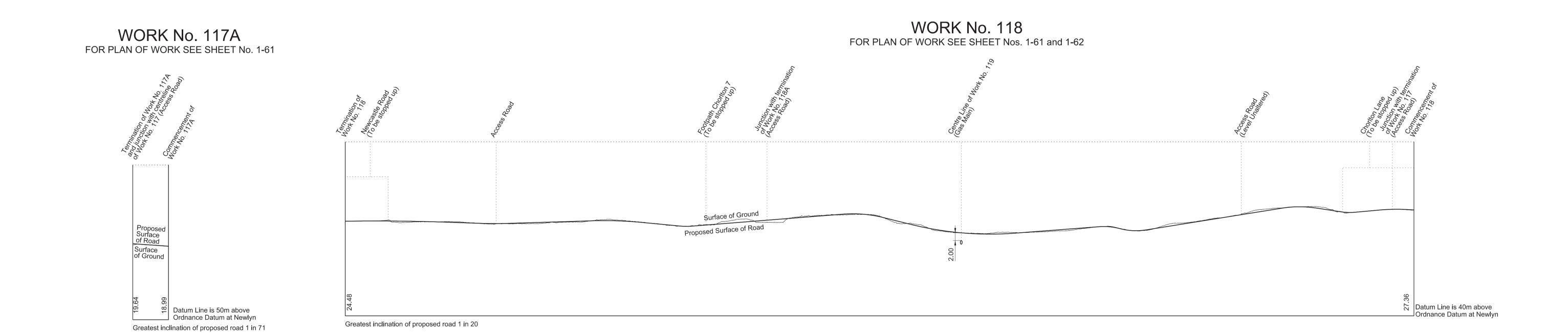


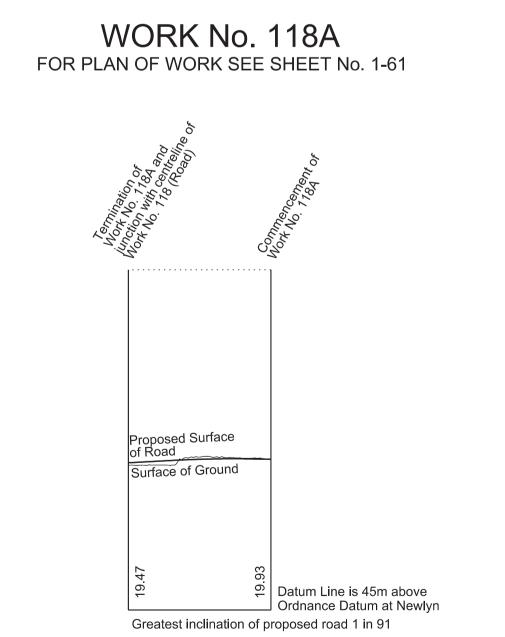
SHEET No. 2-71

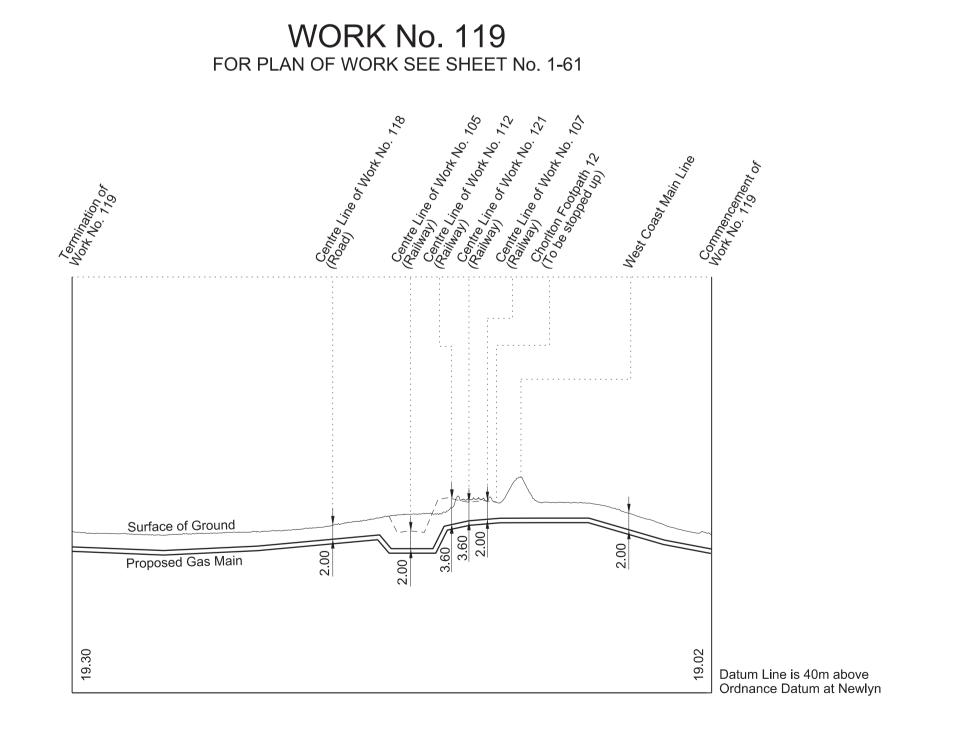
IN PARLIAMENT - SESSION 2017-19

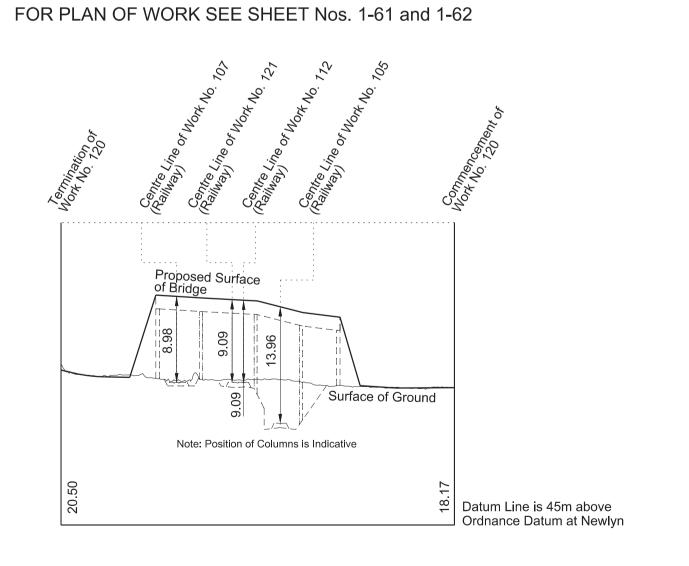
HIGH SPEED RAIL (WEST MIDLANDS - CREWE)

Works Nos. 117A and 118A (Access Roads) Work No. 118 (Road) Work No. 119 (Gas Main) Work No. 120 (Footbridge)







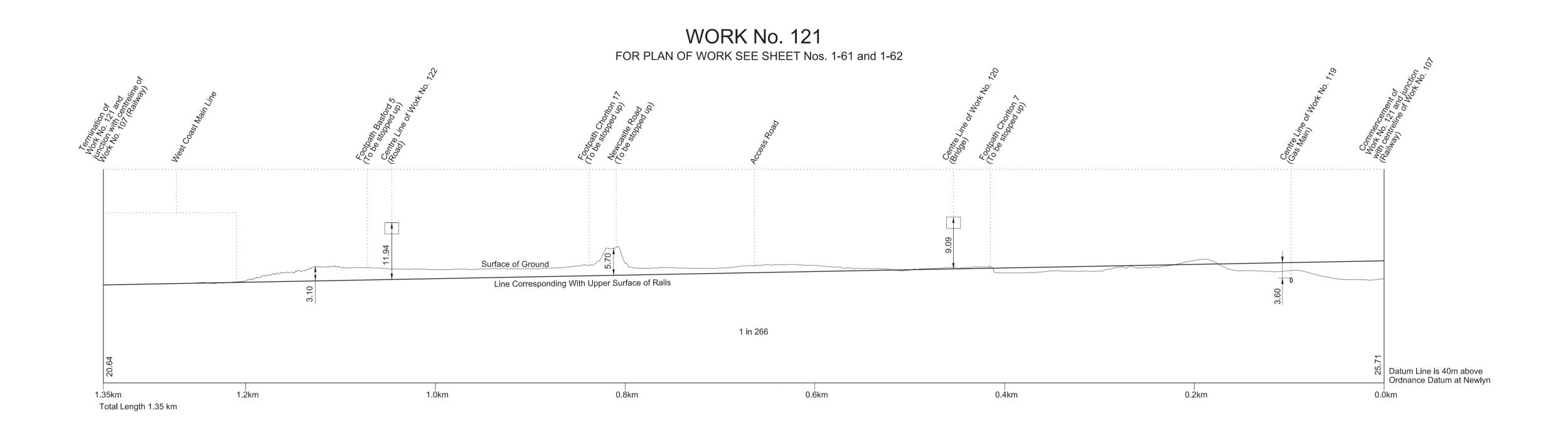


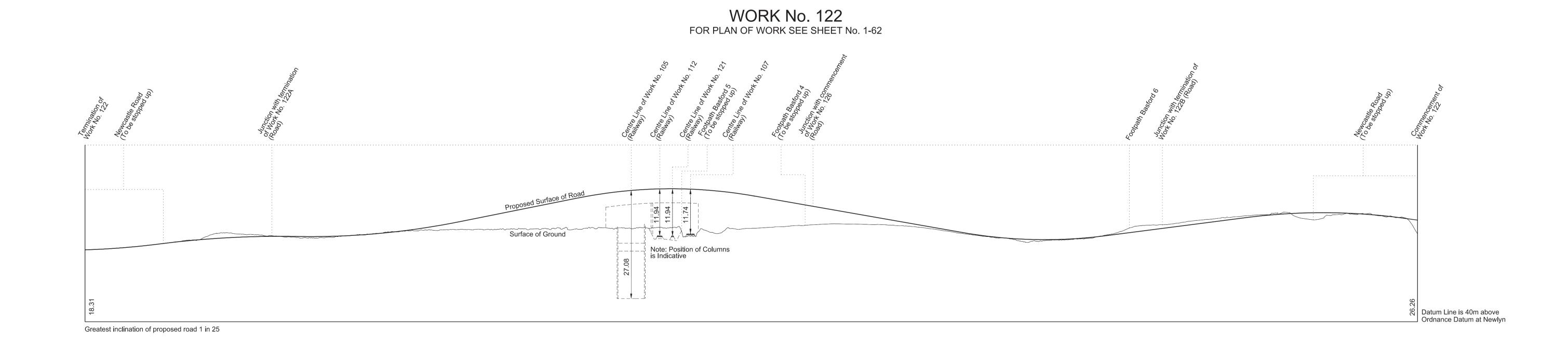
WORK No. 120

IN PARLIAMENT - SESSION 2017-19

HIGH SPEED RAIL
(WEST MIDLANDS - CREWE)

Work No.121 (Railway)
Work No.122 (Road)



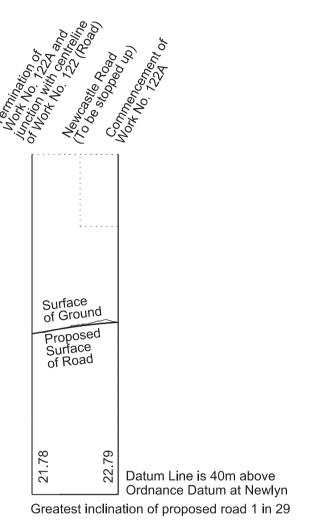


SHEET No. 2-73


IN PARLIAMENT - SESSION 2017-19 HIGH SPEED RAIL (WEST MIDLANDS - CREWE)

Works Nos. 122A, 122B, 123, 126 and 126A (Roads) Works Nos. 124 and 125 (Access Roads)

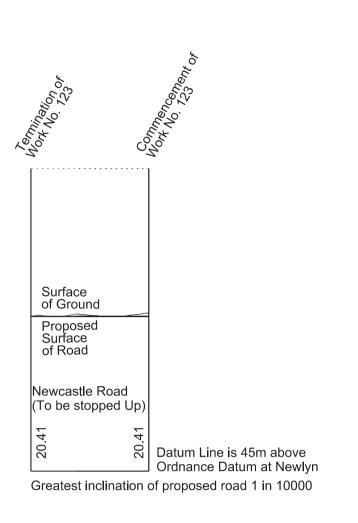
WORK No. 122A FOR PLAN OF WORK SEE SHEET No. 1-62



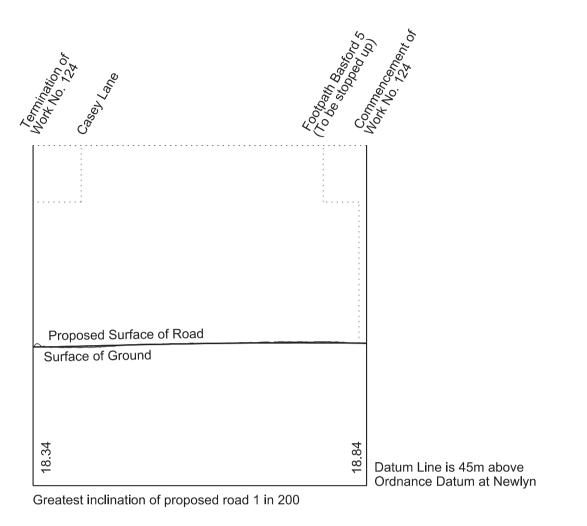
WORK No. 122B FOR PLAN OF WORK SEE SHEET No. 1-62



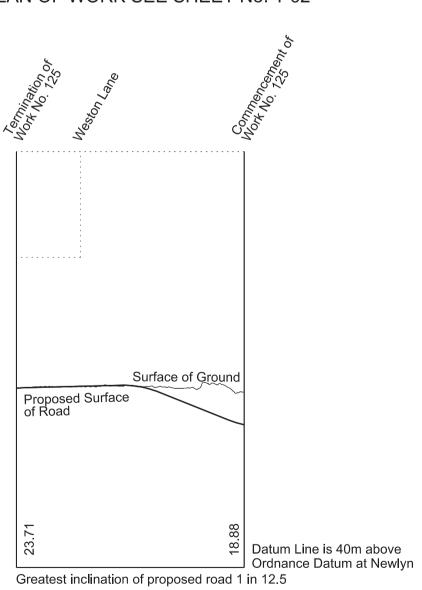
WORK No. 123 FOR PLAN OF WORK SEE SHEET No. 1-62




WORK No. 124 FOR PLAN OF WORK SEE SHEET No. 1-62



WORK No. 125 FOR PLAN OF WORK SEE SHEET No. 1-62

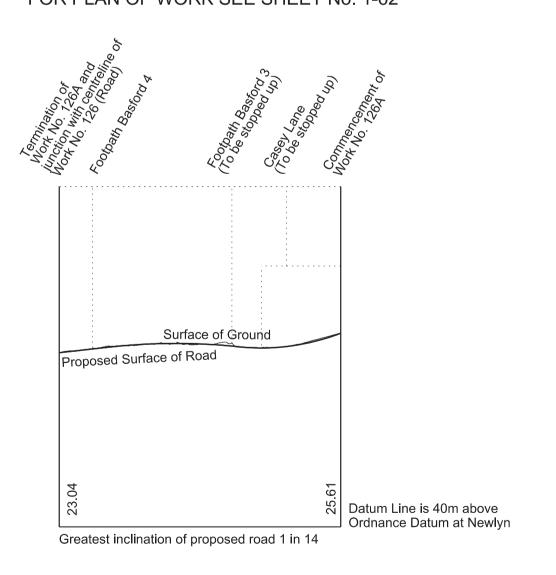


WORK No. 126
FOR PLAN OF WORK SEE SHEET No. 1-62



300


WORK No. 126A FOR PLAN OF WORK SEE SHEET No. 1-62

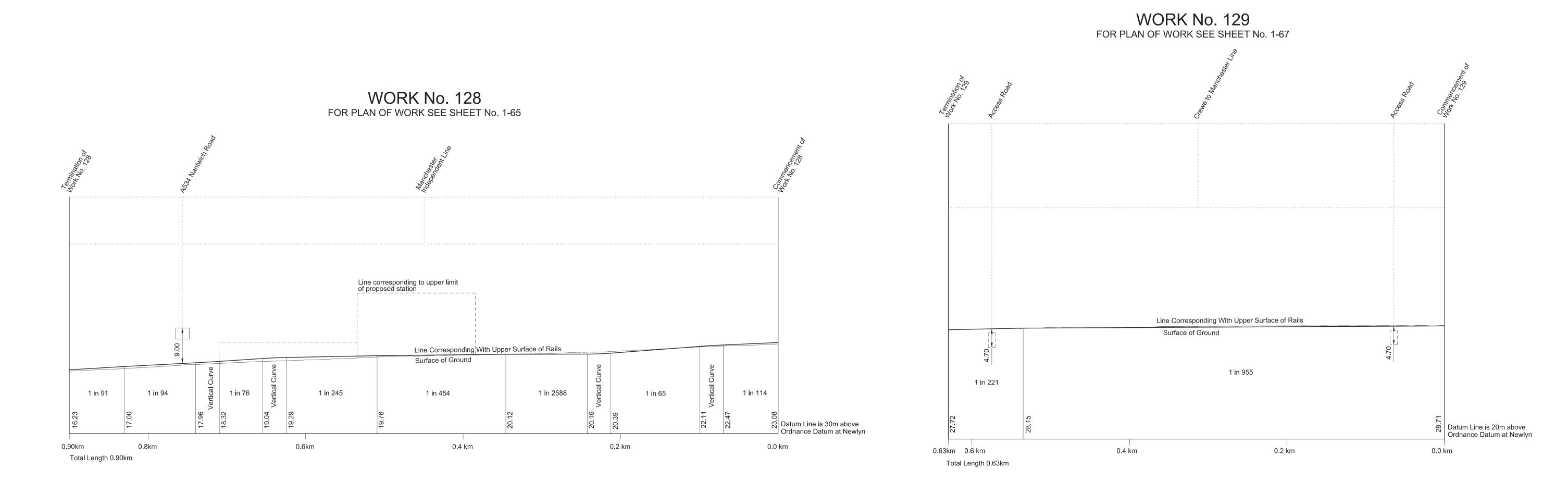


SHEET No. 2-74
IN PARLIAMENT - SESSION 2017-19


HIGH SPEED RAIL (WEST MIDLANDS - CREWE) Work No. 127 (Access Road) Works Nos. 128 and 129 (Railways)







SHEET No. 2-75
IN PARLIAMENT - SESSION 2017-19
HIGH SPEED RAIL
(WEST MIDLANDS - CREWE)
Work No. 130 (Railway)
Work No. 131 (Footbridge)



FOR PLAN OF WORK SEE SHEET No. 1-70

Proposed Surface of Bridge

Surface of Ground

Datum Line is 40m above Ordnance Datum at Newlyn

Horizontal and Vertical Scale 1:500