Supplementary Environmental Statement 3 and


Additional Provision 4 Environmental Statement

Volume 2 Community forum area map book CFA13 Calvert, Steeple Claydon, Twyford and Chetwode

October 2015

SES3 and AP4 ES 3.2.2.13

SES3 and AP4 ES – VOLUME 2



www.gov.uk/hs2

Supplementary Environmental Statement 3 and

Additional Provision 4 Environmental Statement

Volume 2 | Community forum area map book CFA13 Calvert, Steeple Claydon, Twyford and Chetwode

October 2015

SES3 and AP4 ES 3.2.2.13





High Speed Two (HS2) Limited has been tasked by the Department for Transport (DfT) with managing the delivery of a new national high speed rail network. It is a non-departmental public body wholly owned by the DfT.

A report prepared for High Speed Two (HS2) Limited:



High Speed Two (HS2) Limited, One Canada Square, London E14 5AB

Details of how to obtain further copies are available from HS2 Ltd.

Telephone: 020 7944 4908

General email enquiries: HS2enquiries@hs2.org.uk

Website: www.gov.uk/hs2

Copyright © High Speed Two (HS2) Limited, 2015, except where otherwise stated.

High Speed Two (HS2) Limited has actively considered the needs of blind and partially sighted people in accessing this document. The text will be made available in full via the HS2 website. The text may be freely downloaded and translated by individuals or organisations for conversion into other accessible formats. If you have other needs in this regard please contact High Speed Two (HS2) Limited.



Printed in Great Britain on paper containing at least 75% recycled fibre.

Contents

Mapping explanatory notes

Data dictionary and definitions

Map series name	Map series description
	These maps show the land potentially required during construction
CT of Construction Phase	requirements and infrastructure associated with construction of the
CT-05 – Construction Phase	construction phase arrangements for public access using Public Rig
	The base mapping shown on the maps is reflective of 2015 Ordnand
	These maps show permanent features, infrastructure, restored land
CT-o6 – Proposed Scheme	ecological mitigation associated with the Proposed Scheme.
	The base mapping shown on the maps is reflective of 2015 Ordnand
LV-01 – Photomontages	Photomontages illustrating the Proposed Scheme during construct
1)/ an Construction Phase Significantly Affected Viewnoints	Maps showing the viewpoint locations from which the Proposed Sc
LV-03 – Construction Phase Significantly Affected Viewpoints	significant effects during the construction phase.
LV or Operational Phase Significantly Affected Viewpoints	Maps showing the viewpoint locations from which the Proposed Sc
LV-04 – Operational Phase Significantly Affected Viewpoints	significant effects during the operational phase.

on, the construction features, access the Proposed Scheme. The maps also show the Rights of Way. ince Survey (OS) data. Ind, and areas for landscaping, screening and

nce Survey (OS) data.

iction and/or operation.

Scheme has been assessed to give rise to

Scheme has been assessed to give rise to

Mapping explanatory notes

Structure of the HS2 Supplementary Environmental Statement 3 and Additional Provision 4 Environmental Statement

The Supplementary Environmental Statement 3 (SES3) and Additional Provision 4 Environmental Statement (AP4 ES) comprises:

- Non-technical summary (NTS). This provides a summary in non-technical language of the SES₃ (Part 1) and AP₄ ES (Part 2) and of any likely significant environmental effects, both beneficial and adverse, which are new or different to those reported in the High Speed 2 (HS2) Phase One Environmental Statement (ES) submitted to Parliament in November 2013 in support of the hybrid Bill ('the Bill') for Phase One of HS2 (hereafter referred to as 'the main ES') as updated by subsequent SES and AP ES documents;
- Volume 1: Introduction to the SES3 and AP4 ES. This introduces the supplementary environmental information and design changes included within the SES3 and amendments, which have resulted in the need to amend the Bill, within the AP4 ES. It also explains any changes to the scope, methodology, assumptions and limitations required for the environmental assessment;
- Volume 2: CFA reports and Map Books. These describe the supplementary environmental information and design changes included within the SES₃ (Part 1) and amendments within the AP₄ ES (Part 2). Any new or different likely significant environmental effects arising from these changes and amendments in each CFA, compared to those reported in the main ES, as updated by SES and SES2 documents (and SES3 for the AP4 amendments) are reported. The AP1, AP2 and AP3 amendments are also taken into account where relevant. In addition, the main local alternatives that have been considered are described, where relevant;
- Volume 3: Route-wide effects. This reports new or different likely significant route-wide effects arising from the supplementary environmental information and design changes included within the SES3 (Part 1) and amendments within the AP4 ES (Part 2) compared to those reported in the main ES as updated by SES and SES2 (and SES3 for the AP4 amendments). The AP1, AP2 and AP3 amendments are also taken into account where relevant;
- Volume 4: Off-route effects. This reports new or different likely significant off-route effects arising from the supplementary environmental information included within the SES3 and an amendment within the AP4 ES compared to those reported in the main ES as updated by SES and SES₂ (and SES₃ for the AP₄ amendment). The AP₁, AP₂ and AP₃ amendments are also taken into account where relevant;
- Volume 5: Appendices and Map Books. This contains environmental information and associated maps in support of the other volumes of the SES3 and AP4 ES; and
- Glossary of terms and list of abbreviations. This contains any new or different terms and abbreviations used throughout the SES and AP ES reports, compared to those included in the main ES. •

Copyright statements

Copyright statements are presented in the Data dictionary and definitions section at the front of the map book, due to limited space to include this on the individual maps themselves.

Ordnance Survey data

All maps produced as part of the SES3 and AP4 ES contain Ordnance Survey (OS) data. HS2 Ltd use the most up to date mapping available, where possible, supplied by the OS and as such, we cannot be held responsible for any inaccuracies within this data.

As part of our licence conditions, all digital maps carry a watermark.

Chainage

Most of the maps presented as part of the SES3 and AP4 ES have a chainage value shown next to the alignment. Chainage is presented on the maps in black font, in the form of XX+YYY. E.g. 77+000 or 158+500.

Chainage (known as reference chainage) is referenced from Euston Station, which is 0+000, and the value presented is in metres. E.g. 77+000 refers to the point, 77,000m, or 77km, from Euston Station. Chainage values increase in intervals dependant on the map scale. For maps at 1:50,000 scale chainage is shown at 5km intervals. For maps at 1:25,000 scale chainage is shown at 2km intervals. For maps at 1:10,000, 1:5,000 and 1:2,500 scales, chainage is shown at 1km intervals.

Chainage has been included on the maps as a useful tool for comparing different map sets showing the different environmental themes or engineering plans, due to map sets having different scales and therefore showing differing amounts of alignment on the map.

Map sheet layout

Each map in Volume 2 is presented twice, with the main ES map (published November 2013) on the left hand page and the SES3 and AP4 ES map on the right. For the CT-05 and CT-06 map series, the SES3 and AP4 ES map is annotated with different coloured clouds which highlight the areas of change. The coloured text box provides a brief description of the design change and amendment, and gives the SES3 and AP4 ES reference number. Only maps which have been amended as a result of the SES3 and AP4 ES are included within the map books. Other design changes which are within the existing limits of the Bill and do not result in new or different likely significant effects are also shown on the maps, but are not indicated by a cloud. The below table highlights the coloured clouds used, and their description.

Cloud / text box colour	Description	
Blue	Design changes relating to the SES3 (Part 1 of each Volume 2 CFA report).	
Red	Proposed amendments relating to AP4 (Part 2 of each Volume 2 CFA report).	
Grey	Proposed amendments and design changes relating to previous APs and SESs, provided for reference.	

Each Volume 5 map is annotated to describe the change to a receptor or significant effect, and to give the SES3 and AP4 ES reference number. For more detailed information about the SES3 and AP4 ES annotation, refer to the map series legend. Only maps which have been amended as a result of the SES3 and AP4 ES are included within the map book. Changes to receptors or significant effects relating to previous APs and SESs are also provided for reference.

Map orientation

The majority of the maps presented in these map books are presented with the railway alignment running horizontally across the page. The direction of travel to London would be following the alignment to the right hand side of the page, and the West Midlands to the left.

The exception to this, are map series LV-03 and LV-04, which present the alignment running from bottom to top of the page. This is to allow more of the modelled outputs to be shown at the appropriate map scale. In this instance, the direction of travel to London would be to the bottom of the page, and the West Midlands to the top.

Map books

In total there are 35 map books which make up the SES3 and AP4 ES, spread across volumes 2, 4 and 5. A list of the titles is provided below for reference.

Name	Name
Volume 2 Community forum area map book: CFA4 Kilburn (Brent) to Old Oak Common	Volume 2 Community forum area map book: CFA23 Balsall Common an
Volume 2 Community forum area map book: CFA5 Northolt Corridor	Volume 2 Community forum area map book: CFA24 Birmingham Interc
Volume 2 Community forum area map book: CFA6 South Ruislip to Ickenham	Volume 2 Community forum area map book: CFA25 Castle Bromwich a
Volume 2 Community forum area map book: CFA7 Colne Valley	Volume 2 Community forum area map book: CFA26 Washwood Heath t
Volume 2 Community forum area map book: CFA8 The Chalfonts and Amersham	Volume 4 Off-route effects map book
Volume 2 Community forum area map book: CFA9 Central Chilterns	Volume 5 Technical appendices map book: Agriculture, forestry and soil
Volume 2 Community forum area map book: CFA10 Dunsmore, Wendover and Halton	Volume 5 Technical appendices map book: Air quality
Volume 2 Community forum area map book: CFA11 Stoke Mandeville and Aylesbury	Volume 5 Technical appendices map book: Community
Volume 2 Community forum area map book: CFA12 Waddesdon and Quainton	Volume 5 Technical appendices map book: Cultural heritage
Volume 2 Community forum area map book: CFA13 Calvert, Steeple Claydon, Twyford and Chetwode	Volume 5 Technical appendices map book: Ecology
Volume 2 Community forum area map book: CFA14 Newton Purcell to Brackley	Volume 5 Technical appendices map book: Land quality
Volume 2 Community forum area map book: CFA15 Greatworth to Lower Boddington	Volume 5 Technical appendices map book: Landscape and visual
Volume 2 Community forum area map book: CFA16 Ladbroke and Southam	Volume 5 Technical appendices map book: Socio-economics
Volume 2 Community forum area map book: CFA17 Offchurch and Cubbington	Volume 5 Technical appendices map book: Sound, noise and vibration
Volume 2 Community forum area map book: CFA18 Stoneleigh, Kenilworth and Burton Green	Volume 5 Technical appendices map book: Traffic and transport
Volume 2 Community forum area map book: CFA19 Coleshill Junction	Volume 5 Technical appendices map book: Water resources
Volume 2 Community forum area map book: CFA20 Curdworth to Middleton	Volume 5 Technical appendices map book: Cross-topic appendix 1 - Cor
Volume 2 Community forum area map book: CFA22 Whittington to Handsacre	

nd Hampton-in-Arden
change and Chelmsley Wood
and Bromford
to Curzon Street
pils
ommitted developments


Supplementary Environmental Statement 3 and

Additional Provision 4 Environmental Statement

Volume 2 Data dictionary and definitions

October 2015

SES3 and AP4 ES – VOLUME 2



www.gov.uk/hs2

Data dictionary and definitions

Legend features	Definition	Source	Copyrigh
5m contours	A contour line showing points of equal elevation (height) above a reference level, such as mean sea level and therefore gives indication of the topography, showing valleys and hills, and the steepness of slopes. Spaced at intervals of 5m.	High Speed Two (HS2) Ltd	
Balancing pond	The proposed location and extent of balancing ponds for drainage attenuation and infiltration. Outer boundary represents the perimeter.	High Speed Two (HS2) Ltd	
Chainage	Chainage (known as reference chainage) is referenced from Euston Station, which is 0+000, and the value presented is in metres. E.g. 77+000 refers to the point, 77,000m, or 77km, from Euston Station. Chainage values increase in intervals dependant on the map scale. For maps at 1:50,000 scale chainage is shown at 5km intervals. For maps at 1:25,000 scale chainage is shown at 2km intervals. For maps at 1:10,000, 1:5,000 and 1:2,500 scale chainage is shown at 1km intervals.	High Speed Two (HS2) Ltd	
	Chainage has been included on the maps as a useful tool for comparing different map sets showing the different environmental themes or engineering plans, due to map sets having different scales and therefore showing differing amounts of alignment on the map.		
Community forum boundary	The Environmental Statement has been split into 26 sections called Community Forum Areas.	High Speed Two (HS2) Ltd	© Crown Ordnance Publicatio
Construction compounds	See main construction compounds.	High Speed Two (HS2) Ltd	
Construction traffic route	Public highways which may be used for HGV construction traffic.	High Speed Two (HS2) Ltd	
County boundary	County boundaries from Ordnance Survey boundary mapping.	Ordnance Survey	© Crown Ordnance Publicatio
Depot, station, headhouse or portal building	Extends to cover operational footprint of each depot and station and the footprint of each tunnel vent shaft and headhouse at surface level. Excludes any ancillary buildings associated with these structures.	High Speed Two (HS2) Ltd	
District/Borough boundary	Ordnance Survey local authority boundary mapping.	Ordnance Survey	© Crown Ordnance Publicatio
Ditches – new	The proposed location and extent of drainage ditches.	High Speed Two (HS2) Ltd	
Ecological mitigation pond	Ponds whose primary function is to provide ecological mitigation. This could be a standalone pond or part of a wider wetland habitat creation plan.	High Speed Two (HS2) Ltd	
Electricity substation	Includes all auto-transformers and feeder stations.	High Speed Two (HS2) Ltd	
Engineering earthworks	Engineering (structural) earthworks which include railway slopes and crossings (roads etc.).	High Speed Two (HS2) Ltd	
Engineering earthworks: Cutting	Cuttings created in the construction of the railway and associated works such as highways.	High Speed Two (HS2) Ltd	
Engineering earthworks: Embankment	Embankments created in the construction of the railway and	High Speed Two (HS2) Ltd	

ight

wn copyright. Reproduced by permission of nce Survey Licence Number 100049190. Year of ation 2015.

wn copyright. Reproduced by permission of nce Survey Licence Number 100049190. Year of ation 2015.

wn copyright. Reproduced by permission of nce Survey Licence Number 100049190. Year of ation 2015.

Legend features	Definition	Source	Copyrigh
	associated works such as highways.		
Existing public right of way (PRoW)	See Public Rights of Way.	See Public Rights of Way.	See Publi
Existing watercourse	See Watercourse.	See Watercourse.	See Wate
	A dataset showing large areas of trees that are likely to have an		
Existing woodland and tree belts	impact on whether the scheme is visible during construction and	High Speed Two (HS2) Ltd	
	vegetation. It was used in the ZTV as part of the base models.		
Grassed areas	Any other area grassed not included in landscaped earthworks or	High Speed Two (HS2) Ltd	
	ecological habitat.		
	Soft landscape design that can include any seeded areas for the		
Grassland habitat creation	purpose of creating grassland except for the engineering	High Speed Two (HS2) Ltd	
	earthworks.		
	Ecological mitigation to provide new hedgerow planting,		
Hedgerow habitat creation	connectivity enhancements to existing areas and areas for	High Speed Two (HS2) Ltd	
neagerow habitat creation	ecological management. This level does not include screening		
	planting for visual mitigation purposes.		
HS2 Access road	Access road to HS2 infrastructure such as electricity substations,	High Speed Two (HS2) Ltd	
11527 (2205) 1044	balancing ponds and maintenance access points to the railway.		
	Provision of land to attenuate or infiltrate overland flows at or		
	beyond the HS2 railway boundaries; for example, where existing		
Land drainage area	land drainage systems are altered by the HS2 works, where the	High Speed Two (HS2) Ltd	
	existing landform is reshaped by landscape earthworks or where	· ···g····p····· · ··· · (·····) = ···	
	surface water from third party land is intercepted by the HS2		
	perimeter drainage system.		
	Boundary defining the maximum possible extent of construction		
	works required to build HS ₂ as far as the current level of design		
Land potentially required during construction	allows. This only covers surface works and includes all tunnel	High Speed Two (HS2) Ltd	
	portals, vent shafts and headhouses, but does not apply to wholly		
	tunnelled sections or to air rights. It also encompasses associated		
	highway, access, drainage and utility works.		
Landscape earthworks	Landscape earthworks to provide permanent landscape, visual or acoustic mitigation.	High Speed Two (HS2) Ltd	
Landscape mitigation planting (scrub / woodland)	Screening planting, using woodland, for visual mitigation and	High Speed Two (HS2) Ltd	
	Iandscape integration purposes.Main Construction Compounds in which main contractors offices		
Main construction compound	and welfare facilities will be located.	High Speed Two (HS2) Ltd	
	Represents all new major utility installations (included in the		
	hybrid Bill) and also modifications to existing utilities required to		
Main utility works	construct the scheme. Includes water, electricity,	High Speed Two (HS2) Ltd	
	telecommunications and gas.		
New, diverted or realigned PRoW	New, realigned or diverted Public Rights of Way (PRoW).	High Speed Two (HS2) Ltd	
New, diverted of realigned r Kow	Denotes fence-style barriers provided as part of the noise		
	mitigation measures. Note that other noise barriers have also		
Noise fence barrier	been included in the form of landscaping and engineering	High Speed Two (HS2) Ltd	
Noise rence barrier	cuttings - see the SV map series for more detail on noise		
	mitigation.		
	Cuttings created in the construction of landscape features and		
Non engineering earthworks: Cutting	mitigation measures.	High Speed Two (HS2) Ltd	
<u> </u>	Embankments created in the construction of landscape features		
Non engineering earthworks: Embankment		High Speed Two (HS2) Ltd	

	L	•	÷
J	I	I	L

Iblic Rights of Way. atercourse.

Legend features	Definition	Source	Copyrigh
Photomontage location	Shows the locations from which verifiable photomontages have been produced. The locations are based on a fully surveyed point.	High Speed Two (HS2) Ltd	
Proposed tree planting	A dataset showing proposed planting that may have an impact on whether the scheme is visible during construction and operation. It was used in the operation year 15 ZTV.	High Speed Two (HS2) Ltd	
Public realm/Replacement community facility	Public realm: Specifically provided to show areas to be used for public realm. This layer is mainly associated with station sites and is to be used to indicate general areas for designed soft and hard landscaping. Replacement community facility: Area of land for the provision of a permanent replacement community facility, such as a playground, community centre or activity centre.	High Speed Two (HS2) Ltd	
Public rights of way are highways which can be used for the following purposes: - Footpaths - pedestrians only - Bridleways - pedestrians, cyclists and equestrians - Restricted byways - as bridleways plus non-motorised vehicle - Byways open to all traffic. Definitive Map data supplied by surveying authorities (i.e. cou councils, London Boroughs and metropolitan borough council the West Midlands).		Buckinghamshire County Council Birmingham City Council Coventry City Council City of Westminster Hertfordshire County Council London Borough of Brent London Borough of Camden London Borough of Ealing London Borough of Hammersmith & Fulham London Borough of Hillingdon Northamptonshire County Council Oxfordshire County Council Royal Borough of Kensington & Chelsea Solihull Metropolitan Borough Council Staffordshire County Council Warwickshire County Council	© Crown Ordnance Publicatio This map the perm Controlle Copyrigh proceedin No. 1000 County C © Copyrin
Rail alignment	alignment Longitudinal geometry of the tracks consisting of a series of straights and curves.		
Rail alignment formation The space required to accommodate the railway infrastructure which typically includes the tracks, overhead line equipment, drainage, lineside access paths and cable routes for electrificatio and communication systems.		High Speed Two (HS2) Ltd	
Replacement floodplain storage	Provision of storage to replace floodplain occupied by the Proposed Scheme. Equivalent storage is provided for events up to the 1 in 100 (1%) annual probability event with an allowance for climate change.	High Speed Two (HS2) Ltd	
Returned to suitable development use	Post construction land will be reinstated to enable potential future development.	High Speed Two (HS2) Ltd	
Route in tunnel Route on surface	Represents the proposed route of HS2, split into route on surface and tunnelled sections.	High Speed Two (HS2) Ltd	
Satellite construction compound	Represents satellite construction compounds which serve local works for major construction elements within a main contract.	High Speed Two (HS2) Ltd	
Significantly affected viewpoint	This dataset shows the locations of the visual receptors from which the schemes visual impact has been assessed and shows whether or not the impact is significant or non-significant during	High Speed Two (HS2) Ltd	

1	ł	I	1	t
,	-		1	

wn copyright. Reproduced by permission of nce Survey Licence Number 100049190. Year of ation 2015.

hap is based upon Ordnance Survey material with rmission of Ordnance Survey on behalf of the oller of Her Majesty's Stationary Office © Crown ight. Unauthorised reproduction infringes Crown ight and may lead to prosecution or civil edings. Buckinghamshire County Council Licence 10021529, 2012. Copyright Buckinghamshire y Council.

yright Coventry City Council

hamptonshire County Council

Legend features	Definition	Source	Copyrigh
	construction and operation.		
Stopped-up PRoW	Public rights of way that will be closed due to construction of the scheme.	High Speed Two (HS2) Ltd	
Sustainable placement	Sustainable placement: the on-site placement for disposal of surplus excavated material to avoid causing environmental effects (e.g. transport) that would otherwise be associated with the off-site disposal of that material. "On-site" in this context means within the land required for the purposes of the Proposed Scheme and "off-site" means external land (or landfill site) which is not specifically required for the purposes of the Proposed Scheme.	High Speed Two (HS2) Ltd	
Temporary highway diversion / realignment	Indicative temporary highway diversion layouts during the construction phase.	High Speed Two (HS2) Ltd	
Temporary material stockpile	Represents temporary stockpiling of topsoil, subsoil and other excavated materials to be used for reinstatement purposes, and also stockpile areas for managing movement of excavated materials during construction.	High Speed Two (HS2) Ltd	
Temporary PRoW diversion / realignment	Indicative temporary diversions to public rights of way as a result of construction of the scheme. These will vary depending on construction phase and local conditions.	High Speed Two (HS2) Ltd	
Temporary replacement community facility	Area of land for the provision of a temporary replacement community facility, such as a playground, community centre or activity centre, whilst construction works are in progress.	High Speed Two (HS2) Ltd	
Tunnel portal	The footprint of a tunnel portal.	High Speed Two (HS2) Ltd	
Tunnels external extent	The external excavated extent of each tunnel bore.	High Speed Two (HS2) Ltd	
		Ordnance Survey	© Crown Ordnance Publicatio
Watercourse	The Detailed River Network (DRN) is the only large-scale, accurate and fully attributed digital river centreline covering England and Wales.	Environment Agency	© Enviro 2015. All
Watercourse diversion	Includes rivers, streams, ditches and other open channels, diversions to these, together with any new culverts required.	High Speed Two (HS2) Ltd	
Wetland habitat creation	Ecological mitigation area to provide new wetland habitat creation, enhancements to existing areas and areas for ecological management. This level does not include screening planting for visual mitigation purposes.	High Speed Two (HS2) Ltd	
Woodland habitat creation	Ecological mitigation area to provide new woodland planting, connectivity enhancements to existing areas and areas for ecological management. This level does not include screening planting for visual mitigation purposes.	High Speed Two (HS2) Ltd	

٦	r	n	1	Г
1				-
-				

wn copyright. Reproduced by permission of ince Survey Licence Number 100049190. Year of ation 2015.

ironment Agency copyright and/or database right All rights reserved. This page is left intentionally blank


Supplementary Environmental Statement 3 and

Additional Provision 4 Environmental Statement

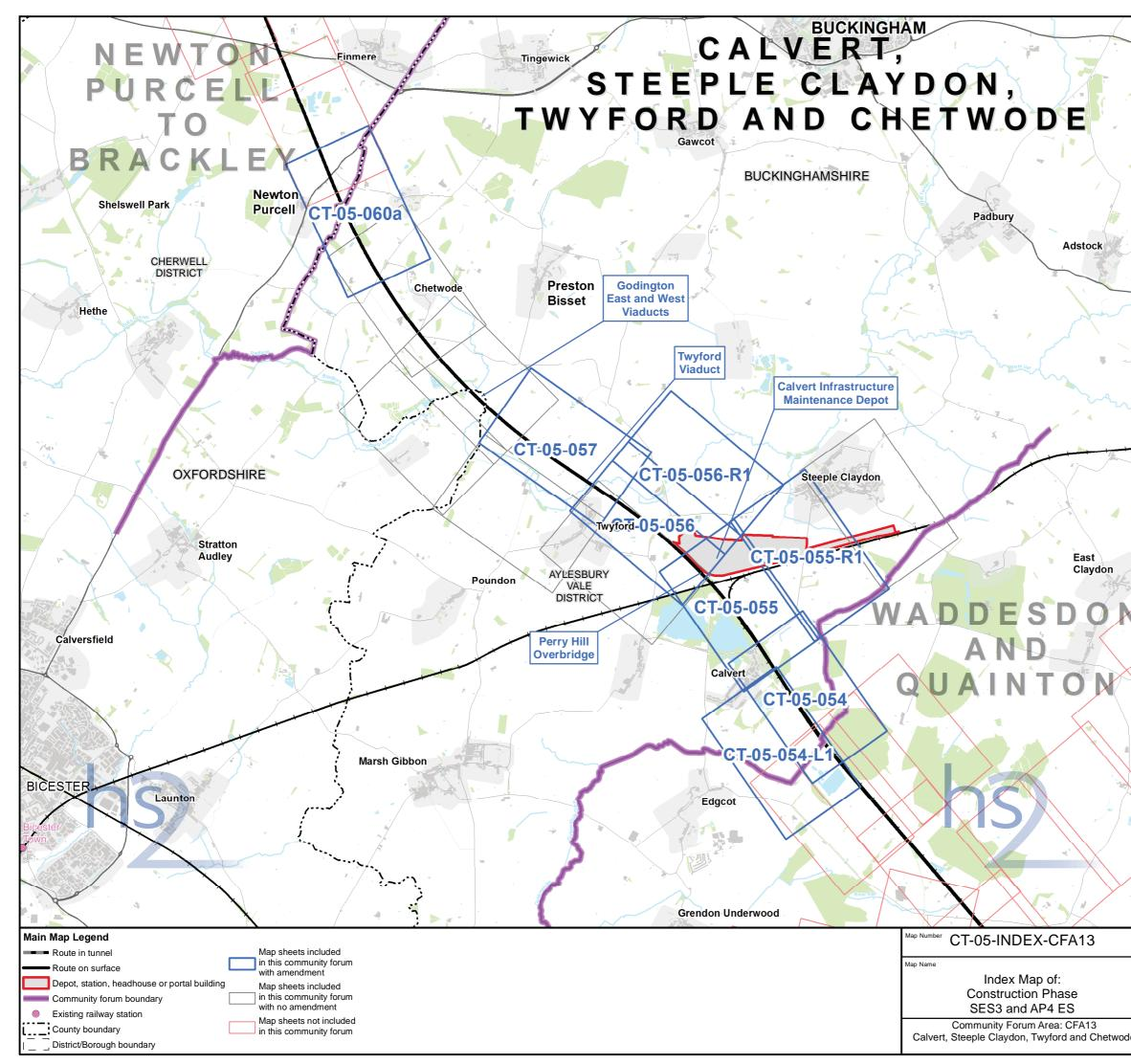
Volume 2 CT-05 - Construction Phase CT-06 - Proposed Scheme

October 2015

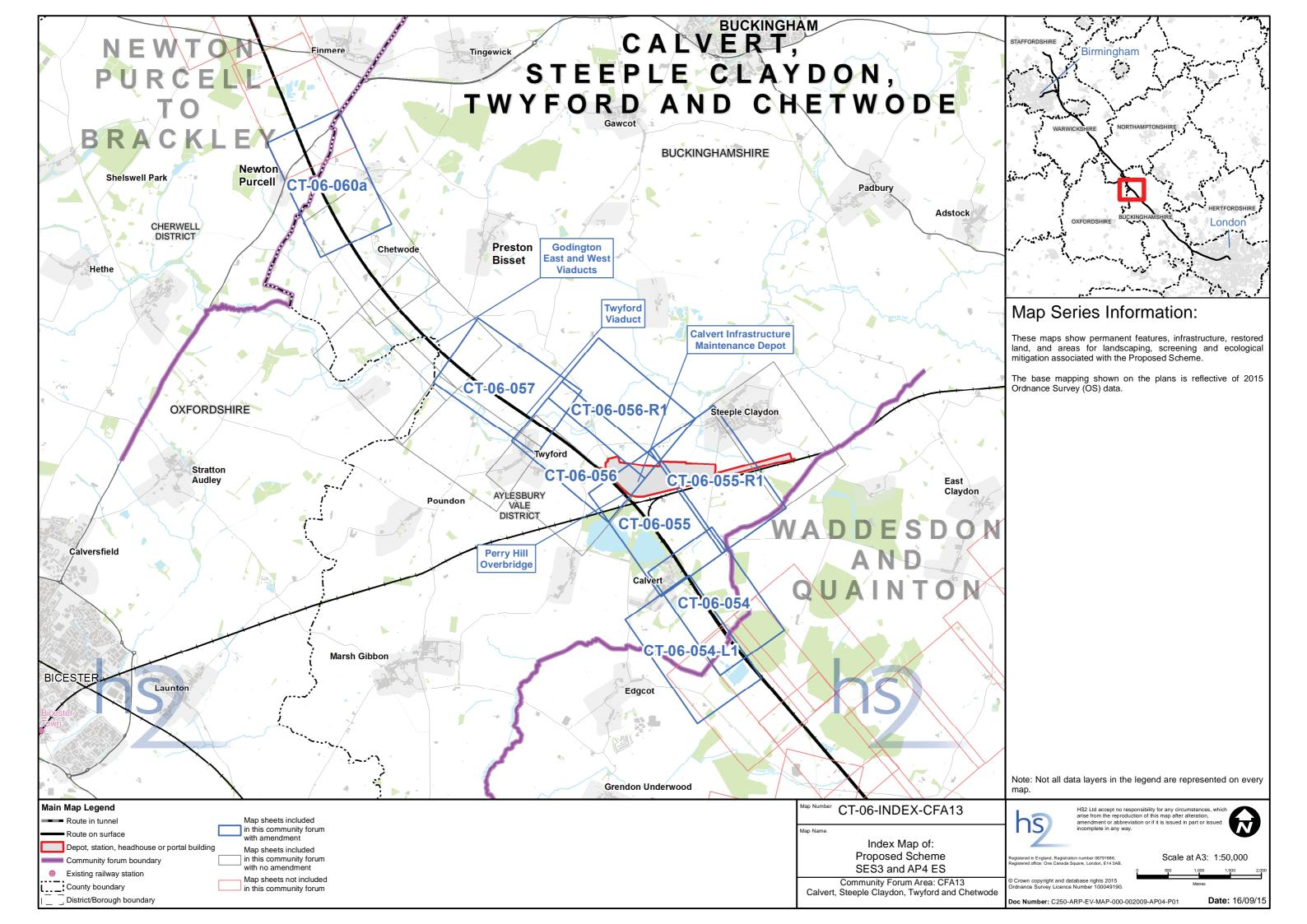
SES3 and AP4 ES – VOLUME 2

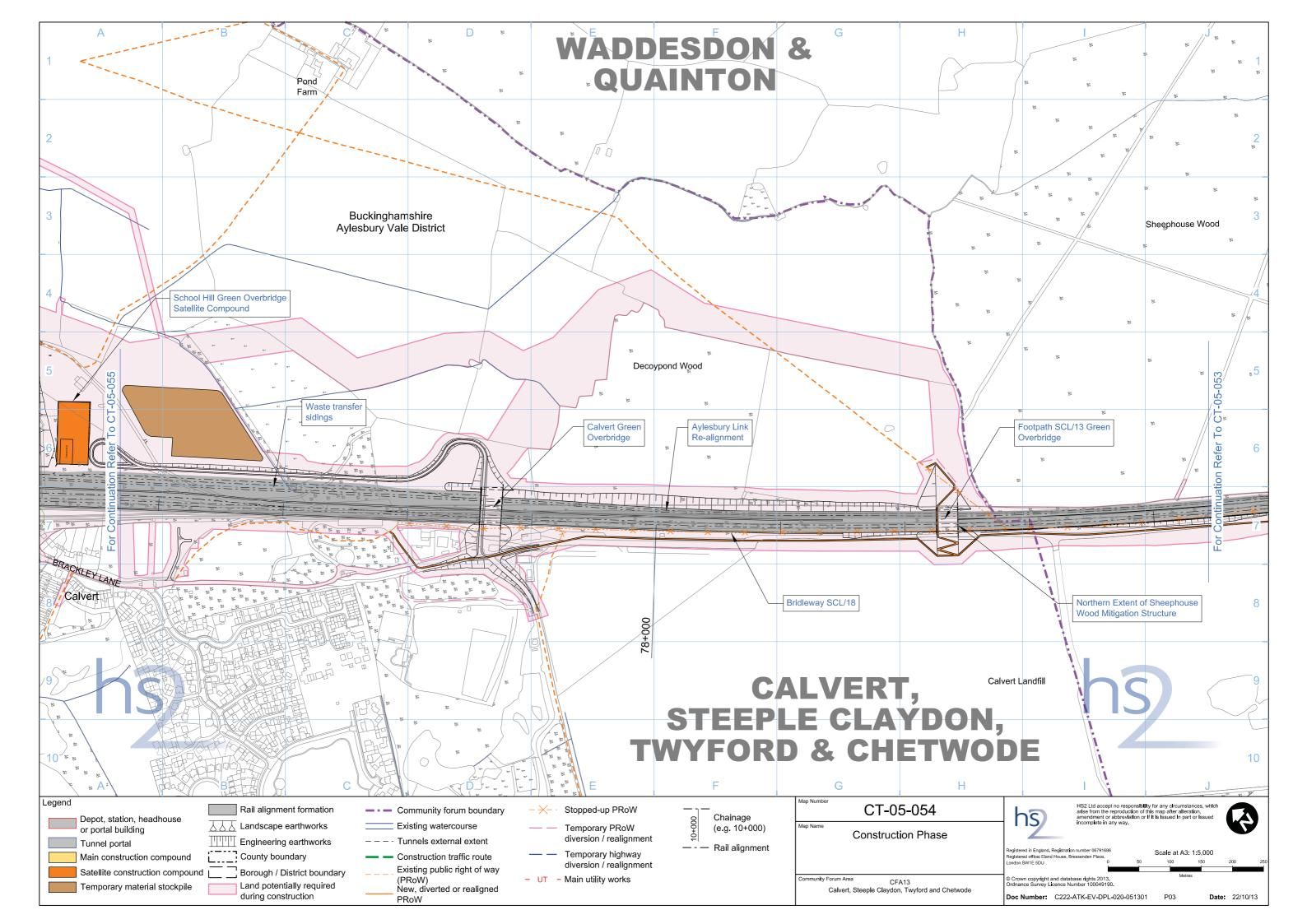


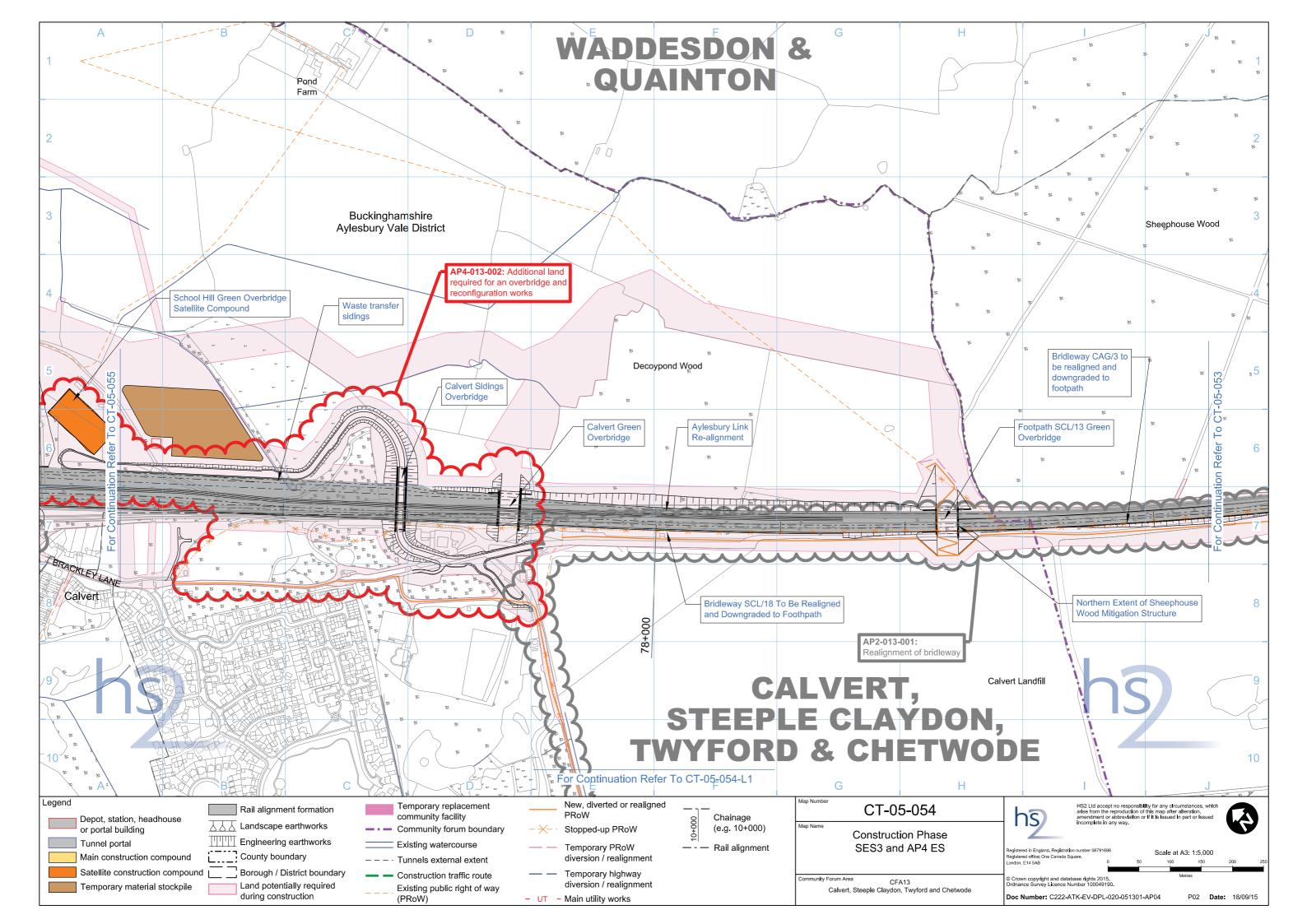
www.gov.uk/hs2

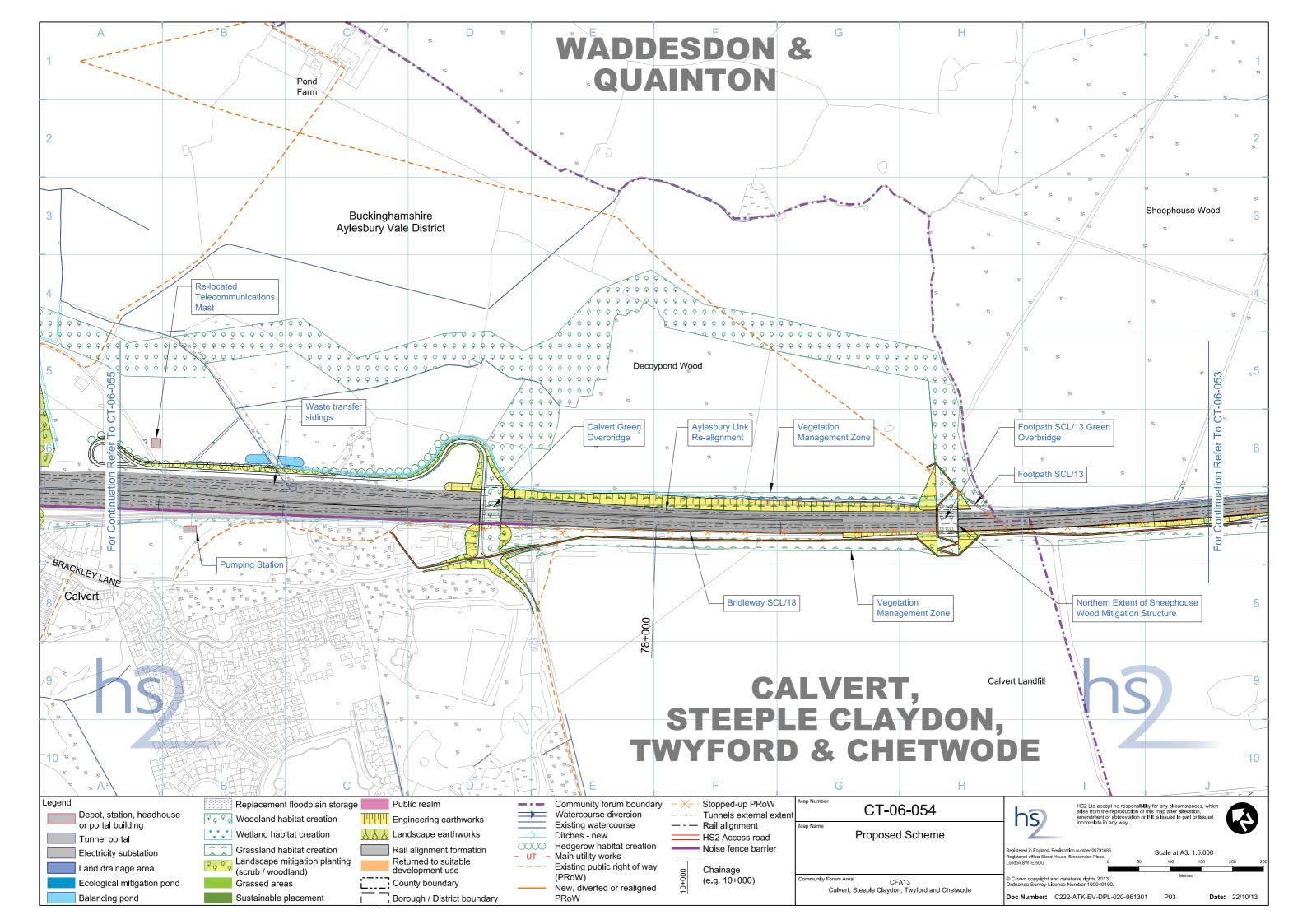


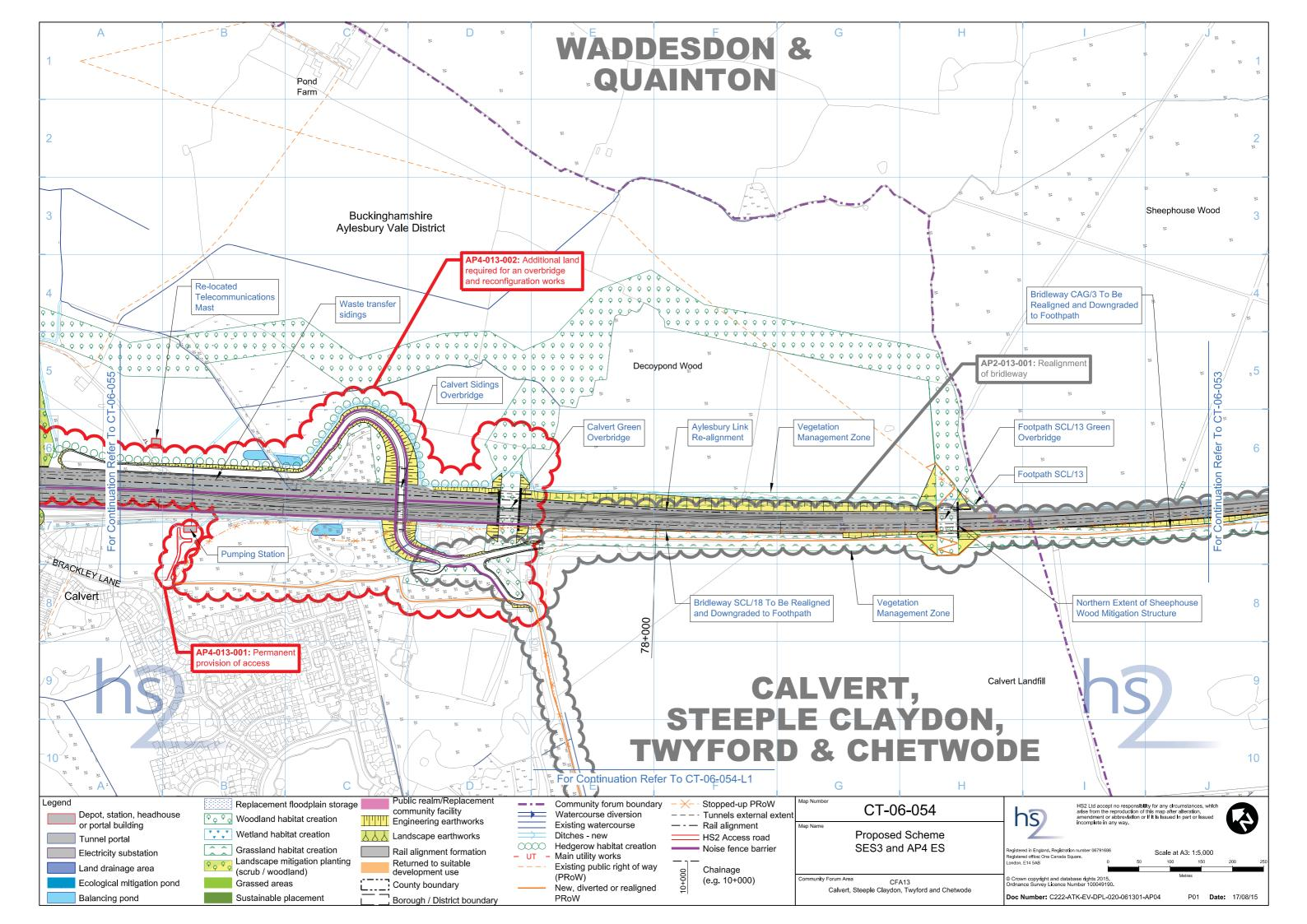
Additional and the set of the set o		
Image: set of the set of		
And the set of the set o	1	
<complex-block> Image: Contract of the second sec</complex-block>		Birmingnam
<complex-block> Image: Contract of the second sec</complex-block>		Contraction of the second of the second of the
<complex-block> Image: Contract of the second sec</complex-block>		
<complex-block> Image: Contract of the second sec</complex-block>		and the second second
<complex-block> Image: Contract of the second sec</complex-block>		NOTHANDTONSHIDE
Additional and the set of the set o		WARWICKSHIRE
Additional and the set of the set o		the A second to be
Additional and the set of the set o	4	in the property of the second
Additional and the set of the set o		
Additional and the set of the set o	1	
Additional and the set of the set o		BUCKINGHAMSHIRE
These plans show the land potentially required construction, the construction features, access requirements for public access using Public Rights of War The base mapping shown on the plans is reflective to Ordnance Survey (OS) data. The base mapping shown on the plans is reflective to Ordnance Survey (OS) data. Note: Not all data layers in the legend are represented or map. HSL Ld accepts in the legend are represented or map. HSL Ld accepts in the legend are represented or map. Scale at A3: 1:50, Representation of the map after afteration. Coven copyright and database rights 2015 Ordnance Survey Licence Number 1000049100. Coven copyright and database rights 2015 Ordnance Survey Licence Number 1000049100.		OXFORDSHIRE COMMONNANCIAL
These plans show the land potentially required construction, the construction features, access requirements for public access using Public Rights of War The base mapping shown on the plans is reflective to Ordnance Survey (OS) data. The base mapping shown on the plans is reflective to Ordnance Survey (OS) data. Note: Not all data layers in the legend are represented or map. HSL Ld accepts in the legend are represented or map. HSL Ld accepts in the legend are represented or map. Scale at A3: 1:50, Representation of the map after afteration. Coven copyright and database rights 2015 Ordnance Survey Licence Number 1000049100. Coven copyright and database rights 2015 Ordnance Survey Licence Number 1000049100.		And the second second second
These plans show the land potentially required construction, the construction features, access requirements for public access using Public Rights of War The base mapping shown on the plans is reflective to Ordnance Survey (OS) data. The base mapping shown on the plans is reflective to Ordnance Survey (OS) data. Note: Not all data layers in the legend are represented or map. HSL Ld accepts in the legend are represented or map. HSL Ld accepts in the legend are represented or map. Scale at A3: 1:50, Representation of the map after afteration. Coven copyright and database rights 2015 Ordnance Survey Licence Number 1000049100. Coven copyright and database rights 2015 Ordnance Survey Licence Number 1000049100.		Marian Stranger
These plans show the land potentially required construction, the construction features, access requirements for public access using Public Rights of War The base mapping shown on the plans is reflective to Ordnance Survey (OS) data. The base mapping shown on the plans is reflective to Ordnance Survey (OS) data. Note: Not all data layers in the legend are represented or map. HSL Ld accepts in the legend are represented or map. HSL Ld accepts in the legend are represented or map. Scale at A3: 1:50, Representation of the map after afteration. Coven copyright and database rights 2015 Ordnance Survey Licence Number 1000049100. Coven copyright and database rights 2015 Ordnance Survey Licence Number 1000049100.	Ĩ	and the second s
These plans show the land potentially required construction, the construction features, access requirements for public access using Public Rights of War The base mapping shown on the plans is reflective to Ordnance Survey (OS) data. The base mapping shown on the plans is reflective to Ordnance Survey (OS) data. Note: Not all data layers in the legend are represented or map. HSL Ld accepts in the legend are represented or map. HSL Ld accepts in the legend are represented or map. Scale at A3: 1:50, Representation of the map after afteration. Coven copyright and database rights 2015 Ordnance Survey Licence Number 1000049100. Coven copyright and database rights 2015 Ordnance Survey Licence Number 1000049100.		for and the second
These plans show the land potentially required construction, the construction features, access requirements for public access using Public Rights of War The base mapping shown on the plans is reflective to Ordnance Survey (OS) data. The base mapping shown on the plans is reflective to Ordnance Survey (OS) data. Note: Not all data layers in the legend are represented or map. HSL Ld accepts in the legend are represented or map. HSL Ld accepts in the legend are represented or map. Scale at A3: 1:50, Representation of the map after afteration. Coven copyright and database rights 2015 Ordnance Survey Licence Number 1000049100. Coven copyright and database rights 2015 Ordnance Survey Licence Number 1000049100.		Man Sarias Information:
construction, the construction features, access requirements for public access using Public Rights of War The base mapping shown on the plans is reflective to Ordnance Survey (OS) data. The base mapping shown on the plans is reflective to Ordnance Survey (OS) data. Note: Not all data layers in the legend are represented or map. HS2 Ltd accept no responsibility for any circumstances, white some the reproduction of it is issued in part or issued complete in any way. Regretered RE-regreted Regretation number 0071686. Coron copyright and database rights 2015 Ordnance Survey Licence Number 100049100.	N.	Map Series mormation.
Infrastructure associated with construction of the Pr Scheme. The plans also show the construction arrangements for public access using Public Rights of Wa The base mapping shown on the plans is reflective of Ordnance Survey (OS) data. Note: Not all data layers in the legend are represented or map. Market Note: Not all data layers in the legend are represented or map. Market Note: Not all data layers in the legend are represented or map. Market Note: Not all data layers in the legend are represented or map. Market Note: Not all data layers in the legend are represented or map. Market Note: Note: Note all data layers in the legend are represented or map. Market Note: Note: Note all data layers in the legend are represented or map. Market Note: Note		These plans show the land potentially required during
Scheme. The plans also show the construction arrangements for public access using Public Rights of War. The base mapping shown on the plans is reflective of Ordnance Survey (OS) data.		construction, the construction features, access requirements and
The base mapping shown on the plans is reflective of Ordnance Survey (OS) data. Intervention of the plane is seen of the plane is reflective of the plane is reflectis reflective of the plane is refle		Scheme. The plans also show the construction phase
Ordnance Survey (OS) data. Note: Not all data layers in the legend are represented or map. Image: Survey Licence Number 100049160. Scale at A3: 1:50, Registered in England. Registration number 00791686. Crown copyright and database rights 2015 Ordnance Survey Licence Number 100049160.	-	arrangements for public access using Public Rights of Way.
Note: Not all data layers in the legend are represented of rap. Note: Not all data layers in the legend are represented of rap. State of the reproduction of it is issued in part or issued. State of the reproduction of it is issued in part or issued. Represent in the reproduction of it is issued in part or issued. State of the reproduction of it is issued in part or issued. State of the reproduction of it is issued in part or issued. State of the reproduction of it is issued in part or issued. State of the reproduction member of PIPARE issued. State of the reproduction of the reprodu		The base mapping shown on the plans is reflective of 2015
map. HS2 Ltd accept no responsibility for any circumstances, which arise from the reproduction of this map after alteration, amendment or abbreviation or if it is issued in part or issued incomplete in any way. Registered in England. Registration number 06791686. Registered office: One Canada Square, London, E14 SAB. © Crown copyright and database rights 2015 Ordnance Survey Licence Number 100049190.		Ordnance Survey (OS) data.
map. HS2 Ltd accept no responsibility for any circumstances, which arise from the reproduction of this map after alteration, amendment or abbreviation or if it is issued in part or issued incomplete in any way. Registered in England. Registration number 06791686. Registered office: One Canada Square, London, E14 SAB. © Crown copyright and database rights 2015 Ordnance Survey Licence Number 100049190.		
map. HS2 Ltd accept no responsibility for any circumstances, which arise from the reproduction of this map after alteration, amendment or abbreviation or if it is issued in part or issued incomplete in any way. Registered in England. Registration number 06791686. Registered office: One Canada Square, London, E14 SAB. © Crown copyright and database rights 2015 Ordnance Survey Licence Number 100049190.		
map. HS2 Ltd accept no responsibility for any circumstances, which arise from the reproduction of this map after alteration, amendment or abbreviation or if it is issued in part or issued incomplete in any way. Registered in England. Registration number 06791686. Registered office: One Canada Square, London, E14 SAB. © Crown copyright and database rights 2015 Ordnance Survey Licence Number 100049190.		
map. HS2 Ltd accept no responsibility for any circumstances, which arise from the reproduction of this map after alteration, amendment or abbreviation or if it is issued in part or issued incomplete in any way. Registered in England. Registration number 06791686. Registered office: One Canada Square, London, E14 SAB. © Crown copyright and database rights 2015 Ordnance Survey Licence Number 100049190.		
map. HS2 Ltd accept no responsibility for any circumstances, which arise from the reproduction of this map after alteration, amendment or abbreviation or if it is issued in part or issued incomplete in any way. Registered in England. Registration number 06791686. Registered office: One Canada Square, London, E14 SAB. © Crown copyright and database rights 2015 Ordnance Survey Licence Number 100049190.	\geq	
map. HS2 Ltd accept no responsibility for any circumstances, which arise from the reproduction of this map after alteration, amendment or abbreviation or if it is issued in part or issued incomplete in any way. Registered in England. Registration number 06791686. Registered office: One Canada Square, London, E14 SAB. © Crown copyright and database rights 2015 Ordnance Survey Licence Number 100049190.		
map. HS2 Ltd accept no responsibility for any circumstances, which arise from the reproduction of this map after alteration, amendment or abbreviation or if it is issued in part or issued incomplete in any way. Registered in England. Registration number 06791686. Registered office: One Canada Square, London, E14 SAB. © Crown copyright and database rights 2015 Ordnance Survey Licence Number 100049190.		
map. HS2 Ltd accept no responsibility for any circumstances, which arise from the reproduction of this map after alteration, amendment or abbreviation or if it is issued in part or issued incomplete in any way. Registered in England. Registration number 06791686. Registered office: One Canada Square, London, E14 SAB. © Crown copyright and database rights 2015 Ordnance Survey Licence Number 100049190.		
map. HS2 Ltd accept no responsibility for any circumstances, which arise from the reproduction of this map after alteration, amendment or abbreviation or if it is issued in part or issued incomplete in any way. Registered in England. Registration number 06791686. Registered office: One Canada Square, London, E14 SAB. © Crown copyright and database rights 2015 Ordnance Survey Licence Number 100049190.		
map. HS2 Ltd accept no responsibility for any circumstances, which arise from the reproduction of this map after alteration, amendment or abbreviation or if it is issued in part or issued incomplete in any way. Registered in England. Registration number 06791686. Registered office: One Canada Square, London, E14 SAB. © Crown copyright and database rights 2015 Ordnance Survey Licence Number 100049190.		
map. HS2 Ltd accept no responsibility for any circumstances, which arise from the reproduction of this map after alteration, amendment or abbreviation or if it is issued in part or issued incomplete in any way. Registered in England. Registration number 06791686. Registered office: One Canada Square, London, E14 SAB. © Crown copyright and database rights 2015 Ordnance Survey Licence Number 100049190.	\sum	
map. HS2 Ltd accept no responsibility for any circumstances, which arise from the reproduction of this map after alteration, amendment or abbreviation or if it is issued in part or issued incomplete in any way. Registered in England. Registration number 06791686. Registered office: One Canada Square, London, E14 SAB. © Crown copyright and database rights 2015 Ordnance Survey Licence Number 100049190.		
map. HS2 Ltd accept no responsibility for any circumstances, which arise from the reproduction of this map after alteration, amendment or abbreviation or if it is issued in part or issued incomplete in any way. Registered in England. Registration number 06791686. Registered office: One Canada Square, London, E14 SAB. © Crown copyright and database rights 2015 Ordnance Survey Licence Number 100049190.		
map. HS2 Ltd accept no responsibility for any circumstances, which arise from the reproduction of this map after alteration, amendment or abbreviation or if it is issued in part or issued incomplete in any way. Registered in England. Registration number 06791686. Registered office: One Canada Square, London, E14 SAB. © Crown copyright and database rights 2015 Ordnance Survey Licence Number 100049190.		
map. HS2 Ltd accept no responsibility for any circumstances, which arise from the reproduction of this map after alteration, amendment or abbreviation or if it is issued in part or issued incomplete in any way. Registered in England. Registration number 06791686. Registered office: One Canada Square, London, E14 SAB. © Crown copyright and database rights 2015 Ordnance Survey Licence Number 100049190.		
map. HS2 Ltd accept no responsibility for any circumstances, which arise from the reproduction of this map after alteration, amendment or abbreviation or if it is issued in part or issued incomplete in any way. Registered in England. Registration number 06791686. Registered office: One Canada Square, London, E14 SAB. © Crown copyright and database rights 2015 Ordnance Survey Licence Number 100049190.		
map. HS2 Ltd accept no responsibility for any circumstances, which arise from the reproduction of this map after alteration, amendment or abbreviation or if it is issued in part or issued incomplete in any way. Registered in England. Registration number 06791686. Registered office: One Canada Square, London, E14 SAB. © Crown copyright and database rights 2015 Ordnance Survey Licence Number 100049190.	\mathcal{A}	
map. HS2 Ltd accept no responsibility for any circumstances, which arise from the reproduction of this map after alteration, amendment or abbreviation or if it is issued in part or issued incomplete in any way. Registered in England. Registration number 06791686. Registered office: One Canada Square, London, E14 SAB. © Crown copyright and database rights 2015 Ordnance Survey Licence Number 100049190.	X	
map. HS2 Ltd accept no responsibility for any circumstances, which arise from the reproduction of this map after alteration, amendment or abbreviation or if it is issued in part or issued incomplete in any way. Registered in England. Registration number 06791686. Registered office: One Canada Square, London, E14 SAB. © Crown copyright and database rights 2015 Ordnance Survey Licence Number 100049190.		
map. HS2 Ltd accept no responsibility for any circumstances, which arise from the reproduction of this map after alteration, amendment or abbreviation or if it is issued in part or issued incomplete in any way. Registered in England. Registration number 06791686. Registered office: One Canada Square, London, E14 SAB. © Crown copyright and database rights 2015 Ordnance Survey Licence Number 100049190.		
map. HS2 Ltd accept no responsibility for any circumstances, which arise from the reproduction of this map after alteration, amendment or abbreviation or if it is issued in part or issued incomplete in any way. Registered in England. Registration number 06791686. Registered office: One Canada Square, London, E14 SAB. © Crown copyright and database rights 2015 Ordnance Survey Licence Number 100049190.		
map. HS2 Ltd accept no responsibility for any circumstances, which arise from the reproduction of this map after alteration, amendment or abbreviation or if it is issued in part or issued incomplete in any way. Registered in England. Registration number 06791686. Registered office: One Canada Square, London, E14 SAB. © Crown copyright and database rights 2015 Ordnance Survey Licence Number 100049190.		
map. HS2 Ltd accept no responsibility for any circumstances, which arise from the reproduction of this map after alteration, amendment or abbreviation or if it is issued in part or issued incomplete in any way. Registered in England. Registration number 06791686. Registered office: One Canada Square, London, E14 SAB. © Crown copyright and database rights 2015 Ordnance Survey Licence Number 100049190.		
HS2 Ltd accept no responsibility for any circumstances, which arise from the reproduction of this map after alteration, amendment or abbreviation or if it is issued in part or issued incomplete in any way. Registered in England. Registration number 08791686. Registered office: One Canada Square, London, E14 SAB. © Crown copyright and database rights 2015 Ordnance Survey Licence Number 100049190.		Note: Not all data layers in the legend are represented on every map.
arise from the reproduction of this map after alteration, amendment or abbreviation or if it is issued in part or issued incomplete in any way. Registered in England. Registration number 06791686. Registered office: One Canada Square, London, E14 SAB. © Crown copyright and database rights 2015 Ordnance Survey Licence Number 100049190.		
e e incomplete in any way.		arise from the reproduction of this map after alteration,
Registered office: One Canada Square, London, E14 SAB. © Crown copyright and database rights 2015 Ordnance Survey Licence Number 100049190. Centered Structure Stru		
Registered office: One Canada Square, London, E14 SAB. © Crown copyright and database rights 2015 Ordnance Survey Licence Number 100049190. Centered Structure Stru		
© Crown copyright and database rights 2015 Ordnance Survey Licence Number 100049190.		Registered office: One Canada Square, London, E14 5AB.
e		© Crown copyright and database rights 2015
	е	Ordnance Survey Licence Number 100049190. Doc Number: C250-ARP-EV-MAP-000-002033-AP04-P01 Date: 15/09/15



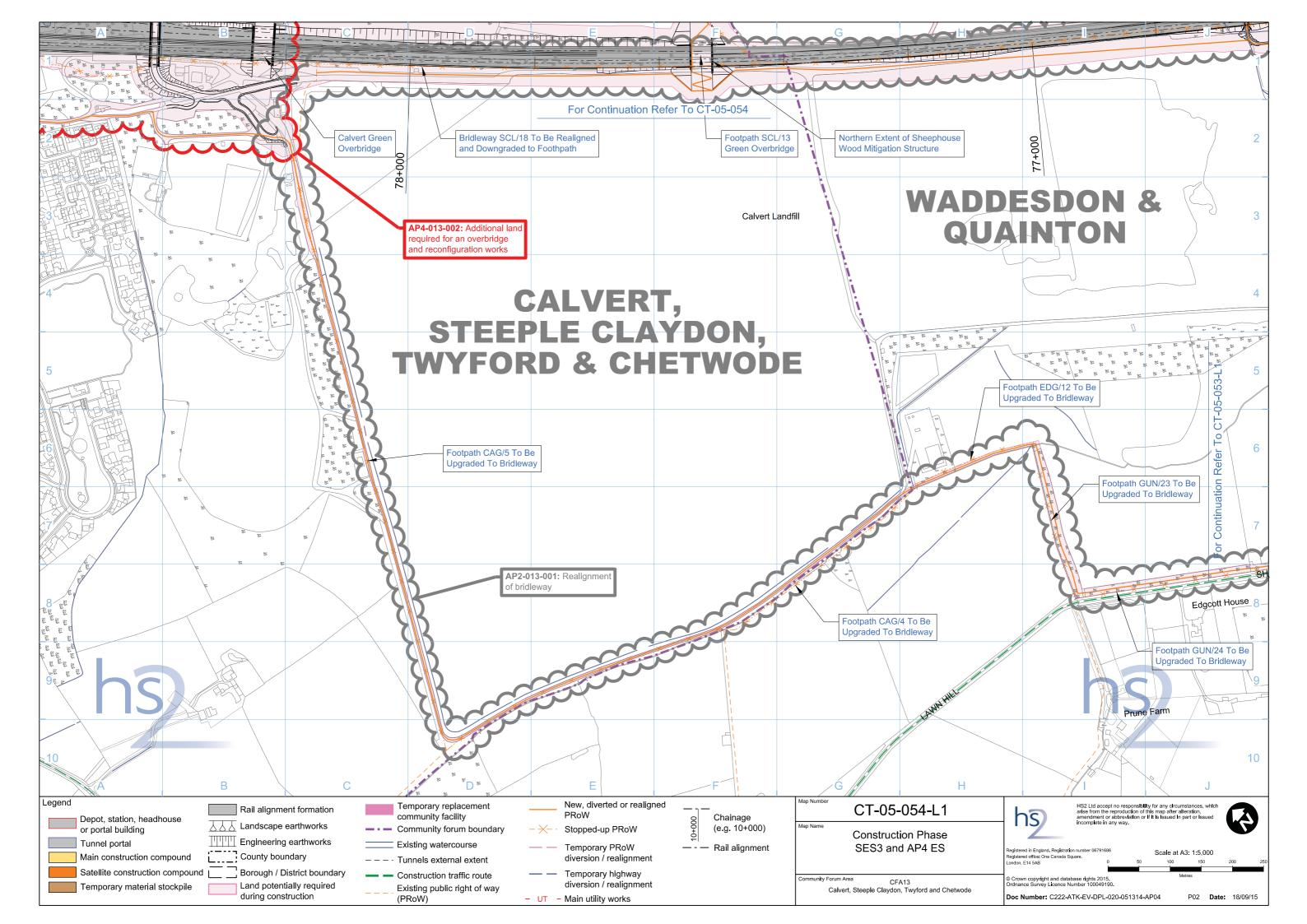




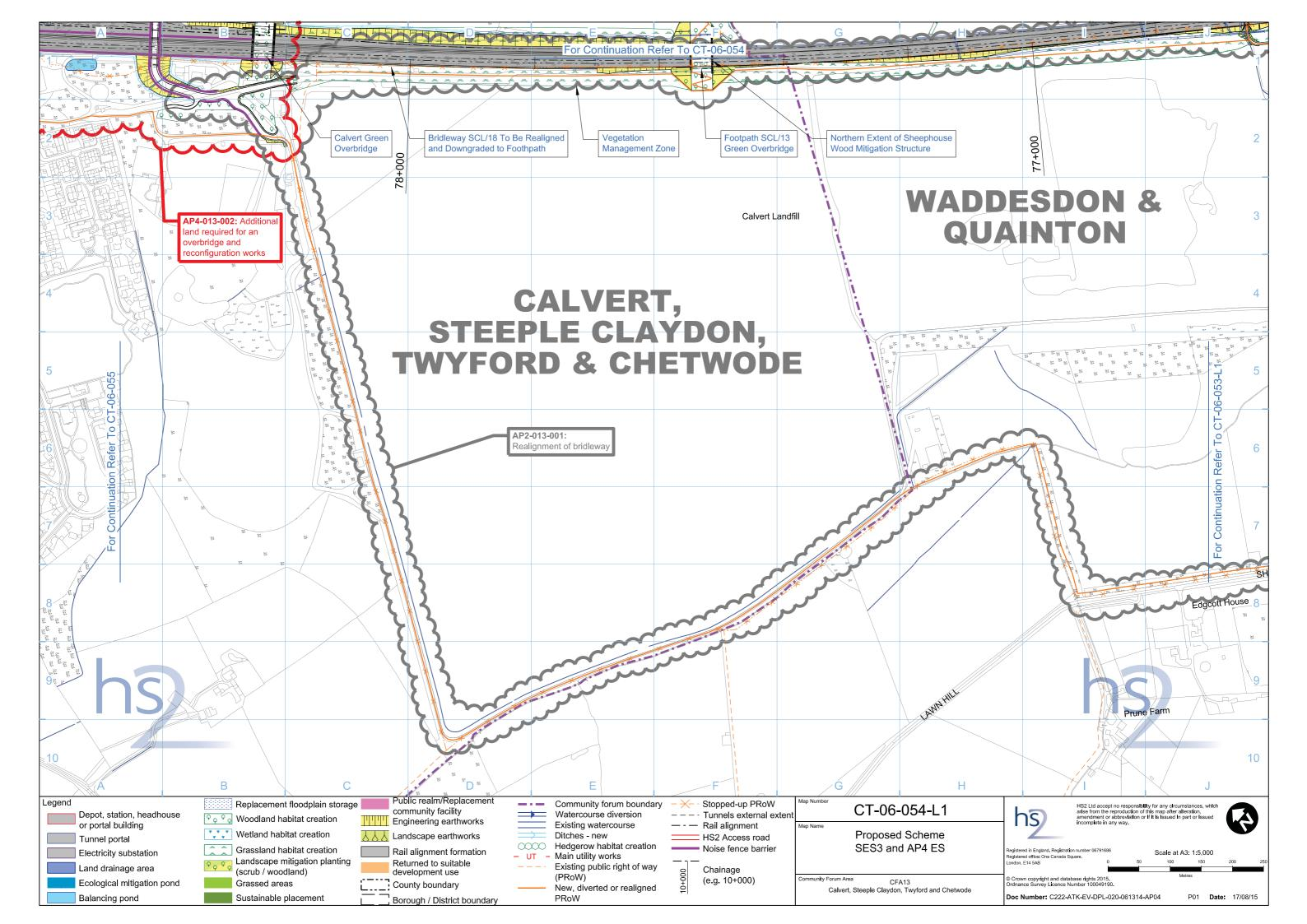


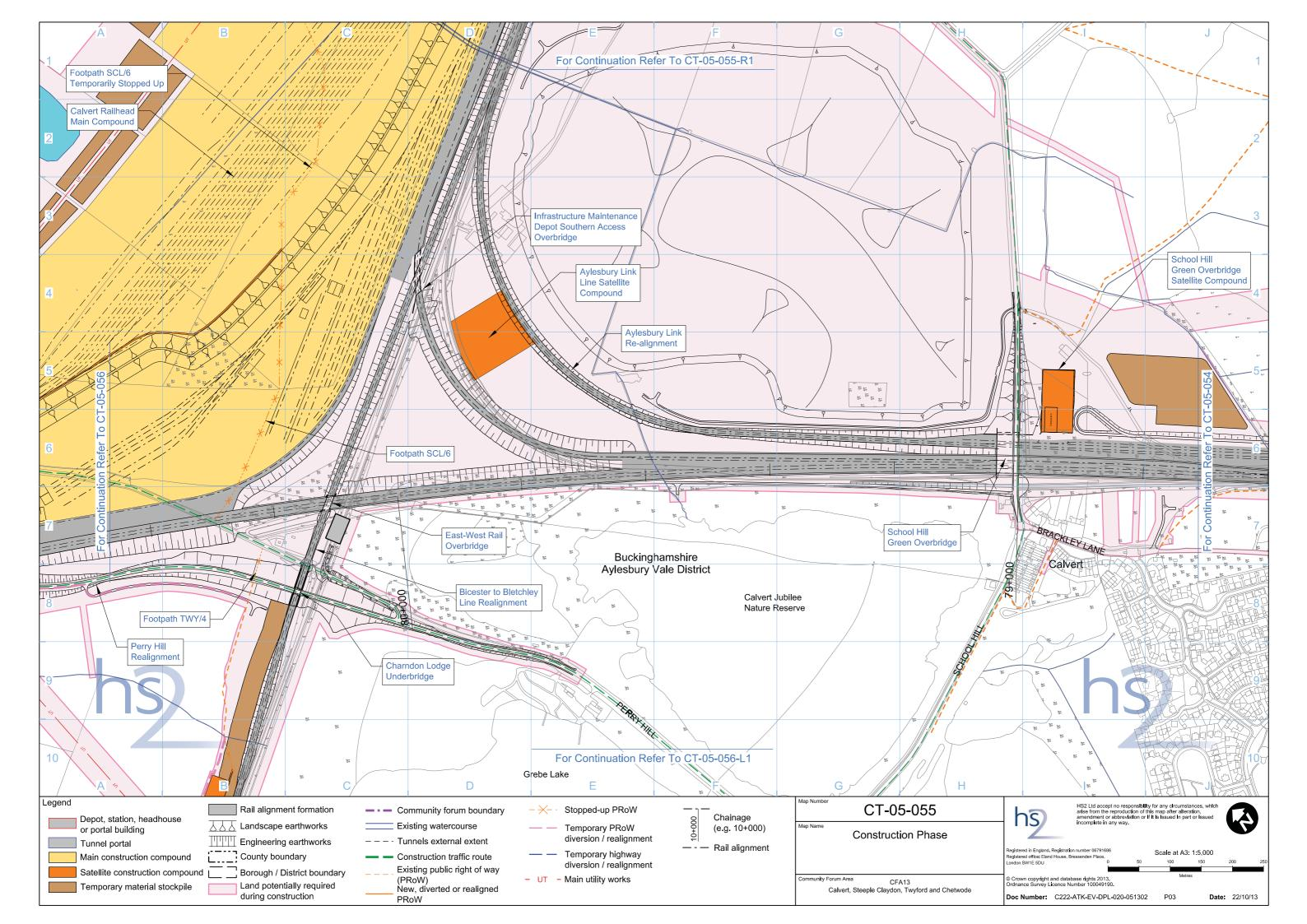


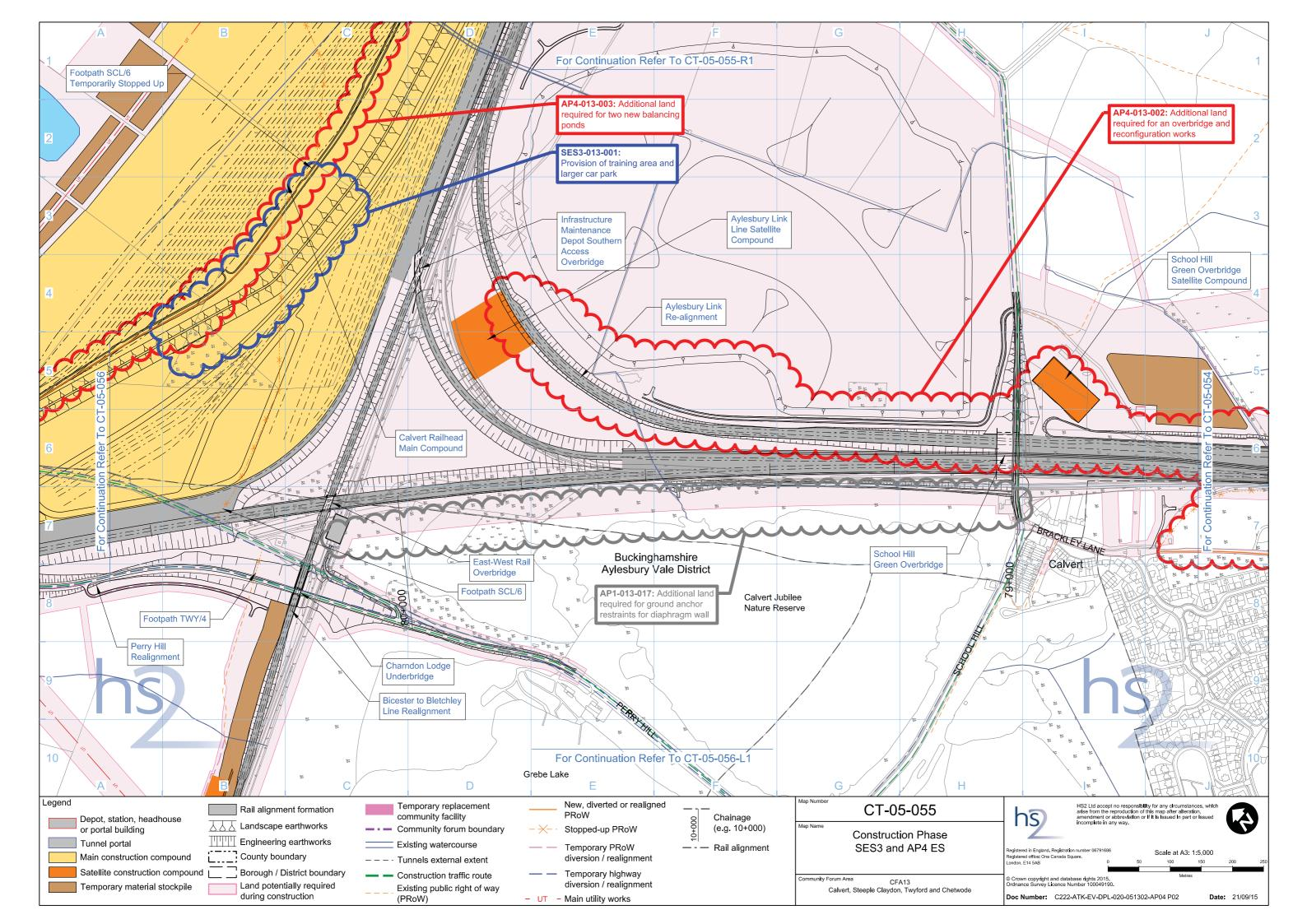
No corresponding map in the main ES

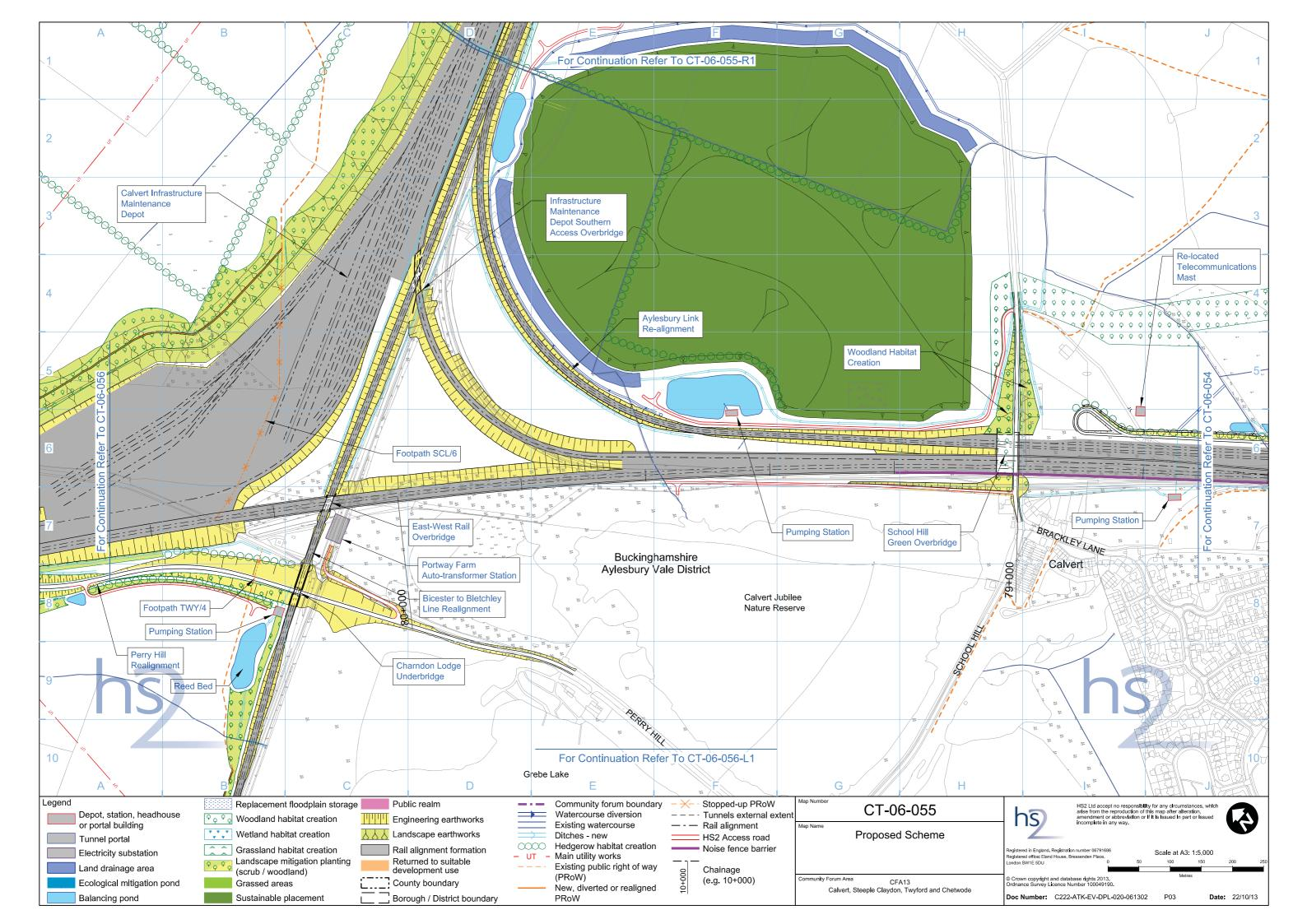


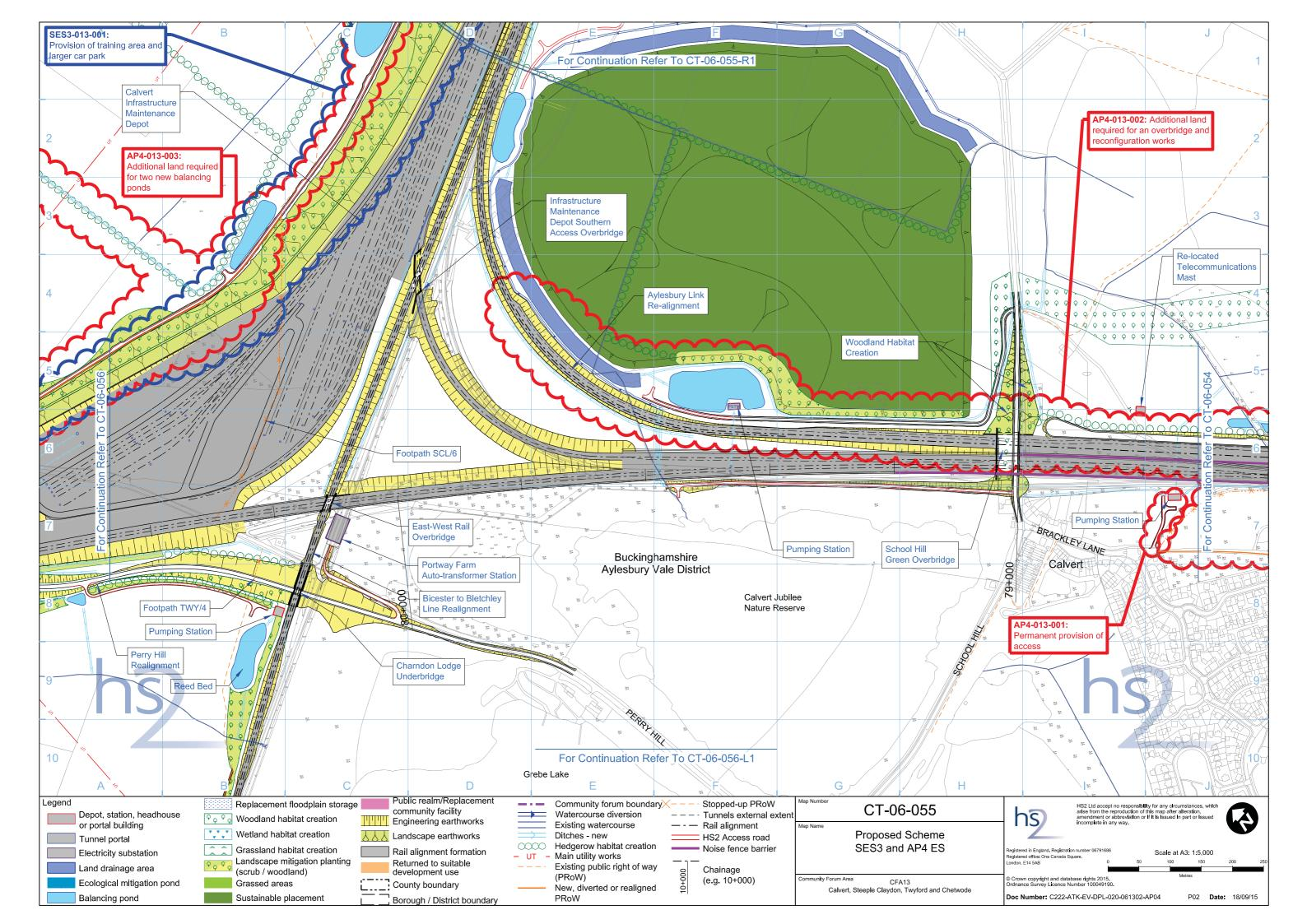
No corresponding map in the main ES

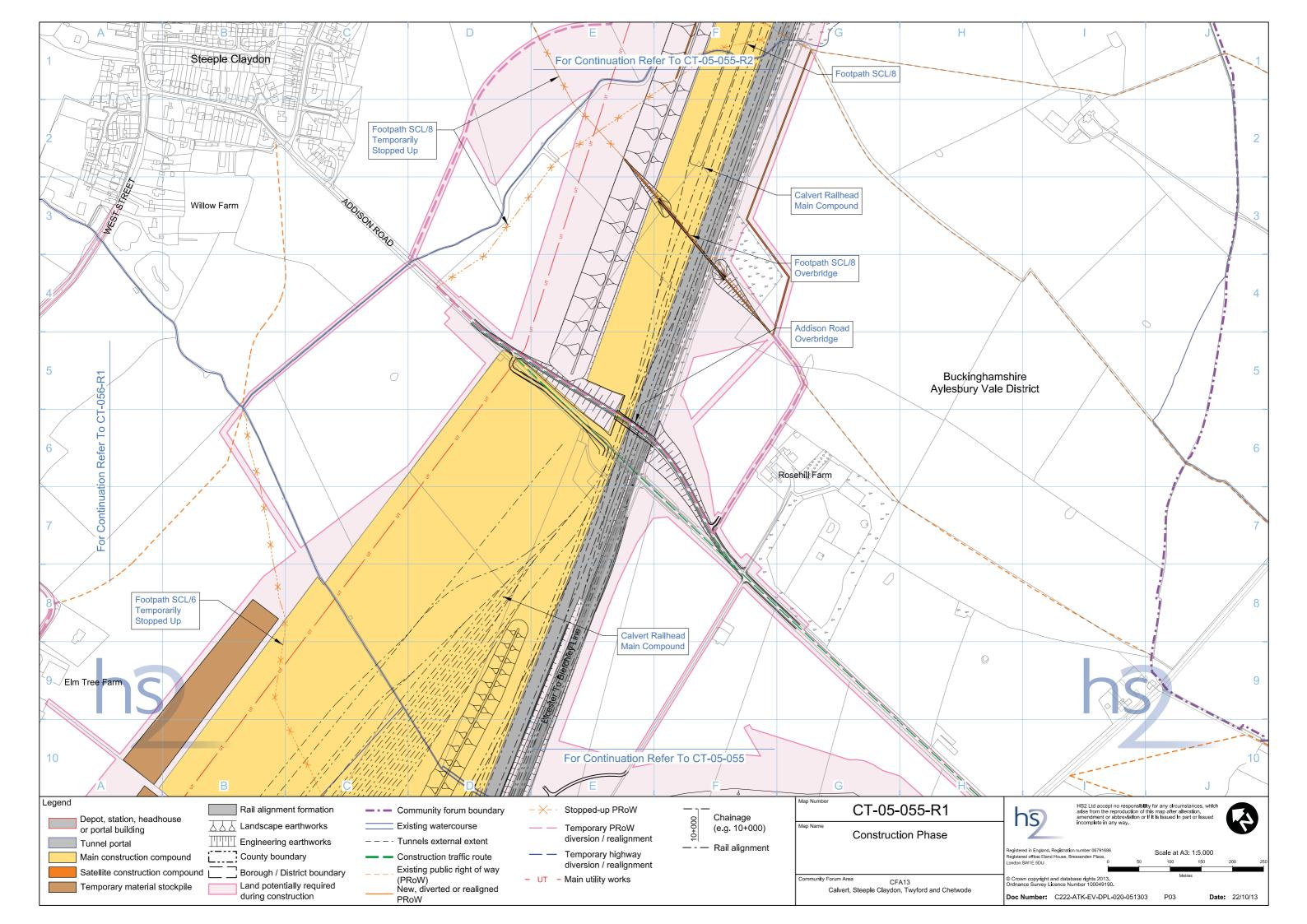


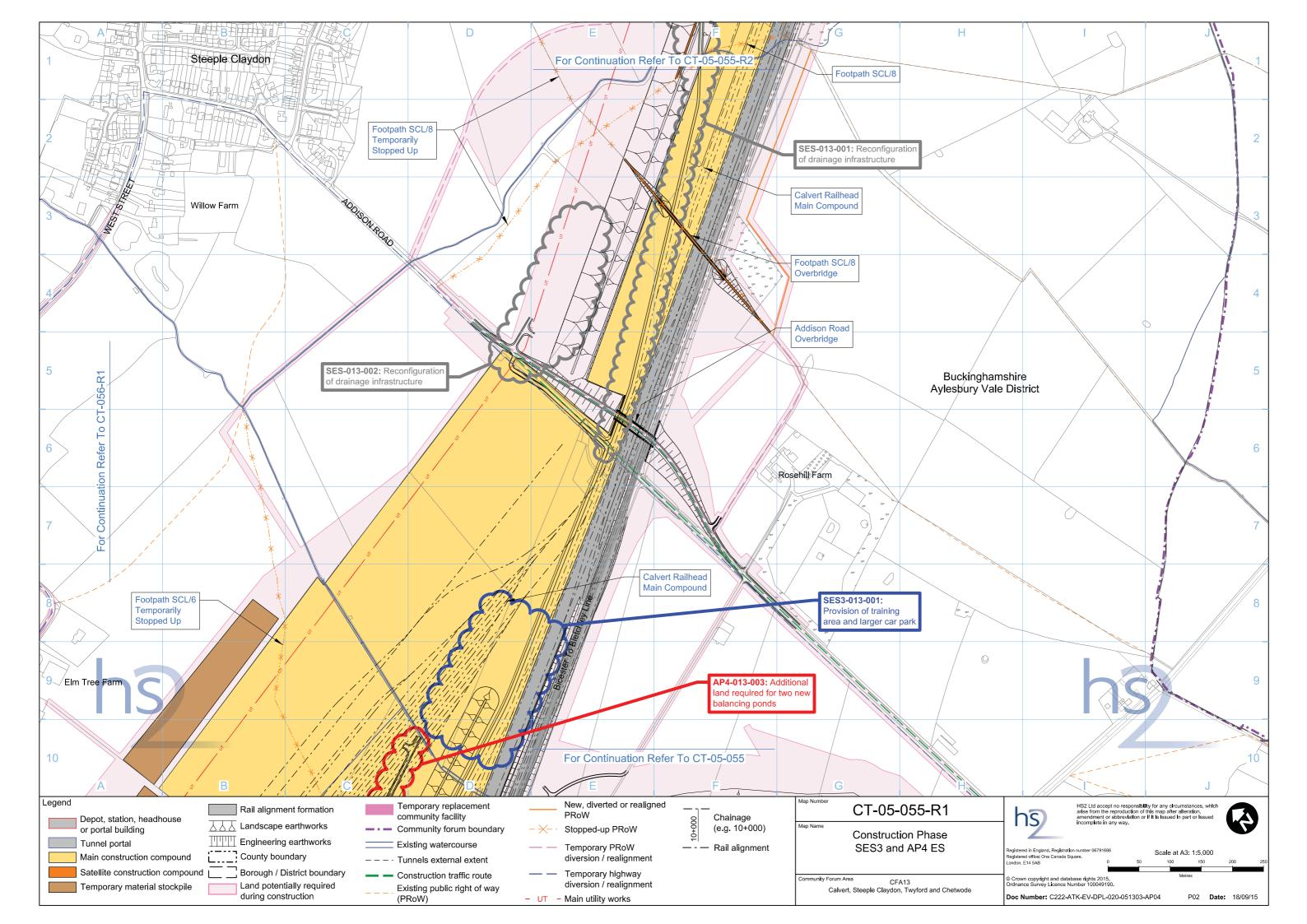


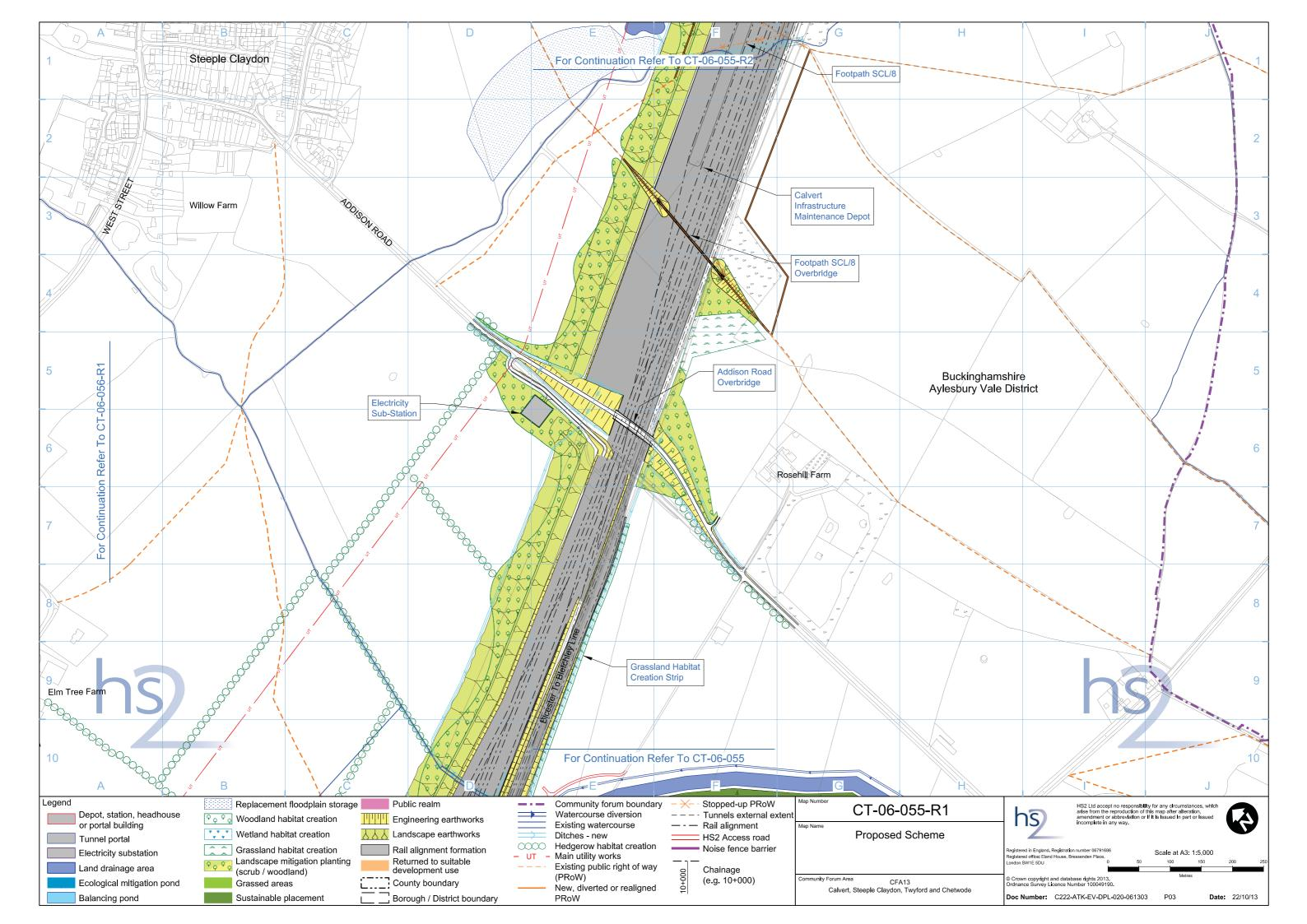


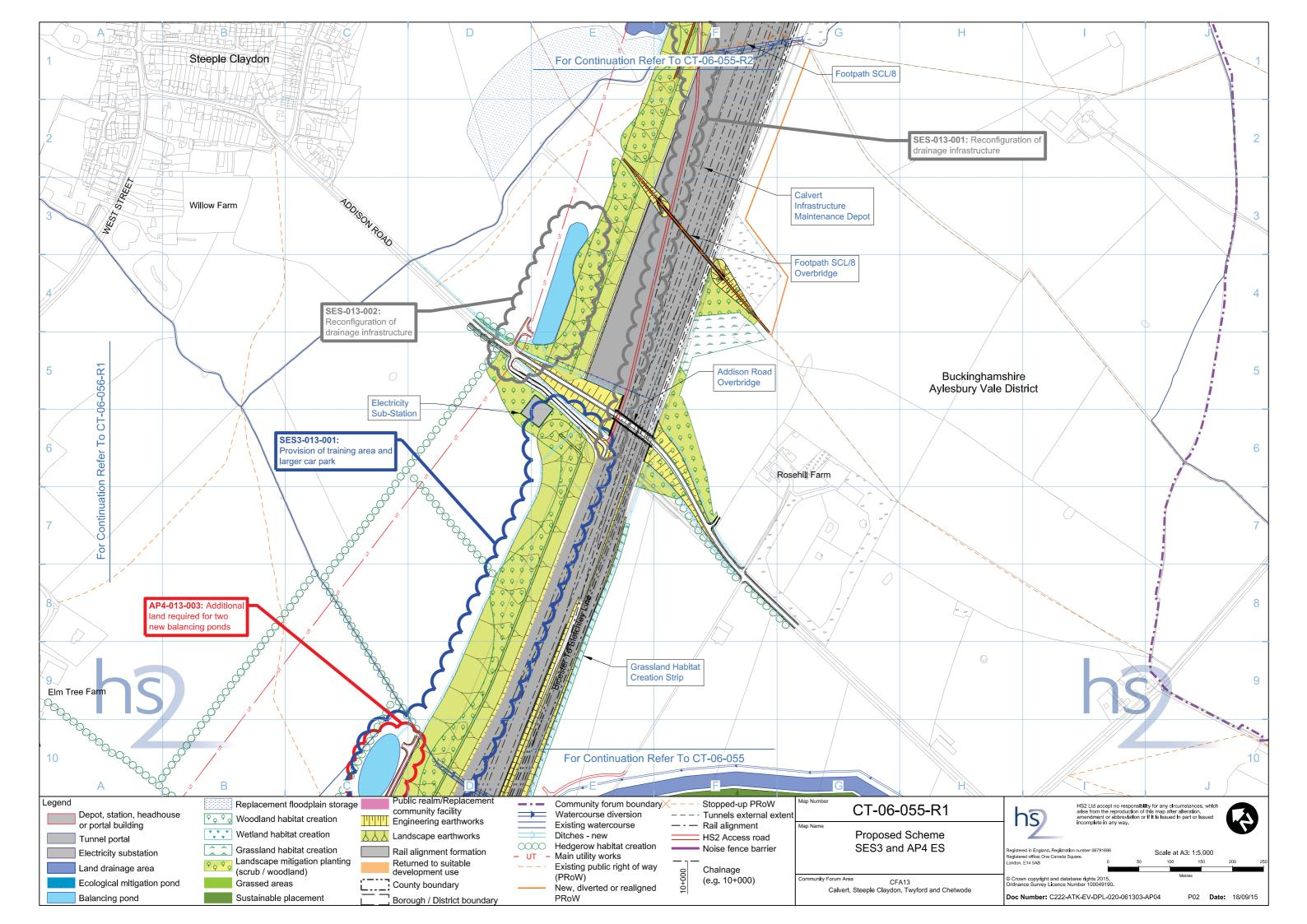


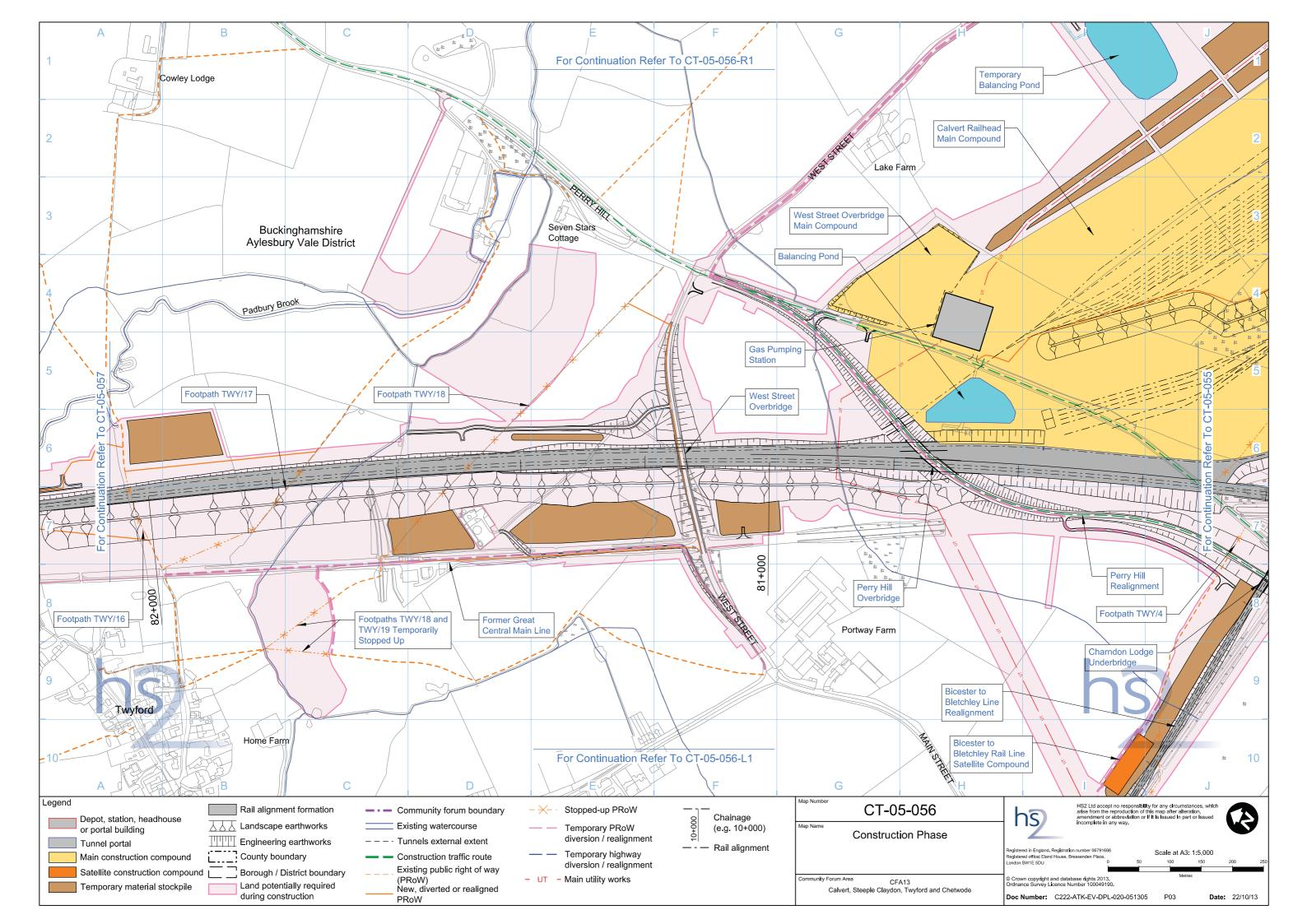


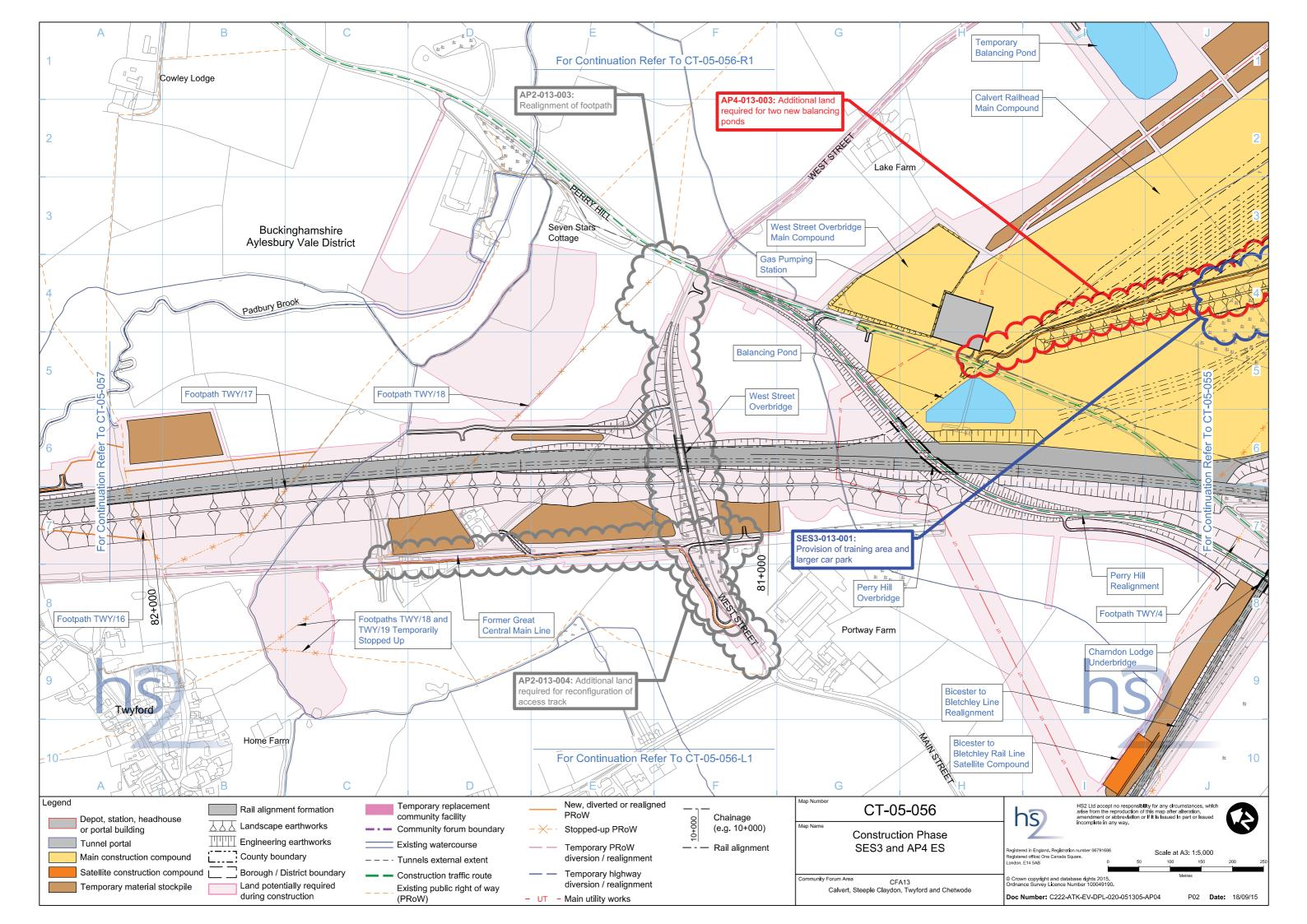


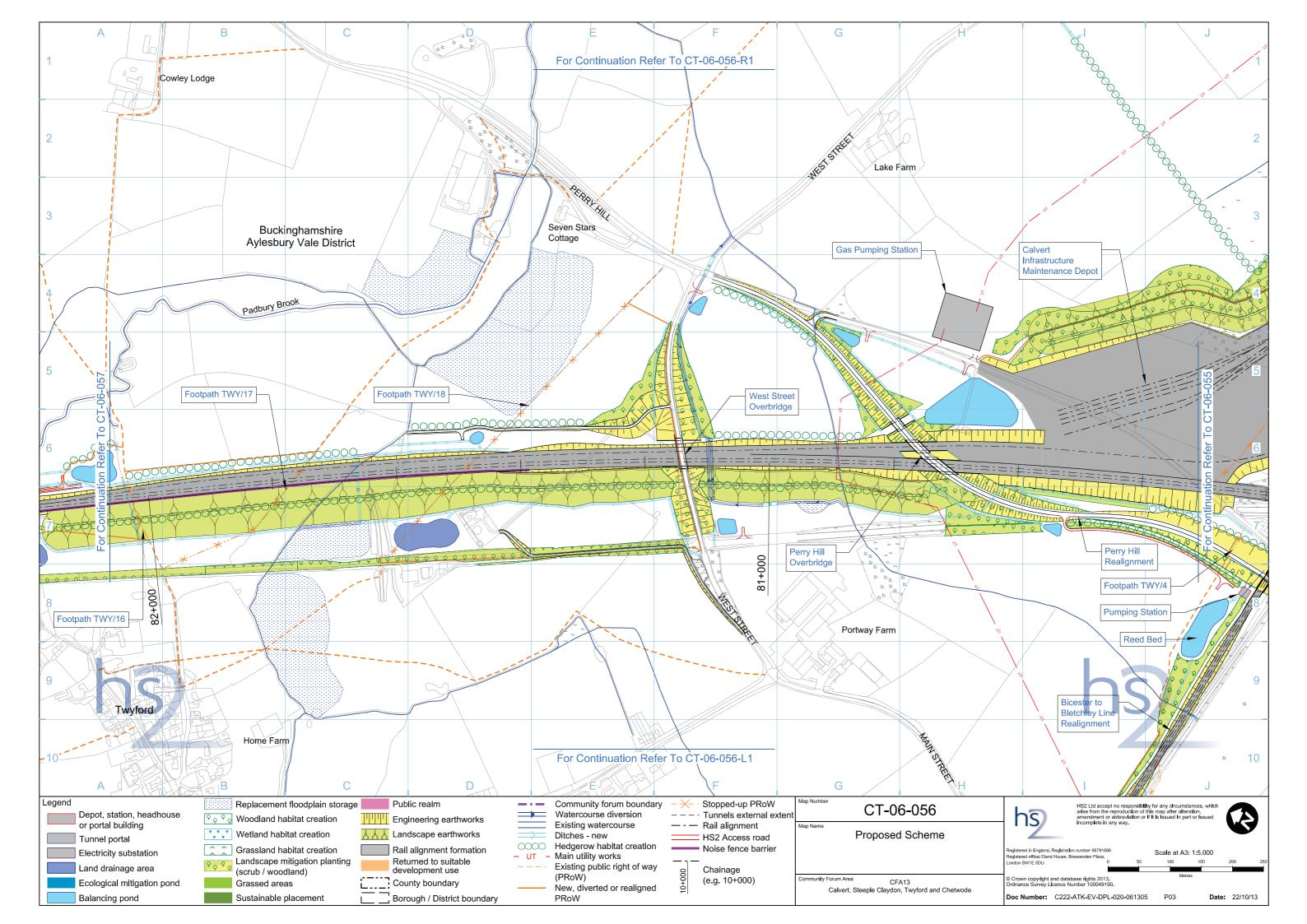


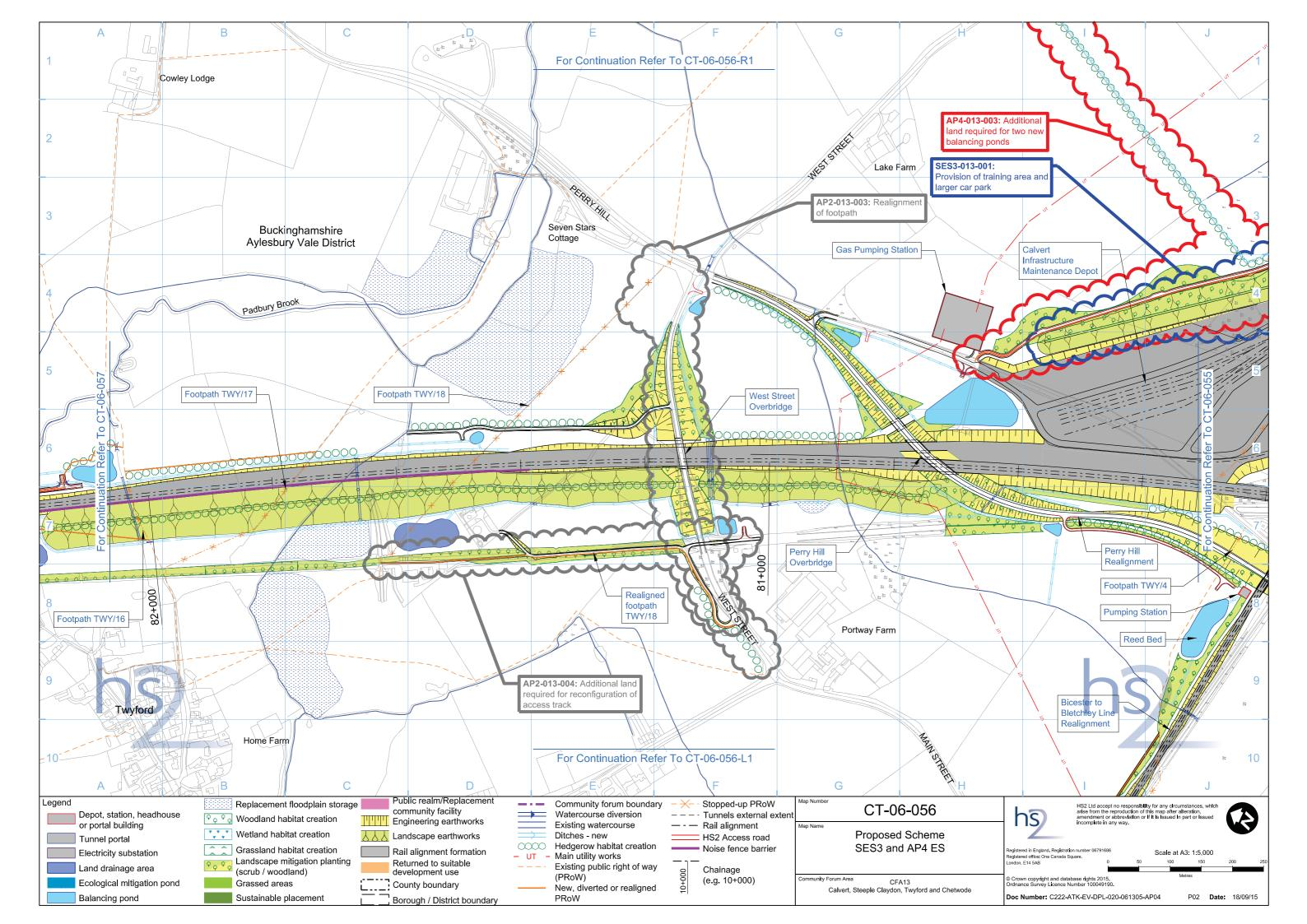


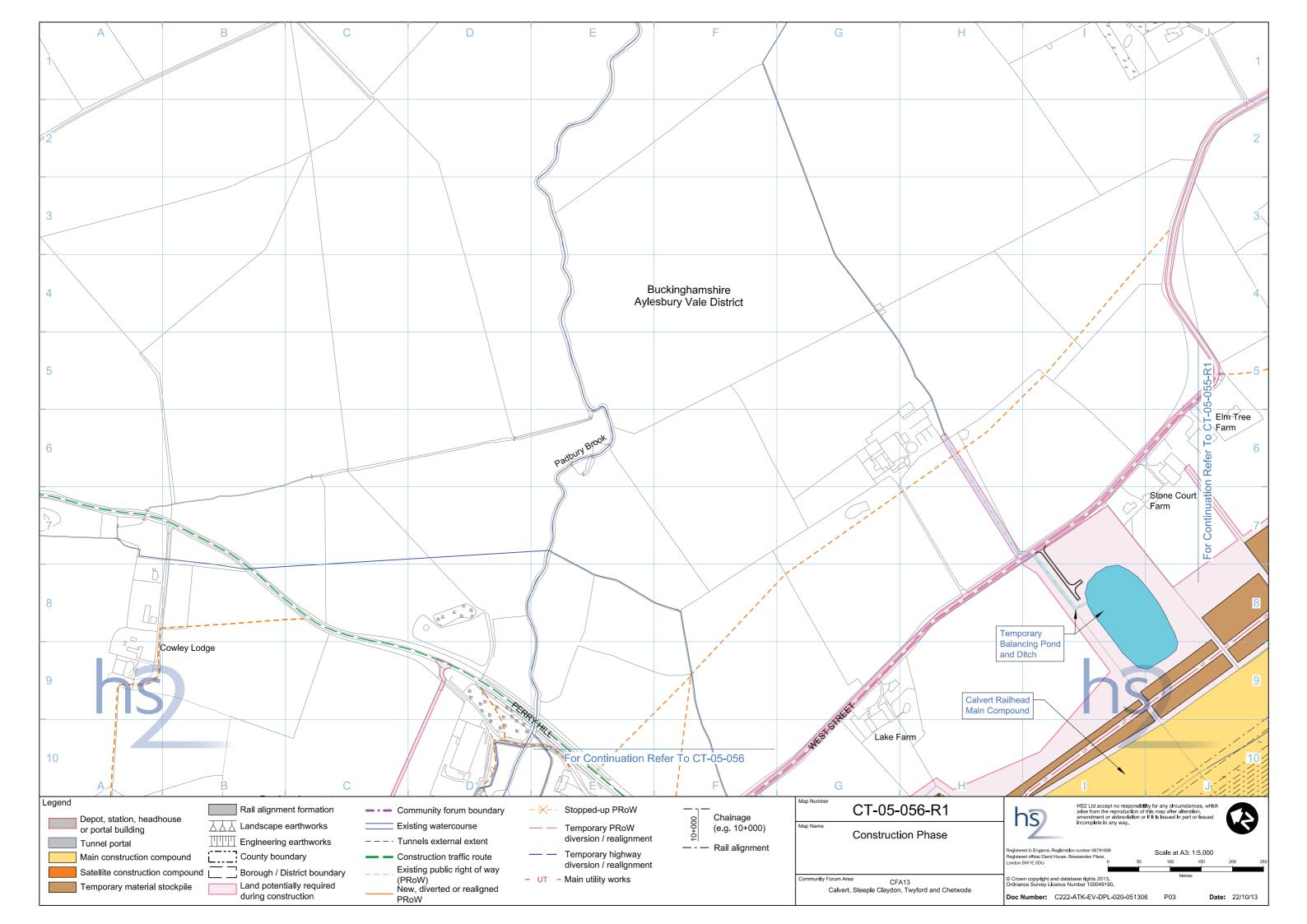


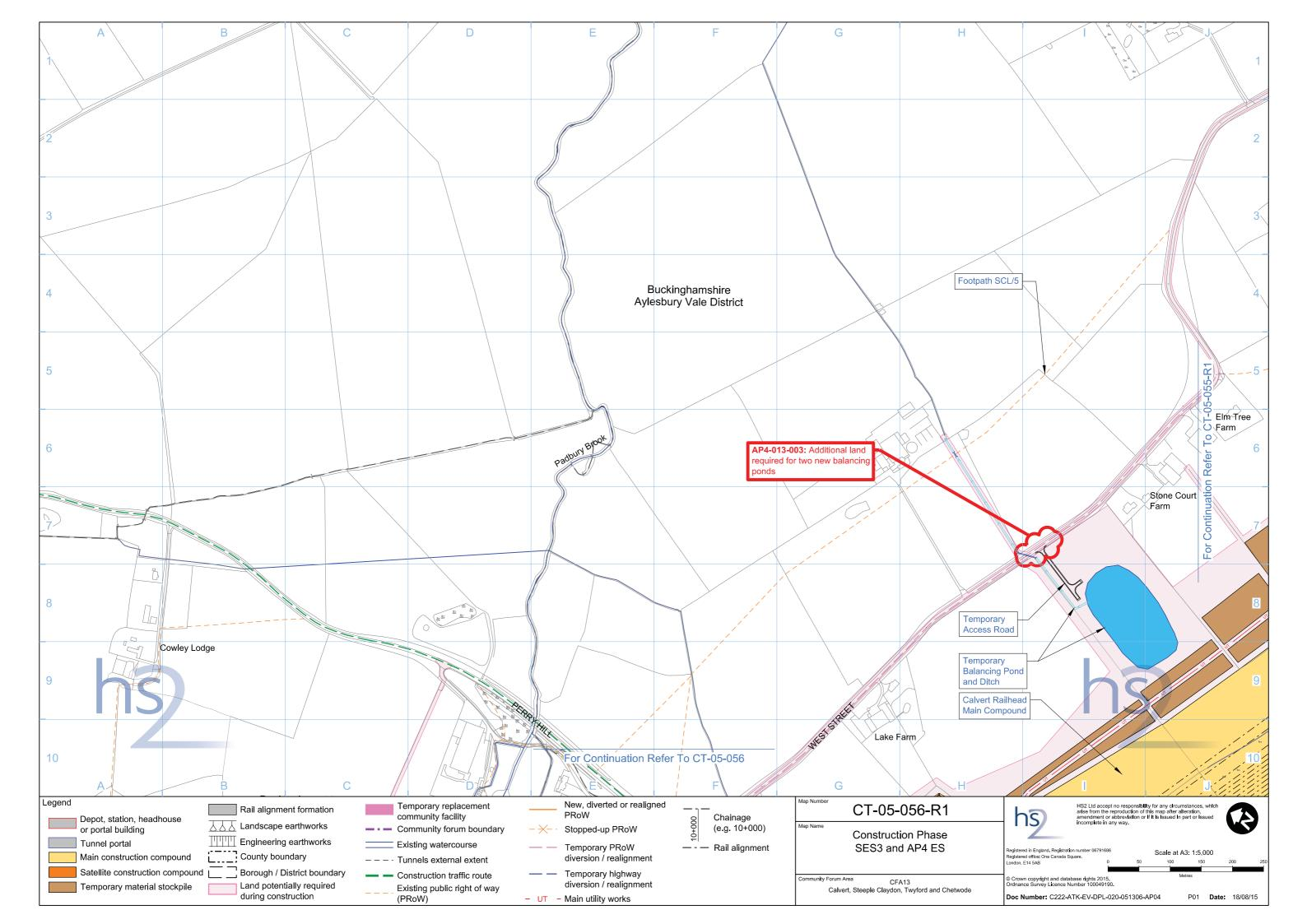


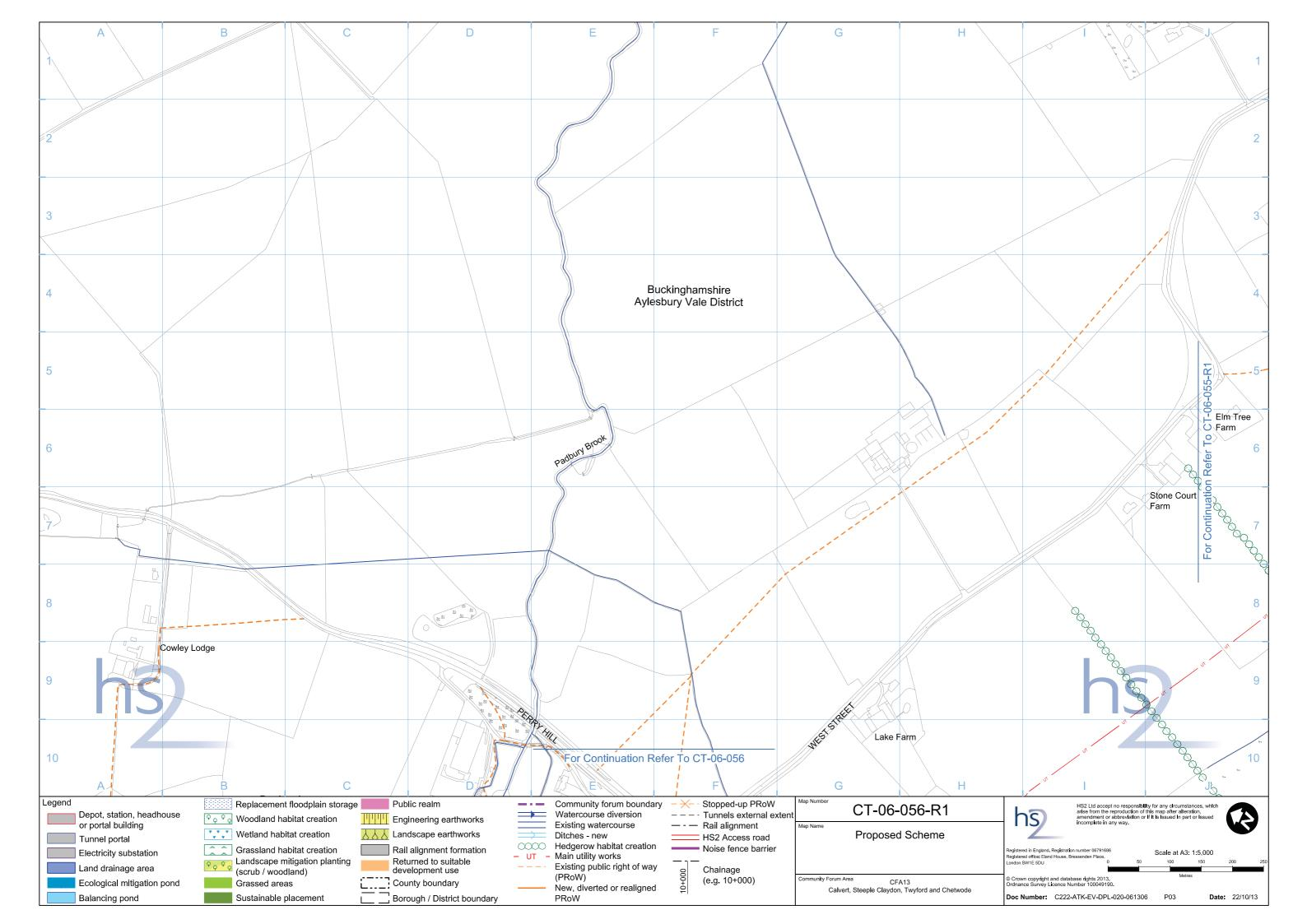


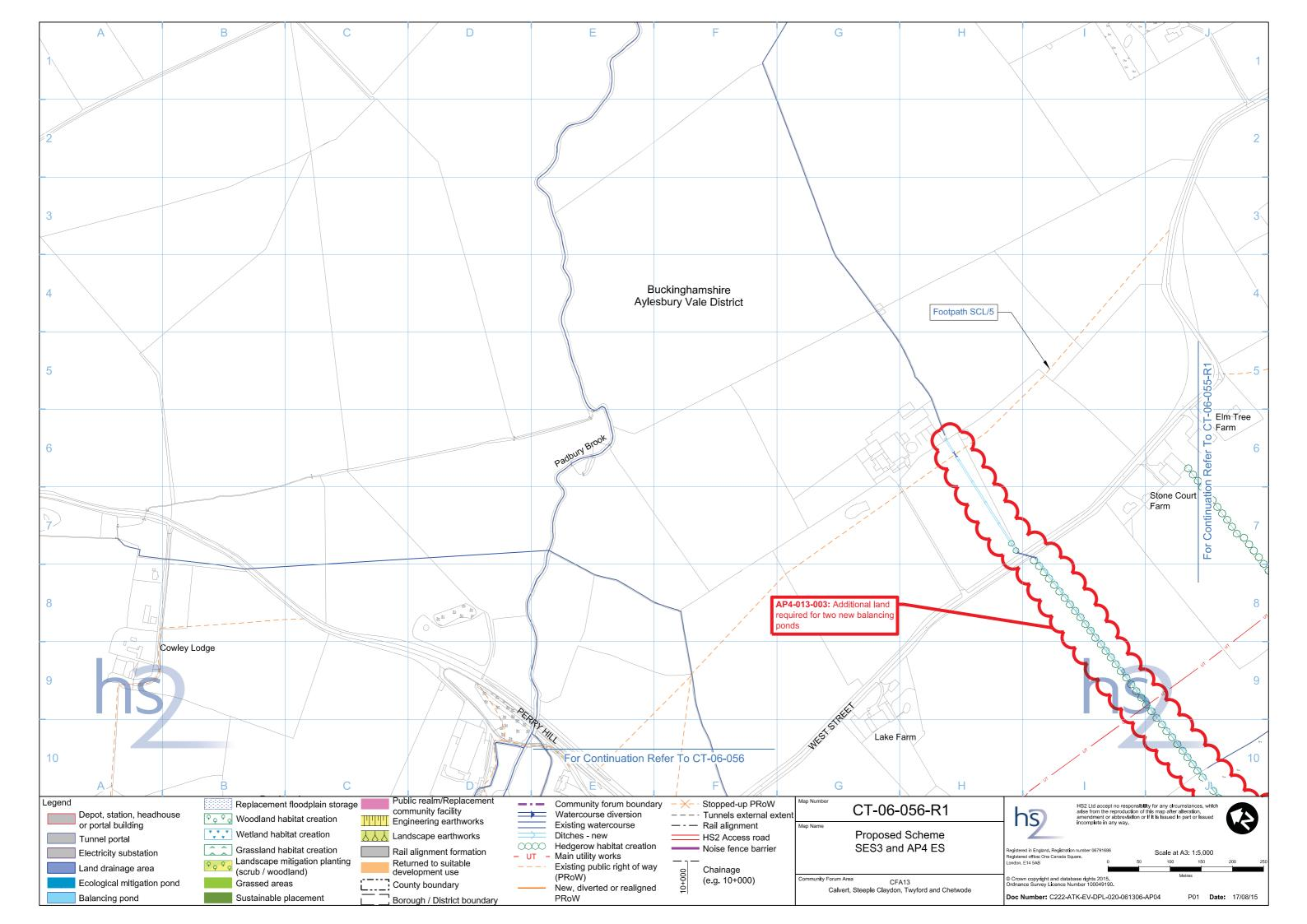


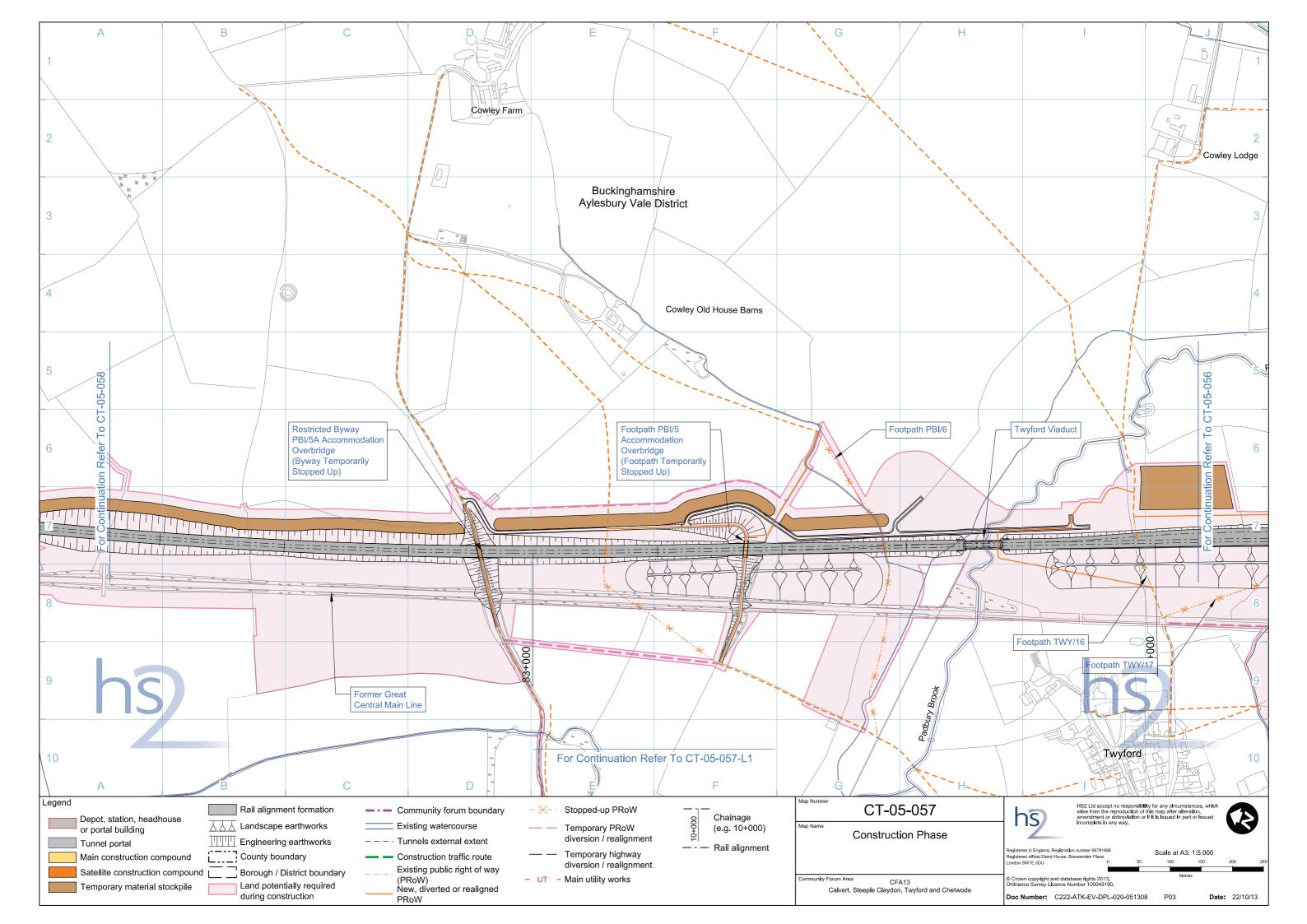


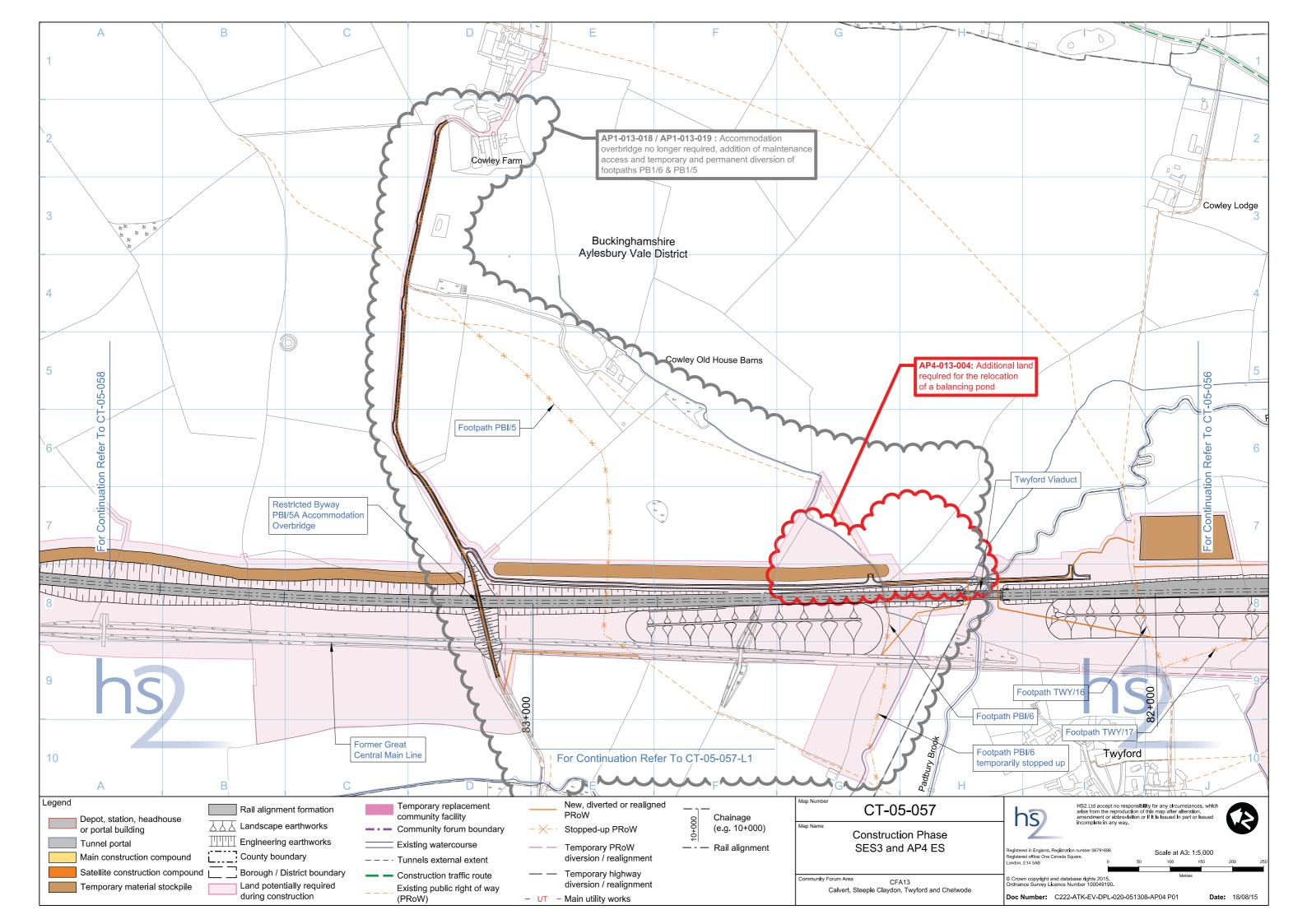


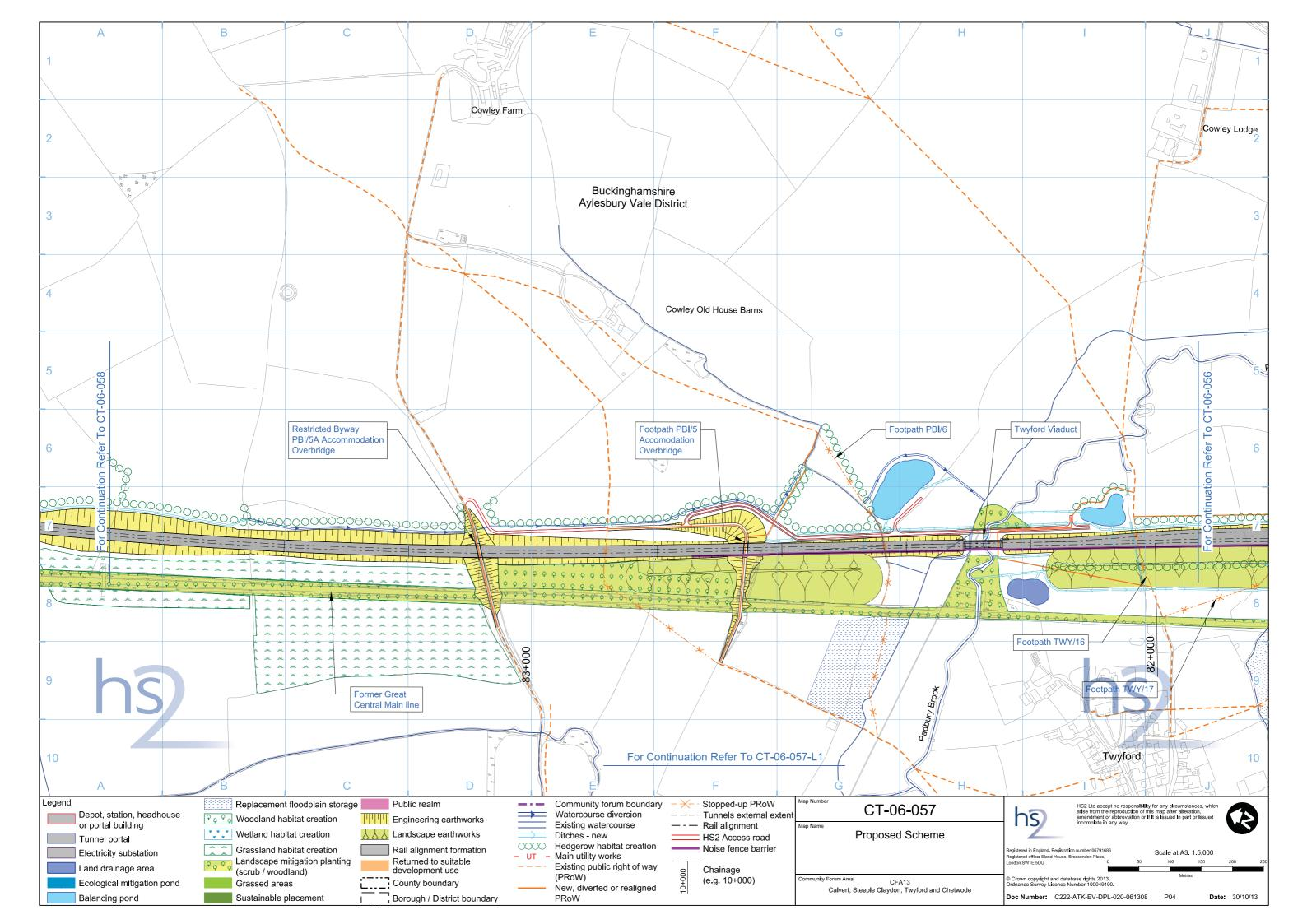


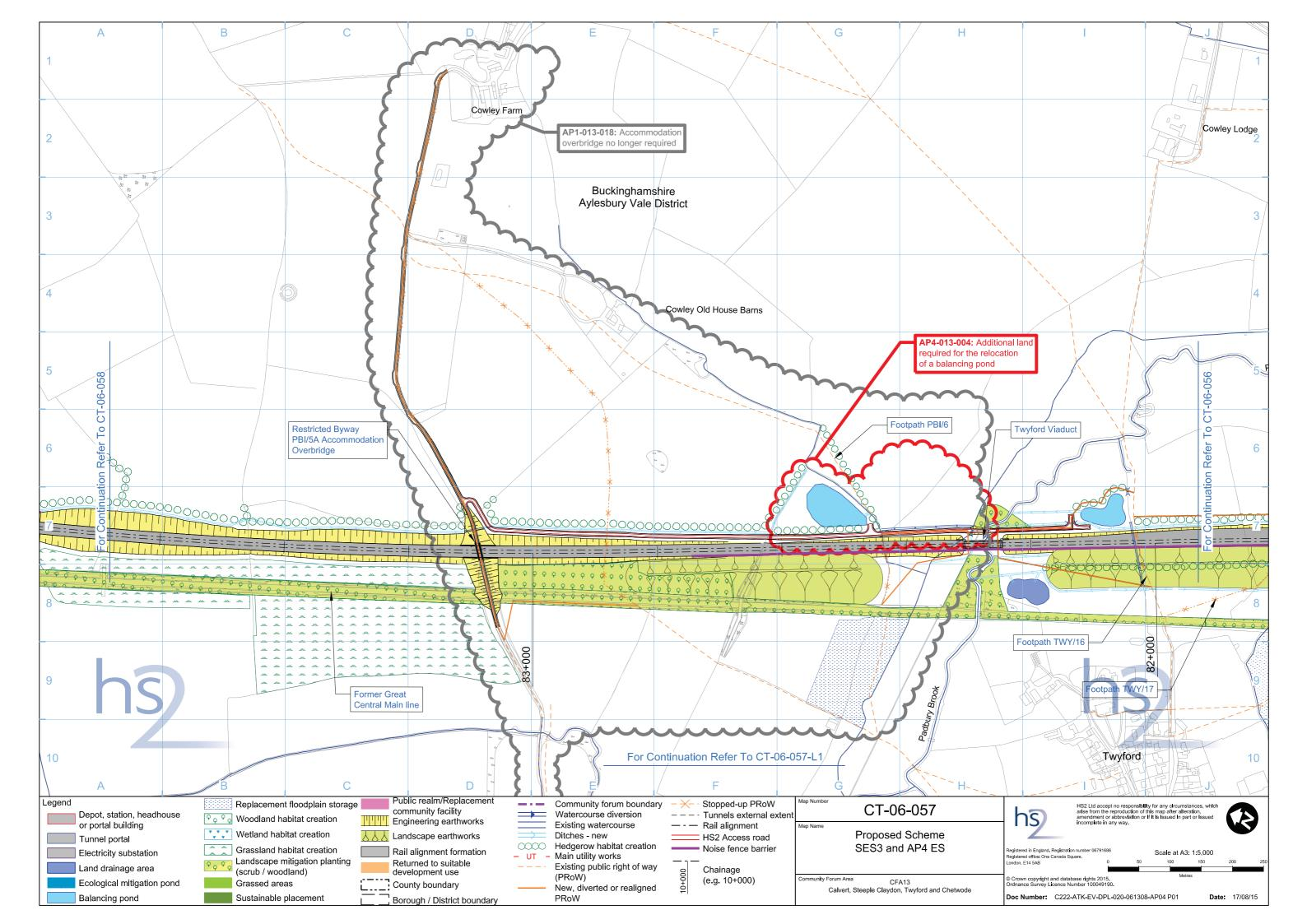


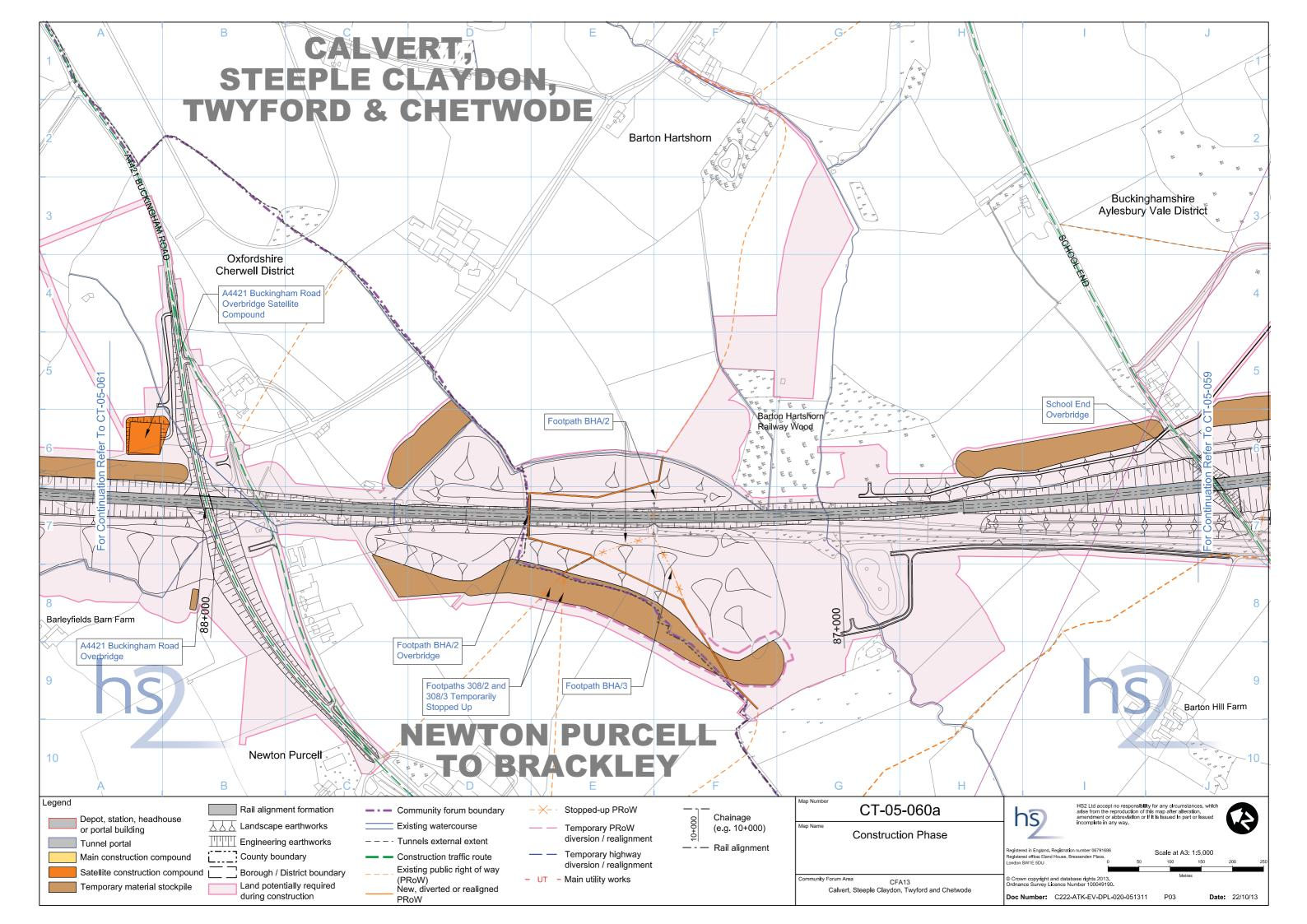


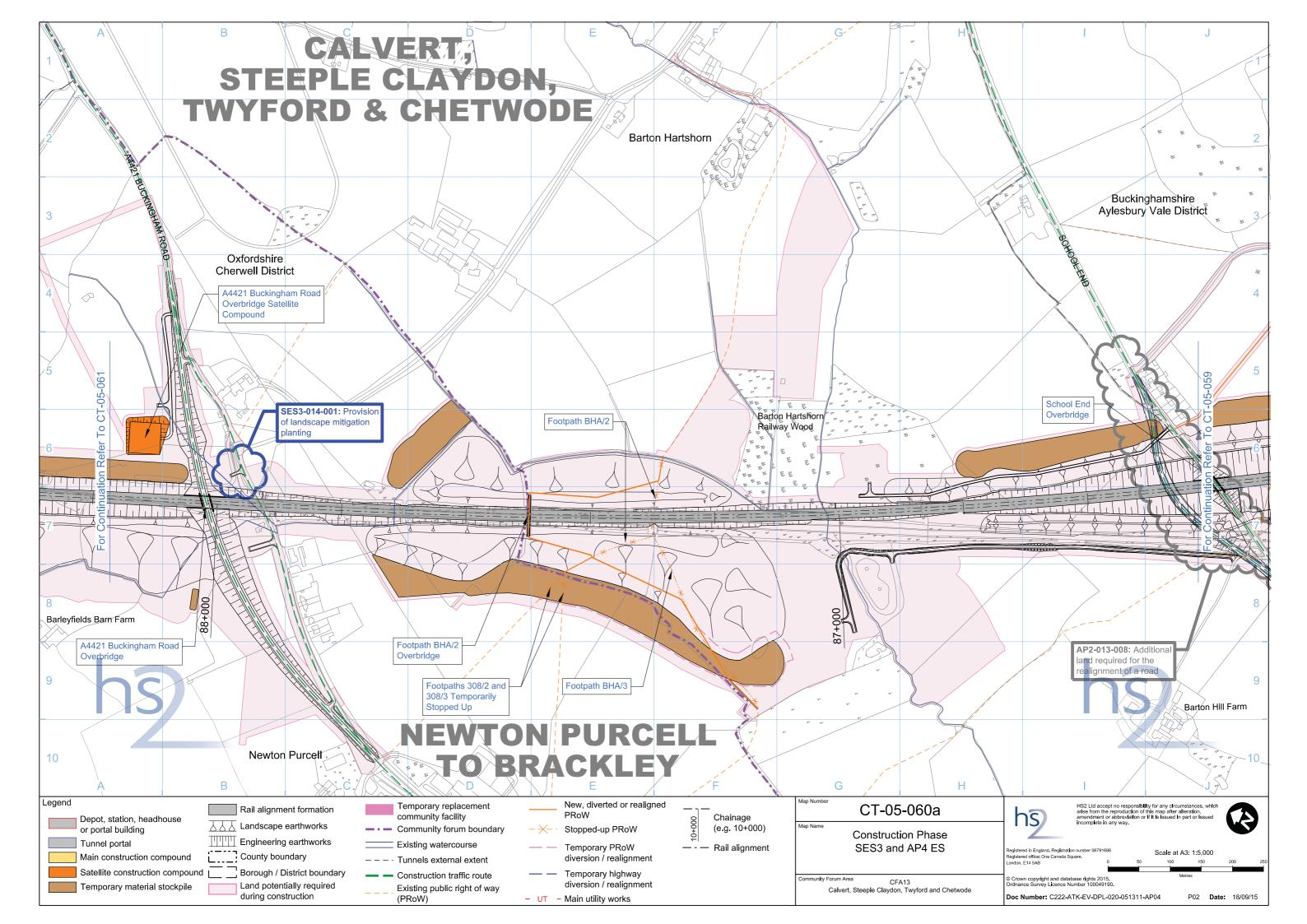


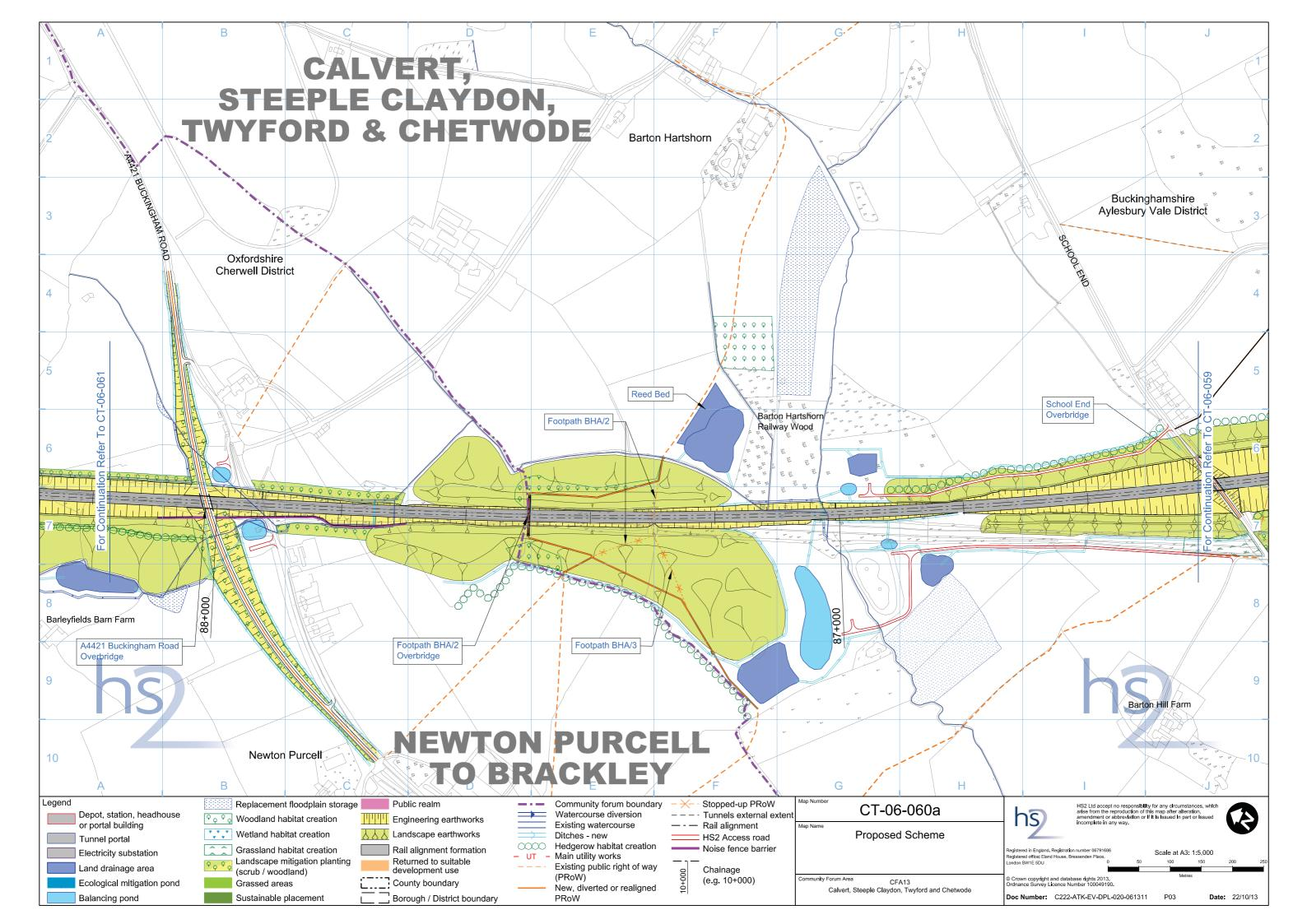


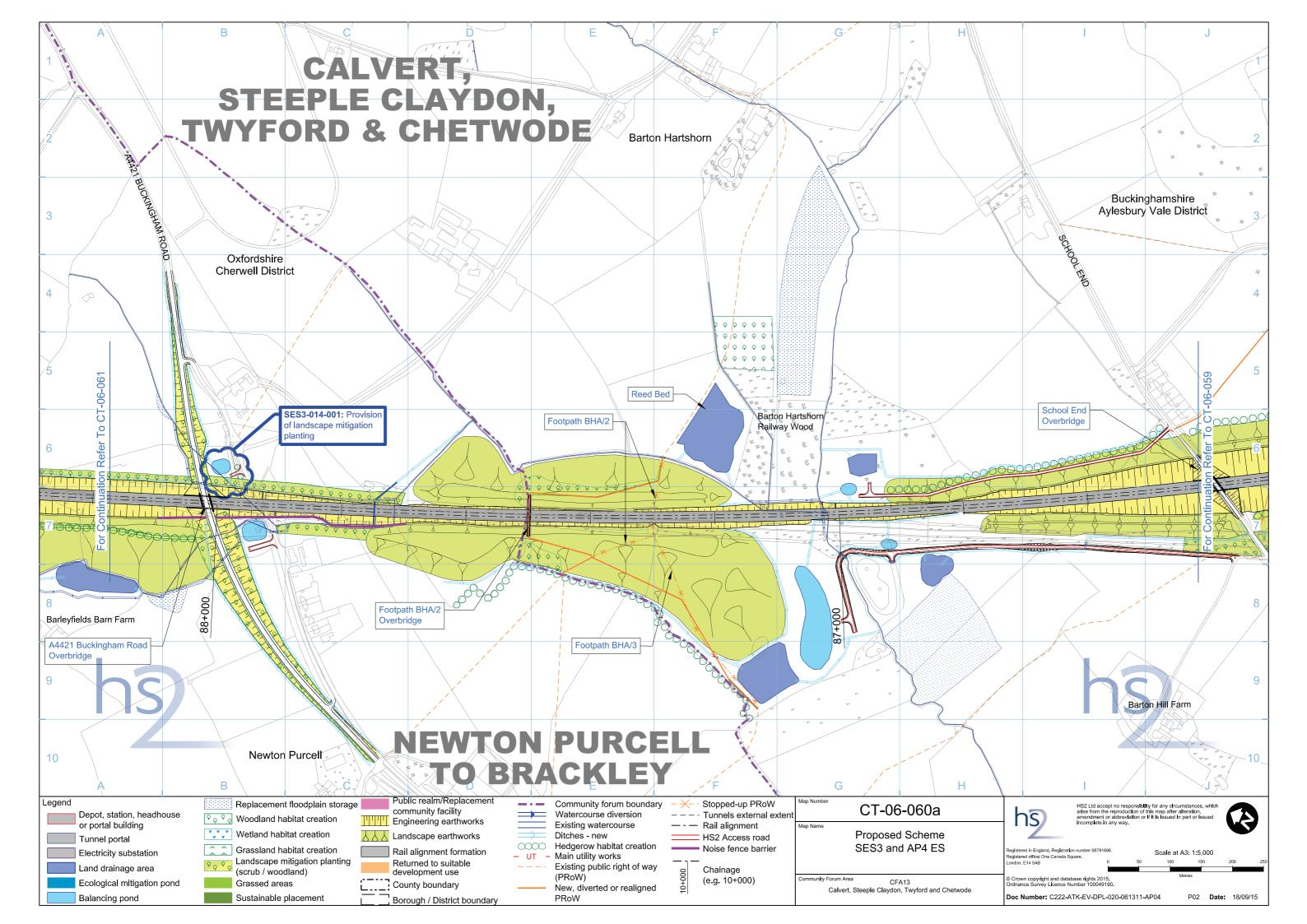












This page is left intentionally blank

HIGH SPEED RAIL (LONDON - WEST MIDLANDS)


Supplementary Environmental Statement 3 and

Additional Provision 4 Environmental Statement

Volume 2 | LV-01 - Photomontages

October 2015

SES3 and AP4 ES – VOLUME 2



www.gov.uk/hs2

No corresponding map in the main ES



Operation Year 1 (2026) - Summer verifiable photomontage

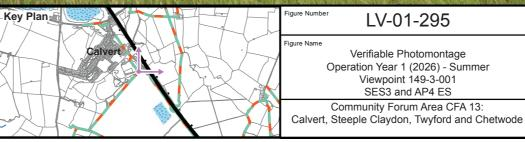


Technical Information Location: Viewpoint 149-3-001: View looking north from the Calvert Waste Disposal Facility (Footpath SCL/13).

Date taken: 06/08/15, Time taken: 09:02, Focal length: 57.296mm AP Reference: AP4-013-002 Status: New

Viewpoint location shown on Map LV-04-047b. For key plan legend refer to map series LV-04.

This verifiable photomontage provides an illustration of how the Revised Scheme may look in 2026 (the opening year). The design of the Revised Scheme may be subject to design development in response to consultation. Design development will not result in any significant adverse change in the environmental effects detailed in the photomontages of the Revised Scheme. Where new planting is proposed, it has been shown as immature plants which would mature over time to further integrate the Revised Scheme into the landscape.





Registered in England. Registration number 06791686. Registered office: One Canada Square, London, E14 5AB. © Crown copyright and database rights 2015 Ordnance Survey Licence Number 100049190 **Doc Number:** C250-ARP-EV-PHO-000-001402-AP04-P02

Date: 23/09/15

This page is left intentionally blank

HIGH SPEED RAIL (LONDON - WEST MIDLANDS)


Supplementary Environmental Statement 3 and

Additional Provision 4 Environmental Statement

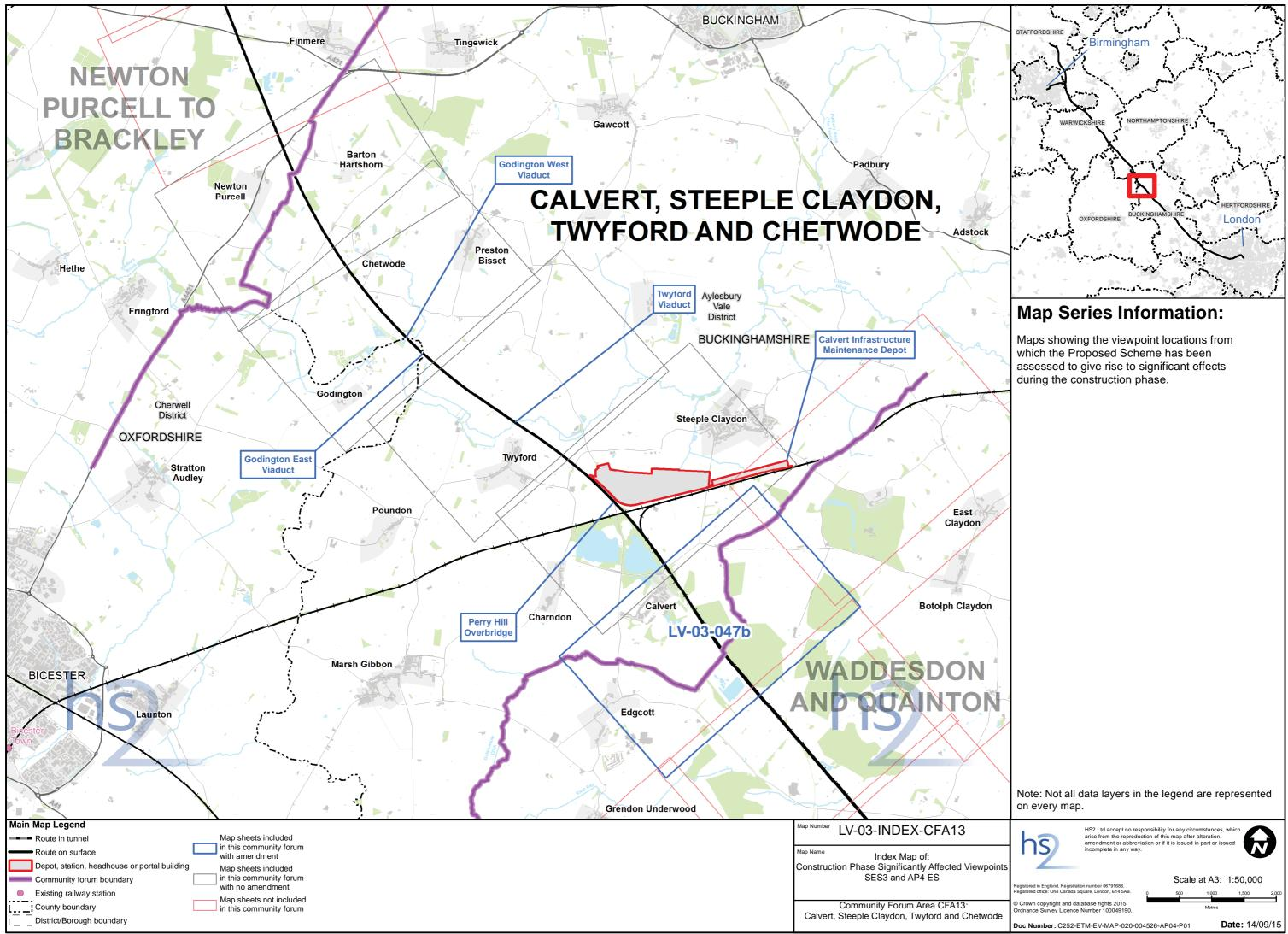
Volume 2 | LV-03 - Construction Phase Significantly Affected Viewpoints LV-04 - Operational Phase Significantly Affected Viewpoints

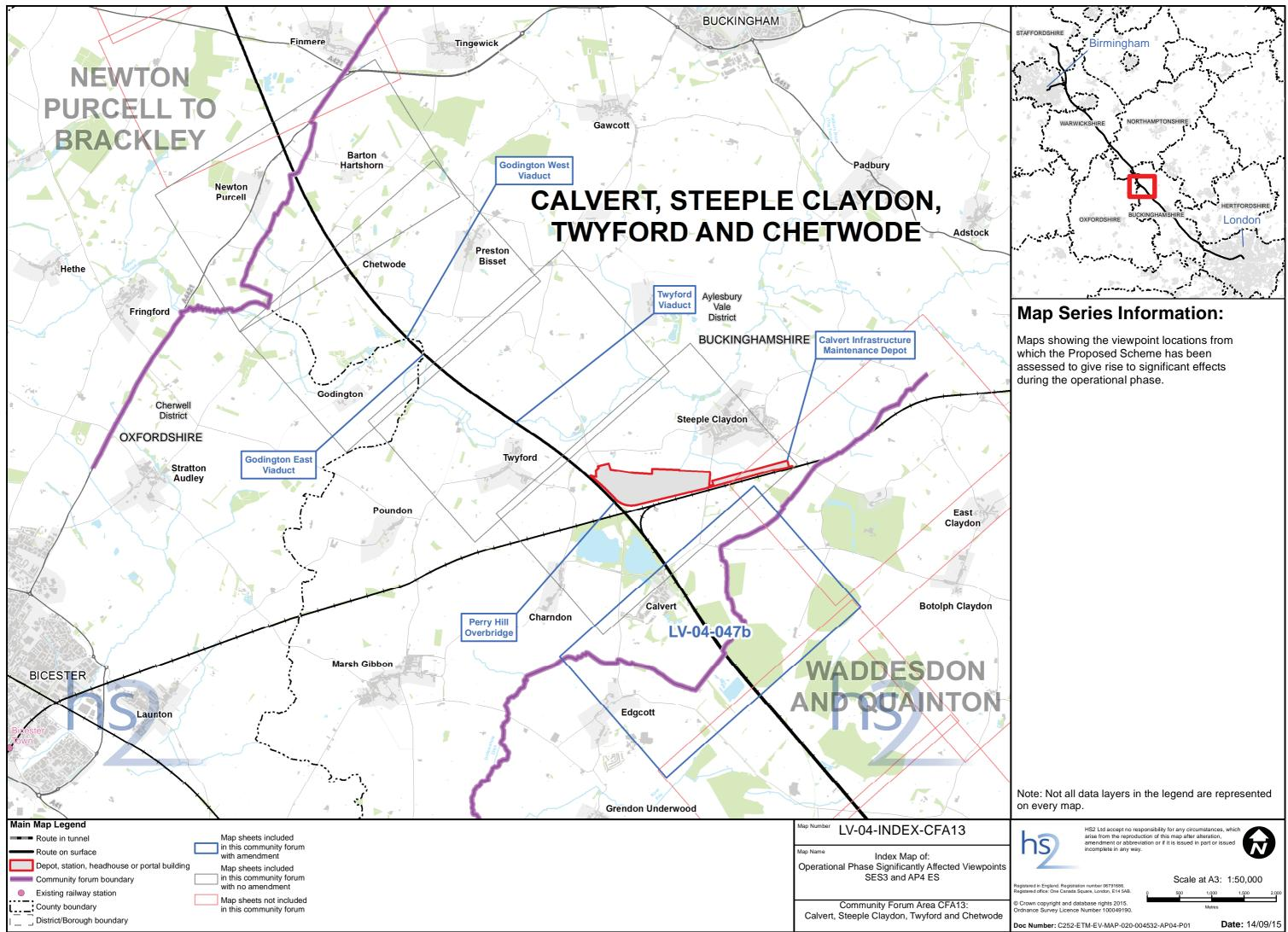
October 2015

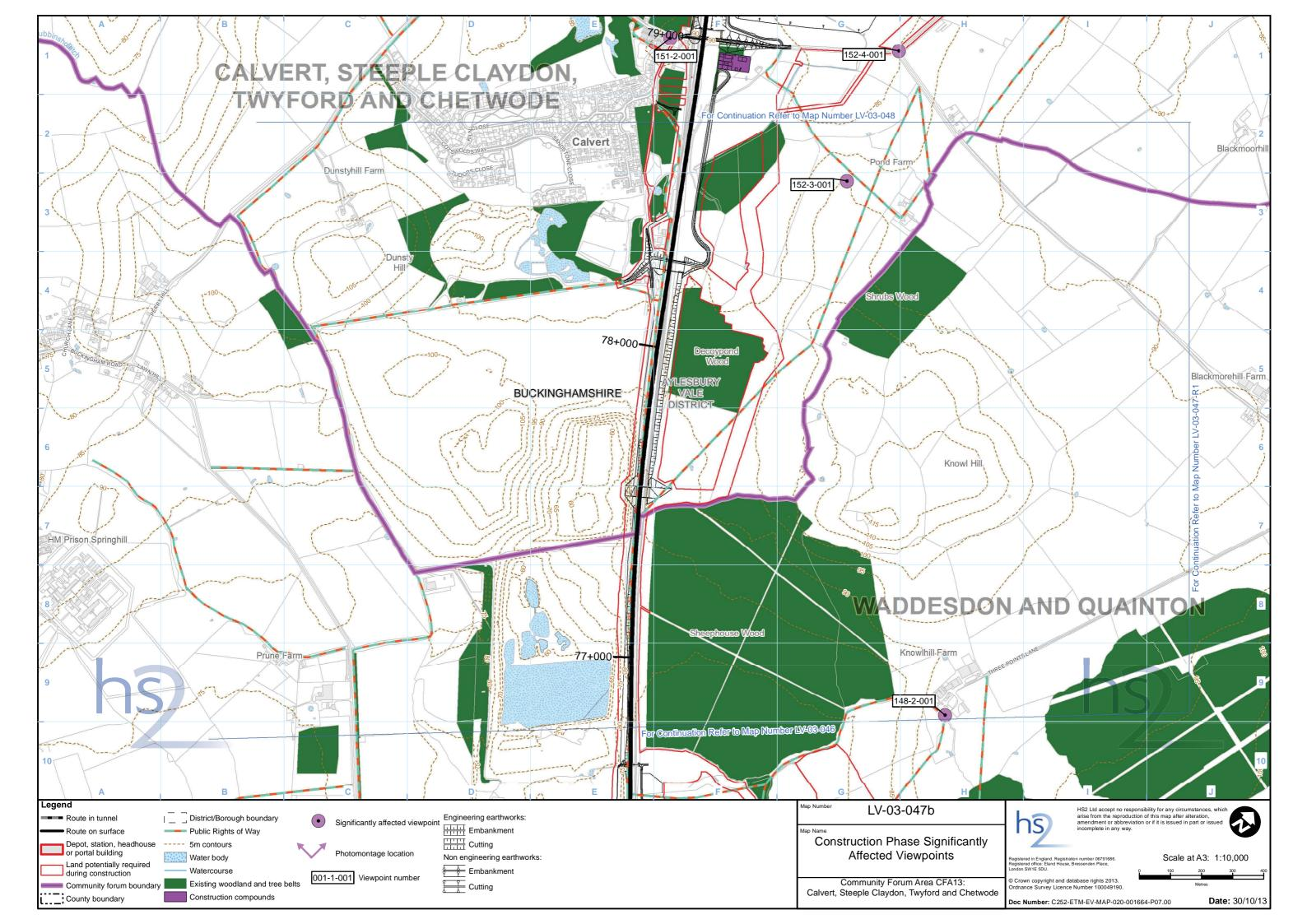
SES3 and AP4 ES – VOLUME 2

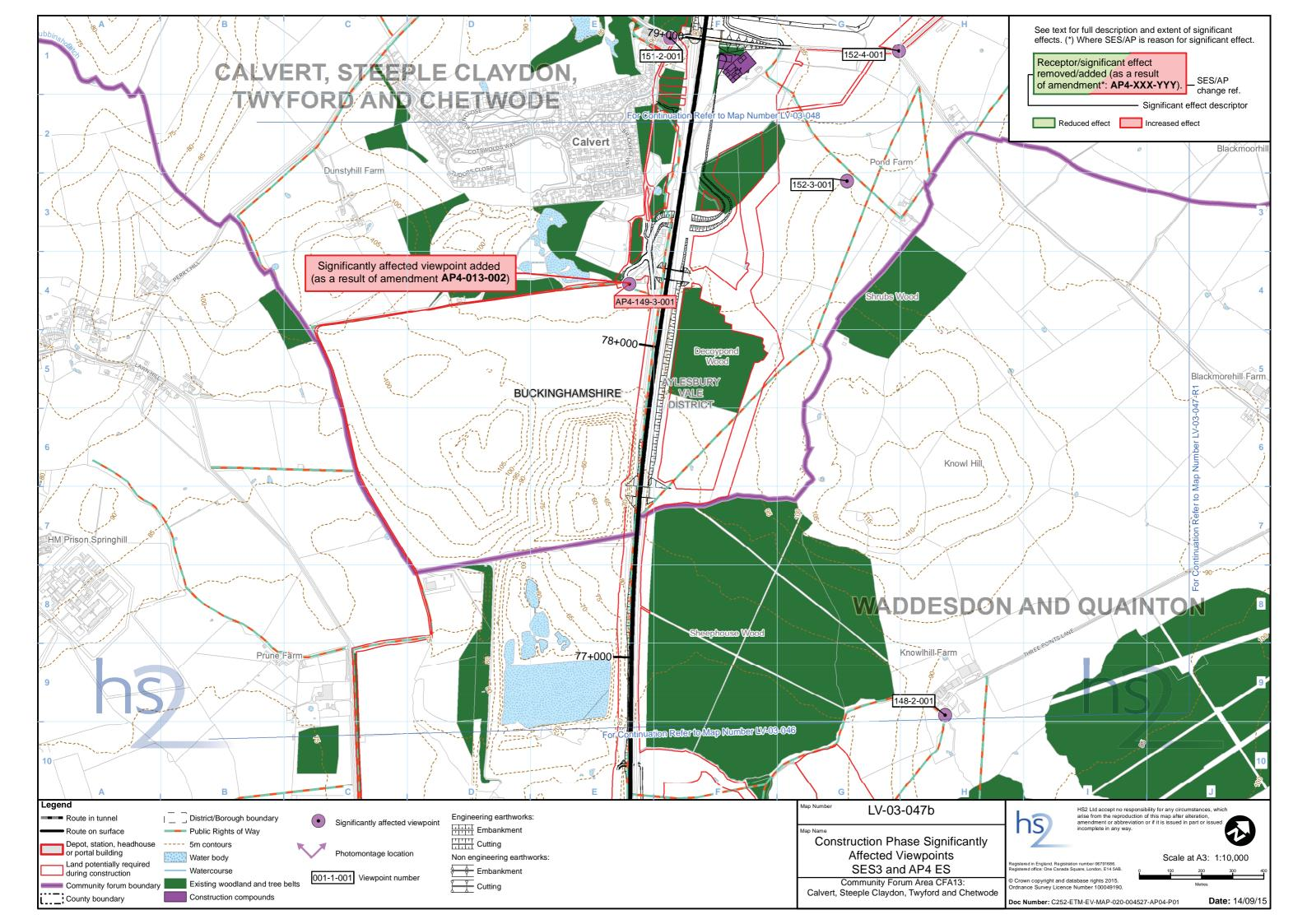


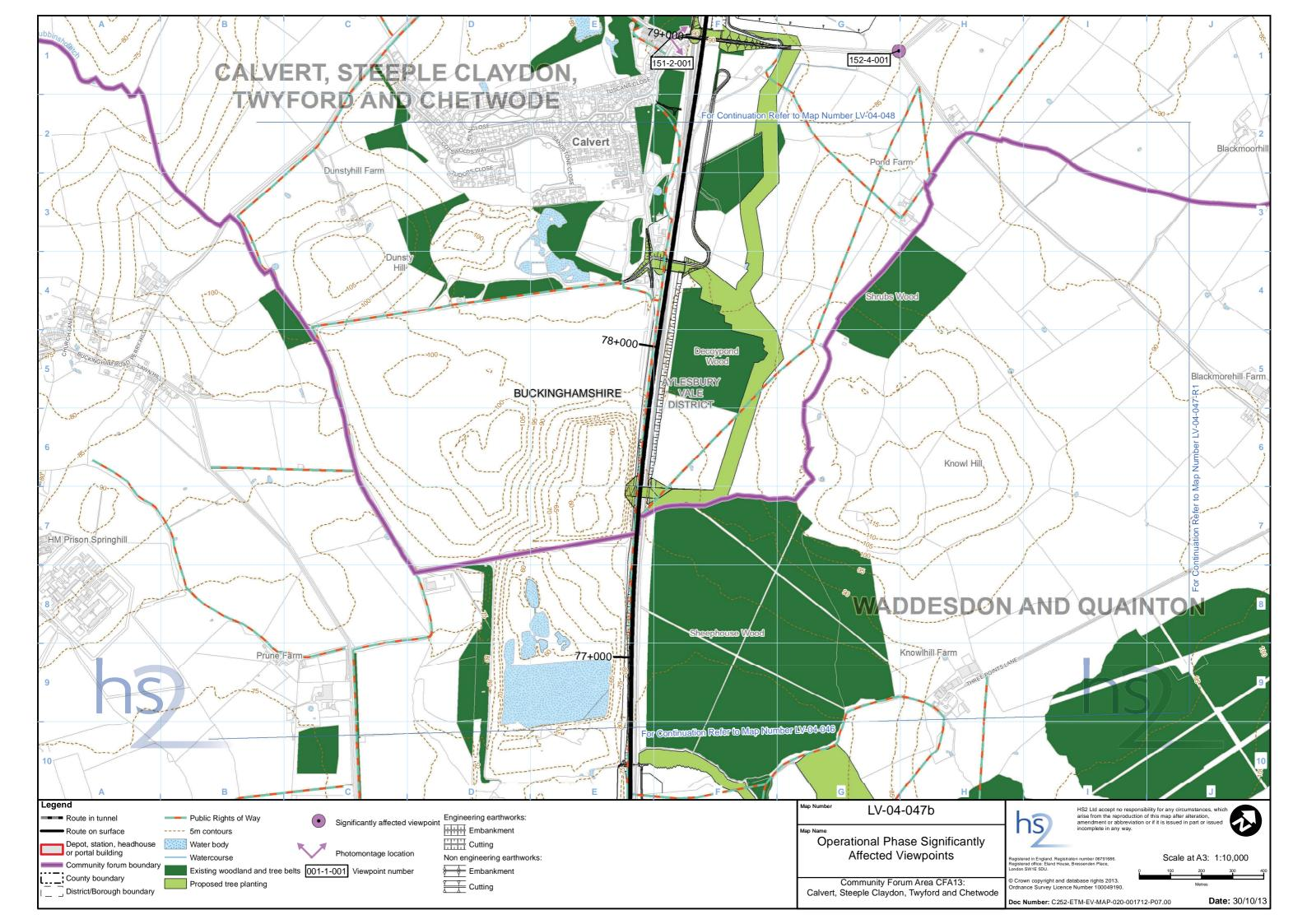
www.gov.uk/hs2

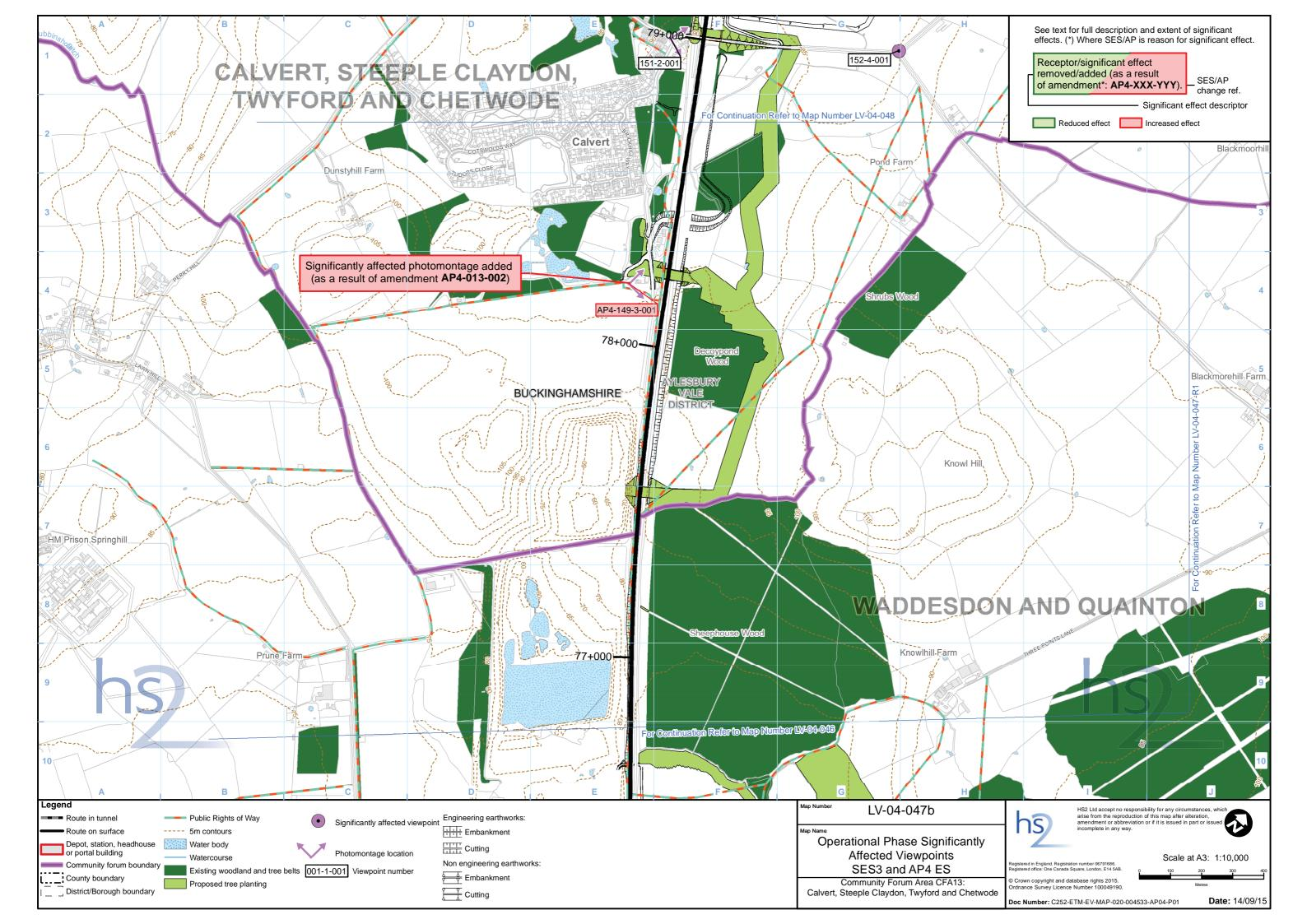












This page is left intentionally blank

High Speed Two (HS2) Limited One Canada Square

One Canada Square London E14 5AB

T 020 7944 4908 E hszenquiries@hsz.org.uk