Supplementary Environmental Statement 3 and


Additional Provision 4 Environmental Statement

Volume 2 Community forum area map book CFA24 Birmingham Interchange and Chelmsley Wood

October 2015

SES3 and AP4 ES 3.2.2.24

SES3 and AP4 ES – VOLUME 2



www.gov.uk/hs2

Supplementary Environmental Statement 3 and

Additional Provision 4 Environmental Statement

Volume 2 | Community forum area map book CFA24 Birmingham Interchange and Chelmsley Wood

October 2015

SES3 and AP4 ES 3.2.2.24





High Speed Two (HS2) Limited has been tasked by the Department for Transport (DfT) with managing the delivery of a new national high speed rail network. It is a non-departmental public body wholly owned by the DfT.

A report prepared for High Speed Two (HS2) Limited:



High Speed Two (HS2) Limited, One Canada Square, London E14 5AB

Details of how to obtain further copies are available from HS2 Ltd.

Telephone: 020 7944 4908

General email enquiries: HS2enquiries@hs2.org.uk

Website: www.gov.uk/hs2

Copyright © High Speed Two (HS2) Limited, 2015, except where otherwise stated.

High Speed Two (HS2) Limited has actively considered the needs of blind and partially sighted people in accessing this document. The text will be made available in full via the HS2 website. The text may be freely downloaded and translated by individuals or organisations for conversion into other accessible formats. If you have other needs in this regard please contact High Speed Two (HS2) Limited.



Printed in Great Britain on paper containing at least 75% recycled fibre.

Contents

Mapping explanatory notes

Data dictionary and definitions

Map series name	Map series description
	These maps show the land potentially required during construction
CT an Construction Dhace	requirements and infrastructure associated with construction of the
CT-05 – Construction Phase	construction phase arrangements for public access using Public Rig
	The base mapping shown on the maps is reflective of 2015 Ordnan
	These maps show permanent features, infrastructure, restored land
CT-o6 – Proposed Scheme	ecological mitigation associated with the Proposed Scheme.
	The base mapping shown on the maps is reflective of 2015 Ordnan

on, the construction features, access the Proposed Scheme. The maps also show the Rights of Way. ance Survey (OS) data. and, and areas for landscaping, screening and

ance Survey (OS) data.

Mapping explanatory notes

Structure of the HS2 Supplementary Environmental Statement 3 and Additional Provision 4 Environmental Statement

The Supplementary Environmental Statement 3 (SES3) and Additional Provision 4 Environmental Statement (AP4 ES) comprises:

- Non-technical summary (NTS). This provides a summary in non-technical language of the SES₃ (Part 1) and AP₄ ES (Part 2) and of any likely significant environmental effects, both beneficial and adverse, which are new or different to those reported in the High Speed 2 (HS2) Phase One Environmental Statement (ES) submitted to Parliament in November 2013 in support of the hybrid Bill ('the Bill') for Phase One of HS2 (hereafter referred to as 'the main ES') as updated by subsequent SES and AP ES documents;
- Volume 1: Introduction to the SES3 and AP4 ES. This introduces the supplementary environmental information and design changes included within the SES3 and amendments, which have resulted in the need to amend the Bill, within the AP4 ES. It also explains any changes to the scope, methodology, assumptions and limitations required for the environmental assessment;
- Volume 2: CFA reports and Map Books. These describe the supplementary environmental information and design changes included within the SES₃ (Part 1) and amendments within the AP₄ ES (Part 2). Any new or different likely significant environmental effects arising from these changes and amendments in each CFA, compared to those reported in the main ES, as updated by SES and SES2 documents (and SES3 for the AP4 amendments) are reported. The AP1, AP2 and AP3 amendments are also taken into account where relevant. In addition, the main local alternatives that have been considered are described, where relevant;
- Volume 3: Route-wide effects. This reports new or different likely significant route-wide effects arising from the supplementary environmental information and design changes included within the SES3 (Part 1) and amendments within the AP4 ES (Part 2) compared to those reported in the main ES as updated by SES and SES2 (and SES3 for the AP4 amendments). The AP1, AP2 and AP3 amendments are also taken into account where relevant;
- Volume 4: Off-route effects. This reports new or different likely significant off-route effects arising from the supplementary environmental information included within the SES3 and an amendment within the AP4 ES compared to those reported in the main ES as updated by SES and SES₂ (and SES₃ for the AP₄ amendment). The AP₁, AP₂ and AP₃ amendments are also taken into account where relevant;
- Volume 5: Appendices and Map Books. This contains environmental information and associated maps in support of the other volumes of the SES3 and AP4 ES; and
- Glossary of terms and list of abbreviations. This contains any new or different terms and abbreviations used throughout the SES and AP ES reports, compared to those included in the main ES. •

Copyright statements

Copyright statements are presented in the Data dictionary and definitions section at the front of the map book, due to limited space to include this on the individual maps themselves.

Ordnance Survey data

All maps produced as part of the SES3 and AP4 ES contain Ordnance Survey (OS) data. HS2 Ltd use the most up to date mapping available, where possible, supplied by the OS and as such, we cannot be held responsible for any inaccuracies within this data.

As part of our licence conditions, all digital maps carry a watermark.

Chainage

Most of the maps presented as part of the SES3 and AP4 ES have a chainage value shown next to the alignment. Chainage is presented on the maps in black font, in the form of XX+YYY. E.g. 77+000 or 158+500.

Chainage (known as reference chainage) is referenced from Euston Station, which is 0+000, and the value presented is in metres. E.g. 77+000 refers to the point, 77,000m, or 77km, from Euston Station. Chainage values increase in intervals dependant on the map scale. For maps at 1:50,000 scale chainage is shown at 5km intervals. For maps at 1:25,000 scale chainage is shown at 2km intervals. For maps at 1:10,000, 1:5,000 and 1:2,500 scales, chainage is shown at 1km intervals.

Chainage has been included on the maps as a useful tool for comparing different map sets showing the different environmental themes or engineering plans, due to map sets having different scales and therefore showing differing amounts of alignment on the map.

Map sheet layout

Each map in Volume 2 is presented twice, with the main ES map (published November 2013) on the left hand page and the SES3 and AP4 ES map on the right. For the CT-05 and CT-06 map series, the SES3 and AP4 ES map is annotated with different coloured clouds which highlight the areas of change. The coloured text box provides a brief description of the design change and amendment, and gives the SES3 and AP4 ES reference number. Only maps which have been amended as a result of the SES3 and AP4 ES are included within the map books. Other design changes which are within the existing limits of the Bill and do not result in new or different likely significant effects are also shown on the maps, but are not indicated by a cloud. The below table highlights the coloured clouds used, and their description.

Cloud / text box colour	Description
Blue	Design changes relating to the SES3 (Part 1 of each Volume 2 CFA report).
Red	Proposed amendments relating to AP4 (Part 2 of each Volume 2 CFA report).
Grey	Proposed amendments and design changes relating to previous APs and SESs, provided for reference.

Each Volume 5 map is annotated to describe the change to a receptor or significant effect, and to give the SES3 and AP4 ES reference number. For more detailed information about the SES3 and AP4 ES annotation, refer to the map series legend. Only maps which have been amended as a result of the SES3 and AP4 ES are included within the map book. Changes to receptors or significant effects relating to previous APs and SESs are also provided for reference.

Map orientation

The majority of the maps presented in these map books are presented with the railway alignment running horizontally across the page. The direction of travel to London would be following the alignment to the right hand side of the page, and the West Midlands to the left.

The exception to this, are map series LV-03 and LV-04, which present the alignment running from bottom to top of the page. This is to allow more of the modelled outputs to be shown at the appropriate map scale. In this instance, the direction of travel to London would be to the bottom of the page, and the West Midlands to the top.

Map books

In total there are 35 map books which make up the SES3 and AP4 ES, spread across volumes 2, 4 and 5. A list of the titles is provided below for reference.

Name	Name
Volume 2 Community forum area map book: CFA4 Kilburn (Brent) to Old Oak Common	Volume 2 Community forum area map book: CFA23 Balsall Common an
Volume 2 Community forum area map book: CFA5 Northolt Corridor	Volume 2 Community forum area map book: CFA24 Birmingham Interc
Volume 2 Community forum area map book: CFA6 South Ruislip to Ickenham	Volume 2 Community forum area map book: CFA25 Castle Bromwich a
Volume 2 Community forum area map book: CFA7 Colne Valley	Volume 2 Community forum area map book: CFA26 Washwood Heath t
Volume 2 Community forum area map book: CFA8 The Chalfonts and Amersham	Volume 4 Off-route effects map book
Volume 2 Community forum area map book: CFA9 Central Chilterns	Volume 5 Technical appendices map book: Agriculture, forestry and soil
Volume 2 Community forum area map book: CFA10 Dunsmore, Wendover and Halton	Volume 5 Technical appendices map book: Air quality
Volume 2 Community forum area map book: CFA11 Stoke Mandeville and Aylesbury	Volume 5 Technical appendices map book: Community
Volume 2 Community forum area map book: CFA12 Waddesdon and Quainton	Volume 5 Technical appendices map book: Cultural heritage
Volume 2 Community forum area map book: CFA13 Calvert, Steeple Claydon, Twyford and Chetwode	Volume 5 Technical appendices map book: Ecology
Volume 2 Community forum area map book: CFA14 Newton Purcell to Brackley	Volume 5 Technical appendices map book: Land quality
Volume 2 Community forum area map book: CFA15 Greatworth to Lower Boddington	Volume 5 Technical appendices map book: Landscape and visual
Volume 2 Community forum area map book: CFA16 Ladbroke and Southam	Volume 5 Technical appendices map book: Socio-economics
Volume 2 Community forum area map book: CFA17 Offchurch and Cubbington	Volume 5 Technical appendices map book: Sound, noise and vibration
Volume 2 Community forum area map book: CFA18 Stoneleigh, Kenilworth and Burton Green	Volume 5 Technical appendices map book: Traffic and transport
Volume 2 Community forum area map book: CFA19 Coleshill Junction	Volume 5 Technical appendices map book: Water resources
Volume 2 Community forum area map book: CFA20 Curdworth to Middleton	Volume 5 Technical appendices map book: Cross-topic appendix 1 - Cor
Volume 2 Community forum area map book: CFA22 Whittington to Handsacre	

nd Hampton-in-Arden
change and Chelmsley Wood
and Bromford
to Curzon Street
pils
ommitted developments


Supplementary Environmental Statement 3 and

Additional Provision 4 Environmental Statement

Volume 2 Data dictionary and definitions

October 2015

SES3 and AP4 ES – VOLUME 2



www.gov.uk/hs2

Data dictionary and definitions

Legend features	Definition	Source	Copyrigh
Balancing pond	The proposed location and extent of balancing ponds for drainage attenuation and infiltration. Outer boundary represents the perimeter.	High Speed Two (HS2) Ltd	
Chainage	Chainage (known as reference chainage) is referenced from Euston Station, which is 0+000, and the value presented is in metres. E.g. 77+000 refers to the point, 77,000m, or 77km, from Euston Station. Chainage values increase in intervals dependant on the map scale. For maps at 1:50,000 scale chainage is shown at 5km intervals. For maps at 1:25,000 scale chainage is shown at 2km intervals. For maps at 1:10,000, 1:5,000 and 1:2,500 scale chainage is shown at 1km intervals.	High Speed Two (HS2) Ltd	
	Chainage has been included on the maps as a useful tool for comparing different map sets showing the different environmental themes or engineering plans, due to map sets having different scales and therefore showing differing amounts of alignment on the map.		
Community forum boundary	The Environmental Statement has been split into 26 sections called Community Forum Areas.	High Speed Two (HS2) Ltd	© Crown Ordnance Publicatio
Construction traffic route	Public highways which may be used for HGV construction traffic.	High Speed Two (HS2) Ltd	
County boundary	County boundaries from Ordnance Survey boundary mapping.	Ordnance Survey	© Crown Ordnance Publicatio
Depot, station, headhouse or portal building	Extends to cover operational footprint of each depot and station and the footprint of each tunnel vent shaft and headhouse at surface level. Excludes any ancillary buildings associated with these structures.	High Speed Two (HS2) Ltd	
District/Borough boundary	Ordnance Survey local authority boundary mapping.	Ordnance Survey	© Crown Ordnance Publicatic
Ditches – new	The proposed location and extent of drainage ditches.	High Speed Two (HS2) Ltd	
Ecological mitigation pond	Ponds whose primary function is to provide ecological mitigation. This could be a standalone pond or part of a wider wetland habitat creation plan.	High Speed Two (HS2) Ltd	
Electricity substation	Includes all auto-transformers and feeder stations.	High Speed Two (HS2) Ltd	
Engineering earthworks	Engineering (structural) earthworks which include railway slopes and crossings (roads etc.).	High Speed Two (HS2) Ltd	
Existing public right of way (PRoW)	See Public Rights of Way.	See Public Rights of Way.	See Publi
Existing watercourse	See Watercourse.	See Watercourse.	See Wate
Grassed areas	Any other area grassed not included in landscaped earthworks or ecological habitat.	High Speed Two (HS2) Ltd	
Grassland habitat creation	Soft landscape design that can include any seeded areas for the purpose of creating grassland except for the engineering earthworks.	High Speed Two (HS2) Ltd	
Hedgerow habitat creation	Ecological mitigation to provide new hedgerow planting,	High Speed Two (HS2) Ltd	

ght

wn copyright. Reproduced by permission of nce Survey Licence Number 100049190. Year of ation 2015.

wn copyright. Reproduced by permission of nce Survey Licence Number 100049190. Year of ation 2015.

wn copyright. Reproduced by permission of nce Survey Licence Number 100049190. Year of ation 2015.

olic Rights of Way. Itercourse.

Legend features	Definition	Source	Copyrigh
	connectivity enhancements to existing areas and areas for		
	ecological management. This level does not include screening		
	planting for visual mitigation purposes.		
HS ₂ Access road	Access road to HS2 infrastructure such as electricity substations,	High Speed Two (HS2) Ltd	
	balancing ponds and maintenance access points to the railway.		
	Provision of land to attenuate or infiltrate overland flows at or		
	beyond the HS2 railway boundaries; for example, where existing		
Land drainage area	land drainage systems are altered by the HS2 works, where the	High Speed Two (HS2) Ltd	
	existing landform is reshaped by landscape earthworks or where		
	surface water from third party land is intercepted by the HS2		
	perimeter drainage system.		
	Boundary defining the maximum possible extent of construction		
	works required to build HS2 as far as the current level of design		
Land potentially required during construction	allows. This only covers surface works and includes all tunnel	High Speed Two (HS2) Ltd	
Land potentially required doring construction	portals, vent shafts and headhouses, but does not apply to wholly		
	tunnelled sections or to air rights. It also encompasses associated		
	highway, access, drainage and utility works.		
Landscape earthworks	Landscape earthworks to provide permanent landscape, visual or	High Speed Two (HS2) Ltd	
	acoustic mitigation.		
Landscape mitigation planting (scrub / woodland)	Screening planting, using woodland, for visual mitigation and	High Speed Two (HS2) Ltd	
	landscape integration purposes.	· ···g····ep···e	
Main construction compound	Main Construction Compounds in which main contractors offices	High Speed Two (HS2) Ltd	
	and welfare facilities will be located.	· ···g····ep···e	
	Represents all new major utility installations (included in the		
Main utility works	hybrid Bill) and also modifications to existing utilities required to	High Speed Two (HS2) Ltd	
	construct the scheme. Includes water, electricity,	· · · · · · · · · · · · · · · · · · ·	
	telecommunications and gas.		
New, diverted or realigned PRoW	New, realigned or diverted Public Rights of Way (PRoW).	High Speed Two (HS2) Ltd	
	Denotes fence-style barriers provided as part of the noise		
	mitigation measures. Note that other noise barriers have also		
Noise fence barrier	been included in the form of landscaping and engineering	High Speed Two (HS2) Ltd	
	cuttings - see the SV map series for more detail on noise		
	mitigation.		
	Public realm:		
	Specifically provided to show areas to be used for public realm.		
	This layer is mainly associated with station sites and is to be used		
Dublis vertex (Devils consent or second states and	to indicate general areas for designed soft and hard landscaping.	Lich Crossel Two (UC 2014)	
Public realm/Replacement community facility	Deale constant community for effet	High Speed Two (HS2) Ltd	
	Replacement community facility:		
	Area of land for the provision of a permanent replacement		
	community facility, such as a playground, community centre or		
	activity centre.	Dualinghomaking County Council	
	Public rights of way are highways which can be used for the	Buckinghamshire County Council	© Crown
	following purposes:	Birmingham City Council	Ordnance
Public Dights of Wow	- Footpaths - pedestrians only Bridleways - pedestrians - suslists and equestrians	Coventry City Council	Publicati
Public Rights of Way	- Bridleways - pedestrians, cyclists and equestrians	City of Westminster	Th:
	- Restricted byways - as bridleways plus non-motorised vehicles	Hertfordshire County Council	This map
	- Byways open to all traffic.	London Borough of Brent	the perm
	Definitive Map data supplied by surveying authorities (i.e. county	London Borough of Camden	Controlle

ght	_

wn copyright. Reproduced by permission of Ince Survey Licence Number 100049190. Year of ation 2015.

nap is based upon Ordnance Survey material with ermission of Ordnance Survey on behalf of the oller of Her Majesty's Stationary Office © Crown

Legend features	Definition	Source	Copyrigh
	councils, London Boroughs and metropolitan borough councils in the West Midlands).	London Borough of Ealing London Borough of Hammersmith & Fulham London Borough of Hillingdon Northamptonshire County Council Oxfordshire County Council Royal Borough of Kensington & Chelsea Solihull Metropolitan Borough Council Staffordshire County Council Warwickshire County Council	Copyright Copyright proceedir No. 10002 County Co © Copyrig
Rail alignment	Longitudinal geometry of the tracks consisting of a series of straights and curves.	High Speed Two (HS2) Ltd	
Rail alignment formation	The space required to accommodate the railway infrastructure which typically includes the tracks, overhead line equipment, drainage, lineside access paths and cable routes for electrification and communication systems.	High Speed Two (HS2) Ltd	
Replacement floodplain storage	Provision of storage to replace floodplain occupied by the Proposed Scheme. Equivalent storage is provided for events up to the 1 in 100 (1%) annual probability event with an allowance for climate change.	High Speed Two (HS2) Ltd	
Returned to suitable development use	Post construction land will be reinstated to enable potential future development.	High Speed Two (HS2) Ltd	
Satellite construction compound	Represents satellite construction compounds which serve local works for major construction elements within a main contract.	High Speed Two (HS2) Ltd	
Stopped-up PRoW	Public rights of way that will be closed due to construction of the scheme.	High Speed Two (HS2) Ltd	
Sustainable placement	Sustainable placement: the on-site placement for disposal of surplus excavated material to avoid causing environmental effects (e.g. transport) that would otherwise be associated with the off-site disposal of that material. "On-site" in this context means within the land required for the purposes of the Proposed Scheme and "off-site" means external land (or landfill site) which is not specifically required for the purposes of the Proposed Scheme.	High Speed Two (HS2) Ltd	
Temporary highway diversion / realignment	Indicative temporary highway diversion layouts during the construction phase.	High Speed Two (HS2) Ltd	
Temporary material stockpile	Represents temporary stockpiling of topsoil, subsoil and other excavated materials to be used for reinstatement purposes, and also stockpile areas for managing movement of excavated materials during construction.	High Speed Two (HS2) Ltd	
Temporary PRoW diversion / realignment	Indicative temporary diversions to public rights of way as a result of construction of the scheme. These will vary depending on construction phase and local conditions.	High Speed Two (HS2) Ltd	
Temporary replacement community facility	Area of land for the provision of a temporary replacement community facility, such as a playground, community centre or activity centre, whilst construction works are in progress.	High Speed Two (HS2) Ltd	
Tunnel portal	The footprint of a tunnel portal.	High Speed Two (HS2) Ltd	
Tunnels external extent	The external excavated extent of each tunnel bore.	High Speed Two (HS2) Ltd	
Watercourse	The Detailed River Network (DRN) is the only large-scale, accurate and fully attributed digital river centreline covering	Environment Agency	© Enviror 2015. All 1

	-
	L .
ı	nT.
4	116
,	-

ight. Unauthorised reproduction infringes Crown ight and may lead to prosecution or civil edings. Buckinghamshire County Council Licence 20021529, 2012. Copyright Buckinghamshire y Council.

right Coventry	City Council
----------------	--------------

hamptonshire County Council

ronment Agency copyright and/or database right All rights reserved.

Legend features	Definition	Source	Copyrigh
	England and Wales.		
Watercourse diversion	Includes rivers, streams, ditches and other open channels, diversions to these, together with any new culverts required.	High Speed Two (HS2) Ltd	
Wetland habitat creation	Ecological mitigation area to provide new wetland habitat creation, enhancements to existing areas and areas for ecological management. This level does not include screening planting for visual mitigation purposes.	High Speed Two (HS2) Ltd	
Woodland habitat creation	Ecological mitigation area to provide new woodland planting, connectivity enhancements to existing areas and areas for ecological management. This level does not include screening planting for visual mitigation purposes.	High Speed Two (HS2) Ltd	

ght

This page is left intentionally blank


Supplementary Environmental Statement 3 and

Additional Provision 4 Environmental Statement

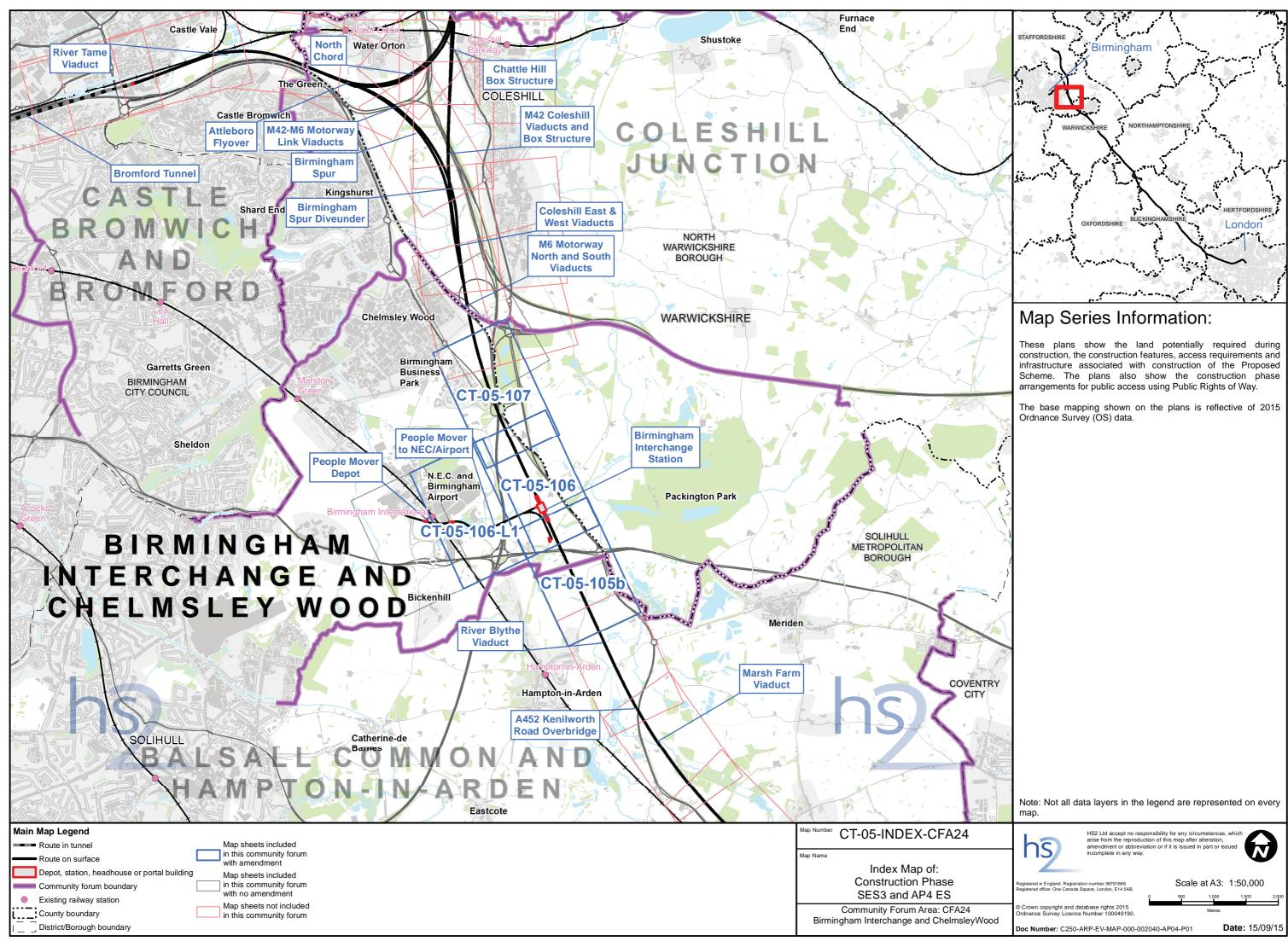
Volume 2 CT-05 - Construction Phase CT-06 - Proposed Scheme

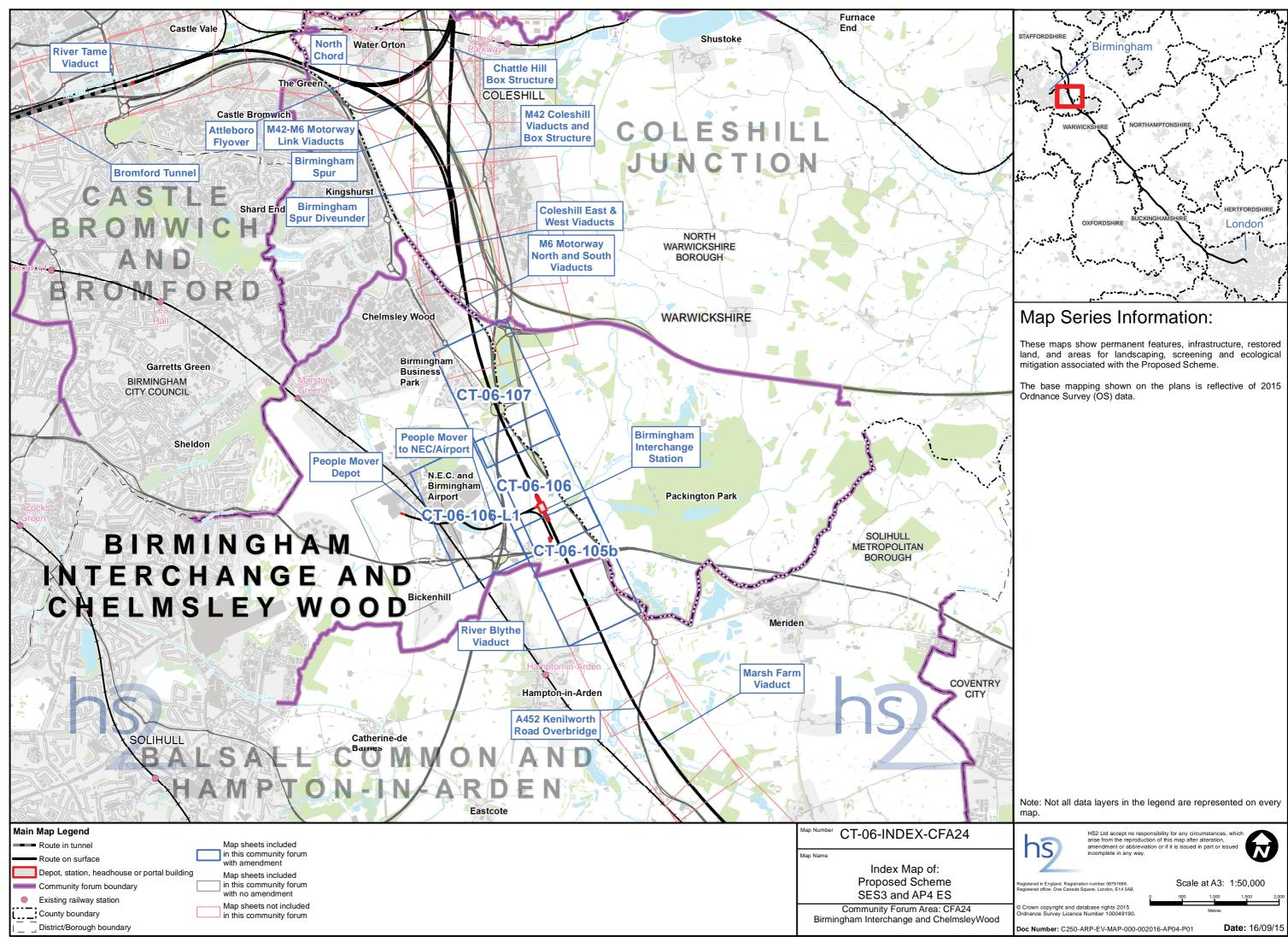
October 2015

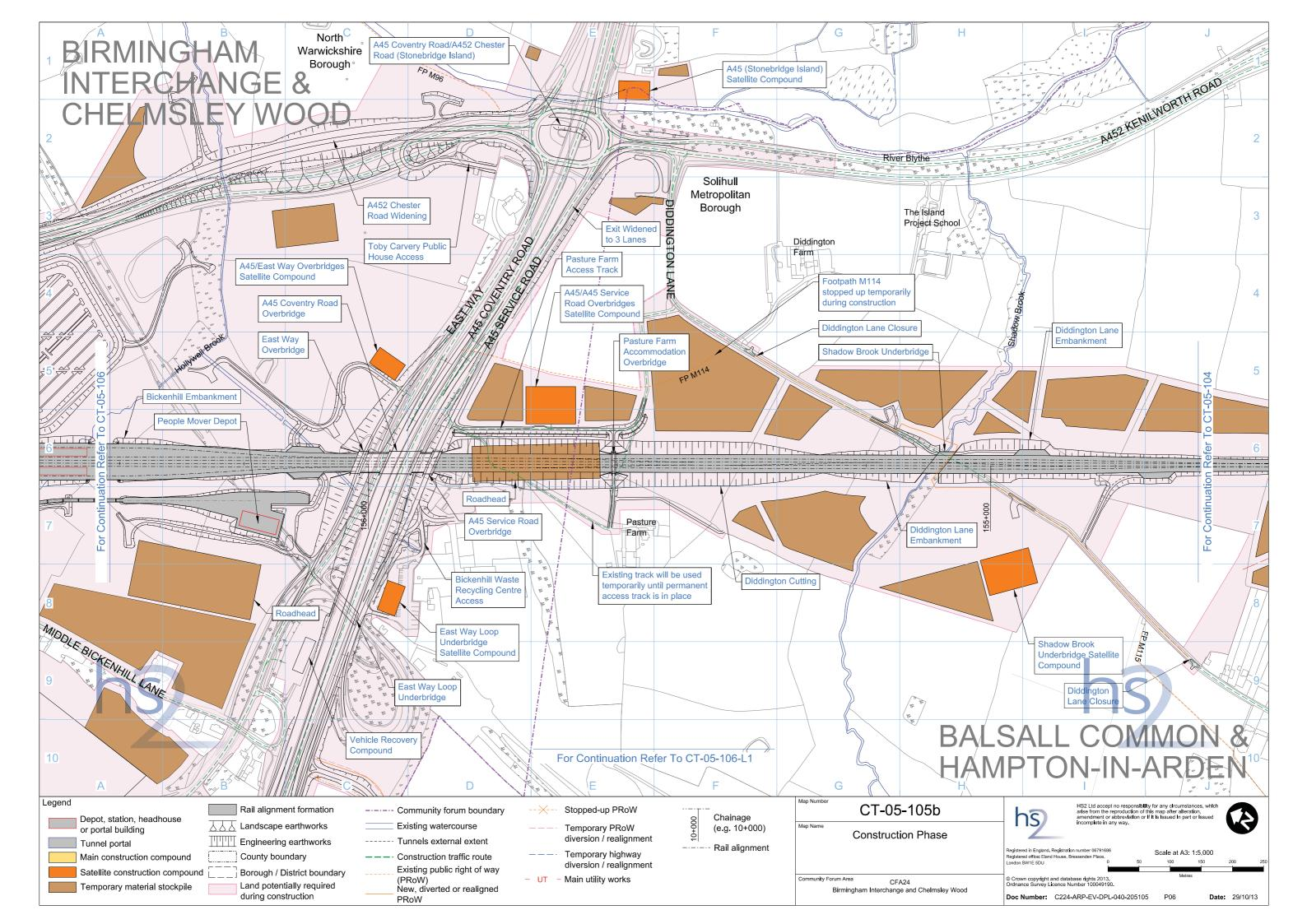
SES3 and AP4 ES – VOLUME 2

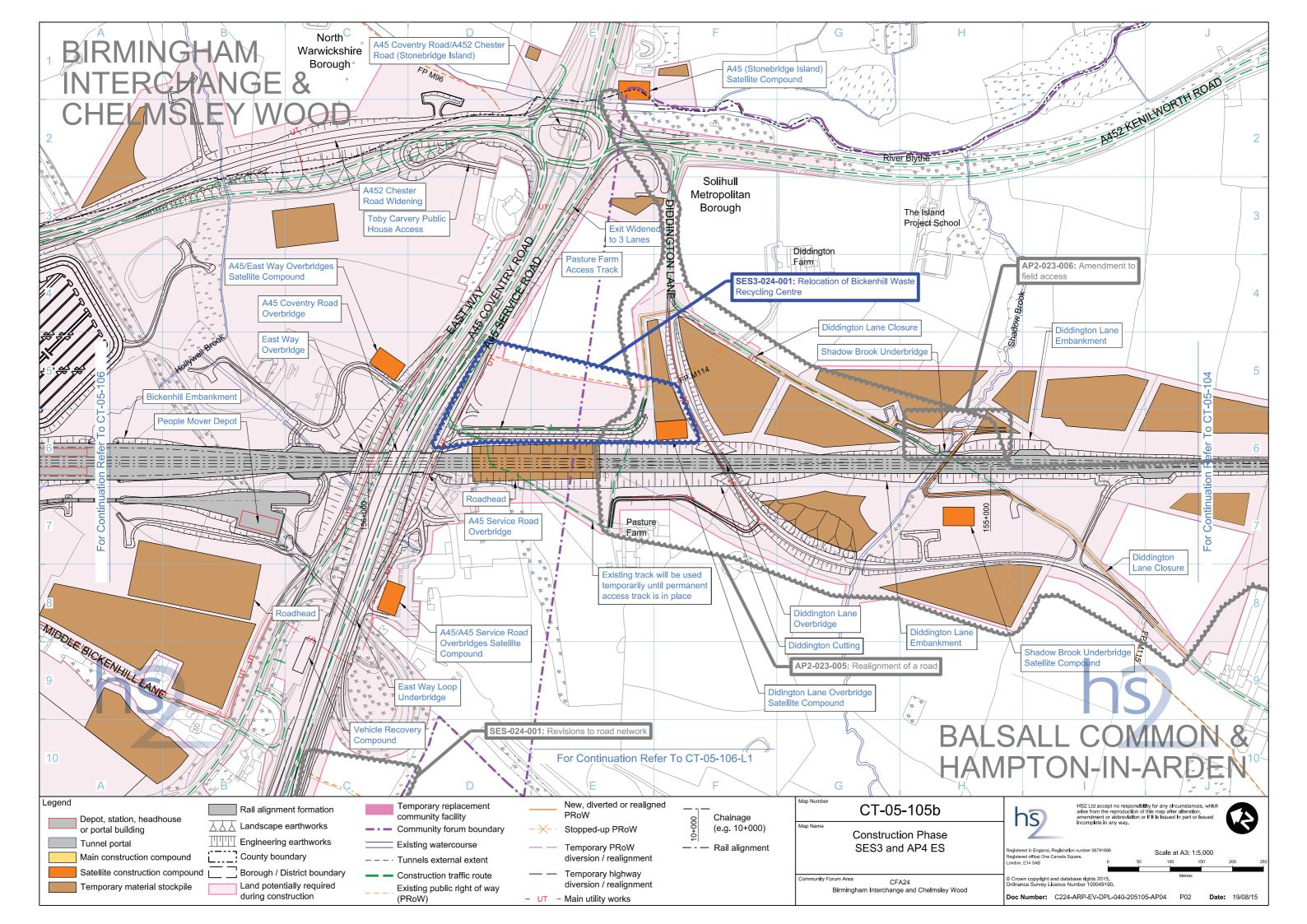


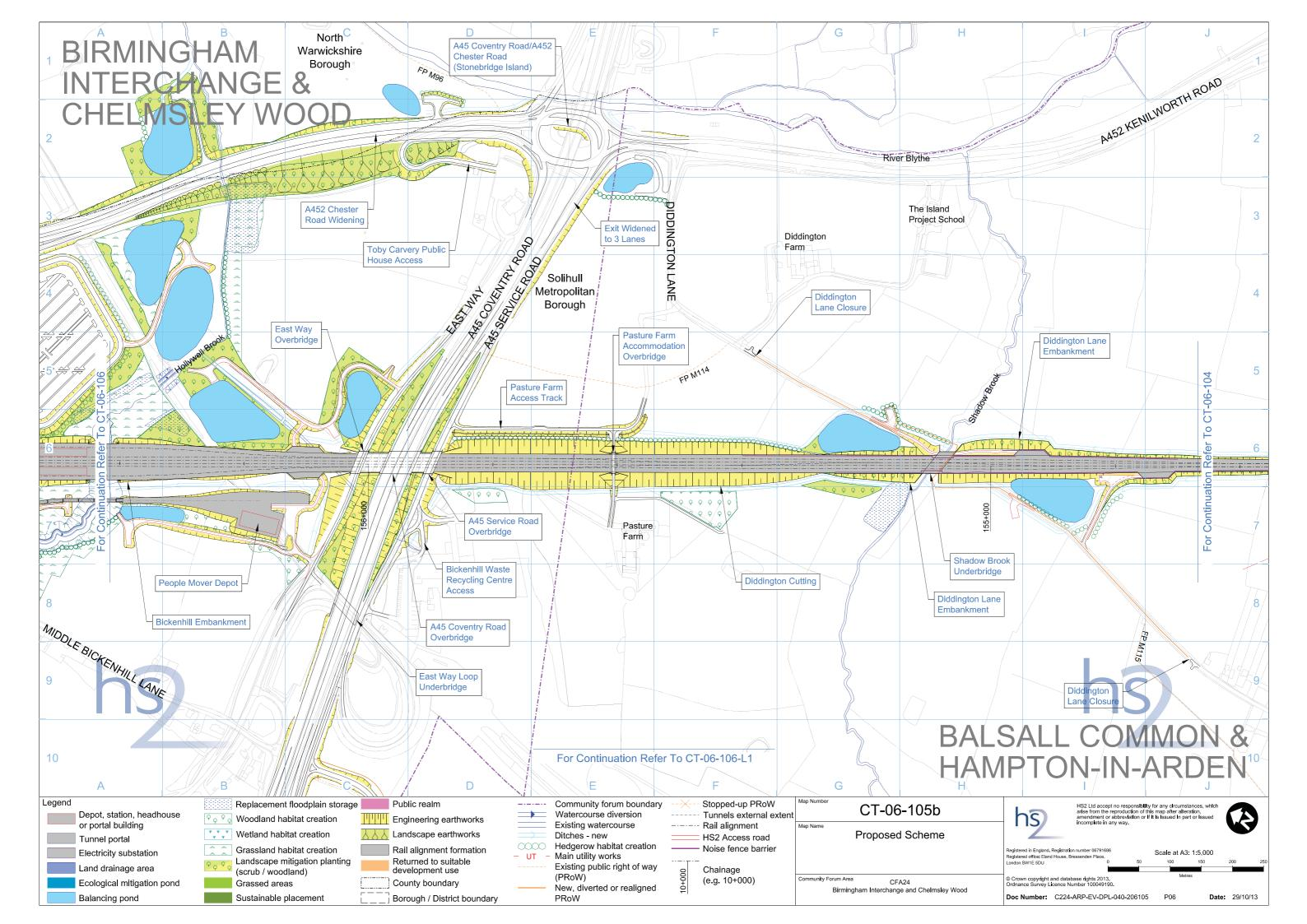
www.gov.uk/hs2

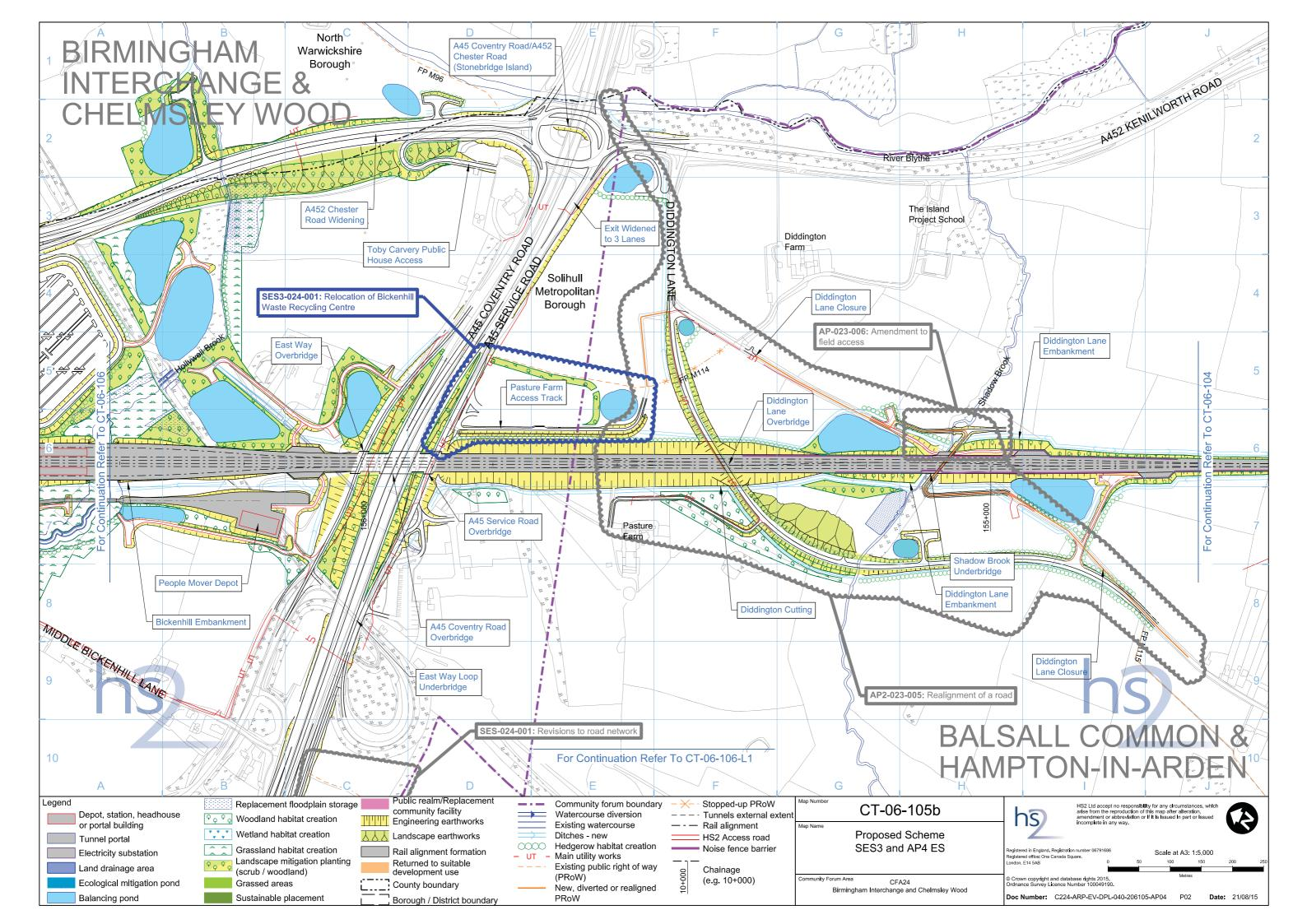


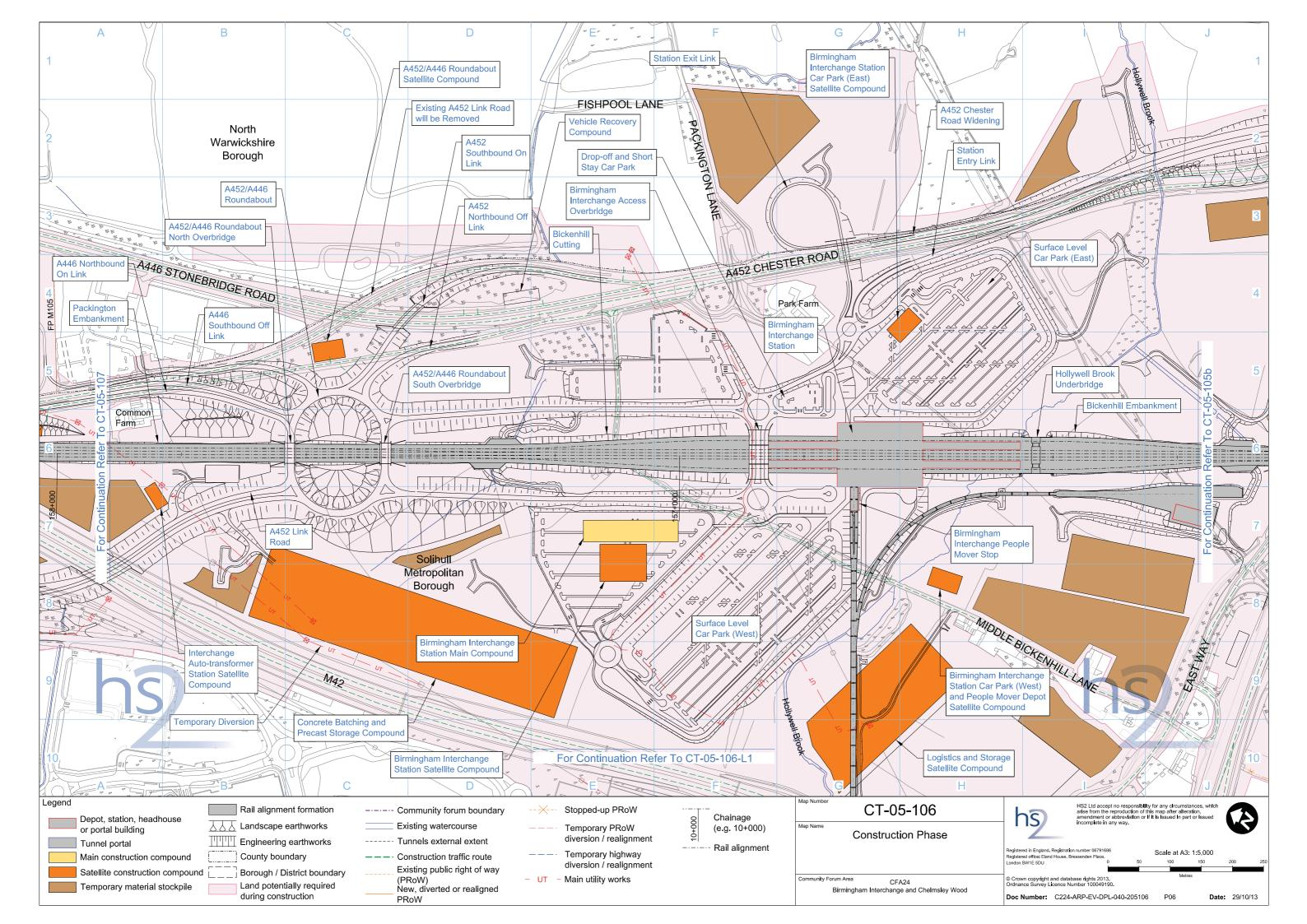


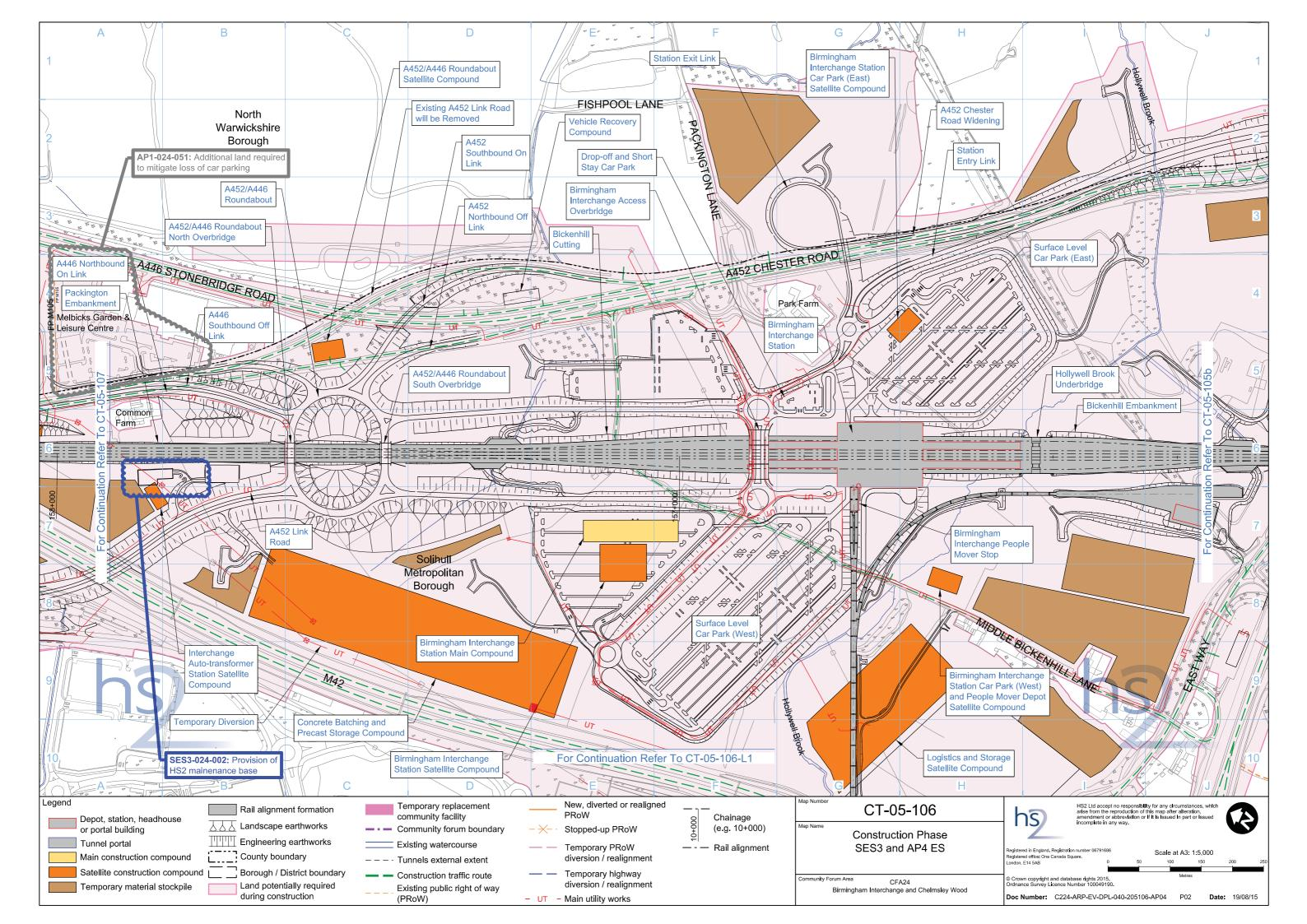


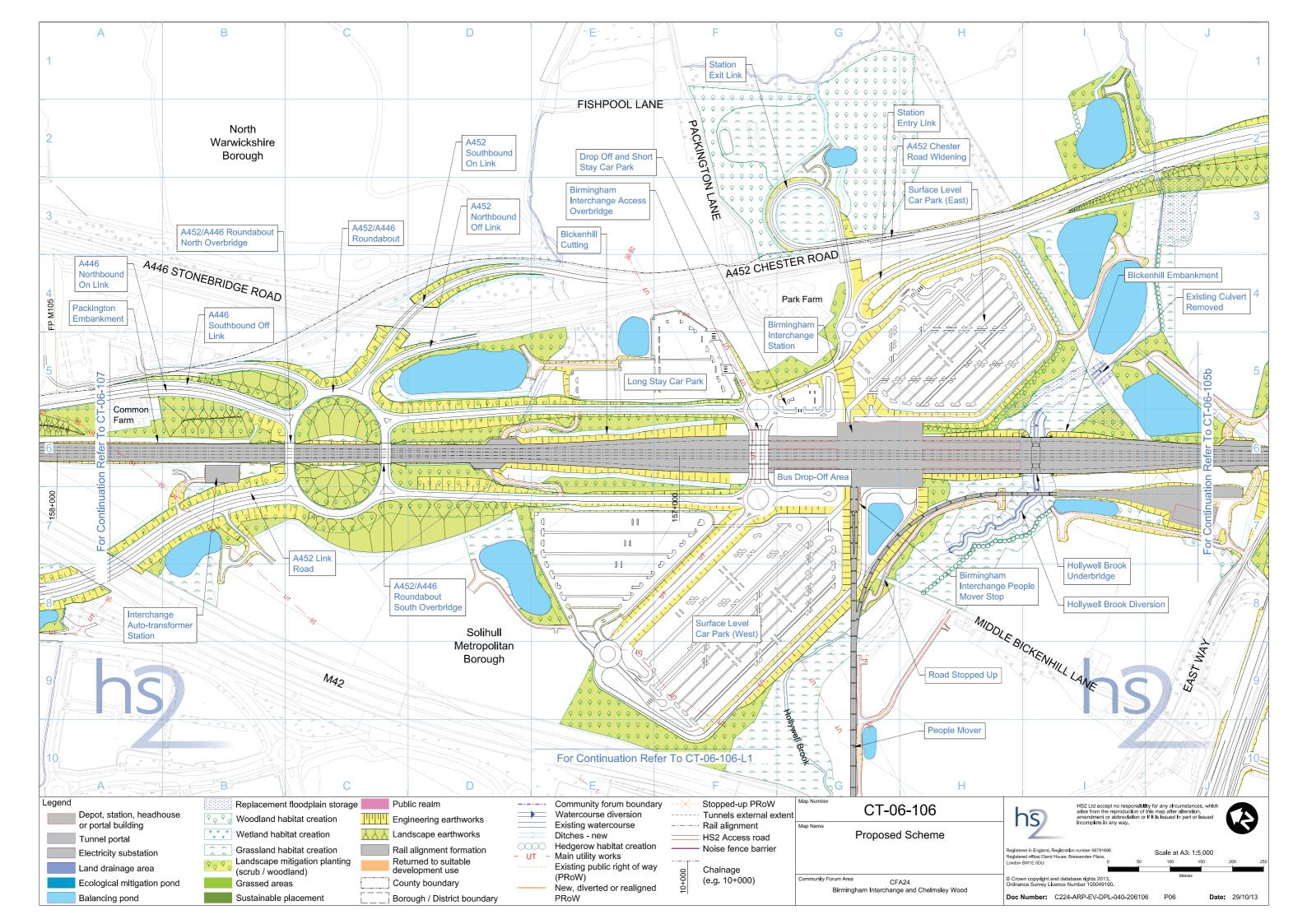


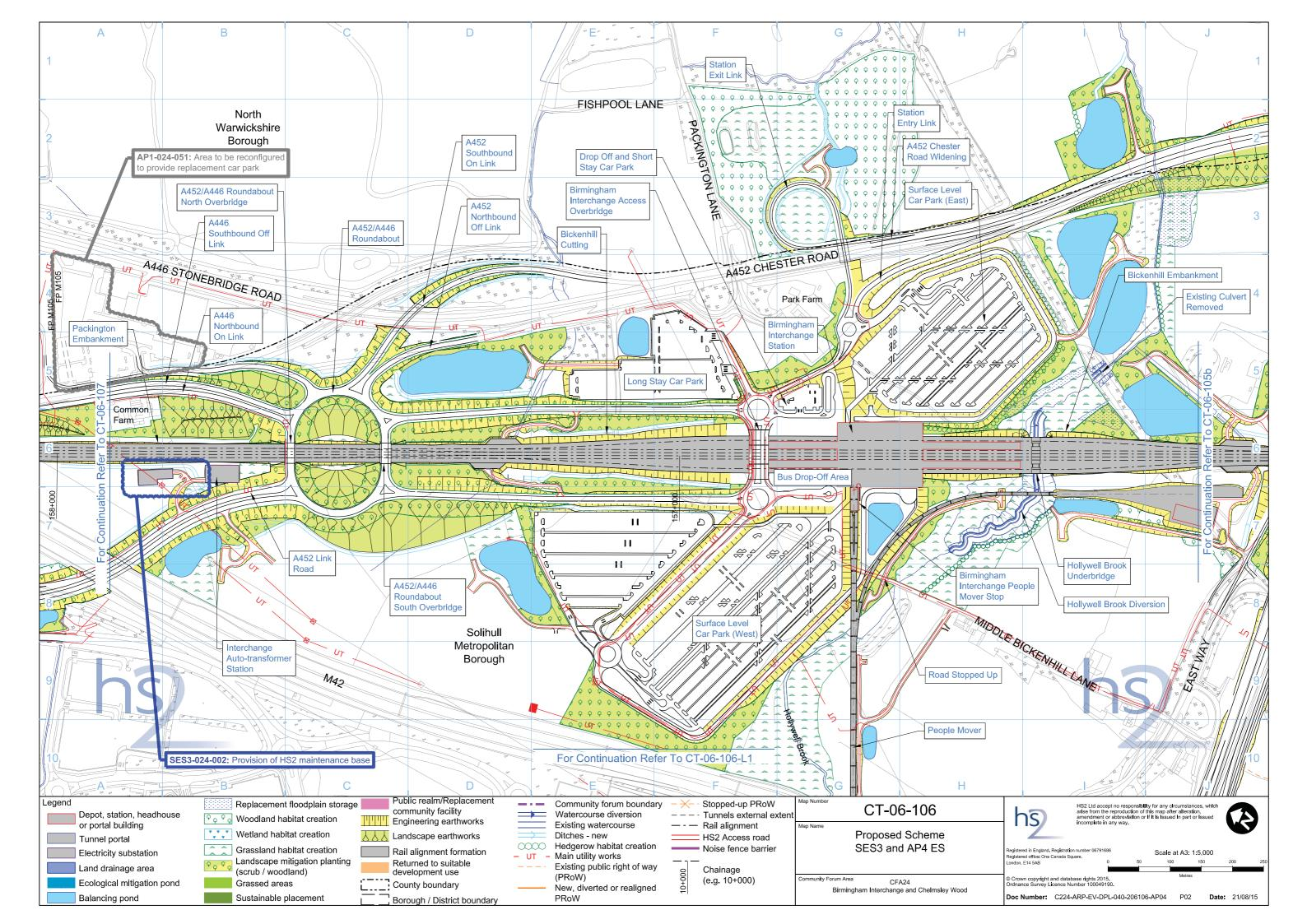


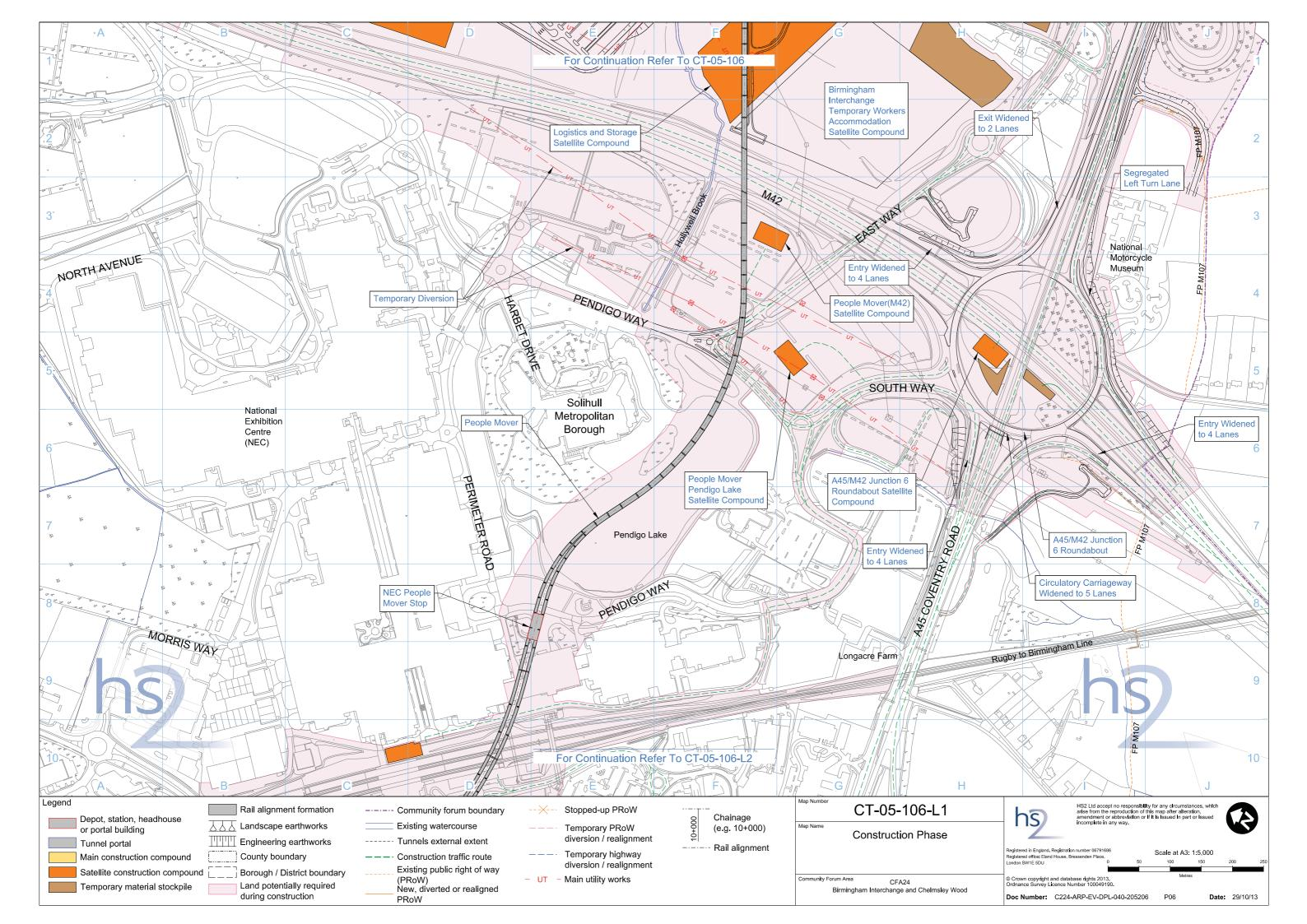


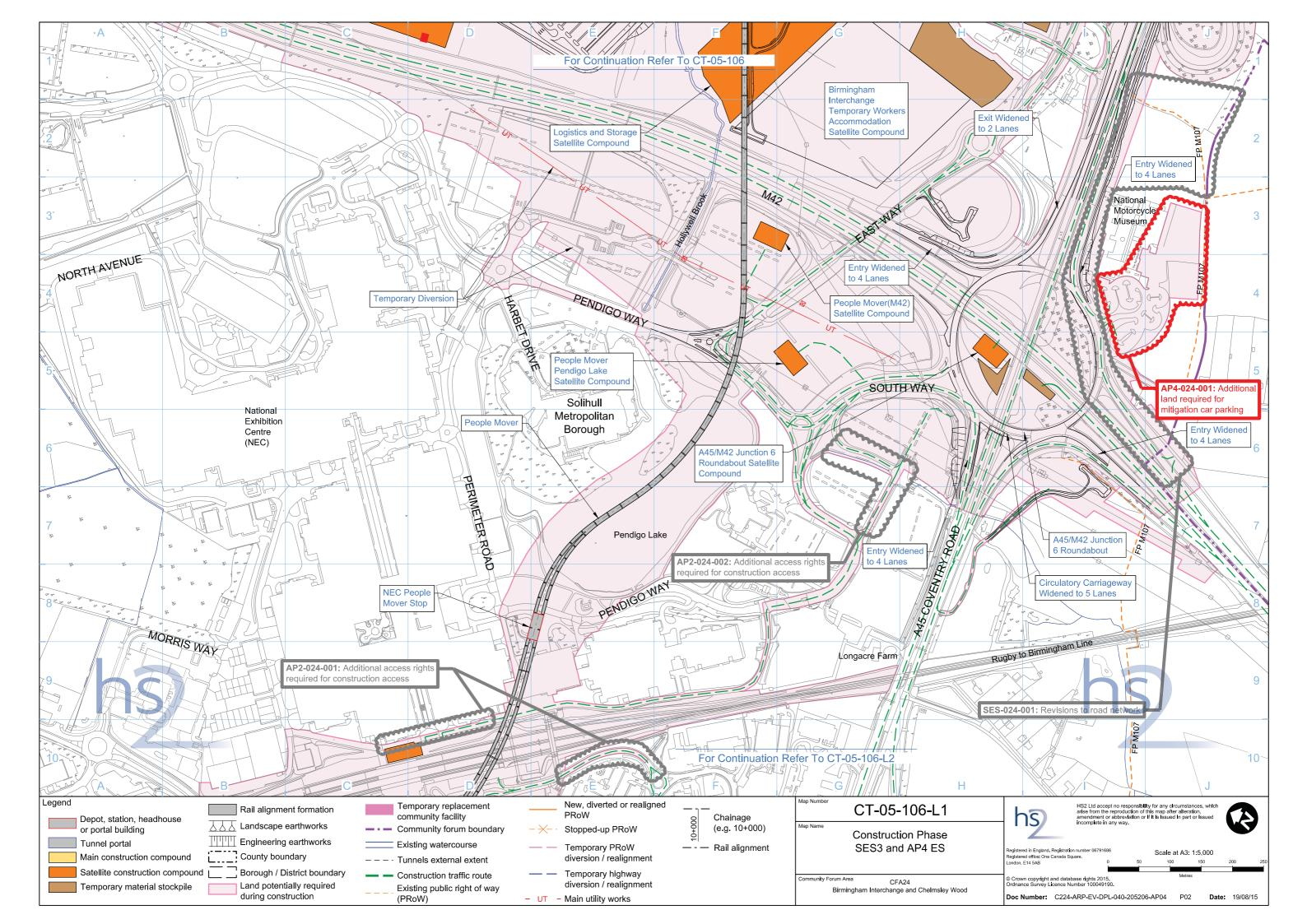


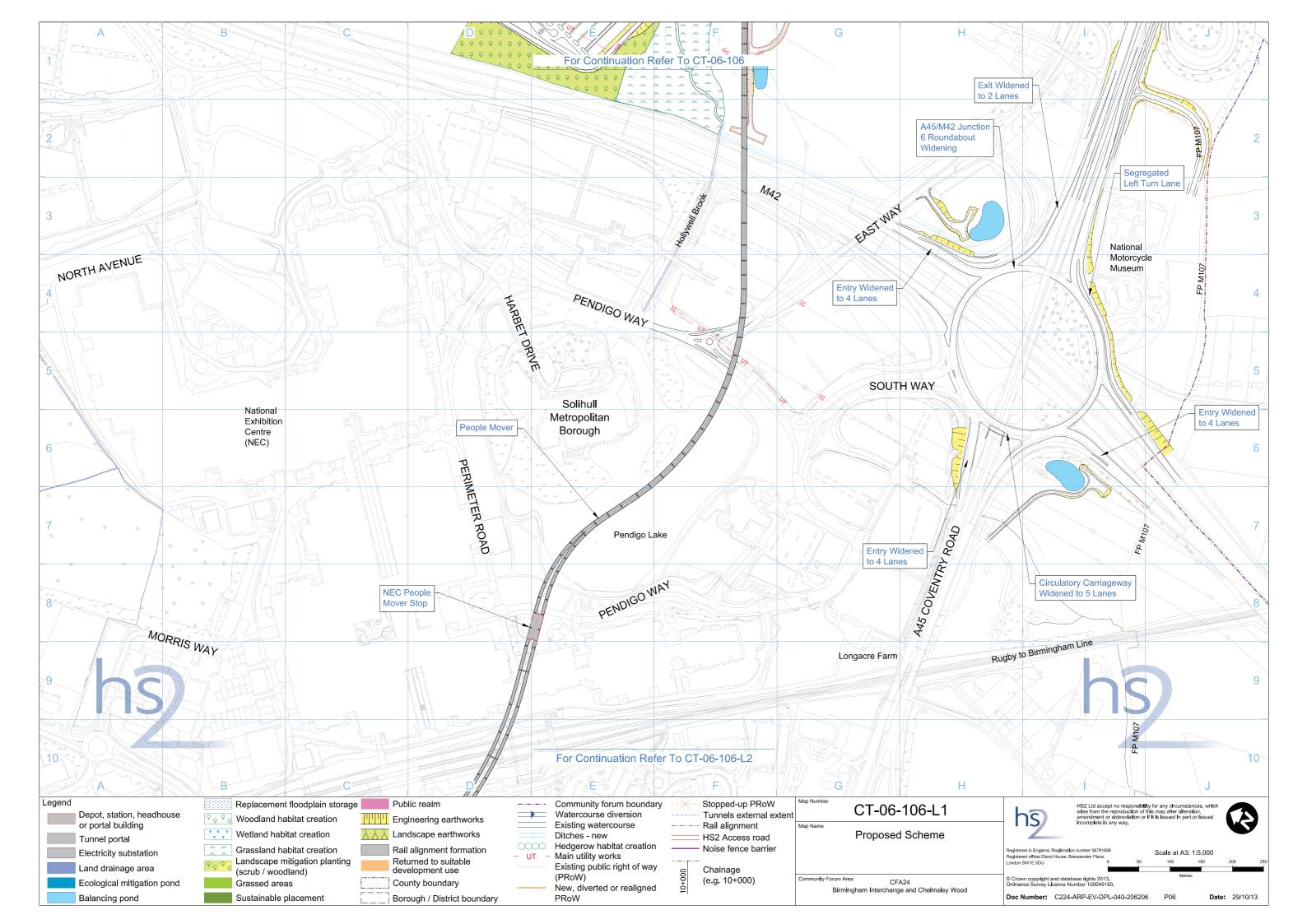


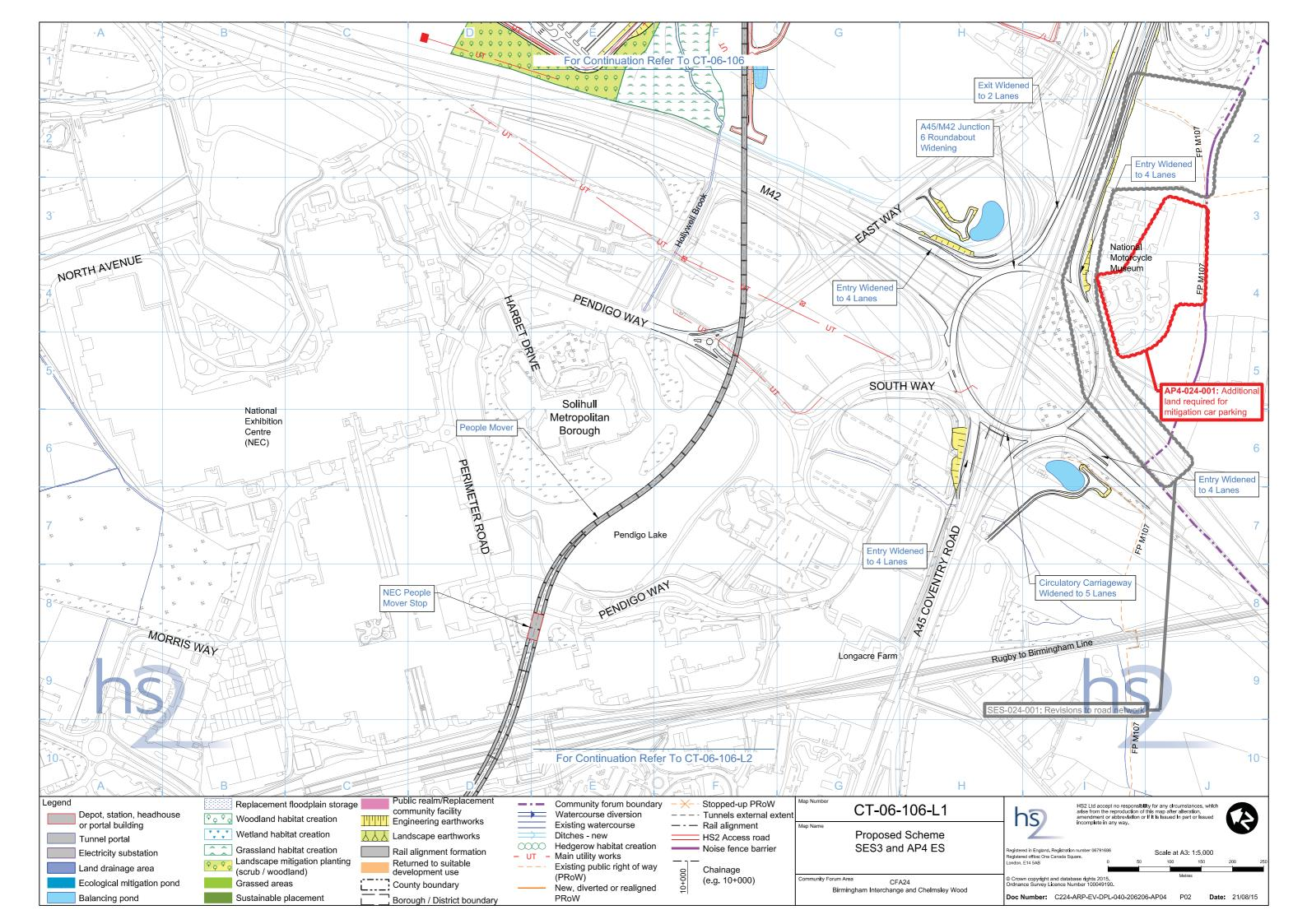


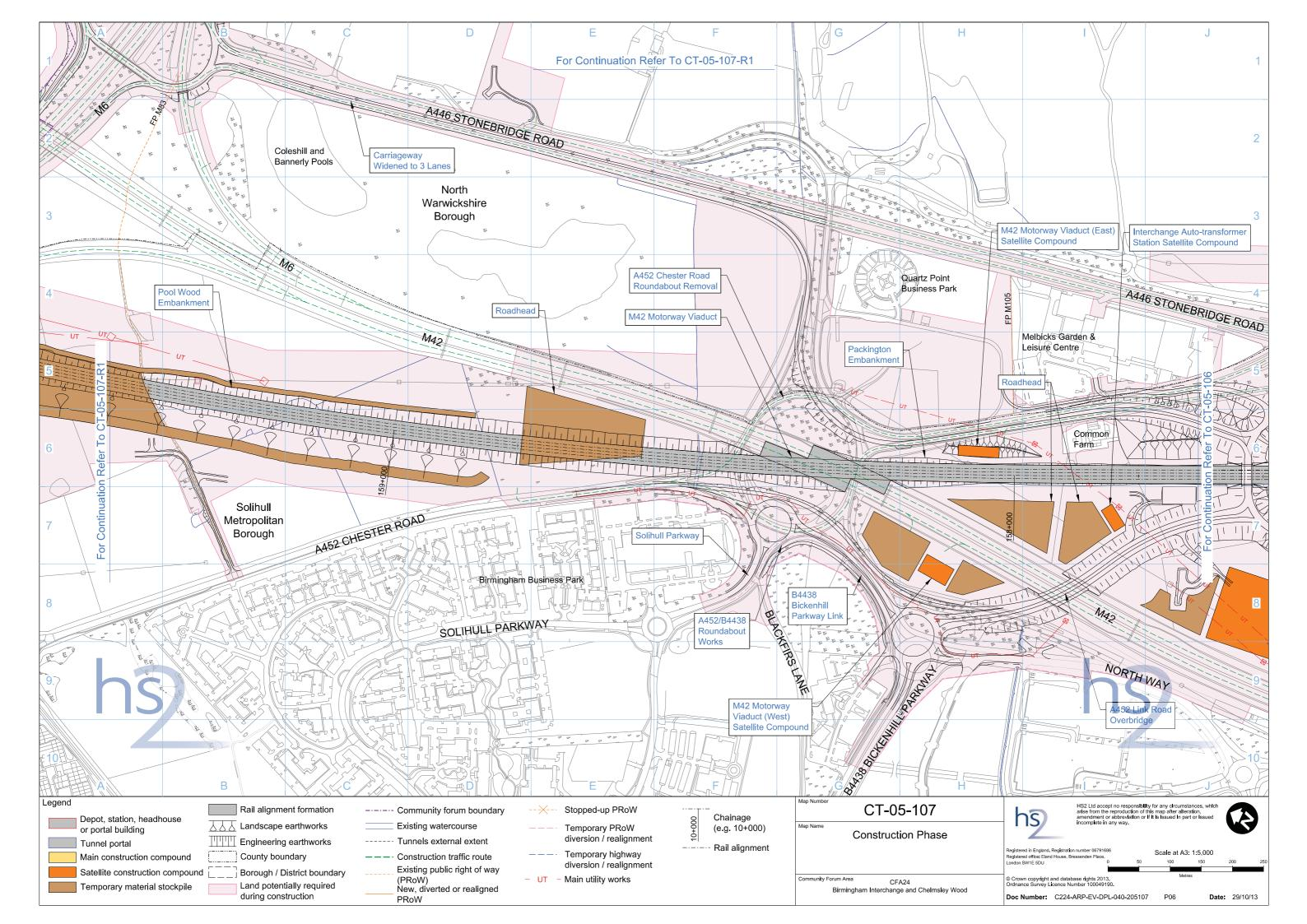


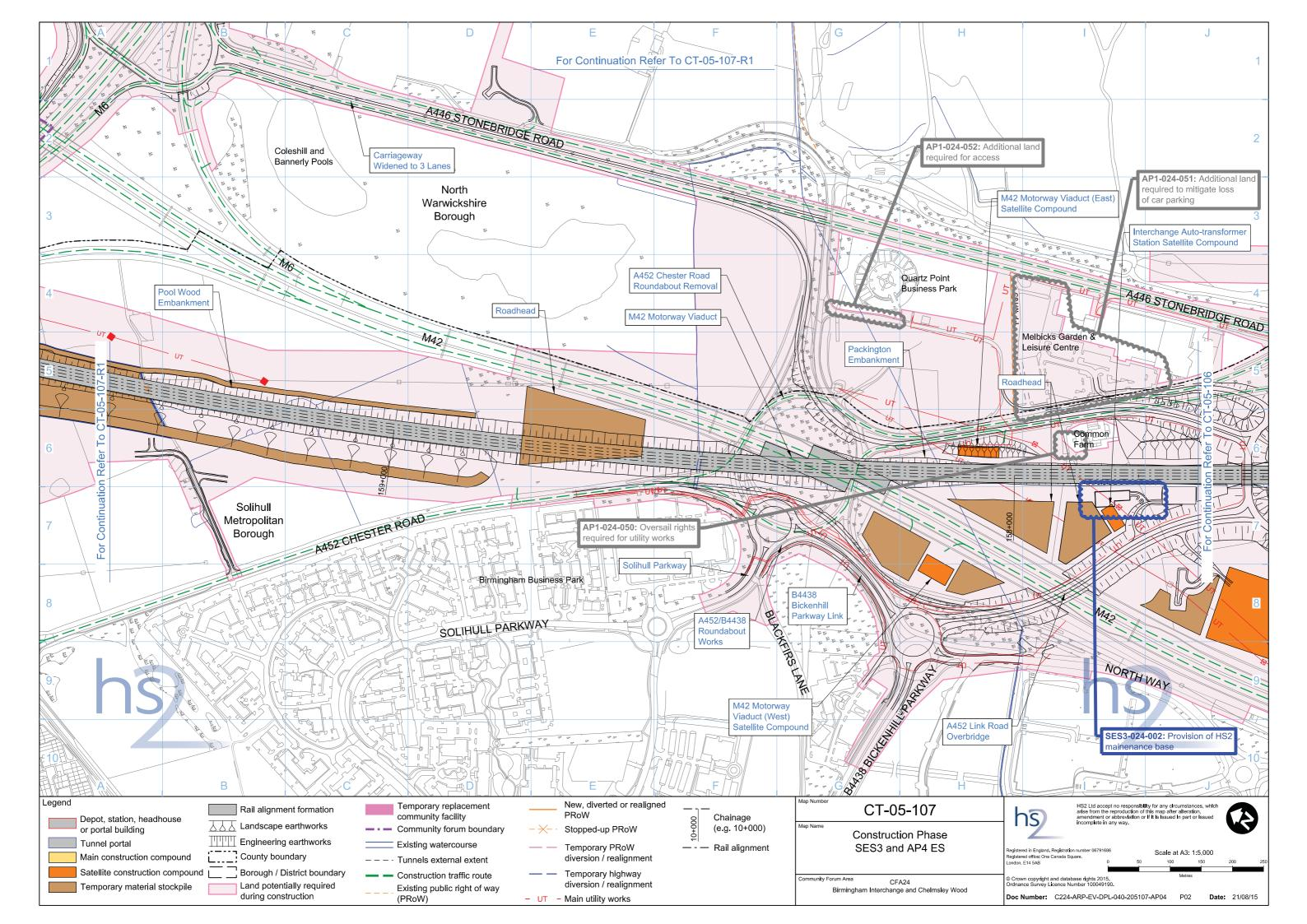


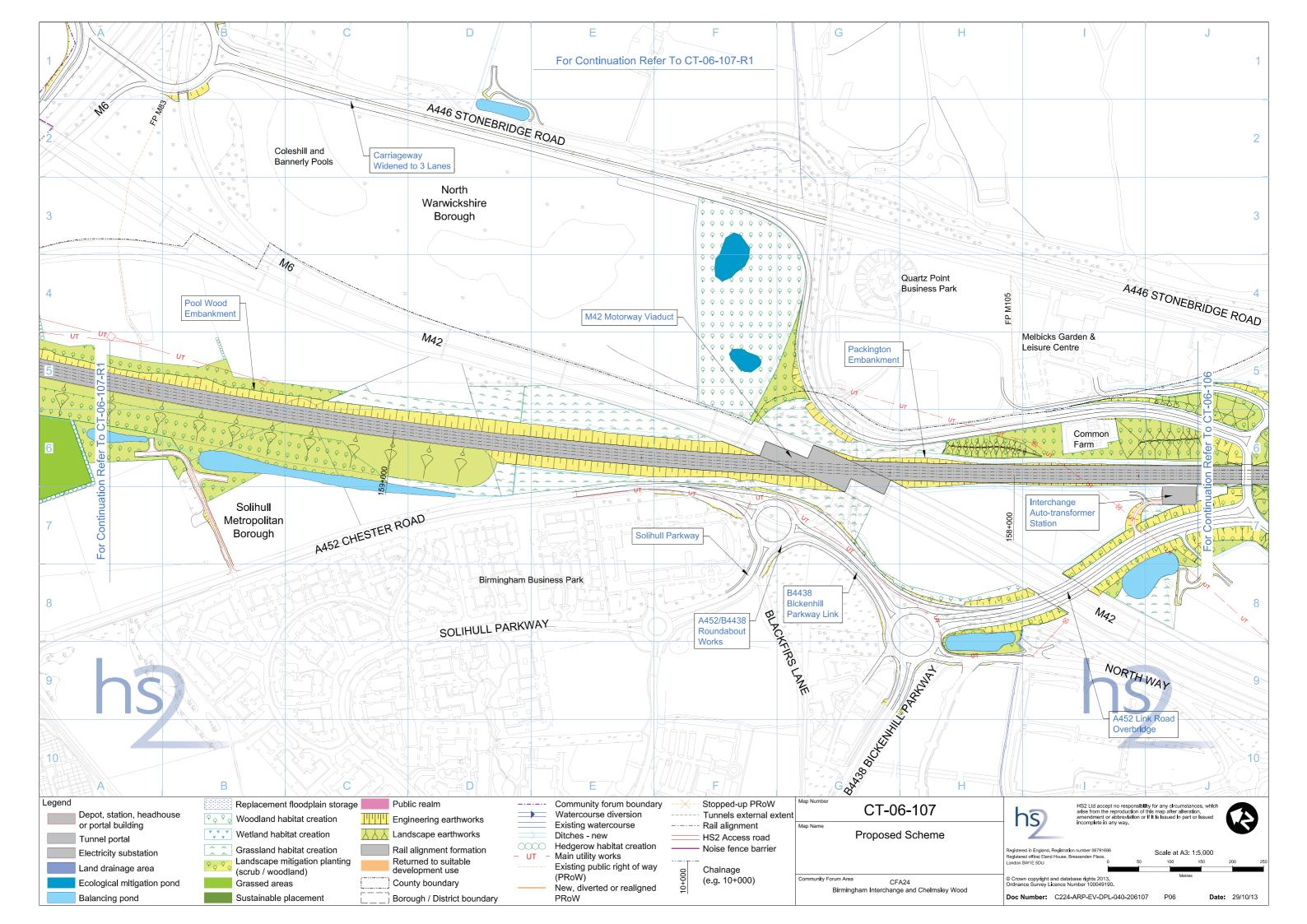


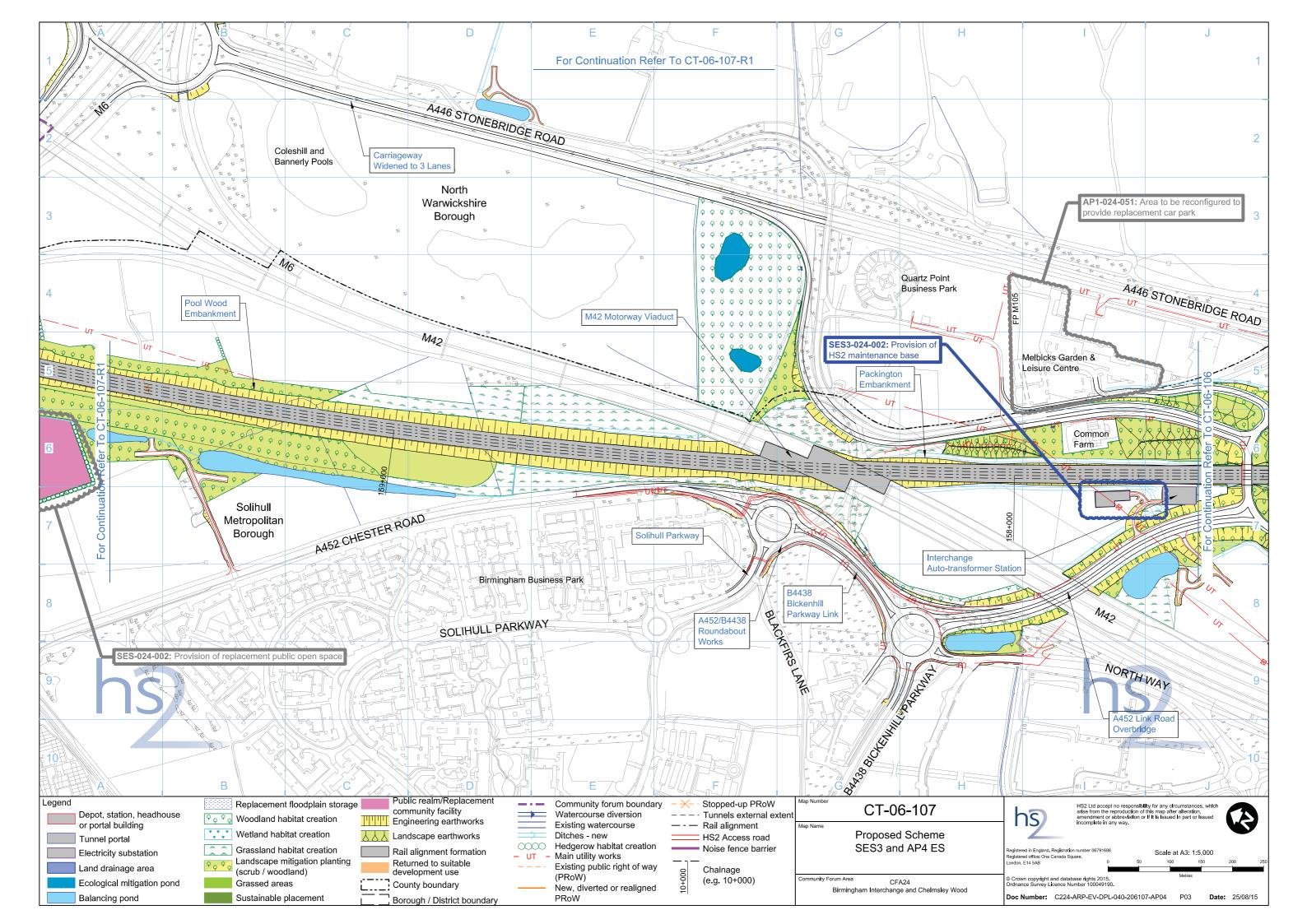












This page is left intentionally blank

High Speed Two (HS2) Limited One Canada Square

One Canada Square London E14 5AB

T 020 7944 4908 E hszenquiries@hsz.org.uk