

A27 CORRIDOR FEASIBILITY STUDY

REPORT 2 OF 3: OPTION ASSESSMENT REPORT

Highways Agency

[Job number: 3511134AFJ]

A27 Corridor Feasibility Study

Report 2 of 3: Option Assessment Report

3511134AFJ-PTG

Prepared forHighways Agency
Federated House
Dorking

Prepared by Parsons Brinckerhoff Godalming

www.pbworld.com

AUTHORISATION SHEET

Client:	Highways Agency
Project:	A27 Corridor Feasibility Study
Address:	
	PREPARED BY
Name:	Claudia Di Loreto
Position:	Assistant Transportation Planner – Parsons Brinckerhoff
Name:	Thomas Pettyt
Position:	Assistant Transportation Planner – Parsons Brinckerhoff
Name:	Rohan McGinn
Position:	Regional Associate – Parsons Brinckerhoff
Date:	October 2014
	AGREED BY
Name:	Colin McKenna
Position:	Technical Director – Parsons Brinckerhoff
Date:	February 2015
	AUTHORISED FOR ISSUE
Name:	Theo Genis
Position:	Regional Associate – Parsons Brinckerhoff
Date:	February 2015
	DISTRIBUTION
	ACCEPTED BY
Name:	
Position:	
Date:	
	ACCEPTED BY
Name:	
Position:	
Date:	



CONTENTS

		Page
1	Executive Summary	8
1.1	Introduction to A27 Corridor Feasibility Study Reports	8
1.2	Stakeholder Engagement during Study	8
1.3	Generating Options	9
1.4	Sifting Options	9
1.5	Options prioritised for further assessment	10
2	Introduction to Study Stage 2	11
2.1	Overview of A27 Corridor Feasibility Study	11
2.2	Purpose of Report and Approach to Study Stage 2	11
2.3	Structure of This Report	13
3	Summary of Findings of Study Stage 1	14
3.1	Overview	14
3.2	Background	14
3.3	Overview of Current situation	15
3.4	Future Situation	16
3.5	The Need for Intervention	16
3.6	Geographic Area of Interest for A27 Corridor Feasibility Study	17
3.7	Intervention Specific Objectives	17
4	Generating Options	18
4.1	Generating a long list of options	18
4.2	Options Generated	18
5	Sifting Of Options	20
5.1	Approach to Sifting Options	20
5.2	Initial Sift of Options (prior to EAST)	20
5.3	Sifting using the Early Assessment and Sifting Tool (EAST)	26
6	Further Assessment Of Potential Options	28
6.1	Approach to Further Assessment	28
6.2	Strategic Fit	28
6.3	Economic Impact of Options	32
6.4	Outline Cost Estimates of Options	42
6.5	Distributional Impacts of Options	43
6.6 6.7	Indicative Benefit Cost Ratio (BCR) of Options Financial and Commercial Considerations	43 44
6.8	Deliverability of Options	44
7 7.1	Conclusions – Identification of Better Performing Options Summary of Study Stage 2	48 48
7.1 7.2	Options taken forward to Study Stage 3	48 49
8	Glossary	51
Appendi	x A: Conceptual Plans of Better Performing Options	1



Appendix B: Summary of Options Sifting	
List of Figures	
FIGURE 2-1: STEPS OF STUDY STAGE 2 AND OVERALL STUDY STRUCTURE FIGURE 2-2: REPRESENTATION OF APPROACH TO STUDY STAGE 2 FIGURE A-1: ARUNDEL OPTIONS FIGURE A-2: WORTHING AND LANCING OPTIONS FIGURE A-3: EAST OF LEWES OPTIONS FIGURE B-1: ARUNDEL - OPTIONS SIFTING OVERVIEW FIGURE B-2: AREA OF WORTHING - OPTIONS SIFTING OVERVIEW FIGURE B-3: EAST OF LEWES – OPTIONS SIFTING OVERVIEW	11 12 2 3 4 6 7 8
List of Tables	
TABLE 2-1: A27 STUDY STAKEHOLDER REFERENCE GROUP MEETINGS TABLE 4-1: OPTION GENERATION SOURCES TABLE 5-1: WEBTAG INITIAL SIFT CRITERIA TABLE 5-2: SCORING SYSTEM (INITIAL SIFT) – FIT AGAINST OBJECTIVES TABLE 5-3: SCORING SYSTEM (INITIAL SIFT) – DELIVERABILITY AND FEASIBILITY TABLE 5-3: SCORING SYSTEM (INITIAL SIFT) – DELIVERABILITY AND FEASIBILITY TABLE 5-4: DELIVERABILITY CONSIDERATIONS TABLE 5-5: FEASIBILITY CONSIDERATIONS TABLE 5-5: FEASIBILITY CONSIDERATIONS TABLE 5-7: LONG LIST OF OPTIONS FOR ARUNDEL TABLE 5-7: LONG LIST OF OPTIONS FOR WORTHING AND LANCING TABLE 5-8: LONG LIST OF OPTIONS FOR EAST OF LEWES TABLE 5-9: DISCARDED OPTIONS FROM EAST ASSESSMENT TABLE 6-1: FIVE POINT SCALE UTILISED IN THE OPTION ASSESSMENT TABLE 6-2: SUMMARY OF STRATEGIC FIT FOR ARUNDEL OPTIONS TABLE 6-3: SUMMARY OF STRATEGIC FIT FOR WORTHING OPTIONS TABLE 6-4: SUMMARY OF STRATEGIC FIT FOR EAST OF LEWES OPTIONS TABLE 6-5: SUMMARY OF ARUNDEL OPTIONS (IMPACT ON ECONOMY) TABLE 6-6: SUMMARY OF EAST OF LEWES OPTIONS (IMPACT ON ECONOMY) TABLE 6-7: SUMMARY OF ARUNDEL OPTIONS (IMPACT ON ENVIRONMENT) TABLE 6-8: SUMMARY OF WORTHING OPTIONS (IMPACT ON ENVIRONMENT) TABLE 6-10: SUMMARY OF WORTHING OPTIONS (IMPACT ON ENVIRONMENT) TABLE 6-11: SUMMARY OF ARUNDEL OPTIONS (IMPACT ON SOCIETY) TABLE 6-12: SUMMARY OF ARUNDEL OPTIONS (IMPACT ON SOCIETY) TABLE 6-13: SUMMARY OF ARUNDEL OPTIONS (IMPACT ON SOCIETY) TABLE 6-14: INITIAL COST ESTIMATES FOR OPTIONS AT WORTHING AND LANCING TABLE 6-15: INITIAL COST ESTIMATES FOR OPTIONS AT WORTHING AND LANCING	8 19 20 21 21 21 22 23 24 25 27 28 29 30 31 33 34 35 37 38 39 40 41 42 42
TABLE 6-17: INDICATIVE BENEFIT COST RATIO - OPTIONS AT ARUNDEL TABLE 6-18: INDICATIVE BENEFIT COST RATIO - OPTIONS AT WORTHING AND LANCING TABLE 6-19: INDICATIVE BENEFIT COST RATIO - OPTIONS AT EAST OF LEWES TABLE 6-20: DELIVERABILITY - OPTIONS AT ARUNDEL TABLE 6-21: DELIVERABILITY - OPTIONS AT WORTHING AND LANCING TABLE 6-22: DELIVERABILITY - OPTIONS AT EAST OF LEWES TABLE 7-1: RESULTS OF STAGE 2 - ARUNDEL	44 44 45 45 46 49
TABLE 7-2: RESULTS OF STAGE 2 - EAST OF LEWES TABLE 7-3: RESULTS OF STAGE 2 - EAST OF LEWES	50 50



1 EXECUTIVE SUMMARY

1.1 Introduction to A27 Corridor Feasibility Study Reports

- 1.1.1 This report is the second of a suite of documents setting out the analysis and findings of the A27 Corridor Feasibility Study:
 - Study Stage 1 Report: Evidence Report, describing the review of evidence and identification of problems along the A27 corridor;
 - Study Stage 3 Report: Investment Cases Report, describing the work to assess the affordability, value for money and deliverability of prioritised infrastructure proposals.
- 1.1.2 Study Stage 2 assesses the range of infrastructure proposals that could address the challenges at the priority problem locations identified. This stage considers whether the various options generated are likely to achieve the intervention-specific objectives identified in Study Stage 1 and would be deliverable, affordable and offer value for money.
- 1.1.3 The study is conducted in accordance with the Department for Transport's (DfT) Transport Appraisal Process (WebTAG)¹, and as set out in the Feasibility Scope Document².

1.2 Stakeholder Engagement during Study

- 1.2.1 Stakeholder engagement has been a key aspect of the study process, for the verification of the evidence base and the agreement of the intervention-specific objectives. This engagement has been managed largely by means of an A27 Study Stakeholder Reference Group (SSRG). The main role of the SSRG is to ensure stakeholders' views are captured and considered during the study process, particularly at key points in the study's work and at times of the development of key outputs. The establishment of the SSRG enabled the views of a wider community of stakeholder organisations to be considered and fed into the work of the A27 study.
- 1.2.2 In total, 4 separate Group meetings have been held throughout the duration of the study. Meetings have been held on the following dates and locations, as detailed within Table 2-1 below.

Table 2-1: A27 Study Stakeholder Reference Group meetings

Meeting agenda	Date	Location
Detailing scope of study	Wednesday, 22nd January 2014	Brighton
Agreeing the intervention specific objectives	Tuesday, 3rd June 2014	Worthing
Initial sift of options	Wednesday, 27th August 2014	Eastbourne
Overview of emerging study outcomes	Tuesday, 4th February 2015	Brighton

¹ Department of Transport, Transport Analysis Guidance (WebTAG), January 2014: The Transport Appraisal Process.

² A27 Corridor Feasibility Study Scope Document, DfT, 23 April 2014, https://www.gov.uk/government/uploads/system/uploads/attachment_data/file/345568/a27-feasibility-study-scope.pdf



1.3 Generating Options

- 1.3.1 Once the Study Stage 1 had established the need for intervention, defined the geographic scope of intervention (priority hotspots) and set out intervention specific objectives to be met, a review was undertaken of previous work conducted by the Highways Agency for Worthing and Arundel, and by East and West Sussex County Councils, and local district councils, to identify infrastructure proposals that could satisfy the objectives. This approach looked to build on work done to date and considered a range of individual investment proposals, as well as combinations of investment propositions.
- 1.3.2 The option generation process identified an initial long list of discrete interventions at each of the three prioritised locations. 46 interventions comprising a variety of online and offline solutions were considered at a high level. Only those which met most of the intervention objectives and appeared deliverable and feasible were taken forward. These were:

1.3.3 At Arundel:

- three new bypass options (a) partly through the National Park, (b) avoiding the National Park or (c) closer to the town limits through the National Park;
- online dualling of the existing road including a 250 metre tunnel and a short stretch of bypass; and
- online improvements.

1.3.4 At Worthing and Lancing:

- tunnels throughout;
- · combinations of tunnel, bypass and dualling;
- online dualling throughout;
- online junction improvements; and
- travel demand management and public transport.

1.3.5 East of Lewes:

- two versions of a new offline route: (a) single carriageway and (b) dual carriageway;
- bypasses at (a) Selmeston and (b) Wilmington;
- · online improvements at Selmeston;
- new link road at Folkington;
- Polegate junction improvements; and
- low cost online improvements.

1.4 Sifting Options

1.4.1 The identified options were initially considered using a structured qualitative assessment. Within this, the scale of impact of each option was assessed against the route problems and objectives and also against a set deliverability and feasibility criteria assessed. The analysis was at a high level of their fit with key strategic criteria, in order to remove any options at that stage which failed to make a significant contribution to the intervention specific objectives. Those options which were retained were then assessed using the Department's Early Assessment and Sifting Tool (EAST). These were prioritised in terms of initial benefit cost ratios calculated, which represented an early indication of value for money.



- 1.4.2 Following the EAST assessment, the online improvement option at Arundel and travel demand management/public transport option at Worthing were not assessed further as these did not sufficiently address the intervention specific objectives of the study in particular, the objective of "reducing travel time and improving journey time reliability in the key hotspot area"³. Instead, the study made an assumption that sustainable transport measures would be pursued and could make a limited contribution towards the transport in the wider area.
- 1.4.3 Five of the options considered for East of Lewes section were prioritised for further assessment. The Selmeston online improvements, Polegate junction improvements and online improvements were not considered further because any benefits were expected to be too localised. In addition, it is expected that the Polegate junction improvements will be brought forward as part of local development planning.
- 1.4.4 The prioritised options were then further assessed using the DfT's Option Assessment Framework, with evidence presented against two of the Treasury's five-case model (which assesses the strategic, economic, financial, management/delivery and commercial cases). As this was an early stage of assessing possible solutions, the study focussed on the strategic and economic cases.
- 1.4.5 The strategic case was considered in terms of strategic fit with national and local policy and the intervention specific objectives. The economic case considered economic, environmental and social impacts as well as a high level assessment of potential value for money (VfM) based on information from previous studies.

1.5 Options prioritised for further assessment

- 1.5.1 Options which indicated strategic fit, potential for deliverability and potential VfM were prioritised for further consideration. Against these considerations, this stage of the study prioritised:
 - two of the Arundel bypass options;
 - three markedly different tunnel and online improvement options for Worthing/Lancing;
 - combined option for Arundel Option A and Worthing Option F due to the close links between the Arundel and Worthing schemes; and
 - all five options for the section east of Lewes.
- 1.5.2 The following options were not prioritised for further assessment:
 - At Arundel: bypass option (c) was not prioritised because it was considered too similar to bypass options (a) and (b) for the purpose of investment case development. In addition the online/tunnelling option was not prioritised because the relatively high cost of tunnelling indicated the likelihood of poor value for money; and
 - Worthing: options comprising various combinations of tunnelling and online or bypass improvements were not prioritised as they indicated the likelihood of value for money similar to that for a full tunnelling option.

³ As referenced in the Study Stage 1 Report.



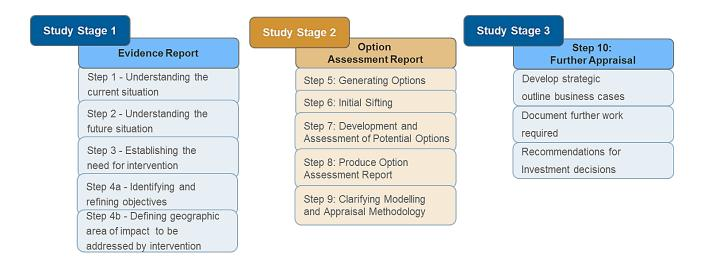
2 INTRODUCTION TO STUDY STAGE 2

This chapter outlines how this report fits with Study Stage 1 and 3, as well as its purpose, tasks and structure.

2.1 Overview of A27 Corridor Feasibility Study

- 2.1.1 Parsons Brinckerhoff (PB) was commissioned by the Highways Agency (HA) to undertake a feasibility study on the A27 Corridor on behalf of the Department for Transport (DfT) in November 2013.
- 2.1.2 The purpose, scope and approach used for the A27 Corridor Feasibility Study are set out in a Scope Document issued by the Department of Transport and the Highways Agency⁴. This required the study to take a proportionate approach and to be completed in accordance with DfT's Transport Analysis Guidance (January 2014) and in three stages which are set out below.
- 2.1.3 This report is the second of three reports covering the Study Stages. The overall structure of the study and steps and tasks undertaken during Study Stage 2 are set out in Figure 2-1, addressing DfT's Transport Analysis Guidance (WebTAG) steps 5 through 9:

Figure 2-1: Steps of Study Stage 2 and overall study structure



2.2 Purpose of Report and Approach to Study Stage 2

- 2.2.1 This Option Assessment Report describes the work undertaken to identify a range of proposals that could address the problems at the prioritised hotspots along the A27 corridor.
- 2.2.2 More specifically, this report defines the process by which the study team generated and sifted options in order to identify the options that are likely to achieve the intervention-specific objectives identified in Study Stage 1.

⁴ https://www.gov.uk/government/uploads/system/uploads/attachment data/file/345568/a27-feasibility-study-scope.pdf



- 2.2.3 The technical content and conclusions set out in this report were completed prior to and formed part of the input to the Road Investment Strategy (RIS) announced in December 2014.
- 2.2.4 This report therefore includes the following:
 - a reminder of the problem areas and intervention specific objectives as identified in Study Stage 1;
 - an explanation of how the options are generated and sifted in order to identify prioritised options. This followed 2 steps:
 - WebTAG Step 5 Generating Options
 - WebTAG Step 6 Initial Sifting (which includes an initial sift and the EAST appraisal of options)
- 2.2.5 Figure 2-2 illustrates the Approach to Study Stage 2 by which options were identified and sifted, focussed on the prioritised problem areas identified in Study Stage 1.

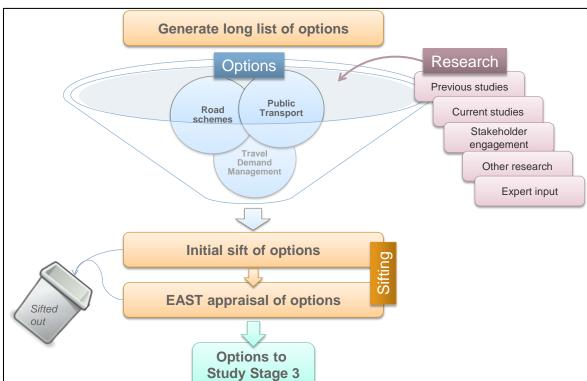


Figure 2-2: Representation of Approach to Study Stage 2



2.3 Structure of This Report

2.3.1 This report follows steps 5 to 9 set out in DfT's Transport Analysis Guidance (WebTAG) as set out below.

Step in TAG	Chapter in Study Stage 2
Steps 1-4: Defining the Need for Intervention	Chapter 3
Step 5: Generating Options	Chapter 4
Step 6: Sifting of Options	Chapter 5
Step 7: Development and Assessment of Potential Options	Chapter 6
Step 8: Produce Option Assessment Report	This report, summarised in Appendix B
Step 9: Clarifying Modelling and Appraisal Methodology	Referenced in Stage 3



3 SUMMARY OF FINDINGS OF STUDY STAGE 1

This chapter provides an overview of the first report in the A27 Corridor Feasibility Study: Study Stage 1. This provides the basis and background to Study Stage 2.

3.1 Overview

- 3.1.1 The Study Stage 1 Report set out the analysis which was undertaken in order to establish the need for and scope for intervention on the A27. This followed the four steps in line with DfT's Transport Analysis Guidance (WebTAG):
 - Step 1: Understanding the current situation
 - Step 2: Understanding the future scenario
 - Step 3: Establishing the need for intervention
 - Step 4a: Identifying and refining objectives
 - Step 4b: Defining geographic area of impact to be addressed by the intervention

3.2 Background

- 3.2.1 The A27 is the only east-west trunk road south of the M25. It links various cities and towns along the south coast, accommodating over three quarters of a million people, including Portsmouth, Havant, Chichester, Arundel, Worthing, Brighton and Hove, Lewes and Eastbourne. The A27 provides access to Bognor Regis and the ports of Portsmouth, Shoreham, and Newhaven, and provides businesses and residents in this corridor with access to the rest of the strategic road network (SRN). The A27 is located in the southern part of the sub-regional economic area referred to as the Gatwick Diamond.
- 3.2.2 The local economy has strengths in advanced engineering, tourism and other sectors and has accommodated substantial population and household growth over the past decade, particularly in the urban areas. The A27 corridor runs alongside and across the South Downs National Park (SDNP) and the corridor is constrained by the urban areas along the route and the sea to the south.
- 3.2.3 There have been long-standing calls to improve the A27 corridor. Infrastructure enhancements along the A27 and beyond were previously considered as part of the South Coast Multi Modal Study (SoCoMMS) which reported in 2002. The study concluded that there was little justification for a long distance strategic south coast route between Southampton and Margate. It did, however, identify the need for a number of investments along the A27. Only some of these were progressed at the time, owing to concern about potential difficulties of delivering major road schemes in environmentally sensitive locations.
- 3.2.4 Further studies have since been undertaken by the Highways Agency and local authorities respectively. Transport improvements have been developed by the Highways Agency (for example, at Beddingham and Southerham) and the affected local planning authorities for Worthing and Chichester, and by East Sussex County Council in the form of the Bexhill to Hastings link road.
- 3.2.5 As part of the outcomes of the 2013 Spending Review, the Government committed to investment for major improvements to the A27 Chichester bypass as part of its pipeline of future major road schemes, subject to value for money (VfM) and deliverability.



3.3 Overview of Current situation

3.3.1 This stage of the A27 Corridor Feasibility Study reviewed the current situation along the A27, and identified problems along the route.

Travel Demand

- 3.3.2 Analysis of Census Journey to Work and historic roadside interview data shows the following:
 - there are a variety of short and long distance trips made across the districts along the A27, with little change in travel patterns between 2001 and 2011;
 - Over 60% of trips along the coastal area were estimated to be journeys made entirely within the respective counties of West and East Sussex;
 - Between 1.5 and 2% of commuter journeys in Arun, Worthing and Wealden are made using bus, and between 3 and 4% using rail.
 - A high proportion of work-related journeys in the coastal area are made by road.
 - Goods vehicles represent more than 15% of the daily traffic volumes along A27 and a third of this is heavy goods traffic.

Transport Provision

- 3.3.3 Rail Provision: The coastal area is served by a number of rail routes, including the provision of frequent services between Havant and London Waterloo, and separate services between Bognor Regis, Littlehampton, Brighton, Eastbourne and London Victoria.) . These routes run parallel, for part of their route, with the A27 and provide links between the south coast, intervening towns, Gatwick and London. They also do provide an alternative mode for journeys along the A27 between stations served by London trains. However, Coastway services which provide a close parallel link to the A27 cater for local stopping stations, providing good rail accessibility for shorter journeys but lengthy journey times for longer distance journeys. Consultation with Network Rail has found that the rail network is close to capacity with no significant improvements planned although additional carriages on certain peak period services could alleviate overcrowding
- 3.3.4 **Bus Provision:** There are various bus routes serving the communities within the A27 corridor. Consultation with the various Local Authorities along the corridor indicates that no major road-based public transport investment is anticipated.
- 3.3.5 **Highway Provision:** For most of its 67 mile length, the A27 is dual carriageway. Four stretches of road remain single carriageway, namely at Arundel, Worthing, and along two stretches to the east of Lewes. Such sections of road tend to experience peak hour congestion and poor time reliability.
- 3.3.6 Issues identified and performance along the Highway Network are as follows:
 - Capacity: Annual Average Daily Traffic Volumes (AADT) on specific single carriageway links were close to or above the theoretical capacity of the road at Arundel, Worthing and on the stretch between Lewes and Polegate. AADT volumes on most sections of the dual carriageway along the A27 are within the theoretical road capacity.
 - Reliability: sections of single carriageway and at-grade junctions result in congestion and delays which impact on the efficient and safe movement of people



and goods. Congestion is a problem at a number of locations including Chichester, Arundel, Worthing and between Lewes and Polegate.

- **Severance**: The route runs through and close to settlements causing severance issues at Arundel, Worthing and Lancing and villages east of Lewes.
- Air Quality: Traffic and congestion affect air quality, in particular at locations such as Worthing and Storrington where Air Quality Management Areas (AQMAs) have been declared due to high volumes of traffic.
- Road Safety: Accidents are a significant challenge along certain links, with incidents leading to further impacts on journey-time reliability.

Environmental Constraints

3.3.7 The study identified a range of environmental constraints, most significantly the SDNP alongside and through which the A27 is aligned. Various other locations protected by environmental designations have been identified, as well as the coastal floodplains of the River Arun and River Adur.

3.4 Future Situation

- 3.4.1 The area is planning for significant growth. Over 60,000 new homes and substantial employment development are expected within the coastal study area (West and East Sussex).
- 3.4.2 The ability of the transport system to support such growth will, however, be constrained by:
 - the capacity of the A27, the capacity of the local road network and the junctions linking the routes; and
 - limitations on rail and other public transport modes to significantly improve their offer of an alternative choice of travel, other than in the larger urban areas.
- 3.4.3 High level traffic modelling, undertaken as part of this study, indicates that congestion is expected to worsen in future, particularly along the single carriageway and narrow lane sections with reduced capacity.

3.5 The Need for Intervention

- 3.5.1 The evidence demonstrates that whilst bus/rail network or alternative methods such as Light Rail and demand management measures may provide opportunities for modal transfer, these measures are unlikely to be able to adequately address the study objectives of reducing travel time, improving journey time reliability and enabling local planning authorities to manage the impact of planned growth.
- 3.5.2 The Government's policy on the SRN is to ensure that it operates effectively and efficiently, and that it supports and facilitates economic growth. A more efficient network would enable firms reliant on the A27 for access to operate more efficiently, and encourage investment in existing and new businesses. With greater certainty over journey times, businesses would be better positioned to compete internationally.
- 3.5.3 In light of current capacity constraints, the planned growth in housing and employment will likely result in the worsening of congestion and delays. There are clear limitations to alternative public transport solutions, and hence **there is a need to invest in roadbased solutions**.



3.6 Geographic Area of Interest for A27 Corridor Feasibility Study

- 3.6.1 The analysis was used to prioritise three locations or 'hotspot areas' for targeting interventions:
 - Arundel:
 - Worthing and Lancing; and
 - East of Lewes specifically the stretch of road between Lewes and Polegate.

3.7 Intervention Specific Objectives

- 3.7.1 Based on the analysis of available evidence and discussion with the SSRG, the study team defined a number of intervention specific objectives:
 - Reducing travel time and improving journey time reliability in the key hotspot areas;
 - Reducing severance and pollution impacts;
 - Enabling local planning authorities to manage the impact of planned growth and in doing so support the wider economy;
 - Providing safer roads which are resilient to delay and which are able to adequately cater for the impacts of adverse weather;
 - Minimising impacts on the natural environment and optimising environmental opportunities and mitigation; and
 - Providing opportunities for improved accessibility for all users.



4 GENERATING OPTIONS

This chapter outlines how the study team generated potential options for addressing the prioritised hotspots along the A27 corridor.

4.1 Generating a long list of options

- 4.1.1 The aim of the option generation process for the corridor was to develop a range of potential solutions to address the need for intervention, identified in Study Stage 1.
- 4.1.2 A wide range of options were considered including, public transport, infrastructure, traffic management, pricing and behavioural change.
- 4.1.3 Currently planned transport infrastructure was taken into consideration:
 - Highway Network: For the purposes of this study the following schemes have been assumed to form part of any "Do Minimum" considerations:
 - Chichester: A27 improvements upgrading of junctions along the A27 to grade-separated (HA major scheme)
 - Polegate/Eastbourne: A27 Cophall Roundabout improvements (TR3 recommendations as part of Wealden Local Plan, now SELEP scheme)
 - Polegate/Eastbourne: A27 / A2270 Signalised junction (TR3 recommendations as part of Wealden Local Plan, now SELEP scheme)
 - Polegate/Eastbourne: Quality Bus Corridor (SELEP scheme proposal)
 - Rail Network: Network Rail has been consulted and has no plans to significantly increase the capacity of the rail network in the area.
 - **Bus Network:** Consultation with the various Local Authorities along the corridor indicates that they do not expect major roads based public transport investment.
- 4.1.4 These options were generated through the review of previous and current studies, stakeholder engagement, expert input and research.
- 4.1.5 Table 4-1 lists the sources referred to in generating the list of options for the three "hotspots" identified in Study Stage 1.

4.2 Options Generated

4.2.1 In total, 46 options were evaluated. The long lists of options generated for the three prioritised hotspots and taken through the sifting process are listed in tables in Chapter 5 wherein the sifting of options is described.



Table 4-1: Option Generation Sources

	Arundel	South Coast Corridor Multi-Modal Study (SoCoMMS) (2002) Bullen Consultants review of SoCoMMS (2004)
Previous Studies	Worthing area	 A27 Worthing / Lancing Improvement; Statement explaining the proposals and non-technical summary of the environmental statement, (1992) The SoCoMMS Report (2002) Secretary of State (SoS) response to SoCoMMS (2003) Bullen Consultants review of SoCoMMS (2004) Strategic Environmental Services Select Committee; Report by the A27 Worthing / Lancing task force (2007) Worthing & Adur Strategic Development Report (2010) Route Strategy and Action Plan for A27 in West Sussex (2013), in three phases: A. Options for improvements B. Options identification and sifting (D2) C. Complementary local transport strategy for the A27 (D6)
	East of Lewes	 The SoCoMMS Report (2002) Bullen Consultants review of SoCoMMS (2004) South Wealden and Eastbourne Transport Study (2010) Polegate Town Study (2012)
Current Studies	Highways Agency's South Coast Central Route Strategy (on-going)	
Stakeholder engagement	Through various meetings stakeholders provided inputs on potential options as well as commentary on options considered: Reference Group – meetings on 3 rd of June 2014 and 27 th August 2014 Network Rail – meeting on the 5 th of June 2014 South Downs National Park – meeting on 20 th of August 2014 East Sussex – meeting on 29 th September 2014 West Sussex – meeting on 10 th September 2014 Highways Agency – internal workshops with study team involving route managers	
Other research	Konsult (Knowledge base on Sustainable Urban Land Use and Transport), 2012	
Expert input	PB, HA (Network Delivery and Development- NDD staff)	



5 SIFTING OF OPTIONS

This chapter sets out the approach and outcomes of the process of sifting options.

5.1 Approach to Sifting Options

- 5.1.1 After options were generated, some options were identified which do not represent sensible solutions. An 'initial sift' was therefore undertaken to identify any 'showstoppers' which are likely to prevent an option progressing at a subsequent stage in the process.
- 5.1.2 Following the initial sift, options were assessed using the Early Assessment and Sifting Tool (EAST)⁵. EAST has been developed in order to support decision making, enabling the user to quickly summarise and present evidence on options in a clear and consistent format whilst, at the same time, ensuring that a robust audit trail for the option sifting process is maintained.
- 5.1.3 In sifting options, the key principle of Department for Transport's (DfT's) guidance is that potential improvements are driven by identified problems and defined objectives, therefore ensuring that the need for investment can be clearly justified and evidenced.

5.2 Initial Sift of Options (prior to EAST)

5.2.1 The initial sift of options was carried out in accordance with Step 6 of the WebTAG guidance, shown in Table 5-1, which sets out which options should be sifted out.

Table 5-1: WebTAG Initial Sift Criteria

Options which clearly:

- 1) fail to meet the key intervention-specific objectives;
- 2) do not fit with existing local, regional and national programmes and strategies, and do not fit with wider government priorities, and,
- unlikely to pass key viability and acceptability criteria (or represent significant risk) in that they are unlikely to be:
 - A. deliverable in a particular economic, environmental, geographical or social context e.g. options which would result in severe adverse environmental impacts which cannot be mitigated against or where the cost of doing so is too high;
 - B. technically sound;
 - C. financially affordable; and,
 - D. acceptable to stakeholders and the public.
- 5.2.2 The initial sift conducted a qualitative assessment of the scale of impact of each option against: the intervention specific objectives; deliverability criteria and feasibility criteria. The initial sift provided a useful audit trail for the options considered and discounted at an early stage.

A27 Corridor Feasibility Study November 2014

⁵ Referenced in: Department of Transport, Transport Analysis Guidance (WebTAG), January 2014: The Transport Appraisal Process.



5.2.3 Options which, on their own, did not address the identified problems and objectives (or were deemed not to be feasible or deliverable), were packaged together and reconsidered as package options in the next stage of sifting (EAST assessment).

Initial Sift Methodology

5.2.4 All of the options (13 against Arundel, 16 against Worthing and 17 against East of Lewes) were assessed against the criteria listed in Table 5-1 . A score was allocated based on the anticipated impact of the options on the intervention specific objectives, in addition to deliverability and feasibility criteria. A qualitative score was assigned following a pre-determined, 5-point scale. The scoring system is summarised in Table 5-2 and Table 5-3.

Table 5-2: Scoring System (Initial Sift) – Fit against Objectives

Score	Qualitative assessment (Objectives)
2	Large beneficial impact
1	Beneficial impact
0	Neutral/marginal impact
-1	Adverse impact
-2	Significant Challenges

Table 5-3: Scoring System (Initial Sift) - Deliverability and Feasibility

Score	Qualitative assessment (Deliverability)	Qualitative assessment (Feasibility)
2	Deliverable in theory	Feasible in theory
1	Deliverable but with challenges	Feasible but with challenges
0	Very difficult to deliver	Significant challenges

5.2.5 A number of factors were taken into account when considering the appropriate level of deliverability for each option, as set out in Table 5-4.

Table 5-4: Deliverability Considerations

Acceptability	 Level of stakeholder/political support for the option under consideration Level of public support for the option under consideration Significant environmental impacts resulting from the option under consideration
Planning	 How far through the planning process is the option under consideration (e.g. not started, part-way through, nearing completion)? Are there any legal issues/risks e.g. Compulsory Purchase Order (CPO)?
Implementation timescales/fun ding likelihood	 What is the implementation timescale (e.g. short (by end of 2017), medium (between 2017 and end 2021) and long (post 2021))? What are the likely funding sources? Are they time-dependent? Is there likely to be a funding gap? Are there likely to be significant mitigation costs over and above the cost of the option itself?
Third Party Issues	Is Third Party land required?Are there any legal issues e.g. CPO?



5.2.6 A number of factors were taken into account when considering the appropriate level of feasibility for each option, as set out in Table 5-5.

Table 5-5: Feasibility Considerations

Physical Constraints	• Are there any significant physical constraints that could have a direct impact on the costs and risks associated with the option under consideration e.g. existing structures (viaducts, bridges, retaining walls etc.) or structures required within option design?
Land ownership / availability	Will CPO be required?
Design standards	• Is the option under consideration technically possible from an engineering perspective?
Third Party Issues	Is Third Party land required?Are there any legal issues e.g. CPO?

- 5.2.7 The scoring was used to compare options and those that did not meet the TAG criteria were sifted out and are listed in Table 5-6, Table 5-7 and Table 5-8.
- 5.2.8 A rough estimate of option costs was collated at this stage (where available), but a more thorough assessment against WebTAG criteria was only carried out in the next stage of the sifting process: the EAST assessments.



Table 5-6: Long List of Options for Arundel

	Arundel Options - Long List, Initial Sift and Options to EAST							
Ref	Name	Descriptions	Considerations/Comments					
1	Bypass passing through Tortington Common (offline)	Offline bypass from Crossbush junction to 2km west of the 5 arm roundabout in Arundel. Passes through a section of the South Downs National Park (through Tortington Common), and is based on the previous preferred route announced in 1993 – the "pink/blue" line.	TAKEN THROUGH TO EAST ASSESSMENT					
2	Bypass around Tortington Common (offline)	Alignment and profile to the east of Ford Road identical to option 1. However to the west of Ford Road the alignment follows south of the woodland, avoiding the South Downs National Park, to join the A27 to the west of Binsted Lane. An alternative alignment at the western end of the bypass wad considered, with the bypass joining the A27 near Yapton Lane.	TAKEN THROUGH TO EAST ASSESSMENT					
3	Bypass North of Tortington Priory and through Binsted Wood(off-line)	Option 3 crosses the floodplain in a straight line from Crossbush junction to the north of Tortington Priory. It then follows the line of the existing route of Priory Lane/Tortington Lane running between Tortington Common and Stewards Cops, linking in to the existing A27 at the eastern extent of the current dual carriageway west of Arundel.	TAKEN THROUGH TO EAST ASSESSMENT					
4	AS OPTION 3 but closer to existing A27 between Crossbush Junction and Ford Road	Virtually identical alignment to Option3 to the west of Ford Road. East of Ford Road, Option 4 runs as near as possible to the existing A27 and urban boundary between the Ford Road and Causeway junctions. This alignment was developed with a view to minimising the landscape impact across the floodplain.	TAKEN THROUGH TO EAST ASSESSMENT					
5a	Flyover Ford (online)	East of Ford Road: The alignment for this option utilises the existing grade-separated arrangement at Crossbush junction, runs along a new viaduct in a northwesterly direction until it meets the existing A27 midway along the current Arundel By-Pass (east of the river crossing). It then follows the existing A27 alignment (widened to dual 2 lane carriageway standard), crossing the river adjacent to the existing bridge to meet Ford Road. West of Ford Road: At the Ford Road junction, a new flyover would be constructed, removing the at-grade junction and the interchange with Ford Road. West of the junction the A27 would be widened to dual 2 lane carriageway.	DISCARDED AFTER INITIAL SIFT Does not meet several objectives as the townscape views and South Downs National Park would be affected by the widened carriageway and the Flyover. Is vulnerable to flooding. Severance through Arundel would not be improved. Online construction would be very challenging to achieve. —WebTAG discarding criteria: 1, 3A					
5b	Signalised junction at Ford Road	East of Ford Road: The alignment is the same for Option 5a. West of Ford Road: Option 5b includes an at-grade traffic signal junction at Ford Road, allowing for all movements. Based on the preferred package identified by the A27 Route Strategy developed by Atkins for WSC, it assumes a 'Through About' Signalised Roundabout ("hamburger junction"), with the following features: two straight ahead lanes through the signalised roundabout; left signalised filter lanes from A27 provided; and two lanes signalised on the circulatory carriageway. West of the junction the A27 would be widened to dual 2 lane carriageway standard.	DISCARDED AFTER INITIAL SIFT Does not meet several objectives. Severance through Arunde .and congestion due to at-grade junction in Arundel would not be addressed. Online construction would be very challenging to achieve. – WebTAG discarding criteria: 1, 3A					
5c	Tunnel 1km along existing alignment (on-line)	East of Ford Road: The alignment is the same for Option 5a. West of Ford Road: The A27 would drop into a tunnel (passing under Ford Road) approximately 1km in length running to the south of the existing A27 through Tortingon Hill. The grade separated arrangement would not allow for interchange between Ford Road and the A27. The proposed tunnel (which would be cut and cover) would result in a loss of a considerable number of properties (20) and a 30m wide section of Stewards Copse SNCI and Tortington Common ancient woodland would be lost. The tunnel and	DISCARDED AFTER INITIAL SIFT Impacts on the South Downs National Park would be severe. Severance through Arundel would not be improved. It is unfeasible due to the physical constraints of an on-line tunnel for such a distance whilst keeping the existing					
5d	200m-300m tunnel (online)	underpass will be constructed in an area of high groundwater levels and would be vulnerable to flooding. East of Ford Road: The alignment is the same for Option 5a. West of Ford Road: Option 5d is very similar to Option 5c with the exception that it includes for a shorter tunnel. It is effectively an underpass with a Green Bridge covering it over a distance of some 200m-300m (passing under Ford Road), before returning to join the existing A27. The grade separated arrangement would not allow for interchange between Ford Road and the A27. The section of the A27 west of the tunnel would be widened to dual 2 lane carriageway standard. The proposed tunnel (which would be cut and cover) would result in a loss of property (approx. 8) but would not impact upon Stewards Copse SNCI and Tortington Common. The tunnel and underpass will be constructed in an area of high groundwater levels and would be vulnerable to flooding.	carriageway open WebTAG discarding criteria: 1, 3B TAKEN THROUGH TO EAST ASSESSMENT					
6	As offline 5 but will have a "cut and cover" tunnel through Screens Wood Site of Nature Conservation Interest (SNCI) (online)	The alignment to the east of Ford Road is virtually identical to that for Options 5a-d. However to the west of Ford Road the alignment runs to the north of the existing A27 and the bypass is taken across in a cut and cover tunnel through Screens Wood SNCI, re-joining the existing A27 to the west of Arundel Cricket Club. The section of the A27 west of the tunnel would be widened to dual 2 lane carriageway standard.	DISCARDED AFTER INITIAL SIFT Impacts on the South Downs National Park would be severe as tunnel runs through Screens Wood SNCI. Severance through Arundel would not be improved Discarding criteria: 1, 3A					
7	Viaduct to cross the Railway and the station (online)	This option proposes grade separation at Crossbush junction for westbound carriageway, which then runs in a northwesterly direction, to the west of Arundel Railway Station and Celceto Priory, to meet the existing A27 at Causeway junction. It would require part of this section of the route to be on a viaduct to cross the Railway and the station itself. It then runs adjacent to the existing A27, crossing the river on a new bridge and meets Ford Road at the existing junction. The existing A27 to the east of Ford will be used as the A27 eastbound carriageway all the way up to Crossbush. To the west of Ford Road, the existing A27 would be widened to 2 lanes per direction. This option would require link into the at-grade junction at Ford Road.	DISCARDED AFTER INITIAL SIFT Does not meet several objectives as the townscape views and South Downs National Park would be affected by the widened carriageway and River Arun Flyover. Single carriageway east of Ford Road would not be improved, and severance through Arundel would not be improved. Online construction would be very challenging to achieve. – Discarding criteria: 1, 3A					
8	Improved rail facilities	Improved rail facilities including improved access arrangement and facilities	TAKEN THROUGH TO EAST ASSESSMENT					
9	Improved bus routes through Arundel	Improved bus routes through Arundel and to Arundel Train station incl. high quality bus stops / real time information screens.	TAKEN THROUGH TO EAST ASSESSMENT					
10	New cycle routes to Rail Station and South Downs National Park. Creation of SDNP Cycle Hub	New cycle routes to Rail Station and South Downs National Park. Creation of a South Downs National Park Cycle Hub	TAKEN THROUGH TO EAST ASSESSMENT					

EAST OPTION A

(options 1 + 8 + 9)

EAST OPTION B

(options 2 + 8 + 9)

EAST OPTION C

(options 3/4 + 8 + 9)

EAST OPTION D

(options 5D + 8 + 9)

EAST OPTION E

(options 8 + 9 + 10)



Table 5-7: Long List of Options for Worthing and Lancing

		Worthing and Lancing Options - Long List, Initial S	ift and Options to EAST
Ref	Name	Descriptions	Consideration
1A	1992 Scheme	On-line through Worthing, via a combination of cut and cover tunnels and viaduct, with a northern bypass of Lancing comprising extensive cuttings / embankments and a single bored tunnel.	DISCARDED AFTER INITIAL SIFT Not deliverable in terms of impact on South Downs National and economic cost. Also has a significant visual impact as option includes elevated viaduct structure. – WebTAG discarding criteria: 3A, 3C
1B	Bullen Consultants Ltd (BCL) Scheme	As for option 1A, but with lowered alignment to include cut & cover / bored tunnels throughout.	DISCARDED AFTER INITIAL SIFT Not deliverable in terms of impact on South Downs National Park and high economic cost. – WebTAG discarding criteria: 3A, 3C
2	SoCoMMs Scheme	Separate bored tunnels beneath Worthing and Lancing with intermediate junction in the vicinity of Church Lane, with horizontal alignment broadly similar to the existing A27.	DISCARDED AFTER INITIAL SIFT Would not reduce travel time and improve journey time through Worthing and would not improve connectivity because of a long convoluted connection between the A24 and the tunnel. It is considered lower performing than other similar options considered. – WebTAG discarding criteria: 1
W1	Worthing section of SOCOMMS scheme (see option 2 above)	Bored tunnel beneath Worthing only with intermediate junction (as option 1), but with the tunnel entry portals located off-line (N of existing A27) with all movement grade separated junctions immediately prior to these entry points.	TAKEN THROUGH TO EAST ASSESSMENT
W2	Bypass to the east of A24	Local A27 bypass between Offington Corner and Church Lane, with at-grade junctions at both ends and a combination of viaduct and bored tunnel.	COMBINED INTO PACKAGE OF OPTIONS - This option is not taken forward individually because it better meets the objectives in combination with other options.
W3	Mill Lane to Grove Lodge roundabout dualling	Dualled section, with grade-separated junctions for Offington Corner (elevated viaduct) and Grove Lodge Avenue and connector roads (for A24 traffic) between these two junctions. The scheme would also require the following at-grade junction improvements detailed in option W4: i. Salvington Hill intersection; ii. Sompting Road / Lyons Way intersection	DISCARDED AFTER INITIAL SIFT Significant visual impact due to elevated viaduct structure at Offington Corner junction and challenging construction (not possible to use cut and cover technique), disruption to existing traffic and adjoining highway / property during construction and landtake.— WebTAG discarding criteria: 1, 3A
W4	Online dualling (Salvington Hill - Lyons Way)	On-line dualling, connecting dual carriageway sections to each side of Worthing and incorporating improvements to intermediate junctions	DISCARDED AFTER INITIAL SIFT Does not reduce severance as it would not provide opportunities to add suitable crossing points through Worthing. Option W5 considered an option better worth pursuing. – WebTAG discarding criteria: 1
W5	Online 4 lane carriageway (Salvington Hill - Lyons Way)	Widening to 4 lane carriageway, connecting dual carriageway sections to each side of Worthing and incorporating improvements to intermediate junctions.	COMBINED INTO PACKAGE OF OPTIONS - This option is not taken forward individually because it better meets the objectives in combination with other options.
W6	At grade junction Improvements	At-grade junction improvements, with widening / signal control at the following locations: i. Salvington Hill intersection; ii. Offington Corner roundabout; iii. Grove Lodge roundabout; iv. Sompting Road / Lyons Way intersection.	COMBINED INTO PACKAGE OF OPTIONS - This option is not taken forward individually because it better meets the objectives in combination with other options.
W7	Single carriageway improvements	Introduction of local restrictions / banned turning manoeuvres / stopping-up side road approaches etc. with complementary measures required on the adjoining highway network.	COMBINED INTO PACKAGE OF OPTIONS - This option is not taken forward individually because it better meets the objectives in combination with other options.
W8	Park & ride site connector road (East Worthing Access Road - EWAR)	Connector road to proposed park & ride site in vicinity of Dominion Way, to be extended to the B2223 (Dominion Road), but with other improvements to local highway network on the eastern approach to Worthing town centre.	DISCARDED AFTER INITIAL SIFT Does reduce travel time and improve journey time as it only reduces congestion by a small degree to the east of the Grove Lodge roundabout. – WebTAG discarding criteria: 1
W9	Combination of W2 + W5 (part) + W	6 (part) + W7	TAKEN THROUGH TO EAST ASSESSMENT
W10	Combination of W5 + W6 + W7		TAKEN THROUGH TO EAST ASSESSMENT
W11	Combination of W6 + W7	Davidson all borough Lordon and Both 200 the Country of the Countr	TAKEN THROUGH TO EAST ASSESSMENT
L1	Lancing section of SOCOMMS scheme (see 1 above)	Bored tunnel beneath Lancing only, but with the tunnel entry portals located off-line (N of existing A27) with all movement grade separated junctions immediately prior to these entry points.	TAKEN THROUGH TO EAST ASSESSMENT
L2	Online dualling (Upper Boundstone Lane – Manor Road)	Online dualling of existing 4 lane carriageway, between Upper Boundstone Lane and Manor Road.	COMBINED INTO PACKAGE OF OPTIONS - This option is not taken forward individually because it better meets the objectives in combination with other options.
L3	At grade junction Improvements	At-grade junction improvements, with widening / signal control at the following locations: i. Busticle Road junction; ii. Manor Road roundabout.	COMBINED INTO PACKAGE OF OPTIONS - This option is not taken forward individually because it better meets the objectives in combination with other options.
L4	Combination of options L2 and L3		TAKEN THROUGH TO EAST ASSESSMENT
NC 1	Bus Rapid Transit option connecting Worthing to Brighton	TAKEN THROUGH TO EAST ASSESSMENT	TAKEN THROUGH TO EAST ASSESSMENT
NC 2	Improvement of cycling and walking N-S of A27	TAKEN THROUGH TO EAST ASSESSMENT	COMBINED INTO PACKAGE OF OPTIONS - This option is not taken forward individually because it better meets the objectives in combination with other options.

EAST OPTION A
(options W1 + L1 + NC2)

EAST OPTION B
(options W1 + L4 + 9)

EAST OPTION C
(options W9 + L1 + NC2)

EAST OPTION D
(options W9 + L4 + NC2)

EAST OPTION E
(options W10 + L1 + NC2)

EAST OPTION F
(options W10 + L4 + NC2)

EAST OPTION G
(option W11 + L3 + NC2)

EAST OPTION H
(option NC1)



Table 5-8: Long List of Options for East of Lewes

	East of Lewes Options - Long List, Initial Sift and Options to EAST							
Ref	Name	Descriptions	Consideration					
1A	Off-line bypass: single carriageway, no intermediate junctions	New single carriageway between Cophall roundabout and new Beddingham junction running north of the National Park and the railway.	TAKEN THROUGH TO EAST ASSESSMENT					
1B	Off-line bypass: dual carriageway, no intermediate junctions	New dual 2 standard carriageway between Cophall roundabout and new Beddingham junction running north of the National Park and the railway.	TAKEN THROUGH TO EAST ASSESSMENT					
2	Elevated dual carriageway	Dual carriageway elevated above the existing railway line between Beddingham and Polegate.	DISCARDED AFTER INITIAL SIFT This option is not deliverable as Network Rail will not allow its construction. – WebTAG discarding criteria: 3D					
3	SoCoMMS Off-line bypasses at Wilmington	Link from Cophall staying north of the railway re-joining west of Milton Street. Includes grade separation at Cophall.	DISCARDED AFTER INITIAL SIFT Does not minimise impacts on the natural environment and optimise environmental opportunities and mitigation as route is too close to Wootton Manor and there would be a significant impact on the view from Wilmington Hill. Option 7 considered an option better worth pursuing. – WebTAG discarding criteria: 1, 3A					
4	Bullen online improvement (W1) at Wilmington	Roundabout at Wilmington to provide improved access to the village.	DISCARDED AFTER INITIAL SIFT Does not reduce travel time and improve journey time as the option would impact negatively upon capacity and journey times along the A27. – WebTAG discarding criteria: 1					
5	Bullen Short offline bypass (W2) at Wilmington	Short bypass at Wilmington taking A27 through-traffic past the village. The bypass would start from approximately Milton Street, pass north of the A27 midway between the railway line and the A27, and rejoin the A27 at the eastern edge of the village.	DISCARDED AFTER INITIAL SIFT Would increase travel time along the A27 in order to bypass Wilmington. – WebTAG discarding criteria: 1					
6	Bullen Medium offline Bypass (W3) at Wilmington	Short bypass at Wilmington taking A27 through-traffic past the village. The bypass would start from approximately Milton Street, pass north of the A27 close to the railway line and rejoin the A27 at the junction to the west of Folkington Road.	DISCARDED AFTER INITIAL SIFT Option 7 considered an option better worth pursuing.					
7	Bullen Long offline bypass (W4) at Wilmington	Long bypass – link from Cophall Roundabout staying north of Wootton Manor and re-joining west of Milton Street. Includes grade separation at Cophall.	TAKEN THROUGH TO EAST ASSESSMENT					
8	Bullen Folkington Link (W5)	Link from Cophall to A27 west of Folkington Road. Grade-separated at Cophall and roundabout where re-joining A27.	DISCARDED AFTER INITIAL SIFT Option 9 considered an option better worth pursuing.					
9	Bullen short Folkington Link (W6)	Link from Cophall to A27 east of Folkington rd. Grade sep at Cophall.	TAKEN THROUGH TO EAST ASSESSMENT					
10	SoCoMMS Off-line bypass at Selmeston	Southern bypass of Selmeston including off line improvements at Middle Farm and bridge over existing A27 west of Alciston junction.	TAKEN THROUGH TO EAST ASSESSMENT					
11	Bullen bypass (S1) at Selmeston	Southern bypass of Selmeston.	DISCARDED AFTER INITIAL SIFT Option 10 considered an option better worth pursuing.					
12	Bullen online improvements (S2) at Selmeston	Online improvements at Selmeston including widening and new roundabouts.	DISCARDED AFTER INITIAL SIFT Option 10 considered an option better worth pursuing. Online improvements at Selmeston have been explored by the HA and deemed unfeasible within the available land.					
13	Bullen bypass (S3) at Selmeston	Northern bypass east of Middle Farm and southern bypass of Selmeston.	DISCARDED AFTER INITIAL SIFT Option 10 considered an option better worth pursuing, and would have a lower cost and less environmental impact.					
14	On-line junction improvements at Polegate	Signalisation of Cophall Roundabout, retiming of signals at A27/A2270 and realignment of A27/A22.	COMBINED INTO PACKAGE OF OPTIONS - This option is not taken forward individually because it better meets the objectives in combination with other options.					
15	Eastbourne to Hailsham Quality Bus Corridor	Bus priority measures at Cophall and A27/A2270.	COMBINED INTO PACKAGE OF OPTIONS - This option is not taken forward individually because it better meets the objectives in combination with other options.					
16	Extension of shared space cycleway from Lewes to Polegate	Extension of shared space cycleway and complimentary measures along the corridor to make it more accessible to pedestrians and cyclists.	COMBINED INTO PACKAGE OF OPTIONS - This option is not taken forward individually because it better meets the objectives in combination with other options.					

EAST OPTION A

(options 1B + 15)

EAST OPTION B

(options 1A + 15)

EAST OPTION C

(options 7 + 15 + 16)

EAST OPTION D

(options 10 + 14, 15, 16)

EAST OPTION E

(options 9 + 15, 16)

EAST OPTION F

(options 14 + 15 + 16)



5.3 Sifting using the Early Assessment and Sifting Tool (EAST)

- 5.3.1 Options were then evaluated in more detail using the EAST (Early Assessment and Sifting Tool) in order to better understand how options perform and compare. The EAST is a decision support tool developed to quickly summarise and present evidence on options in a clear and consistent format.
- 5.3.2 The EAST assessment continued to make use of the information gathered in the Initial Sift and associated scoring system and evaluation criteria.
- 5.3.3 The tool has been designed to be consistent with the DfT's Transport Business Case principles, based around the, best practice, five case model approach. The five cases and the elements within them that EAST considers are summarised below (with the elements focussed on as part of the A27 Corridor Feasibility Study highlighted):

Strategic Case:

- Scale of impact;
- Fit with wider transport and government objectives;
- Fit with other objectives; and
- Degree of consensus over outcomes.

• Economic Case:

- Economic growth;
- Carbon emissions:
- Socio- distributional impacts and the regions;
- Local environment:
- Well-being; and
- Expected Value for Money category.

Managerial Case:

- Implementation timetable;
- Public acceptability;
- Practical feasibility; and
- Quality of supporting evidence.

Financial Case:

- Affordability;
- Capital cost;
- Revenue cost; and
- Overall cost risk.

Commercial Case:

- Flexibility of option; and
- Level of income generated (if any).
- 5.3.4 The EAST assessment aims to identify, at a high level, the nature and extent of all the economic, environmental and social impacts of the packages. As part of the Economic Case, the EAST guidance includes a decision tree in order to provide a guide to the issues that need to be considered when forming a view about the likely impact of each package of options on the economy, carbon emissions, socio-distribution impacts and the region's local environment and well-being.
- 5.3.5 The 'Transport Appraisal Process' TAG Unit states that the EAST "tool does not make an overall recommendation as to whether an option should be progressed, instead, it is for the analyst to identify their own criteria or thresholds for determining which options 'pass' or 'fail' this stage of the process'. With this in mind, the approach adopted involved ranking the score, from highest to lowest, for each package of options in terms of the following categories:



- Scale of Impact;
- · Practical Feasibility;
- Affordability; and
- Public Acceptability.
- 5.3.6 The approach adopted at this stage was to use the output of the EAST to refine the options and understand which areas needed greater mitigation.
- 5.3.7 Options taken to the EAST assessment stage were, in some cases, packaged together in order to strengthen their effectiveness and impact. A total of 20 options/packages were taken forward to the EAST stage.
- 5.3.8 The use of EAST allowed unpromising packages of options to be discarded, and identified a sensible number of distinct potential options to be distinguished for further development and assessment. Following the EAST assessment, further options were discarded, as summarised in Table 5-9.

Table 5-9: Discarded options from EAST assessment

Location Discarded option Key reason(s) for discarding					
Arundel	Does not meet "Reduce travel time and improve journey the key hotspot area" objective.				
Worthing	н	Does not meet the following objectives: "Reducing severance impacts"; "Enabling local planning authorities to manage the impact of planned growth and in doing so support the wider economy"; "Providing safer roads which are resilient to delay and which are able to adequately cater for the impacts of adverse weather"; and "Minimising impacts on the natural environment and optimise environmental opportunities and mitigation"			



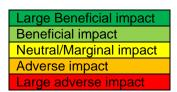
6 FURTHER ASSESSMENT OF POTENTIAL OPTIONS

This chapter sets out the further assessment of options for Arundel, Worthing and East of Lewes against the Option Assessment Framework.

6.1 Approach to Further Assessment

- 6.1.1 **Appendix A** sets out basic conceptual plans showing the indicative routes considered in Study Stage 2 for further assessment of options. These plans are intentionally schematic in order to avoid property blight at this early stage of options assessment.
- 6.1.2 The evaluation considered the following elements:
 - Strategic Fit;
 - Economic Impact, including:
 - Impact on the Economy, Environment, Society, Public Accounts, Distributional impacts and Indicative Benefit Cost Ratio (BCR).
- Due to the early stage of the scheme development, the financial, commercial and deliverability elements were not considered in detail as part of this stage.
- 6.1.4 The strategic case was considered in terms of strategic fit with national and local policy and the intervention specific objectives. The economic case considered economic, environmental and social impacts as well as a high level assessment of potential value for money (VfM).
- The assessment of the impacts of each of the options was predominantly qualitative in nature at this stage while suitable transport modelling tools were being developed. Furthermore, costs were being estimated based on conceptual illustrative designs. Due to these factors, alongside the large number of options being considered, the focus was placed upon the Strategic Fit. The remaining criteria are discussed at a higher level in this chapter, and were assessed in greater detail in Study Stage 3.
- 6.1.6 A five point scale was used to provide a qualitative assessment of the impacts.

Table 6-1: Five point scale utilised in the Option Assessment



6.2 Strategic Fit

- 6.2.1 The assessment of the Strategic Fit considered how each package aligns with national, sub-national and local policies. Key policy documents were reviewed and consideration given to the overriding vision as well as the headline objectives. Subsequently, a qualitative assessment was made to convey how each package of options aligned with the objectives of the policy documents, with a consideration of the likely impacts of the respective package.
- 6.2.2 The national, sub-national and local policies are set out in detail in the Study Stage 1 report. The assessment of the Strategic Fit also reviewed how each package is anticipated to perform against the intervention-specific objectives.
- 6.2.3 Table 6-2, Table 6-3 and Table 6-4 summarise the assessment of the Strategic Fit of all options which passed the EAST for each location.



Table 6-2: Summary of Strategic fit for Arundel options

	A	В	С	D	E
	Off-line – through National Park	Off-line – longer to avoid National Park	Off-line – close to town limits/through National Park	On-line dualling + 250m tunnel + bypass	LOW COST / DO MINIMUM
Regional Transport and Spatial Strategy at	nd local objectives fit				
	Beneficial impact	Beneficial impact	Beneficial impact	Beneficial impact	Neutral/Marginal Impact
National Policy Alignment	Aligns with the National Policy Statement for National Networks with the capacity and connectivity to supp Networks which support and improve journey quality Networks which support the delivery of environment Networks which join up our communities and effective	ort national and local economic activity and facilitate $\mathfrak q$, reliability and safety. \checkmark al goals and the move to a low carbon economy $ imes$		re set out as:	
	Beneficial impact	Beneficial impact	Beneficial impact	Beneficial impact	Neutral/Marginal Impact
Sub-National Policy Alignment	business locations in Brighton, Shoreham, Worthing,	Littlehampton and Bognor Regis. Without fail, every co	onsultation with businesses has brought up investme	he A27 which is the only major east-west road along the nt in A27 improvements as a top priority for growth." The he coastal corridor and create a vibrant and resilient grow	C2C SEP Transport annex also contains the aim of "As
	Large Beneficial impact	Large Beneficial impact	Large Beneficial impact	Large Beneficial impact	Beneficial impact
Local Policy Alignment		ility and congestion." One of the four highest prioritie	s in the Local Transport Plan is "Improvements to t	and that of the rest of the county. On the coast, the A27 he A27 trunk road and complementary public transport	
Option Objectives Fit	1				
	Large Beneficial impact	Large Beneficial impact	Large Beneficial impact	Beneficial impact	Neutral/Marginal Impact
Reducing travel time and improving journey time reliability in the key hotspot area	These options will provide greater capacity and therei	ore greater reliability.		This option will provide greater capacity but does not address the congestion resulting from at-grade junctions through the town.	Remodelling of junctions will provide a marginal improvement to travel time but does not address the congestion resulting from at-grade junctions through the town.
	Beneficial impact	Beneficial impact	Beneficial impact	Adverse impact	Adverse impact
Reducing severance impacts	Severance will be reduced as original A27 will be reduced as	uced to a local road.		Online dualling and increasing flows along the route through the town will increase severance.	Increasing flows at major junctions will increase severance through the town of Arundel.
	Large Beneficial impact	Large Beneficial impact	Large Beneficial impact	Large Beneficial impact	Adverse impact
Enabling local planning authorities to manage the impact of planned growth and in doing so support the wider economy	Capacity increase of dualling increases the ability of t	he planning authority to manage growth into the futur	. .		Small impact of option will mean local planning authorities will find it difficult to support growth in the local area.
Draviding actor reads which are reciliant to	Beneficial impact	Beneficial impact	Beneficial impact	Beneficial impact	Neutral/Marginal impact
Providing safer roads which are resilient to delay and which are able to adequately cater for the impacts of adverse weather	Design to Design Manual for Roads and Bridges (DM	RB) and reduction traffic interfaces will improve the sa	afety of the route		Small impact of option will not improve safety significantly.
	Large adverse impact	Large adverse impact	Large adverse impact	Adverse impact	Beneficial impact
Minimising impacts on the natural environment and optimise environmental opportunities and mitigation	Impact on designated sites (SDNP/Rewell Wood Complex Site of Nature Conservation Interest (SNCI), Binsted Wood Complex SNCI and Tortington Common AWI) and views from historic Arundel. However improvement in severance, noise, air quality and section of A27 passed to SDNP.	Impact on designated sites (SDNP/Barns Copse and Three Corner Wood) and views from historic Arundel. Impact on historic townscape and community of Binsted and Walberton. However improvement in severance, noise, air quality and section of A27 passed to SDNP.	Impact on designated sites (SDNP/Stewards Copse and Tortington Common AWI), Birch Close estate and views from historic Arundel. However improvement in severance, noise, air quality and section of A27 passed to SDNP.	Impact on severance; noise and air quality through Arundel and townscape views affected by the widened carriageway and new River Arun crossing. However, less impact on designated sites (SDNP and Ancient Woodland) though proposed tunnel is 'cut and cover' and therefore will have impact on Screens Wood AWI.	Improvement of flows through town with minimal impact to land will provide some benefit to the environment.
	Beneficial impact	Beneficial impact	Beneficial impact	Neutral/Marginal impact	Beneficial impact
Providing opportunities for improved accessibility for all users	Separate pedestrian / cycleway access will be provid improving vulnerable user access.	ed. Existing A27 will be retained except to the west o	f Arundel and District Community Hospital, thereby	Separate pedestrian / cycleway access will be provided. Dualling through town will cause increased issues for pedestrians crossing the A27.	Partially off-road cycle footpath will improve accessibility to Arundel town centre.



Table 6-3: Summary of Strategic fit for Worthing options

	A	В	С	D	E	F	G	
	(Tunnelling)	(Tunnel/Dualling)	(Bypass/Tunnel)	(Bypass/Dualling)	(Dualling/Tunnel)	(Online Dualling)	LOW COST (Localised improvements)	
Regional Transport and Spatia	al Strategy and local objectives fit							
	Beneficial impact	Beneficial impact	Beneficial impact	Beneficial impact	Beneficial impact	Beneficial impact	Beneficial impact	
National Policy Alignment	Aligns with the National Policy Statement for National Netw • Networks with the capacity and connectivity to support nat • Networks which support and improve journey quality, relia • Networks which support the delivery of environmental goal • Networks which join up our communities and effectively to	ional and local economic activity and facilitate bility and safety. ✓ Is and the move to a low carbon economy ×	,	National Networks are set out as:				
	Large Beneficial impact	Beneficial impact	Beneficial impact	Beneficial impact	Beneficial impact	Beneficial impact	Beneficial impact	
Sub-National Policy Alignment	With reference to the A27 the C2C SEP states " Growth in Littlehampton and Bognor Regis. Without fail, every consuldual carriageway standard. This would help to stimulate but	ation with businesses has brought up investr	nent in A27 improvements as a top	priority for growth." The C2C SI				
	Large Beneficial impact	Large Beneficial impact	Large Beneficial impact	Beneficial impact	Beneficial impact	Beneficial impact	Beneficial impact	
Local Policy Alignment	The West Sussex Local Transport Plan (2011-2026) states performance due to its unreliability and congestion." One compercial improve reliability and safety and increase the competitiven	f the four highest priorities in the Local Trans	sport Plan is "Improvements to the					
Option Objectives Fit								
	Large Beneficial impact	Beneficial impact	Beneficial impact	Beneficial impact	Beneficial impact	Beneficial impact	Beneficial impact	
Reducing travel time and improving journey time reliability in the key hotspot area	Most traffic is concentrated where the road is reduced to one lane per direction and at specific junctions. Tunnels would allow traffic to bypass these congested areas therefore increasing journey time reliability.	Traffic is concentrated where the road is reduced to one lane per direction and at specific junctions. A tunnel would allow traffic to bypass these congested areas, increasing journey time reliability in Worthing. Dualling in Worthing would produce less benefit but would still significantly reduce travel time.	The bypass and tunnel would be allowed bypass the areas currently congested. Travel time and reliability would be improved at both Worthing and Lancing.	The bypass would help avoid/reduce congestion, while dualling in Lancing would improve the throughput capacity. Travel time and reliability would be slightly improved at both Worthing and Lancing.	The tunnel at Lancing would bypass areas currently congested, while dualling at Worthing would improve the throughput capacity. Travel time and reliability would be slightly improved at both Worthing and Lancing.	Dualling at both Worthing and Lancing would improve the throughput capacity. Travel time and reliability would be slightly improved at both Worthing and Lancing.	The combination of junction improvements, turning restrictions, cycle and pedestrian crossing improvements and public transport enhancements would help reduce travel time and improve reliability at both Worthing and Lancing.	
	Large Beneficial impact	Beneficial impact	Large Beneficial impact	Beneficial impact	Beneficial impact	Neutral impact	Neutral impact	
Reducing severance impacts	Significantly reduced traffic in congested areas and cycle and walking improvements allow for easier N-S connection.	Reduced traffic in congested areas and cycle and walking improvements allow for easier N-S connection. However, dualled sections would increase severance as there would be greater traffic flow along the A27.	Significantly reduced traffic in congested areas and cycle and walking improvements allow for easier N-S connection.	Reduced traffic in congested areas and cycle and walking improvements allow for easier N-S connection.	Reduced traffic in congested areas and cycle and walking improvements allow for easier N-S connection. However, dualled sections would increase severance as there would be greater traffic flow along the A27.	Reduced traffic congestion and cycle and walking improvements would allow for easier N-S connection. However, dualled sections would increase severance as there would be greater traffic flow along the A27.	Reduced traffic congestion and cycle and walking improvements would allow for easier N-S connection. However, increased traffic flow along the A27 would increase severance.	
Enabling authorities to	Large Beneficial impact	Beneficial impact	Beneficial impact	Beneficial impact	Beneficial impact	Beneficial impact	Beneficial impact	
manage impact of planned growth and support the economy	The option would provide greater capacity to meet future demand. Increased reliability, safety and capacity on the Strategic Road Network (SRN) will give more confidence to investors and encourage people to visit and invest in the area.							
Providing safer roads which	Large Beneficial impact	Beneficial impact	Beneficial impact	Beneficial impact	Beneficial impact	Beneficial impact	Beneficial impact	
are resilient to delay and which are able to adequately cater for the impacts of adverse weather	Most accidents are reported at junctions; by reducing the flow at these conflict points the safety record is likely to improve. The provision of tunnels would reduce the number of conflict points therefore reducing accidents.	Reduced number of conflict points will incre	ase safety on the SRN.					
	Adverse impact	Adverse impact	Large adverse impact	Large adverse impact	Adverse impact	Neutral/Marginal impact	Neutral/Marginal impact	
Minimising impacts on the natural environment and optimise environmental opportunities and mitigation	Noise and pollution in the built area would be slightly reduce would increase at the tunnel access points. Groundwater co		The bypass would infringe on the Estate.	ne National Park and Sompting	Noise and pollution in the built area would be slightly reduced in the areas bypassed by the tunnel, but would increase at the access points. Groundwater contamination could be an issue.	Little/no reduction in air pollution and air q	uality.	
Providing opportunities for	Beneficial impact	Neutral/Marginal impact	Neutral/Marginal impact	Neutral/Marginal impact	Neutral/Marginal impact	Neutral/Marginal impact	Neutral/Marginal impact	
improved accessibility for all users	Accessibility would improve for vehicle users, cyclists and pedestrians because of the increase in capacity, reduction in journey times and improved crossings.	Accessibility would improve for vehicle user	s, cyclists and pedestrians becaus	e of the increase in capacity, redu	uction in journey times and improved crossin	ngs. Turning restrictions, however, would off	set this benefit.	



Table 6-4: Summary of Strategic fit for East of Lewes options

- 31 -

	A Dual Offline Route	B Single Offline Route	C Wilmington Bypass	D Selmeston Bypass	E Folkington Link	F Low Cost / Do Minimum
Regional Transport and Spatial Strategy a		Single Offline Route	wiinington bypass	Seillieston bypass	FOIKING LINK	LOW COSt / DO WIITIIIIIUIII
Regional Transport and Spatial Strategy a	Beneficial impact	Beneficial impact	Beneficial impact	Beneficial impact	Beneficial impact	Neutral/Marginal impact
National Policy Alignment	Aligns with the National Policy Statement for	National Networks (NPS) in terms of the C y to support national and local economic ac ey quality, reliability and safety. ironmental goals and the move to a low ca	Government's vision and strategic objectives for ctivity and facilitate growth and create jobs. ✓			
	Large Beneficial impact	Large Beneficial impact	Neutral/Marginal impact	Neutral/Marginal impact	Neutral/Marginal impact	Neutral/Marginal impact
Sub-National Policy Alignment			des information that "Business has identified the orting businesses and housing growth plans in th			s to address these constraints is vitally
	Large Beneficial impact	Large Beneficial impact	Neutral/Marginal impact	Neutral/Marginal impact	Neutral/Marginal impact	Neutral/Marginal impact
Local Policy Alignment	The East Sussex Local Transport Plan report most effective package of measures to delive	rts that the demands of additional housing er housing and economic growth in Eastbo	growth on the local and regional road network vurne and South Wealden.	will increase stress on key points on the A2	7/A22 and the A271 in particular. A range o	f measures have been to determine the
Option Objectives Fit						
	Large Beneficial impact	Large Beneficial impact	Beneficial impact	Neutral/Marginal impact	Beneficial impact	Neutral/Marginal impact
Reducing travel time and improving journey time reliability in the key hotspot area	Conflict between local and strategic traffic intermediary junctions to minimise journey tir		New bypass would reduce journey times between Wilmington and Polegate bypassing the A27/A22770 signals	New bypass would improve journey times through Selmeston but have little impact for the corridor overall.	New link road would reduce journey time through Polegate but not the remainder of the corridor.	Slightly better journey times between Southerham and Beddingham. Limited impact overall
	Large Beneficial impact	Large Beneficial impact	Beneficial impact	Beneficial impact	Neutral/Marginal impact	Neutral/Marginal impact
Reducing severance impacts	New bypass would significantly reduce the allowing pedestrians and other VRUs to cros		Bypass would reduce the amount of traffic passing through Wilmington and Polegate allowing VRUs to cross more easily.	Bypass would reduce the amount of traffic passing through Selmeston allowing non-motorised road users to cross more easily.	Limited impact on severance for the corridor.	Limited impact on severance for the corridor.
	Large Beneficial impact	Large Beneficial impact	Beneficial impact	Neutral/Marginal impact	Beneficial impact	Adverse impact
Enabling local planning authorities to manage the impact of planned growth and in doing so support the wider economy	New bypass would provide additional cap encourage investment in the local area.	pacity to cope with future growth and	New bypass would provide additional capacity to cope with future growth around Polegate and Eastbourne and encourage future investment	Limited impact on capacity and the ability to cater for future growth.	Link road would increase capacity around Polegate supporting growth in Wealden and Eastbourne. Could also unlock land for development	Junction improvements between Lewes and Polegate could reduce capacity.
	Large Beneficial impact	Large Beneficial impact	Beneficial impact	Beneficial impact	Beneficial impact	Neutral/Marginal impact
Providing safer roads which are resilient to delay and which are able to adequately cater for the impacts of adverse weather	New road would be free of intermediary junct delay. Would also provide an alternative to the		New bypass would reduce the amount of traffic passing through Wilmington and Polegate which are prone to accidents. Would also provide an alternative to exiting A27 during times of adverse weather.	New bypass would improve safety for road users in the Selmeston area and bypass an area which is prone to accidents.	New link road provides an alternative to the existing A27 and bypasses areas that are prone to accidents.	Limited impact on safety and resilience.
Minimising impacts on the natural	Large adverse impact	Large adverse impact	Adverse impact	Large adverse impact	Adverse impact	Neutral/Marginal impact
environment and optimise environmental opportunities and mitigation	The new carriageway would have a signific north of the National Park and affect views from also. Existing road could be downgraded wh	om it. Increase in noise pollution expected	New bypass would have a significant impact on the greenfield land to the north of the National Park and affect views from it.	New bypass would pass through the National Park to the south of Selmeston.	New link would have an impact on the greenfield land to the north of the National Park and be visible from it.	Limited impact on the natural environment.
	Large Beneficial impact	Large Beneficial impact	Beneficial impact	Beneficial impact	Beneficial impact	Beneficial impact
Providing opportunities for improved accessibility for all users	Existing route could be downgraded promo space footway/cycleway would improve acce		Existing A27 between Wilmington and Polegate could be downgraded promoting accessibility for VRUs. New shared space footway/cycleway would improve accessibility for the entire corridor.	Accessibility improved at Selmeston. New shared space footway/cycleway would improve accessibility for the entire corridor.	New shared space footway/cycleway wo corridor.	ould improve accessibility for the entire



6.3 Economic Impact of Options

6.3.1 This section of the Option Assessment Framework considers a large number of assessment areas grouped into the six key headings, summarised below:

Impact on the Economy:

- Business Users and Transport Providers;
- Reliability;
- Regeneration; and
- Wider Impacts.

Impact on the Environment:

- Noise:
- Air Quality;
- Greenhouse Gases;
- Landscape;
- Townscape;
- Historic Environment;
- Biodiversity; and
- Water Environment.

Impact on Society:

- Non-Business Users;
- Physical Activity;
- Journey Quality;
- Accidents:
- Security;
- Access to Services;
- Affordability;
- Severance; and
- Option Values.

Public Account Impacts:

- Cost to Broad Transport Budget; and
- Indirect Tax Revenues.
- **Distributional Impacts**, (considering User benefits; Noise; Air Quality; Accidents; Security; Severance; Accessibility; Personal Affordability):
- Indicative Benefit Cost Ratio (BCR):
 - Cost to Private Sector;
 - Indicative Net Present Value; and
 - Indicative Economic BCR.
- 6.3.2 Table 6-5, Table 6-6 and Table 6-7 summarise the assessment of the **Impact on Economy** of the options considered for each of the hotspots.
- 6.3.3 Table 6-8, Table 6-9 and Table 6-10 summarise the assessment of the **Impact on Environment** of the options considered for each of the hotspots. Background environmental information collated during Stage 1 has informed this appraisal.
- 6.3.4 Table 6-11, Table 6-12 and Table 6-13 summarise the assessment of the **Impact on Society** of the options considered for each of the three hotspots.



Table 6-5: Summary of Arundel options (Impact on Economy)

	A Off-line – through National Park	B Off-line – longer to avoid National Park	C Off-line – close to town limits/through National Park	D On-line dualling + 250m tunnel + bypass	E LOW COST / DO MINIMUM
Business Users and	Beneficial impact	Marginal impact	Beneficial impact	Marginal impact	Marginal / Neutral impact
Transport Providers	Increased reliability, safety and shorter travelling times including business efficiency in terms of deliveries, and improve the daffected by rerouting the A27 (e.g. White Swan PH).		Slight increase to reliability and shorter travelling times due to increased capacity. Does not address the congestion resulting from at-grade junctions through the town without further improvements.	Limited additional capacity will be provided, and hence little in journey time savings.	
Reliability0	Beneficial impact	Beneficial impact	Beneficial impact	Neutral/Marginal impact	Marginal / Neutral impact
	The proposed option should provide significant additional cap the network to better deal with incidents and improve overall r		Slight increase to reliability and shorter travelling times due to increased capacity. Does not address the congestion resulting from at-grade junctions through the town without further improvements.	Limited additional capacity will be provided, and hence little in journey reliability.	
Regeneration	Beneficial impact	Beneficial impact	Beneficial impact	Beneficial impact	Marginal / Neutral impact
	Increased capacity will offer travellers the benefit of improved development and job creation in Arun District maximising opp		upport Arun District's plans for local housing	Limited additional capacity will be provided, and hence little impact on regeneration.	
Wider Impacts	Beneficial impact	Beneficial impact	Beneficial impact	Beneficial impact	Marginal / Neutral impact
	Increased reliability, safety and capacity on the Strategic Roa experience local attractions. Business surveys have identified providing improved opportunities for improved access via the	significant wider benefits as potentially resulting	Increased reliability, safety and capacity on the Strategic Road Network will give more confidence to investors and potentially encourage more visitors to experience local attractions.	No impact anticipated due to the local nature of the package.	

Table 6-6: Summary of Worthing options (Impact on Economy)

	A (Tunnelling)	B & E (Tunnel/Dualling)	C & D (Bypass/Tunnel) / (Bypass/Dualling)	F (Online Dualling)	G LOW COST (Localised improvements)			
Business Users and	Large Beneficial impact	Large Beneficial impact	Large Beneficial impact	Large Beneficial impact	Large Beneficial impact			
Transport Providers	The option is expected to have a large beneficial impact upon business users due to travel time savings on journeys through Worthing (both east-west and north-south) and Lancing resulting from a reduction in delays along links and at junctions. However, there would be a potentially large adverse impact due to delays during construction and maintenance.	in delays along links and at junctions.	cial impact upon business users due to travel time sav	vings on journeys through Worthing (both east-west and r a large amount of traffic management.	north-south) and Lancing resulting from a reduction			
Reliability	Beneficial impact	Beneficial impact	Beneficial impact	Beneficial impact	Beneficial impact			
	Diverting through-traffic along tunnels / grade-separated interchanges would allow road users to bypass congested areas and junctions, improving journey time reliability. Resilience would be improved as the network would be better equipped to deal with incidents and the mix of traffic types e.g. (HGVs and agricultural vehicles) travelling into and through Worthing / Lancing. Reliability for HGV business trips from Lancing to Worthing and the west would be improved.	Reduced congestion due to increased capacity along links and junctions would improve journey time reliability. Resilience would be improved as the network would be better equipped to deal with incidents and the mix of traffic types e.g. (HGVs and agricultural vehicles) travelling into and through Worthing / Lancing. Reliability for HGV business trips from Lancing to Worthing and the west would be improved.						
Regeneration	Beneficial impact	Beneficial impact	Beneficial impact	Beneficial impact	Beneficial impact			
	Positive impact on businesses in Worthing and Lancing (where GVA per job is currently well below mid Sussex, Horsham and Crawley) as it would improve access from the area to destinations to the east (along A27), west (A27 through Arundel) and north (A24). Business surveys indicate that the majority of business customers are located further than 15 miles from the area. Traffic rerouting through the town centre to avoid congestion on the A27 would be removed, improving the pedestrian environment.							
Wider Impacts	Beneficial impact	Beneficial impact	Beneficial impact	Beneficial impact	Beneficial impact			
	Increased journey time reliability, safety and capacity on the S strong economies in Portsmouth, Brighton and the Gatwick To		ee to investors in the area, and improve the overall attr	ractiveness of this part of the corridor and of Worthing an	d Lancing as business locations. Improved links to			



Table 6-7: Summary of East of Lewes options (Impact on Economy)

	A Dual Offline Route	B Single Offline Route	C Wilmington Bypass	D Selmeston Bypass	E Folkington Link	F Low Cost / Do Minimum
Business Users and Transport Providers	The option provides opportunities to better cater for local business trips and strategic transport movements thereby helping to unlock the growth potential in the area. Improved journey time reliability should also offer improved opportunities for public transport services, and benefits for business and communities in Polegate and Eastbourne. Although some local businesses may be adversely affected by the rerouting in		Separates some local business trips and strategic trips providing more efficiency. Better traffic flow through Cophall and Eastbourne Road signals will also provide improved efficiency for business users and transport providers.	A bypass at Selmeston would not improve journey times due to its short length. The other improvements should make marginal improvements to journey times and reliability but these have not been quantified.	Separates local business trips and strategic trips, providing greater efficiency and improved reliability. The proposals however offer little benefit for the corridor past Folkington to the west of Polegate.	Neutral/Marginal impact Improvements to the journey times through the Polegate junctions will provide localised benefits.
Reliability	Beneficial impact	Beneficial impact	Beneficial impact	Beneficial impact	Beneficial impact	Neutral/Marginal impact
	New route would have no intermediate junctions thereby improving journey time reliability for strategic traffic as well as local traffic which could use the current road alignment. This will also allow the network to better deal with incidents and a higher number of HGVs and slow moving vehicles. The single carriageway nature of the new option will however mean that reliability in the corridor will remain a problem putting increasing pressure on the existing route to have to occasionally operate as diversionary route.		A bypass at Willmington should improve journey time reliability for strategic traffic as well as local traffic.	A bypass at Selmeston would not improve journey times due to its short length. The other improvements should make marginal improvements to journey times and reliability but these have not been quantified.	Offers improved journey time reliability benefits between A27/A2270 signals and Cophall roundabout thereby improving access for local businesses.	Improvements to the journey times through the Polegate junctions will provide localised benefits.
Regeneration	Beneficial impact	Beneficial impact	Beneficial impact	Neutral/Marginal impact	Beneficial impact	Neutral/Marginal impact
	Consistent with plans to unlock economic growth in the area the new route should provide improved access, reliability and safety benefits and in doing so underpin Wealden and Eastbourne's plans for housing development and jobs creation.		The schemes are consistent with plans to unlock economic growth in the area through providing improved access, reliability and safety benefits and in doing so underpinning Wealden and Eastbourne's plan for housing development and jobs creation. The opportunities offered by the bypasses in local villages should provide scope for improved business investment.	No impact anticipated.	Will potentially help to unlock housing and employment site opportunities in the vicinity of Polegate.	No impact anticipated.
Wider Impacts	Beneficial impact	Beneficial impact	Beneficial impact	Neutral/Marginal impact	Beneficial impact	Neutral/Marginal impact
	Increased reliability and safety on the strate confidence to investors and encourage peo		The new alignment would reduce local junction access onto the A27 allowing the network to better deal with incidents and a higher number of HGVs and slow moving	No impact anticipated.	Provides more efficient movement of strategic traffic through Polegate and also offers the potential to unlock land for redevelopment. The scale of improvements	A marginal improvement to the efficient movement of strategic traffic through the Polegate junctions. The scale of improvements is however too small to

- 34 -



Table 6-8: Summary of Arundel options (Impact on Environment)

	A Off-line – through National Park	B Off-line – longer to avoid National Park	C Off-line – close to town limits/through National Park	D On-line dualling + 250m tunnel + bypass	E LOW COST / DO MINIMUM
Noise	Adverse impact	Adverse impact	Adverse impact	Adverse impact	Marginal / Neutral impact
	The bypass is expected to benefit properties around the Crossbush junction, with noise levels forecast to be lower generally than for the do-minimum option due to a reduction in through traffic. Additional properties and the National Park may however be adversely affected due to increased traffic noise from the bypass.	Expected to affect properties around the Crossbush junction, although noise levels for the option as a whole are forecast to be lower generally than for the do-minimum option due to there being less through traffic. Additional properties and residents and the National Park may also be adversely affected by the extension of the option to the west of Arundel.	The bypass is expected to benefit properties around the Crossbush junction, with noise levels forecast to be lower generally than for the do-minimum option due to a reduction in through traffic. Additional properties and the National Park may however be adversely affected due to increased traffic noise from the bypass. Properties within Birch Close and Hazel Grove could be adversely affected as the route will come in close proximity.	Properties adjacent to the existing A27 will be negatively affected due to an increase in the volume of traffic on the A27.	Localised improvements are unlikely to make more than a marginal impact on noise.
Air Quality	Adverse impact	Adverse impact	Adverse impact	Adverse impact	Marginal / Neutral impact
	Expected to be an increase in PM10 and NO2 levels, therefore a slight detrimental effect in terms of air quality. Pollutant levels are unlikely to exceed the air quality objectives and would progressively improve in future years. There are no Air Quality Management Areas (AQMA) within the boundary of the immediate scheme option areas. However, there are AQMAs at Storrington, Cowfold and Old Shoreham Road outside the boundary of the immediate option. All three areas have been declared as exceeding EU standards due to levels of traffic-related NOx impacts. Each of the areas would likely benefit from a better performing A27.	The option is expected to result in an increase in PM10 and NO2 levels, leading to a slight detrimental effect in terms of air quality. Pollutant levels are, however, unlikely to exceed the air quality objectives and would progressively improve in future years. There are no Air Quality Management Areas (AQMA) within the boundary of the immediate option areas. However, there are AQMAs at Storrington, Cowfold and Old Shoreham Road outside the boundary of the immediate options. A potentially beneficial effect of this option could be the opportunity it provides to encourage traffic to instead use the strategic road network.	Expected to be an increase in PM10 and NO2 levels, therefore a slight detrimental effect in terms of air quality. Pollutant levels are unlikely to exceed the air quality objectives and would progressively improve in future years. There are no Air Quality Management Areas (AQMA) within the boundary of the immediate option areas. However, there are AQMAs at Storrington, Cowfold and Old Shoreham Road outside the boundary of the immediate option. All three areas have been declared as exceeding EU standards due to levels of trafficrelated NOx impacts. Each of the areas would likely benefit from a better performing A27.	Expected to be an increase in PM10 and nitrous oxide (NO2) levels, therefore a slight detrimental effect in terms of air quality along the A27. There are no Air Quality Management Areas (AQMA) within the boundary of the immediate scheme option areas. However, there are AQMAs at Storrington, Cowfold and Old Shoreham Road outside the boundary of the immediate option. All three areas have been declared as exceeding EU standards due to levels of traffic-related NOx impacts. Each of the areas would likely benefit from a better performing A27.	Localised improvements are unlikely to make more than a marginal impact on air quality.
Greenhouse Gasses	Adverse impact	Adverse impact	Adverse impact	Neutral impact	Neutral impact
	Despite the scope for reducing congestion a probable increase in vehicle kms due to traffic diversion will likely increase the number of trips and hence Greenhouse gas impacts.	An increase in vehicle km due to unlocking congestion will increase the number of trips which will go through the area.	Despite the scope for reducing congestion a probable increase in total vehicle kms travelled due to traffic diversion will likely increase the number of trips and hence Greenhouse gas impacts.	Despite the scope for reducing congestion as this will be limited by the number of at-grade junctions along the existing A27.	No impact.
Landscape	Large adverse impact	Large adverse impact	Large adverse impact	Marginal / Neutral impact	Neutral impact
	Impacts on a landscape of high sensitivity and medium value at national level. Effects would include: • Heavy A27 traffic would cross Arun Valley on 1.5km embankment south of Arundel with a potential severe impact on character of the valley, its tranquillity and the setting of the historic town of Arundel. • Views from riverside footpaths and Ford Road will be severely affected. • Slight adverse impacts on views from houses at Arundel and Tortington. • Character and tranquillity of Tortington Common (replanted) ancient woodland severely affected. • Adverse impact on views and recreational value of well used public footpaths within the woods.	Affected landscape of high sensitivity and medium value at national level. Effects would include: • Heavy A27 traffic would cross Arun Valley on 1.5km embankment south of Arundel with severe impact on character of the valley, on its tranquillity and setting of the historic town of Arundel. • Views from riverside footpaths and Ford Road severely affected. • Slight adverse impacts on views from houses at Arundel and Tortington. • Moderate adverse impact on the character of the countryside between Binsted Wood and Binsted Lane and on the rural setting of Binsted hamlet, and for views from several properties in Binsted. • Slight to moderate adverse impact on views from several properties along Binsted Lane.	Impacts on a landscape of high sensitivity and medium value at national level. Effects would include: • Heavy A27 traffic would cross Arun Valley embankment south of Arundel with a potential severe impact on character of the valley, its tranquillity and the setting of the historic town of Arundel. • Views from riverside footpaths and Ford Road will be severely affected. • Adverse impacts on views from houses at Arundel and Tortington. • Character and tranquillity of Tortington Common (replanted) ancient woodland severely affected. • Adverse impact on views and recreational value of well used public footpaths within the woods. • Western grade separated junction encroaches on Paines Wood ancient woodland. Addition of a junction with Ford Road would marginally increase the impact	Limited impacts on a small part of the South Downs National Park on the boundary of the A27 tunnelled section could be offset by mitigation measures above ground.	No impact.



Townscape	Beneficial impact	Large adverse impact	Beneficial impact	Neutral impact	Neutral impact
	For properties near to the existing A27 route through Arundel there should be an improvement as a result of the major reduction in traffic. The severance effect of the existing A27 between the old town and Torton will be reduced by removal of trunk road traffic to the new bypass.	The townscape in Binsted and Walberton is likely to be significantly adversely affected. The townscape for properties near the existing route of the A27 through Arundel will be improved by major reduction in traffic. The severance effect of the existing A27 between the old town and Tortington / Torton will be reduced by removal of trunk road traffic to the new bypass.	For properties near to the existing A27 route through Arundel there should be an improvement as a result of the major reduction in traffic. The severance effect of the existing A27 between the old town and Torton will be reduced by removal of trunk road traffic to the new bypass.	No impact.	No impact.
Historic Environment	Adverse impact	Adverse impact	Large adverse impact	Neutral impact	Neutral impact
	Two Scheduled Ancient Monuments will be adversely affected – the series of ditched enclosures within Goblestubb's Copse, and Tortington Priory will be visually impacted. The peaceful setting of the priory will also be adversely affected. Other sites of lesser importance will also be affected.	A linear earthwork Scheduled Ancient Monument found in woodland to the north of the A27, believed to continue as far as Binsted, will be affected. Binsted church and rectory will also have their setting affected, as will Meadow Lodge, a Grade II Listed Building. Other sites of lower level designation may also potentially be affected.	Two Scheduled Ancient Monuments will be adversely affected – the series of ditched enclosures within Goblestubb's Copse, and Tortington Priory will be visually impacted. The peaceful setting of the priory will also be significantly affected. Other sites of lesser importance will also be affected.	No impact.	No impact.
Biodiversity	Large adverse impact	Adverse impact	Large adverse impact	Marginal / Neutral impact	Neutral impact
	The Pink/Blue Route impacts on the designated sites at Rewell Wood Complex SNCI (moderate), Binsted Wood Complex SNCI (large) and Tortington Common AWI (large). Impacts will also be felt on terrestrial habitat (woodland, arable fields, water meadows / improved grazing marsh, semi-improved pasture, hedgerows, verges and scattered mature trees and an area of tall ruderals), aquatic habitat (River Arun and associated floodplain, other watercourses and ditches, and standing water / ponds), and habitat potential utilised by faunal species. Several protected species may be adversely affected.	The Brown Route impacts on designated sites: South Downs National Park (slight), Binsted Wood Complex SNCI (neutral / slight). Impact on terrestrial habitat (woodland, arable fields, water meadows / improved grazing marsh, semi-improved pasture, hedgerows, verges and scattered mature trees), aquatic habitat (River Arun and associated floodplain, other watercourses and ditches, and standing water / ponds), and habitat potential utilised by faunal species. Several protected species may be adversely affected.	The North of Tortington Priory route impacts on the designated sites at Rewell Wood Complex SNCI (moderate), Binsted Wood Complex SNCI (large) and Tortington Common AWI (large). Impacts will also be felt on terrestrial habitat (woodland, arable fields, water meadows / improved grazing marsh, semi-improved pasture, hedgerows, verges and scattered mature trees and an area of tall ruderals), aquatic habitat (River Arun and associated floodplain, other watercourses and ditches, and standing water / ponds), and habitat potential utilised by faunal species. Several protected species may be adversely affected.	Limited impacts on a small part of the South Downs National Park on the boundary of the A27 tunnelled section could be offset by mitigation measures above ground.	No impact.
Water Environment	Adverse impact	Adverse impact	Adverse impact	Neutral impact	Neutral impact
	Impact on water features from construction works, particularly for minor watercourses and ponds in the vicinity of the proposed route. Operational discharges not likely to significantly degrade water quality and inclusion of appropriate mitigation techniques should improve the quality of run-off. Potential for accidental spillage to adversely affect water quality, hence there is a need for effective contingency plans. No Groundwater Source Protection Zones affected.	There is identified to be a potential impact on water features from option construction works, particularly for minor watercourses and ponds in the vicinity of the proposed route. Operational discharges however not likely to significantly degrade water quality and inclusion of appropriate mitigation techniques should improve the quality of run-off. No Groundwater Source Protection Zones are assumed to be affected.	Impact on water features from construction works, particularly for minor watercourses and ponds in the vicinity of the proposed route. Operational discharges not likely to significantly degrade water quality and inclusion of appropriate mitigation techniques should improve the quality of run-off. Potential for accidental spillage to adversely affect water quality, hence there is a need for effective contingency plans. No Groundwater Source Protection Zones affected. Issues may arise when implementing a viaduct.	Limited impacts on groundwater in tunnelled section.	No impact.



Table 6-9: Summary of Worthing options (Impact on Environment)

	A	B & E	C & D	F	G
	(Tunnelling)	(Tunnel/Dualling)	(Bypass/Tunnel) / (Bypass/Dualling)	(Online Dualling)	LOW COST (Localised improvements)
loise	Beneficial impact	Beneficial impact	Beneficial impact	Adverse impact	Beneficial impact
	There would be a positive impact expected because of reduced traffic on the existing A27, with a large proportion of traffic being diverted into the tunnelled sections. There would be a reduction in noise on alternative routes such as the A29/A283 through Storrington and Washington as through-traffic would route along the improved A27.	There would be a positive impact expected because of reduced traffic on the A27 tunnelled sections and a negative impact on the dualled sections. There would be a reduction in noise on alternative routes such as the A29/A283 through Storrington and Washington as through-traffic would route along the improved A27.	There would be a positive impact expected because of reduced traffic on the A27 tunnelled / bypass sections and a negative impact on the dualled sections. There would be a reduction in noise on alternative routes such as the A29/A283 through Storrington and Washington as through-traffic would route along the improved A27.	There would be a negative impact expected because of increased traffic on the existing A27. There would be a reduction in noise on alternative routes such as the A29/A283 through Storrington and Washington as through-traffic would route along the improved A27.	There would be a negative impact expected because of increased traffic on the existing A27. There would be a reduction in noise on alternative routes such as the A29/A283 through Storrington and Washington as through-traffic would route along the improved A27.
Air Quality	Beneficial impact	Beneficial impact	Beneficial impact	Beneficial impact	Beneficial impact
	There would be a positive impact expected because of reduced traffic and congestion on the existing A27, with a large proportion of traffic being diverted into the tunnelled sections. This would be expected to have a positive impact upon the Grove Lodge AQMA. There would be a reduction in HGV/general traffic demand on alternative routes such as the A29/A283 through Storrington and Washington as through-traffic would route along the improved A27.	There would be a positive impact expected because of reduced traffic on the A27 tunnelled sections and a negative impact on the dualled sections. There would be a reduction in emissions on alternative routes such as the A29/A283 through Storrington and Washington as through-traffic would route along the improved A27.	There would be a positive impact expected because of reduced traffic on the A27 tunnelled / bypass sections and a negative impact on the dualled sections. There would be a reduction in emissions on alternative routes such as the A29/A283 through Storrington and Washington as through-traffic would route along the improved A27.	There would be a negative impact because of increased traffic on the existing A27, albeit with reduced congestion and increased average speeds (which would have a positive impact). Overall a slight positive impact upon the Grove Lodge AQMA would be expected. There would be a reduction in HGV/general traffic demand on alternative routes such as the A29/A283 through Storrington and Washington as through-traffic would route along the improved A27.	There would be a negative impact because of increased traffic on the existing A27, albeit with reduced congestion and increased average speeds (which would have a positive impact). Overall a slight positive impact upon the Grove Lodge AQMA would be expected. There would be a reduction in HGV/general traffic demand on alternative routes such as the A29/A283 through Storrington and Washington as through-traffic would route along the improved A27.
Greenhouse	Beneficial impact	Beneficial impact	Beneficial impact	Beneficial impact	Beneficial impact
Gasses	A positive impact would be expected as the reduction in congestion along the A27 would reduce acceleration and fuel consumption, reducing carbon emissions.	A positive impact would be expected as the reduction in congestion along the A27 would reduce acceleration and fuel consumption, reducing carbon emissions.	A positive impact would be expected as the reduction in congestion along the A27 would reduce acceleration and fuel consumption, reducing carbon emissions.	A positive impact would be expected as the reduction in congestion along the A27 would reduce acceleration and fuel consumption, reducing carbon emissions.	A positive impact would be expected as the reduction in congestion along the A27 would reduce acceleration and fuel consumption, reducing carbon emissions.
Landscape	Adverse impact	Adverse impact	Large Adverse impact	Neutral/Marginal impact	Neutral/Marginal impact
	There would be limited impact along the majority of the route as the option is a bored tunnel. However, the off-line portals and grade-separated junction in Worthing to provide access to Grove Lodge roundabout will have an adverse impact on the landscape.	There would be limited impact along the tunnelled section of the A27. However, the off-line portals and grade-separated junction in Worthing to provide access to Grove Lodge roundabout will have an adverse impact on the landscape.	There would be limited impact along the majority of the route as the option is a bored tunnel. However, the off-line portals and grade-separated junction in Worthing to provide access to Grove Lodge roundabout will have an adverse impact on the landscape.	No major impact to landscape character.	
Townscape	Neutral/Marginal impact	Neutral/Marginal impact	Neutral/Marginal impact	Adverse impact	Neutral/Marginal impact
	Potential positive impact expected due to de-trunking of existing A27 and the potential to reduce diverting traffic along minor roads through the town and town centre. Tunnel portals and Grove Lodge access junction would have negative impact on Townscape.	Potential positive impact expected due to de-trunking of existing A27 and the potential to reduce diverting traffic along minor roads through the town and town centre. Tunnel portals and Grove Lodge access junction would have negative impact on Townscape. Dualled sections may have negative impact on existing properties.	Potential positive impact expected due to de-trunking of existing A27 and the potential to reduce diverting traffic along minor roads through the town and town centre. Tunnel portals and Grove Lodge access junction would have negative impact on Townscape. Dualled sections may have negative impact on existing properties.	Junction improvements not expected to affect the townsd separation. There would be an adverse impact on proper widened, in particular between Offington and Grove Lodg	ties bordering on the A27 sections that need to be
Historic	Neutral/Marginal impact	Neutral/Marginal impact	Large Adverse impact	Neutral/Marginal impact	Neutral/Marginal impact
Environment	Slight positive impact expected because of reduced traffic of traffic along minor roads through the town and town centre. Grove Lodge.		Adverse impact upon the Sompting Estate and South Downs National Park through which the bypass would run.	The Grove Lodge junction proposal may affect the setting not however been made. In Heritage terms there have be proximity of the A27, in the area between Lyons Way and discovering new sites is high. If widening is carried out, the Elsewhere the option is not expected to impact on known is neutral pending full assessment.	een a number of pre historic flint tool sites in close d Busticle Lane and, therefore, the potential for
Biodiversity	Adverse impact	Adverse impact	Large Adverse impact	Adverse impact	Adverse impact
	Negative impact on South Downs National Park land due to need to be completed to be certain of impact.	tunnel portals. Detailed biodiversity assessment will	Adverse impact upon the Sompting Estate and South Downs National Park through which the bypass would run. Detailed biodiversity assessment will need to be completed to be certain of impact.	The junction improvements will result in some loss of ver hedgerow, scrub and mature trees. There is the potential	
Water	Adverse impact	Adverse impact	Adverse impact	Neutral/Marginal impact	Neutral/Marginal impact
Environment	Possible contamination of surface and groundwater due to	tunnelled nature of the ention. Detailed accessment will no	ad to be completed to be certain of impact	There is a risk of contamination to a valuable potable wa	tor any ifer during construction. This impact can be

A27 Corridor Feasibility Study
November 2014

Prepared by Parsons Brinckerhoff for the Highways Agency



Table 6-10: Summary of East of Lewes options (Impact on Environment)

	A D. LOWIN D. L	B B	C	D	E	F
Naiss	Dual Offline Route	Single Offline Route	Wilmington Bypass	Selmeston Bypass	Folkington Link	Low Cost / Do Minimum
Noise	The new route would take traffic and particularly H however a detailed noise footprint assessment will will create adverse noise impacts on the National F	need to be undertaken to assess whether it	Neutral/Marginal impact The proposal should offer local properties marginal noise reduction benefits although impacts will vary from property to property. There may be greater noise impacts experienced in the National Park so detailed noise assessment work will need to be undertaken.	Beneficial impact The proposal should offer local properties marginal noise reduction benefits.	Neutral/Marginal impact Likely to be small noise benefit to property in Polegate. No real impact is expected as the new link will be reasonably close to the current alignment of the A27.	Neutral/Marginal impact Only localised impacts anticipated.
Air Quality	Beneficial impact	Beneficial impact	Neutral/Marginal impact	Beneficial impact	Neutral/Marginal impact	Neutral/Marginal impact
	The proposal should improve air quality around loo bypass.	cal villages as traffic is diverted onto the	The proposal should offer some air quality reduction benefits for properties immediately adjacent to the A27.	The proposal should offer local properties marginal air quality improvements.	The proposal should improve air quality around Polegate as traffic is diverted onto the bypass, but this may be offset by higher speeds and increased volumes on the new link.	Only localised impacts anticipated.
Greenhouse	Adverse impact	Adverse impact	Adverse impact	Neutral impact	Adverse impact	Beneficial impact
Gasses	The schemes increase in route length and constru	ction impacts will likely result in a marginally wo	rse Greenhouse Gas impact.	No impact anticipated.	The options increase in route length and construction impacts will result in worsening Greenhouse Gas impacts.	Reduction due to reduction in congestion at Polegate junctions.
Landscape	Adverse impact	Adverse impact	Adverse impact	Adverse impact	Adverse impact	Neutral impact
	Route would impact upon the South Downs and af Land take will be marginally less than for a dual camay be better opportunities for landscape impact r	arriageway alternative and as a result there	Careful design might offer opportunities for landscape enhancement through and around villages although the bypass would likely impact upon the long views from and across the National Park. It would impact upon the Folkington Estate.	The route cuts through the South Downs National Park. The impact has not yet been fully assessed.	Route would impact upon the South Downs and affect the views from across the National Park. Would impact upon the Folkington Estate.	No impacts.
Townscape	Beneficial impact	Beneficial impact	Beneficial impact	Neutral impact	Neutral/Marginal impact	Neutral impact
	Properties on the current route alignment should be effects of existing A27 on Wilmington, Selmeston a Settlements on the new alignment will be adversel	and local villages will also be reduced.	The options should offer some opportunities for improved townscape in Wilmington.	No impact anticipated.	Removes traffic through Polegate, although overall the link does not resolve severance/townscape issues at Wilmington and Selmeston.	No impacts.
Historic	Adverse impact	Adverse impact	Adverse impact	Neutral impact	Adverse impact	Neutral impact
Environment	Will likely impact on Wootton Manor grade 2 listed	building and other sensitive locations along the	alignment	No impact anticipated.	Will likely impact on Wooton Manor Grade 2 listed building.	No impacts.
Biodiversity	Adverse impact	Adverse impact	Adverse impact	Adverse impact	Adverse impact	Neutral impact
	The route cuts through agricultural fields. These ha	ave not yet been fully assessed in terms of their	biodiversity status.	The route cuts through the South Downs National Park. The impact has not yet been fully assessed.	The route cuts through fields. These have not yet been fully assessed in terms of their biodiversity status.	No impacts.
Water	Adverse impact	Adverse impact	Adverse impact	Adverse impact	Neutral/Marginal impact	Neutral impact
Environment	Route crosses numerous water courses and flood	plains.		The route cuts through the South Downs National Park. The impact has not yet been fully assessed.	Limited impact on groundwater is expected.	No impacts.

- 38 -



Table 6-11: Summary of Arundel options (Impact on Society)

	A	В	С	D	E
	Off-line – through National Park	Off-line – longer to avoid National Park	Off-line – close to town limits/through National Park	On-line dualling + 250m tunnel + bypass	LOW COST / DO MINIMUM
Non-Business Users (commuting	Beneficial impact	Beneficial impact	Beneficial impact	Beneficial impact	Neutral/Marginal impact
and others)	By reducing congestion and delay and improving overall journey reliability and safety an Arundel bypass should prove beneficial for commuters and local residents of the town. It also offers the potential for creating new and improved linkages to the South Downs National Park. The proposal should provide significant additional capacity and bypass the at-grade junctions providing local access to the town centre in Arundel. This will allow the network to better deal with incidents and the high numbers of HGVs and agricultural vehicles. If an incident occurs on the existing network, this can result in significant delays due to the lack of capacity and the lack of alternative routes. The option will enable the A27 to better deal with incidents as traffic has improved flexibility to move onto other lanes.	By reducing congestion and delay and improving overall journey reliability and safety an Arundel bypass should prove beneficial for commuters and local residents of the town. It also offers the potential for creating new and improved linkages to the South Downs National Park. The proposal should offer significant capacity and local access congestion relief benefits whilst also allowing the network to better deal with incidents and the relatively high numbers of HGVs and agricultural vehicles movements through the town.	By reducing congestion and delay and improving overall journey reliability and safety an Arundel bypass should prove beneficial for commuters and local residents of the town. It also offers the potential for creating new and improved linkages to the South Downs National Park. The proposal should provide significant additional capacity and a bypass the at-grade junctions providing local access to the town centre in Arundel. This will allow the network to better deal with incidents and the high numbers of HGVs and agricultural vehicles. If an incident occurs on the existing network, this can result in significant delays due to the lack of capacity and the lack of alternative routes. The option will enable the A27 to better deal with incidents as traffic has improved flexibility to move onto other lanes.	By reducing congestion and delay and improving overall journey reliability and safety an Arundel bypass should prove beneficial for commuters and local residents of the town. It also offers the potential for creating new and improved linkages to the South Downs National Park.	Marginal impact on the A27 but would provide more opportunities for sustainable mode users.
Physical Activity	Neutral/Marginal impact	Neutral/Marginal impact	Neutral/Marginal impact	Neutral/Marginal impact	Neutral/Marginal impact
	Negative impacts on the users of Public Rights of Way (PRoV	N's) crossed by the route are arguably outweighed by the	e positive impacts due to the removal of community severance in A	Arundel.	Marginal impact on the A27 but would provide more opportunities for sustainable mode users.
Journey Quality	Beneficial impact	Beneficial impact	Beneficial impact	Beneficial impact	Neutral/Marginal impact
	Impact on Journey Ambience will be moderately beneficial co accidents and route uncertainty will be considerably improved		iking, reduced congestion, and improved safety. As a result travel	ler stress, traveller frustration, fear of potential	No impact on journey quality.
Accidents	Beneficial impact	Beneficial impact	Beneficial impact	Beneficial impact	Neutral/Marginal impact
	Analysis of accident savings not done at this stage. Design to	o DMRB and reduction in traffic interfaces will improve th	e safety of the route.		No impact on safety.
Security	Neutral/Marginal impact	Neutral/Marginal impact	Neutral/Marginal impact	Neutral/Marginal impact	Neutral/Marginal impact
Access to Services	Little/ no impact on crime and terrorism. The option is very un	nlikely to have any effect on security and security was not Beneficial impact	identified as a challenge or problem for the option to address. Beneficial impact	Beneficial impact	Neutral/Marginal impact
			rundel, and improved links between the town and the railway stati b services in neighbouring towns such as Worthing, Bognor and C		Marginal impact on the A27 but would provide more opportunities for sustainable mode users.
Affordability	Not assessed	Not assessed	Not assessed	Not assessed	Not assessed
Severance	Beneficial impact	Adverse impact	Beneficial impact	Adverse Impact	Neutral/Marginal impact
	Through relieving the existing A27 route through Arundel the Rights of Way may be impacted by the option but these impa severance.		nd the areas to the south of the A27. Some existing Public option has been deemed to have a "Slight beneficial" impact on	By increasing the volume of traffic through the town along the existing A27, severance will be worsened.	No impact.
Option Values	Neutral	Neutral	Neutral	Neutral	Neutral
	The options do not result in the provision of new public transp	port services.			

A27 Corridor Feasibility Study
November 2014

Prepared by Parsons Brinckerhoff for the Highways Agency



Table 6-12: Summary of Worthing options (Impact on Society)

	A	B&E	C & D	F	G
	(Tunnelling)	(Tunnel/Dualling)	(Bypass/Tunnel) / (Bypass/Dualling)	(Online Dualling)	LOW COST (Localised improvements)
Non-Business Users (commuting and others)	Large Beneficial impact	Large Beneficial impact	Large Beneficial impact	Large Beneficial impact	Large Beneficial impact
	Lancing resulting from a reduction in delays along Diverting through-traffic along tunnels / grade-sepa	arated interchanges would allow road users to bypa /ed as the network would be better equipped to dea	ss congested areas and junctions, improving	time savings on journeys through Worthing and Lar and at junctions. Reduced congestion due to increased capacity alor	work would be better equipped to deal with incidents ural vehicles) travelling into and through Worthing /
Physical Activity	Beneficial impact	Beneficial impact	Beneficial impact	Neutral/Marginal impact	Neutral/Marginal impact
	Positive impact due to the reduction in community improved and the resultant scope for increased ph	severance as NMU facilities across the existing A2 sysical activity for travellers within the town.	7 and to the South Downs National Park could be	The option as configured does not provide an opposimproved pedestrian routes along the existing A27.	rtunity to introduce new cycle lanes or new or
Journey Quality	Beneficial impact	Beneficial impact	Beneficial impact	Beneficial impact	Beneficial impact
	Traveller stress, frustration, fear of potential accide	ents and route uncertainty should be reduced which	will have a positive impact upon journey quality.	Traveller stress, frustration, fear of potential accider have a positive impact upon journey quality.	nts and route uncertainty should be reduced which will
Accidents	Beneficial impact	Beneficial impact	Beneficial impact	Beneficial impact	Neutral/Marginal impact
Accidents	<u>'</u>	Beneficial impact from the proposed option has been assessed using	'	Beneficial impact Analysis of accident savings not done at this stage. should however improve the safety of the route.	
Accidents Security	<u>'</u>	1	'	Analysis of accident savings not done at this stage.	
	Economic benefit due to accident savings arising f	from the proposed option has been assessed using	COBA-LT. Neutral/Marginal impact	Analysis of accident savings not done at this stage. should however improve the safety of the route. Neutral/Marginal impact	Design to DMRB and reduction in traffic interfaces Neutral/Marginal impact is very unlikely to have any effect on security and this
	Economic benefit due to accident savings arising f Neutral/Marginal impact A tunnel may raise issues for security given its end	from the proposed option has been assessed using Neutral/Marginal impact	COBA-LT. Neutral/Marginal impact	Analysis of accident savings not done at this stage. should however improve the safety of the route. Neutral/Marginal impact Little/ no impact on crime and terrorism. The option	Design to DMRB and reduction in traffic interfaces Neutral/Marginal impact is very unlikely to have any effect on security and this
Security	Economic benefit due to accident savings arising for Neutral/Marginal impact A tunnel may raise issues for security given its end means of a detailed operational plan.	rom the proposed option has been assessed using Neutral/Marginal impact closed nature and its significance as a piece of infra Neutral/Marginal impact	Neutral/Marginal impact structure. These issues would be dealt with by	Analysis of accident savings not done at this stage. should however improve the safety of the route. Neutral/Marginal impact Little/ no impact on crime and terrorism. The option was not identified as a challenge or problem for the Neutral/Marginal impact It is unlikely that this option will result in a change in	Design to DMRB and reduction in traffic interfaces Neutral/Marginal impact
Security	Economic benefit due to accident savings arising for Neutral/Marginal impact A tunnel may raise issues for security given its end means of a detailed operational plan. Neutral/Marginal impact	rom the proposed option has been assessed using Neutral/Marginal impact closed nature and its significance as a piece of infra Neutral/Marginal impact	Neutral/Marginal impact structure. These issues would be dealt with by	Analysis of accident savings not done at this stage. should however improve the safety of the route. Neutral/Marginal impact Little/ no impact on crime and terrorism. The option was not identified as a challenge or problem for the Neutral/Marginal impact It is unlikely that this option will result in a change ir services or any significant changes to public transplate a neutral impact on Accessibility. Depending of	Design to DMRB and reduction in traffic interfaces Neutral/Marginal impact
Security Access to Services	Economic benefit due to accident savings arising for Neutral/Marginal impact A tunnel may raise issues for security given its end means of a detailed operational plan. Neutral/Marginal impact The option is not expected to alter access to service.	Neutral/Marginal impact Closed nature and its significance as a piece of infra Neutral/Marginal impact Neutral/Marginal impact ces.	Neutral/Marginal impact structure. These issues would be dealt with by Neutral/Marginal impact	Analysis of accident savings not done at this stage. should however improve the safety of the route. Neutral/Marginal impact Little/ no impact on crime and terrorism. The option was not identified as a challenge or problem for the Neutral/Marginal impact It is unlikely that this option will result in a change ir services or any significant changes to public transphave a neutral impact on Accessibility. Depending or reduced access to the A27 for certain properties.	Neutral/Marginal impact is very unlikely to have any effect on security and this option to address. Neutral/Marginal impact n routings or timings of current public transport ort provision. As such this option has been deemed to on detailed design options there is the potential for
Security Access to Services Affordability	Reutral/Marginal impact A tunnel may raise issues for security given its end means of a detailed operational plan. Neutral/Marginal impact Neutral/Marginal impact The option is not expected to alter access to service Not Assessed Beneficial impact Positive impact due to the reduction in community	Neutral/Marginal impact Closed nature and its significance as a piece of infra Neutral/Marginal impact Neutral/Marginal impact ces.	Neutral/Marginal impact Structure. These issues would be dealt with by Neutral/Marginal impact Not Assessed Beneficial impact 7 could be improved (including de-trunking	Analysis of accident savings not done at this stage. should however improve the safety of the route. Neutral/Marginal impact Little/ no impact on crime and terrorism. The option was not identified as a challenge or problem for the Neutral/Marginal impact It is unlikely that this option will result in a change ir services or any significant changes to public transphave a neutral impact on Accessibility. Depending or reduced access to the A27 for certain properties. Not Assessed Adverse impact	Neutral/Marginal impact is very unlikely to have any effect on security and this option to address. Neutral/Marginal impact Neutral/Marginal impact Neutral/Marginal impact routings or timings of current public transport ort provision. As such this option has been deemed to on detailed design options there is the potential for Not Assessed Adverse impact and would be worsened in sections where the route is stive impact, which could be mitigated by including

A27 Corridor Feasibility Study
November 2014

Prepared by Parsons Brinckerhoff for the Highways Agency



Table 6-13: Summary of East of Lewes options (Impact on Society)

Non-Business Users (commuting and	Dual Offline Route	Single Offline Route	Wilmington Bypass	Selmeston Bypass	Folkington Link	L C L D - Minimum
	D (1.11)		5 71	Sciiilestoii Dypass	roikington Link	Low Cost / Do Minimum
	Beneficial impact	Beneficial impact	Beneficial impact	Beneficial impact	Beneficial impact	Neutral impact
others)	By reducing congestion and delay and impr bypass should prove beneficial for commute current traffic. It also offers the potential for South Downs National Park. This scheme is expected to improve this se proposal should offer the potential for enable diversionary alternative route.	ers and residents of villages affected by creating new and improved linkages to the ction of the A27 day to day reliability. The	By reducing congestion and delay and improving overall journey reliability and safety a bypass should prove beneficial for commuters and residents of villages affected by current traffic. This scheme is expected to improve travel for commuters by improving day to day traffic reliability.	A bypass at Selmeston would not improve journey times due to its short length. The other improvements should make marginal improvements to journey times and reliability but these have not been quantified.	This scheme is expected to improve the day to day variability and reliability of the A27/ A2270 and Cophall roundabout. Aside from at these junctions little improvement is expected on other sections of the East of Lewes.	No impact.
Physical Activity	Beneficial impact	Beneficial impact	Beneficial impact	Neutral/Marginal impact	Neutral/Marginal impact	Neutral impact
	The option will potentially provide opportuni the existing A27 corridor providing better op	ties for improved cycle and VRU facilities in oportunities for increased physical activity.	The option will provide opportunities to introduce improved cycle facilities in certain locations, as the existing A27 will remain in the bypassed locations. The reduction in community severance should also offer opportunities to increase physical fitness.	No impact anticipated.	The townscape of Polegate is improved by the link bypassing the town. Some additional localised benefits are also anticipated.	No impact.
Journey Quality	Beneficial impact	Beneficial impact	Beneficial impact	Neutral/Marginal impact	Beneficial impact	Neutral/Marginal impact
	Improved reliability and safety should result in reduced traveller stress, frustration, fear of		accidents and route uncertainty.	No impact anticipated.	The improvements should result in improved safety and reduced congestion. As a result, there will be reduced traveller stress, frustration, fear of accidents and route uncertainty.	Marginally positive impact by reducing delays resulting from cyclists on the carriageway.
Accidents	Beneficial impact	Beneficial impact	Large Beneficial impact	Beneficial impact	Beneficial impact	Neutral/Marginal impact
	Economic benefit due to accident savings a LT.	rising from the proposed schemes to the east of	of Lewes have been assessed using COBA-	Design to DMRB standards and a reduction in traffic interfaces will improve the safety of the route, and in particular the access to/from Selmeston.	Although an analysis of accident savings has not been undertaken at this stage it is expected that there will be fewer accidents per million vehicle kms, with design to DMRB standards and a reduction in traffic interfaces improving route safety.	Marginally positive impact by reducing accidents result from cyclists conflicting with vehicles of the carriageway.
Security	Neutral/Marginal impact	Neutral/Marginal impact	Neutral/Marginal impact	Neutral/Marginal impact	Neutral/Marginal impact	Neutral impact
		and at the junctions should improve security. Cs not identified as a challenge or problem for th		No impact anticipated.	No impact.	No impact.
Access to Services	Beneficial impact	Beneficial impact	Neutral/Marginal impact	Neutral/Marginal impact	Neutral/Marginal impact	Neutral impact
	Existing A27 could be downgraded to a local transport services and or cycling along the	al road providing opportunities for new public corridor between Lewes and Polegate.	Little or no impact on access to services.	No impact anticipated.	The improved travel experience in the corridor should offer enhanced opportunities for travel to destinations such as Hastings, Brighton and the Gatwick Diamond.	No impact.
Affordability	Not assessed	Not assessed	Not assessed	Not assessed	Not assessed	Not assessed
Severance	Beneficial impact	Beneficial impact	Beneficial impact	Beneficial impact	Beneficial impact	Neutral impact
	A new bypass would allow the current A27 access road thereby reducing the negative		New bypass would allow the current A27 to be downgraded to a local road in some sections reducing severance and providing opportunities for improved local access.	New bypass would allow the current A27 to be downgraded and the town would no longer be severed.	A new bypass would allow the current A27 to serve as a local road, but severance impacts at Selmeston and Wilmington are not impacted.	No impact.

- 41 -



6.4 Outline Cost Estimates of Options

- 6.4.1 The cost estimates are based upon a route corridor level of design; this design was not considered to be the preferred or optimized option but was sufficient to allow an order of magnitude estimate to be ascertained. These designs were developed only in the horizontal dimension only; therefore no long sections are available.
- 6.4.2 The HA employed cost estimating specialists Benchmark to undertake a package of work to ascertain an Order of Magnitude Estimate. Benchmark applied a series of proforma which were completed with high level information on the options in question.
- Due to the high level nature of design development a number of working assumptions were made in order to complete the Benchmark proforma.
- Order of Magnitude Scheme Cost Estimates were then estimated by HA Commercial using their Roadworks Estimator tool in 2010 prices. These costs already contain an adjustment for delivery risk, optimism bias and inflation.
- 6.4.5 The approximate costs determined during Study Stage 2 are set out in Table 6-14, Table 6-15 and Table 6-16.

Table 6-14: Initial Cost Estimates for Options at Arundel

	A Off-line – through National Park	B Off-line – longer to avoid National Park	C Off-line – close to town limits/through National Park	D On-line dualling + 250m tunnel + bypass	E LOW COST / DO MINIMUM
Approx. cost (est. 2014)	£175m-£225m	£200m-£250m	£175m-£225m	£300m-£350m	£10m+

Table 6-15: Initial Cost Estimates for Options at Worthing and Lancing

	А	B & E	C & D	F	G
	(Tunnelling)	(Tunnel/ Dualling)	(Bypass/ Tunnel) / (Bypass/ Dualling)	(Online Dualling)	LOW COST (Localised improvements)
Approx. cost (est. 2014)	£1.2bn-£1.4bn	£450m-£950m	£550m - £950m	£75m-£125m	£50m

Table 6-16: Initial Cost Estimates for Options at East of Lewes

	А	В	С	D	Е	F
	Dual Offline Route	Single Offline Route	Wilmington Bypass	Selmeston Bypass	Folkington Link	Low Cost / Do Minimum
Approx. cost (est. 2014)	£375m- £425m	£275m- £325m	£75m-£100m	£40m-£50m	£35m-£45m	£10m+



Indirect Tax Revenues

6.4.6 It was assumed that there would be an overall increase in indirect tax revenues due to an increase in vehicle journeys travelling slightly further in distance (on bypass options). It is likely that this would be offset by the overall reduction in congestion across the corridor which would be likely to lead to more efficient journeys using less fuel.

6.5 Distributional Impacts of Options

6.5.1 Distributional impacts were not assessed as part of the A27 Corridor Feasibility Study.

6.6 Indicative Benefit Cost Ratio (BCR) of Options

- 6.6.1 The indicative Benefit Cost Ratio category is concerned with the:
 - Cost to the Private Sector:
 - Indicative Net Present Value; and
 - Indicative Economic BCR.
- The study did not distinguish between different potential sources of funding including third party or developer contributions. Such sources of funding would however be part of any future scheme development.
- 6.6.3 Whilst outline scheme cost estimates were developed during Study Stage 2, these were fully completed only in Study Stage 3. Furthermore, the transport models used during the Study Stage 3 assessment were still being developed for this purpose.
- As a result, a monetised assessment of the options impacts was not produced as part of Study Stage 3. As such, a NPV was not generated for each of the options considered at this stage. However, a high level assessment of the potential benefits of the package versus the likely scheme cost category was considered and is set out in the tables below.
- 6.6.5 As outlined previously, without a monetised assessment of the anticipated impacts of the packages of measures, it was not appropriate to generate a BCR. The high level assessment of the potential benefits of the package vs. the likely option cost category was considered as set out in Table 6-17, Table 6-18 and Table 6-19.
- 6.6.6 The categories were based on an estimation of how the quantifiable benefits of the scheme would compare to costs.
 - Significant Positive benefit exceed costs by a factor of 5 or more
 - Moderate Positive benefit exceed costs by a factor of between 2 and 5
 - Slight Positive benefits only just exceed costs
 - Slight Negative costs slightly exceed benefits
 - Moderate Negative costs exceed benefits by a factor of between 2 and 5
 - Significant Negative costs exceed benefits by a factor of 5 or more



Table 6-17: Indicative Benefit Cost Ratio - Options at Arundel

	A Off-line – through National Park	B Off-line – longer to avoid National Park	C Off-line – close to town limits/through National Park	D On-line dualling + 250m tunnel + bypass	E LOW COST / DO MINIMUM
Indicative NPV	Moderate Positive	Moderate Positive	Moderate Positive	Slight Positive	Slight Positive

Table 6-18: Indicative Benefit Cost Ratio - Options at Worthing and Lancing

	A (Tunnelling)	B & E (Tunnel/ Dualling)	C & D (Bypass/ Tunnel) / (Bypass/ Dualling)	F (Online Dualling)	G LOW COST (Localised improvements)
Indicative NPV	Moderate Negative	Slight to Moderate Positive	Slight to Moderate Positive	Significant Positive	Moderate Positive

Table 6-19: Indicative Benefit Cost Ratio - Options at East of Lewes

	A	В	С	D	E	F
	Dual Offline Route	Single Offline Route	Wilmington Bypass	Selmeston Bypass	Folkington Link	LOW COST / Do Minimum
 ndicative IPV	Slight Positive	Slight Positive	Significant Positive	Slight Negative	Significant Positive	Slight Negative

6.7 Financial and Commercial Considerations

6.7.1 As stated above, the financial and commercial implications of the options were not considered.

6.8 Deliverability of Options

- There are three key elements associated with the assessment of the Delivery Case:
 - Likely delivery agents;
 - · Stakeholder acceptability; and
 - Public acceptability.
- At this early stage of assessment, the study team identified only immediately obvious challenges to deliverability rather than attempt to consider the complexity of scheme delivery and how this is related to the potential number of delivery agents.
- 6.8.3 In terms of Stakeholder/Public acceptability, the study team made a qualitative assessment of the anticipated level of support or challenge from the respective groups in relation to the options.
- 6.8.4 Table 6-20, Table 6-21 and Table 6-22 summarise the assessment of the Delivery Case for the options considered.



Table 6-20: Deliverability - Options at Arundel

	A Off-line – through National Park	B Off-line – longer to avoid National Park	C Off-line – close to town/through National Park	D On-line dualling + 250m tunnel + bypass	E LOW COST / DO MINIMUM
	Medium Complexity	Medium Complexity	Medium Complexity	High Complexity	Low Complexity
Delivery Complexity	traffic and adjoinir Construction throu across floodplain. Risk in getting full take is required.	pe constructed with mining highway network / prough sections of South Dobacking of the environm combined with constructions.	operty. wns National Park and nental bodies. Land	Construction alongside current A27 through town centre. Traffic management including lower speed limits required along ~4km route.	Slight disruption during construction.
Stakeholder / Public Acceptability	impact on South I woodland within the Mixed views about local communities interests tend to comore directly impa	It to achieve as options of Downs National Park and the Park. It the options: for examp in support of Arundel B ppose a bypass. Although the National Park, idents in B on the edge	d possibly the ancient le, representatives of ypass, environmental gh Option A would , many prefer it	Arundel Residents, businesses and traffic would be adversely affected during the extended construction period. Least impact on SDNP.	Minor nature of option without major drawbacks will mean that public acceptance should be highly achievable.

Table 6-21: Deliverability - Options at Worthing and Lancing

	A B & E (Tunnelling) (Tunnel/ Dualling)		C & D (Bypass/ Tunnel) / (Bypass/ Dualling)	F (Online Dualling)	G LOW COST (Localised improvements)			
	Medium Complexity	Medium Complexity	Medium Complexity	Medium Complexity	Low Complexity			
Delivery Complexity	Existing topography would necessitate cuttings/embankments unless a lower alignment with tunnels adopted. Concerns about impact on groundwater would need to be addressed. Construction through sections of South Downs National Park.		Works generally off-line, therefore disruption minimised. Construction through South Downs National Park.	Significant disruption to this critical section (A27 & A24 traffic) during construction. Landtake from adjoining properties and level differences to adjoining property. Loss of mature planting.	Some disruption to existing traffic during construction works.			
	No specific evidence							
Stakeholder / Public Acceptability	Building the tunnel under the built area could create significant challenges in terms of nuisance and vibrations. The tunnel would also need to be designed to avoid groundwater contamination.		Objections raised during A27 Corridor Feasibility Study from Sompting Estate and local residents on the impact of the bypass on the existing landscape and South Downs National Park.	Principal objection likely to be from directly affected properties. Visual impact of elevated structure at Offington Corner.	Principal objection likely to be from directly affected properties. Visual impact of elevated structure at Offington Corner.			



Table 6-22: Deliverability - Options at East of Lewes

	A Dual Offline Route	B Single Offline Route	C Wilmington Bypass	D Selmeston Bypass	E Folkington Link	F LOW COST / Do Minimum		
	Medium Complexity		Medium Complexity	Low Complexity	Low Complexity	Low Complexity		
Delivery Complexity	Option feasible but crossing of the railway would need careful consideration. Little supporting evidence – this option was last investigated in early 1990's.		Statutory process combined with construction time could take up to 10 years. Option is feasible but crossing of the railway would need careful consideration.	Statutory process combined with construction time could take up to 10 years. Construction in South Downs National Park and local landowner affected.	Statutory process combined with construction time could take up to 10 years. Option is feasible but crossing of the railway would need careful consideration. Bullen's report evaluated the impact in 2004. South Wealden and Eastbourne Transport Study (2010) concluded that the bypass would be required.	South Wealden and Eastbourne Transport Study indicates that the improvements would provide capacity for the short term Should be possible to implement in the short to medium term		
	No specific evidence							
Stakeholder / Public Acceptability	Local support but also opposition e.g. environmental groups likely to oppose proposals. Environmental impacts as the bypass would be visible from the national park.		Bullen's report reviewed the impact but is now 10 years old. Only addresses a section of the A27 considered. Environmental impact as the bypass would be visible from the national park.	Environmental groups likely to oppose the bypass but would have sustainable transport benefits as a result.	Environmental impact as the bypass would be visible from the national park. Likely to be political opposition as well as support. Environmental groups likely to oppose the bypass but it would have sustainable transport benefits on the existing A27 as well.	Is in the adopted local plan Relatively short construction time although there will be delays at Polegate while improvements are being implemented. Would be generally supported.		

Public Acceptability

- 6.8.5 Given the nature of the A27 corridor, and its location in relation to the South Downs National Park, and its importance for a relatively large population along the South Coast, it is anticipated that a large number of diverse stakeholders will have an interest.
- 6.8.6 It is important to note that no formal consultation has been undertaken on the options outlined within this report. However, the study team did evaluate the potential level of stakeholder support or challenge. This drew upon views expressed during meetings of the Stakeholder Reference set up for the purpose of the A27 Corridor Feasibility study, as well as correspondence sent from a range of stakeholders including members of the public.
- 6.8.7 It is expected that a number of Stakeholder groups, such as the South Coast Alliance on Transport and the Environment (SCATE), Campaign for Better Transport (CBT), South Coast Against Roadbuilding (SCAR) and Campaign to Protect Rural England (CPRE), will strongly object to most proposals, but particularly those that involve new carriageway construction in the national park, such as the bypass of Arundel.





- 6.8.8 The South Downs National Park would object to any potential future schemes that would adversely impact upon the Park unless significant mitigation can be identified.
- 6.8.9 Conversely, it is anticipated that the options will obtain a substantial level of support from a range of groups including Local Authorities, Local Enterprise Partnerships, Chambers of Commerce, the Highways Agency and business groups. This would be as a result of the anticipated benefits of potential future schemes in relation to reducing journey times, improving journey time reliability / resilience of the route and the reduction in incidents expected across the corridor, all of which are anticipated to improve connectivity and facilitate subsequent economic growth.



7 CONCLUSIONS – IDENTIFICATION OF BETTER PERFORMING OPTIONS

This chapter provides a reminder of each stage of the sifting process and sets out the results.

7.1 Summary of Study Stage 2

- 7.1.1 Study Stage 2 assessed the range of infrastructure proposals that could address the challenges at the priority problem locations identified. This stage considered whether options are deliverable, affordable and offer value for money (VfM), and that were likely to achieve the intervention-specific objectives identified in Study Stage 1.
- 7.1.2 A range of individual investment proposals, as well as combinations of investment propositions, was considered. This approach looked to build on work done to date, rather than completing a completely fresh process of identification of investment proposals.
- 7.1.3 The option generation process identified an initial long list of discrete interventions at each of the three prioritised locations. Over 40 interventions comprising a variety of online and offline solutions were considered at a high level. Only those which met most of the intervention specific objectives and appeared deliverable and feasible were taken forward for further consideration
- 7.1.4 The shortlisted options were then assessed using the Department's Early Assessment and Sifting Tool (EAST). This stage culminated in the production of this report an Option Assessment Report, in accordance with Step 8 of the guidance in TAG unit 2.1.2.
- 7.1.5 The following is a brief summary of the options generation and sifting:
 - Generating a long list of options The option generation process identified an initial long list of 46 interventions at each of the three prioritised locations comprising a variety of online, offline and public transport solutions.
 - Initial Sift All the 46 interventions were considered at a high level. 20 of these, which met most of the corridor-specific study objectives and were considered potentially deliverable and feasible were taken forward, either as individual options or packages of options.
 - EAST assessment The 20 shortlisted options were assessed using EAST, resulting in 4 options being discarded and 16 options being identified for further assessment.
 - Further Assessment 16 shortlisted options were assessed using the DfT's Option Assessment Framework, with evidence presented about their strategic and economic fit, and their deliverability.
- 7.1.6 The following options were shortlisted into the EAST assessment:

At Arundel:

- three new bypass options (a) partly through the National Park, (b) avoiding the National Park or (c) closer to the town limits through the National Park;
- online dualling of the existing road including a 250 metre tunnel and a short stretch of bypass;
- online improvements.



At Worthing and Lancing:

- tunnels throughout
- · combinations of tunnel, bypass and dualling
- online dualling throughout
- online junction improvements
- travel demand management and public transport

East of Lewes:

- two versions of a new offline route: (a) single carriageway and (b) dual carriageway
- bypasses at (a) Selmeston and (b) Wilmington
- online improvements at Selmeston
- new link road at Folkington
- Polegate junction improvements
- low cost online improvements.

7.2 Options taken forward to Study Stage 3

- 7.2.1 **Appendix B** sets out the full list of options (from the long list, sifted through to the options taken to Study Stage 3).
- 7.2.2 Options which indicated strategic fit and/or potential VfM were prioritised for further consideration in Study Stage 3. The study prioritised:
 - two of the Arundel bypass options;
 - three markedly different tunnel and online improvement options for Worthing/Lancing;
 - combined option for Arundel Option A and Worthing Option F due to the close links between the Arundel and Worthing schemes; and
 - all five options for the section east of Lewes.
- 7.2.3 The outcome of the further assessment of the options at each location is summarised in Table 7-1, Table 7-2 and Table 7-3 set out below. The ticked options were taken forward for further assessment.

Table 7-1: Results of Stage 2 - Arundel

	A Off-line – through National Park	B Off-line – longer to avoid National Park	C Off-line – close to town limits/through National Park	D On-line dualling + 250m tunnel + bypass	E LOW COST / DO MINIMUM
To Study Stage 3?	/ /		×	X	X
Reason	Show good strategic fit and meet the majority of the intervention specific objectives. Appear deliverable. Strong stakeholder views on environmental / community impacts to be taken into consideration.		Similar option to Options A and B, Was considered too similar to bypass options (A) and (B) for the purpose of investment case development.	Shows decent strategic fit but would not reduce journey times and improve reliability or severance sufficiently. In addition the online/tunnelling option was not prioritised because the relatively high cost of tunnelling indicated the likelihood of poor VfM.	Impacts were considered too marginal / localised, indicating the likelihood of poor strategic fit.



Table 7-2: Results of Stage 2 - East of Lewes

	A (Tunnelling)	B & E (Tunnel/ Dualling)	C & D (Bypass/ Tunnel) / (Bypass/ Dualling)	F (Online Dualling)	G LOW COST (Localised improvements)
To Study Stage 3?	/	X	×	✓	
Reason	Showed the highest initial benefits. It would most effectively reduce severance, air pollution and noise in both Worthing and Lancing whilst providing additional capacity.	combinations of tunnelling and online or bypass improvements were not prioritised purpose of investment case development as they indicated the likelihood of value for money similar to that for a full tunnelling option.		This option would be more affordable than the discarded tunnel options while meeting objectives without infringing on the National Park. Potential benefits likely to outweigh the delivery challenges of online construction and land take.	This low cost option meets most of the intervention-specific objectives while reducing land take and appearing more deliverable than Option F.

Table 7-3: Results of Stage 2 - East of Lewes

	A Dual Offline Route	B Single Offline Route	C Wilmington Bypass	D Selmeston Bypass	E Folkington Link	F Low Cost / Do Minimum
To Study Stage 3?			/	/	/	×
Reason	Options consider of their potentic case. As a resum as part of Stage	Impacts were considered too marginal / localised, indicating a likelihood of poor strategic fit.				



8 GLOSSARY

BCR: Benefit Cost Ratio.

CPRE: Campaign to Protect Rural England.

Department of Transport (DfT): The government department responsible for the English transport network.

DMRB: Design Manual for Roads and Bridges.

EAST: Early Assessment and Sifting Tool.

HA: Highways Agency.

NPV: Net Present Value.

On-line: on the existing carriageway

Off-line: away from the existing carriageway

SDNP: South Downs National Park, England's newest national park covering an area from Winchester in the West to Eastbourne in the East.

SNCI: Site of Nature Conservation Interest.

South Coast Multi Modal Study (SoCoMMS): This 2002 study developed a transport strategy for the corridor between Southampton and Margate to address congestion, safety and environmental problems and support regeneration and economic growth. Further information available at: http://www.socomms.org.uk

Strategic Economic Plans (SEPs): Multiyear strategic ambitious and visionary economic plans document created by LEPs.

Strategic Road Network (SRN): The Strategic Road Network comprises nationally significant roads used for the distribution of goods and services, and a network for the travelling public. In legal terms, it can be defined as those roads which are the responsibility of the Secretary of State for Transport and managed by the Highways Agency.

TAG: Transport Analysis Guidance.

Trunk Road: Roads which constitute the 'national system of roads for through traffic' and 'roads of national importance'.

VfM: Value for Money

WebTAG (Web Transport Analysis Guidance): The Department for Transport's Transport Analysis Guidance, published on the web.



APPENDIX A: CONCEPTUAL PLANS OF BETTER PERFORMING OPTIONS



Figure A-1: Arundel Options

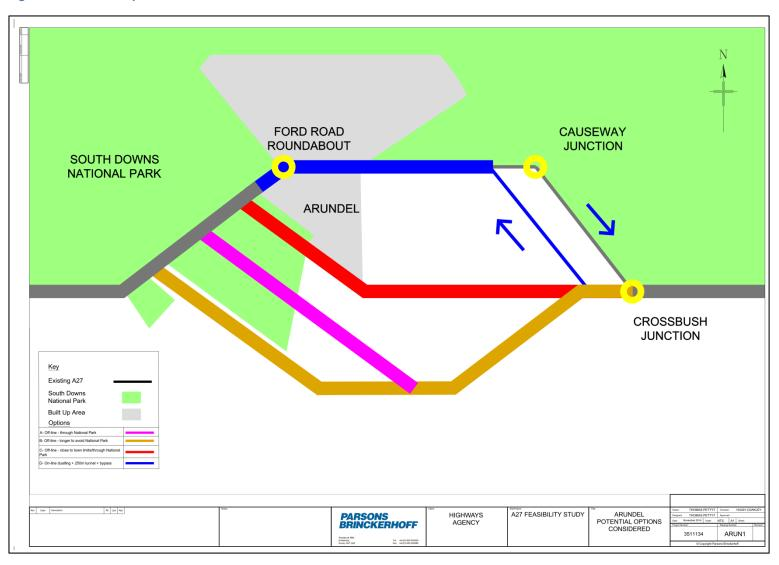




Figure A-2: Worthing and Lancing Options

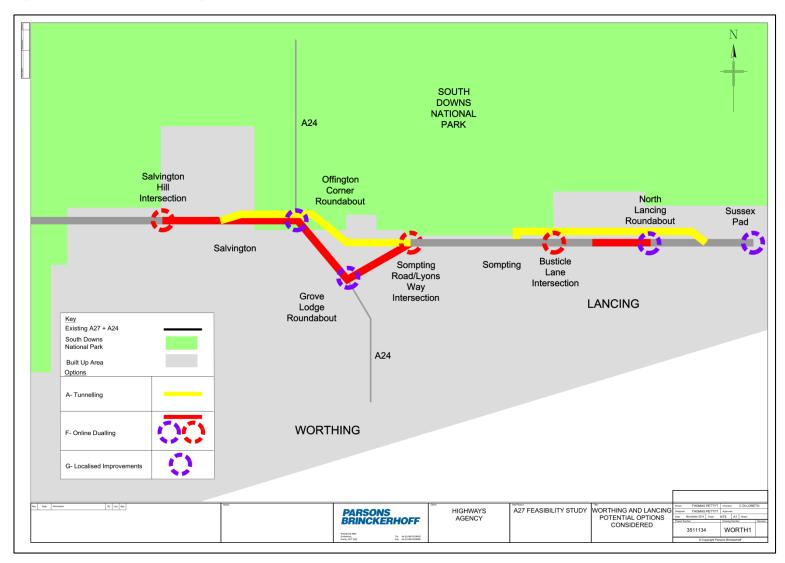
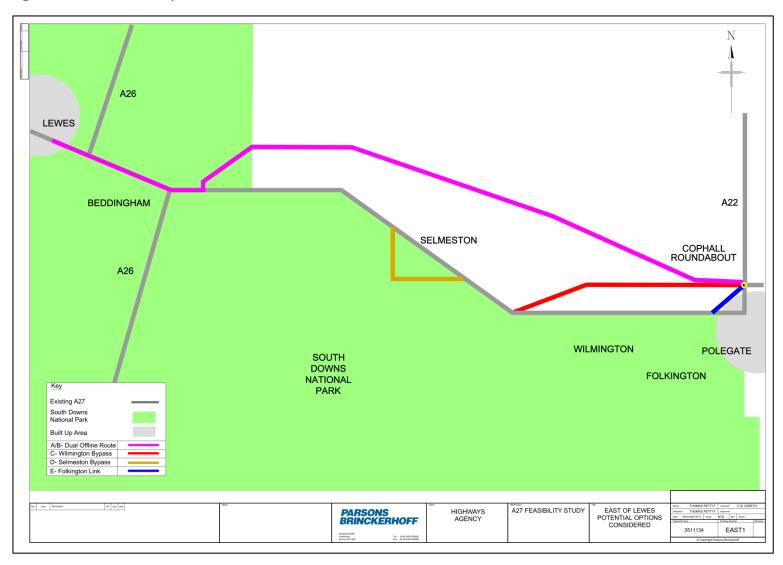




Figure A-3: East of Lewes Options





APPENDIX B: SUMMARY OF OPTIONS SIFTING

Figure B-1: Arundel - Options Sifting Overview

WebTAG Step 5: Generating options	ebTAG Step 6: First sift	WebTAG Step 6: EAST appraisal	¬	WebTAG Step 7: Development and Assessment of Potential Options		Study Stage 3
Bypass through Tortington Common, Pink-Blue (off-line).	Option 1				Offline bypass from Crossbush junction to abt 2km west	
Bypass around Tortington Common and Lake Copse.	Option 2			A Off-line – through	of the 5 arm roundabout in Arundel. Would through Tortington Common. Option wouldinclude improved bus routes and cycle routes to provide better access to local	
Bypass North of Tortington Priory and through Binstead Wood (off-line).	Option 3			National Park	amenities and train stations. Offline bypass from Crossbush junction to the west of the	•
As option 3 but closer to existing A27 between Crossbush and Ford Road (off-line).	Option 4	EAST OPTION A (options 1 + 8 + 9)		B Off-line – longer to avoid National Park	5 arm roundabout in Arundel. Alignment would be around Tortington Common and Lake Copse. Option wouldinclude improved bus routes and cycle routes to provide better access to local amenities and train	
On-line with flyover at Ford Roundabout.	Option 5A	EAST OPTION B		C	stations. Bypass North of Tortington Priory and through Binstead	
On-line with at grade junction at Ford Road.	Option 5B	(options 2 + 8 + 9)		Off-line – close to town limits/through	Wood (off-line). Option would include improved bus routes and cycle routes to provide better access to local amenities and train stations.	
On-line with tunnel 1km along existing alignment west of Ford Road.	Option 5C	EAST OPTION C (options 3/4 + 8 + 9)		National Park	The alignment for this option would utilise the existing	
On-line with tunnel 200m-300m along existing alignment west of Ford Road.	Option 5D	EAST OPTION D		D On-line dualling +	grade separated arrangement at Crossbush and then head in a north westerly direction until the existing A27 and would run alongside it, crossing the river adjacent to	
On-line but will have a cut and cover tunnel through Screens Wood SNCI (on-line).	Option 6	(options 5D + 8 + 9)		250m tunnel +	the existing bridge to meet Ford Road. To the west of Ford Road what is effectively an underpass with a Green	
On-line with Viaduct to cross the Railway and the station.	—Option 7—	EAST OPTION E (options 8 + 9 + 10)		bypass	Bridge covering it over a distance of a few hundred metres, before returning to join the existing A27.	
Improved rail facilities including improved access arrangement and facilities.	Option 8	,		E	Redesign of the Crossbush junction including new traffic signal controls and separation of turning movements.	
Improved bus routes through Arundel and to Arundel Train Station incl. High quality bus stops and real time information screens.	Option 9			LOW COST / DO MINIMUM online/sustainable	Widening of A27 between the Crossbush Junction and Arundel Station. A partially off-road cycle footpath from Arundel station to the Town Centre. Remodelling the	
New cycle routes to Rail Station and South Downs National Park. Creation of a South Downs National Park Cycle Hub	Option 10			improvements	roundabout at Ford Road Arundel to improve flow along existing Arundel Bypass.	

Figure B-2: Area of Worthing - Options Sifting Overview

WebTAG Step 5: Generating options



WebTAG Step 6: First sift

Option NC 2



WebTAG Step 6: **EAST** appraisal



WebTAG Step 7: **Development and** Assessment of Potential Options



Study Stage 3

Options	
On-line through Worthing, via a combination of cut and cover tunnels and viaduct, with a northern bypass of Lancing comprising extensive cuttings/ embankments and a single bored tunnel.	Option 1A.
Plan layout as for option 1A, but with lowered alignment to include cut and cover/ bored tunnels throughout.	Option 1B
Separate bored tunnels beneath Worthing and Lancing with intermediate junction in the vicinity of Church Lane.	Option 2
Bored tunnel beneath Worthing only with intermediate junction (as option 2), but with tunnel entry portals located off-line.	Option W1
Local A27 bypass between Offington Corner and Church Lane, with at-grade junctions at both ends and a combination of viaduct and bored tunnel.	Option W2
Dualled section, with grade separated junctions for Offington Corner and Grove Lodge Avenue and connector roads between these two junctions. At-grade junction improvements detailed in option W4: i. Salvington Hill intersection; ii. Sompting Road / Lyons Way intersection.	— Option W3 —
On-line dualling, connecting dual carriageway sections to each side of Worthing and incorporating improvements to intermediate junctions.	Option W4
Widening to 4 lane carriageway, connecting dual carriageway sections to each side of Worthing and incorporating improvements to intermediate junctions.	Option W5
At-grade junction improvements, with widening / signal control at the following locations: i. Salvington Hill intersection; ii. Offington Corner roundabout; iii. Grove Lodge roundabout; iv. Sompting Road / Lyons Way intersection.	Option W6
Local restrictions/ banned turning manoeuvres/ stopping-up side road approaches etc. with complementary measures on the adjoining highway network.	Option W7
Connector road to proposed park & ride site in vicinity of Dominion Way.	Option W8
Combination W2 + W5 (part) + W6 (part) + W7	Option W9 = W2 + (W5) + (W6) + W7
Combination W5 + W6 + W7	Option W10 = W5 + W6 + W7
Bored tunnel beneath Lancing only, but with tunnel entry portals located off-line (N of existing A27).	Option L1
On-line dualling of existing 4 lane carriageway, between Upper Boundstone Ln/Manor Rd.	Option L2
At-grade junction improvements, widening/signal control at Busticle Rd Manor Rd junctions.	Option L3
Combination of L2 +L3	Option L4 = L2+L3
Bus Rapid Transit option connecting Worthing to Brighton	Option NC 1

EAST OPTION A

(options W1 + L1 + NC2)

EAST OPTION B

(options W1 + L4 + 9)

EAST OPTION C

(options W9 + L1 + NC2)

EAST OPTION D

(options W9 + L4 + NC2)

EAST OPTION E

(options W10 + L1 + NC2)

EAST OPTION F

(options W10 + L4 + NC2)

EAST OPTION G (option W11 + L3 + NC2)

EAST OPTION H

(option NC1)

Tunnelling

Tunnel /

Two separate bored tunnels beneath Worthing and Lancing only with intermediate junction in Worthing. The tunnel entry portals would be located off-line (N of existing A27) with all movement grade separated junctions immediately prior to these entry points. Improvement of N-S connectivity making crossing of the A27 easier for pedestrians and cyclists. This would provide an opportunity to introduce cycle lanes and priority bus routes along the existing A27 where the flow is substantially reduced by this scheme.

A bored tunnel beneath Worthing with intermediate junction. The tunnel entry portals would be located off-line (N of existing A27) with all movement grade separated junctions immediately prior to these entry points. In lancing on-line dualling of existing 4 lane carriageways, between Upper Boundstone Lane and Manor Road. At-grade junction improvements, with widening / signal control at the following locations: i. Busticle Road junction; ii. Manor Road roundabout. Worthing and Lancing Improvement of N-S connectivity making crossing of the A27 easier for Dualling pedestrians and cyclists. This option would provide an opportunity to introduce cycle lanes and priority bus routes along the existing A27 where the flow is substantially reduced by this scheme.

C Bypass / Tunnel In Worthing local A27 bypass between Offington Corner and Church Lane, with at-grade junctions at both ends and a combination of viaduct and bored tunnel. Widening to 4 lane carriageway, connecting the dual carriageway section to the west of Worthing to the bypass and incorporating improvements to intermediate junctions. At-grade junction improvements, with widening / signal control at the following locations: i. Salvington Hill intersection; ii. Offington Corner roundabout. Introduction of local restrictions / banned turning manoeuvres / stopping-up side road approaches etc. with complementary measures required on the adjoining highway network. In Lancing there would be a bored tunnel beneath Lancing. The tunnel entry portals would be located offline (N of existing A27) with all movement grade separated junctions immediately prior to these entry points. Worthing and Lancing Improvement of N-S connectivity making crossing of the A27 easier for pedestrians and cyclists. This option would provide an opportunity to introduce cycle lanes and priority bus routes along the existing A27 where the flow is substantially reduced by this scheme

D Dualling

In Worthing Local A27 bypass between Offington Corner and Church Lane, with at-grade junctions at both ends and a combination of viaduct and bored tunnel. Widening to 4 lane carriageway, connecting the dual carriageway section to the west of Worthing to the bypass and incorporating improvements to intermediate junctions. At-grade junction improvements, with widening / signal control at the following locations: i. Salvington Hill intersection Offington Corner roundabout. Introduction of local restrictions / banned turning manoeuvres / stopping-up side road approaches etc. with complementary measures required on the adjoining highway network. In Lancing there would be on-line dualling of existing 4 lane carriageway, between Upper Boundstone Lane and Manor Road. At-grade junction improvements, with widening / signal control at the following locations: i. Busticle Road junction; ii. Manor Road roundabout. W&L Improvement of N-S connectivity making crossing of the A27 easier for pedestrians and cyclists. This option would provide an opportunity to introduce cycle lanes and priority bus routes along the existing A27 where the flow is substantially reduced by this scheme

Е Dualling / Tunnel

In Worthing widen to 4 lane carriageway, connecting dual carriageway sections to each side of Worthing and incorporating improvements to intermediate junctions. At-grade junction improvements, with widening / signal control at the following locations: i. Salvington Hill intersection; ii. Offington Corner roundabout; iii. Grove Lodge roundabout; iv. Sompting Road / Lyons Way intersection. Introduction of local restrictions / banned turning manoeuvres / stopping up side road approaches etc. with complementary measures required on the adjoining highway network. A bored tunnel beneath Lancing. The tunnel entry portals would be located offline (N of existing A27) with all movement grade separated junctions immediately prior to these entry points. W&L Improvement of N-S connectivity making crossing of the A27 easier for pedestrians and cyclists. This option would provide an opportunity to introduce cycle lanes and priority bus routes along the existing A27 where the flow is substantially

F Online Dualling

WORTHING Widening to 4 lane carriageway, connecting dual carriageway sections to each side of Worthing and incorporating improvements to intermediate junctions. At-grade junction improvements, with widening / signal control at the following locations: i. Salvington Hill intersection; ii. Offington Corner roundabout; iii. Grove Lodge roundabout; iv. Sompting Road / Lyons Way intersection. Introduction of local restrictions / banned turning manoeuvres / stopping-up side road approaches etc. with complementary measures required on the adjoining highway network. LANCING On-line dualling of existing 4 lane carriageway, between Upper Boundstone Lane and Manor Road. At-grade junction improvements, with widening / signal control at the following locations: i. Busticle Road junction; ii. Manor Road roundabout. Worthing and Lancing improvement of N-S connectivity making crossing of the A27 easier for pedestrians and cyclists. This option would not provide an opportunity to introduce cycle lanes and priority bus routes along the existing A27.



G / LOW COST Junction improvements

Worthing section: Improvement of the four main junctions (locations are to be evaluated but could include Salvington Hill. Offington Corner roundabout, Grove lodge roundabout and Sompting Road / Lyons Way) to signal controlled layouts incorporating both pedestrian and cycle facilities; Stopping up / restricting movements to left-in and left-out on various intermediate side road junctions; Introduction of additional signal controlled pedestrian (pelican) crossings

Lancing section: Improvement of the two main junctions (locations are to be evaluated but could include Busticle Lane, Manor Way roundabout and the Sussex Pad) to signal controlled layouts incorporating both pedestrian and cycle facilities; stopping up / restricting movements to left-in and left-out on various intermediate side road junctions.



Improvement of cycling and walking N-S of A27

Figure B-3: East of Lewes - Options Sifting Overview

