DTI STRATEGIC ENVIRONMENTAL ASSESSMENT AREA 8 (SEA8)

Oceanography and Hydrography

Compiled by: Deborah Tyrrell

Assisted by: Carolyn Voisey

Contract Number SEA678_DT_data8GO

Final Report

March 2004

Acknowledgements

In addition to the authors, many scientists and workers in the marine industry contributed references to the database and their contributions are gratefully acknowledged.

Table of Contents

A	kno	wledgements	i
Тa	ble o	of Contents	i
Li	st of	Appendices	.ii
Li	st of	Tables	.ii
Li	st of	Figures	.ii
1	Int	roduction	1
2	Des	scription of the Study Area	3
3	Me	thodology	.4
4	Sou	rces of Metadata	6
	4.1	Principal Contributors	.6
	4.2	General Web Searches	.8
	4.3	Addresses of Relevant Contacts and Organisations	. 11
5	Ref	ferences	17
6	Ap	pendices	18

List of Appendices

Appendix 1 Maps

- Map 1a UK NTSLF Tide Gauges (from British Oceanographic Data Centre)
- Map 1b Locations for Wave Data Recorders. blue markers indicate short term wave statistics; yellow markers indicate directional wave spectra; red markers indicate one dimentional wave spectra (from British Oceanographic Data Centre)
- Map 1c Locations of UK Moored Current Meters (from British Oceanographic Data Centre)

Appendix 2 Endnote© file

List of Tables

Table 1 List of Keywords for SEA8 literature search

List of Figures

Figure 1 Strategic Environmental Assessment Areas

1 Introduction

This report describes work commissioned by the Department of Trade and Industry (DTI) to prepare an inventory of oceanography and hydrography metadata for the Strategic Environmental Assessment area 8 (SEA8) in terms of data type, location, quality and availability.

The SEA8 region lies between 48° to 52°N and 2°E to 10°W and is presented in Figure 1. The area includes the DTI UK Continental Shelf Designated Area from Dover through the English Channel to the edge of the continental shelf in the Celtic Sea; the southern Irish Sea south of Milford Haven; and the Bristol Channel.

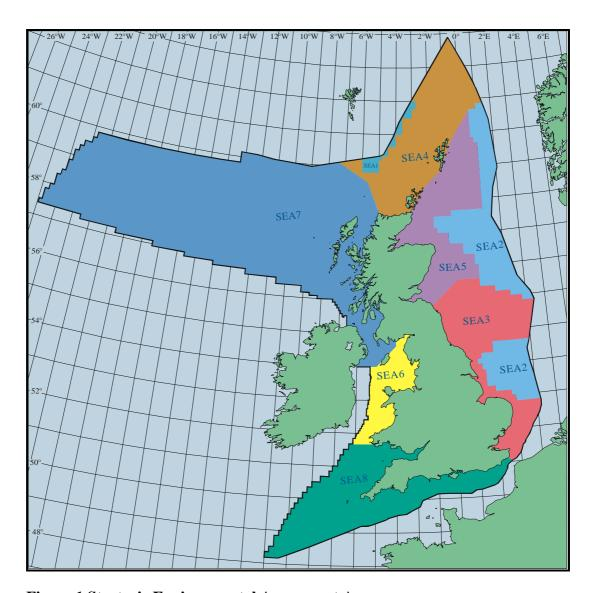


Figure 1 Strategic Environmental Assessment Areas

In accordance with the scope of work the report includes:

- A description of the study area with a synopsis of the hydrography and oceanographic regime;
- A listing of international, national and local organisations and contacts who are
 active in the subject area or hold information and associated initiatives and data
 sets.
- The meta-data inventory, comprising a comprehensive list of references and other sources of information including:
 - i. whether published (white and grey), unpublished, public domain, private etc.
 - ii. notes and graphics showing spatial and temporal extent;
 - iii. format (book chapter, paper, dataset etc);
 - iv. location;
 - v. accessibility.

The main body of the inventory was compiled in June 2003. The database has been produced in an Endnote® database which contains 1307 entries and is provided on compact disk in Appendix 2.

2 Description of the Study Area

This section provides a brief synopsis of the physical oceanography of the SEA8 area comprising the Bristol Channel; the Celtic Sea; and the English Channel. The SEA8 region is characterised by seabed depths of generally less than 50m and a circulation dominated by a semi-diurnal tidal regime.

The Bristol Channel is a gulf extending approximately 160km from the Cornish peninsula to coast of South Wales. Maximum seabed depths of around 100m are reached in the Celtic Deep to the west. A semi-diurnal tidal regime is the dominant factor controlling the movement of water, with an exceptional tidal range exceeding 12m at Avonmouth during spring tides. This is due to tidal amplification towards the head of the Severn Estuary coupled with a strong resonant oscillation. Tidal currents are predominantly rectilinear, and speeds generally exceed 1.5 m s⁻¹ at springs and 0.75 m s⁻¹ at neaps, giving an excursion of up to 25 km during a flood or ebb tide. An amount of shallow water distortion generated by the complex bathymetry causes a stronger but shorter flood than ebb, which manifests itself up channel by the formation of a tidal bore of typically 1m. A high rate of tidal energy dissipation is maintained by the strong tidal flows, and consequently, material is kept in suspension and the water column is vertically well-mixed throughout the year, in contrast to the seasonal thermal stratification which occurs in waters to the west. Winds and waves are predominantly from the south west with significant wave height between 8m and 12m. In addition to the tidal flows, contributions to the overall pattern of circulation result from weak residual currents generated by eddies from headlands and bays, and density gradients from the highly variable outflow of the River Severn, which maintains the salinity of the Bristol Channel below 35 psu throughout the year. The water temperature ranges from 7°C in winter to >13°C in summer. Transport of water towards the Irish Sea during summer is enhanced by a strong northward jet on the eastern side of St George's Channel associated with the Celtic Sea front.

The Celtic Sea is a shallow embayment of the eastern North Atlantic delimited to the north in the St. Georges Channel between St. David's Head in Wales and Carnsore Point in Ireland, and to the south and west by the 200m isobath at the shelf edge. The M_2 tidal amplitude ranges from 40 cm s⁻¹ near the shelf edge to 1 m s⁻¹ within St. Georges Channel, and M_2 current speeds are in the order of 1 – 1.5 m s⁻¹. The deeper

areas of the Southwest Celtic Sea become thermally stratified during summer, in contrast to the shallower regions of the English Channel, which remain vertically mixed throughout the year, and these areas are separated by tidal mixing fronts, which vary in space, time and structure.

The English Channel is an arm of the Atlantic Ocean, which extends eastwards to the Dover Strait, with a net flow of water towards the North Sea. In the western area of the English Channel the tide has the character of a progressive wave, whereas in the east there is more of a standing oscillation. The addition of the Coriolis Force causes cotidal lines to converge towards the Isle of Wight to a degenerate amphidromic point, giving a double high water at Southampton. The tidal wave propagates eastwards with the time of high water occurring progressively later from Lands End to Dover. Typical tidal current speeds reach approximately 1.8 m/s in the central English Channel, but can reach much higher values off headlands e.g. 4.6 m/s off Portland Bill.

3 Methodology

The information compiled for this report was primarily based on the contractors' personal experience of estuarine and coastal oceanographic and marine environmental surveys, and supplemented by information from personal contacts and comprehensive on-line literature searches.

The online literature searches were initially conducted by interrogation of the Southampton Oceanography Centre 'OCEANIS' database. Further searches were also completed using the database published by the National Information Services Corporation (NISC), which can be accessed through the Web search service BiblioLine:

• Marine, Oceanographic & Freshwater Resources (MOFR) is an exclusive combination of global bibliographic databases on marine, oceanographic, and related freshwater resources. It provides comprehensive coverage of over 1,000,000 records on international marine and oceanic information, as well as substantial coverage of estuarine, brackish water, and freshwater environments.

The database records include scientific journals and periodicals, monographs, proceedings of conferences and symposia, government reports, books, theses and

dissertations, and other relevant documents. Many are rare, unpublished, or not indexed by other databases.

The literature searches were conducted using the subject matter keywords of 'Ocean*' and 'Hydro*' in combination with the geographical keywords presented in Table 1.

Large Scale Areas					
Straits of Dover	English Channel	South-West Approaches			
Celtic Sea	Bristol Channel	St Georges Channel			
Coastal and Offshore Areas					
Goodwin Sands	Nymphe Bank	Celtic Deep			
Cockburn Bank	Great Sole Bank	Haddock Bank			
Melville Knoll	Jones Bank	Whittard Canyon			
King Arthur Canyon	Goban Spur	Labadie Bank			
Bullock Bank	Haig Fras Basin	Scilly Isles			
Little Sole Bank	Great Sole Bank	Parsons Bank			
Lands end	Lundy	Lizard			
Estuaries and Harbours					
Rye Bay	Pagham Harbour	Chichester Harbour			
Langstone Harbour	Portsmouth Harbour	The Solent			
Southampton Water	Wight	Christchurch Harbour			
Poole Bay	Portland	Lyme Bay			
Exe Estuary	Teign Estuary	Tor Bay			
Dart Estuary	Plymouth Sound	Falmouth Bay			
Fal Estuary	Camel Bay	Taw-Torridge Estuary			
Severn Estuary					

Table 1 List of Keywords for SEA8 literature search

A number of additional data searches were conducted to supplement the information retrieved from the online literature searches. Specific organisations and individuals were contacted by a combination of visits, telephone calls, and emails. A list of contacts is presented in Section 4.

4 Sources of Metadata

4.1 Principal Contributors

British Oceanographic Data Centre (BODC). The BODC is located at Bidston, Merseyside and houses the largest and most comprehensive oceanographic dataset in the UK (BODC Directory of Marine Environmental Data Sets). All data is available to the public without cost and can be downloaded or ordered from the website www.bodc.ac.uk/. BODC Projects include the following:

• OMEX1 (Biology, Physical, Chem, Seds): The Ocean Margin EXchange (OMEX) I Project was aimed at understanding, evaluating and modelling the physical, biological, chemical and sedimentological processes occurring along the northwest European shelf break (mainly in the Goban Spur area, northwestern Biscay Gulf). The project was partly supported by the European Union within the MArine Science and Technology (MAST) programme (Contract MAS2-CT93-0069) and ran from June 1993 to May 1996.

A double CD-ROM containing the final OMEX-I Project Data Set was published in November 1997. It represented the culmination of 10 staff years of effort since BODC was first contracted by the EU to act as the OMEX Project Data Centre in early 1994.

• EDMED: The European Directory of Marine Environmental Data (EDMED) was initiated in 1991 by the BODC within the EC-MAST framework and has established itself as a de-facto European standard for indexing and searching datasets relating to the marine environment. It covers a wide range of disciplines and is a high level inventory, describing both Datasets and Data Holding Centres. At present, EDMED already describes more than 2300 Datasets from over 500 Data Holding Centres across Europe.

All national directories are assembled into a single centralised system managed by the BODC and are made available via the Sea-Search website. Activities are now underway by the 16 European Sea-Search partners, from 14 coastal states, to update their national EDMED entries and to develop and install an innovative infrastructure for updating the EDMED database by means of the Internet. Also an interlink will be made with the Information Service for Earth Observation

Data (INFEO) of the Centre of Earth Observation (CEO). Furthermore, cooperation is underway with the IOC-IODE to harmonize formats in order to establish a uniform global metadata format, that will be the basis for further EDMED developments.

• UK Cruise Inventory:

Interrogation of the inventory for the sea areas Bristol Channel, Celtic Sea and English Channel identified 423 datasets. Each record includes valuable information detailing the cruise date, duration, location and a description of measurements undertaken.

• CTD Profile Index:

Unfortunately, this project was not available at the time of this contract.

• The UK National Network of 'Class A' Sea Level Gauges

This project was established with the objectives of obtaining high quality tidal information through telemetry and aims to provide warning of possible flooding of coastal locations around the British Isles. The UK National Tide Gauge Network is funded by the Department for Environment, Food and Rural Affairs (DEFRA) and operated by the Proudman Oceanographic Laboratory's Tide Gauge Inspectorate. A map detailing the locations of the National Tide & Sea Level Facility (NTSLF) sites is presented in Appendix 1. Further details may be found on the NTSLF web site. www.pol.ac.uk/ntslf/tgi/

The BODC archives 15 minute values of sea surface elevation collected by this Network, and these data from January 1990 onwards are available for download. Once the data has been collected there is normally a three month delay for processing. Requests for data more recent data than this (i.e. less than three months old) will incur a processing charge. Extremes, Surges and Monthly Mean Sea Levels are also available for download for the same periods. Data collected prior to 1990 are made available under licence to bone fide scientific researchers but are currently not available online.

• Inventory of Instrumentally Recorded Wave Data

Map 1b. in Appendix 1 shows the relevant instrument locations where wave data have been recorded. The data were recorded by scientific and commercial organisations, using a variety of recording and processing techniques, and were subsequently submitted to the BODC. Most of the recording sites returned at least one year of data, and several returned substantially more.

• The UK Inventory of Moored Current Meter Data

The UK Inventory of Moored Current Meter Data comprises about 9000 entries relating to current meter data collected by 75 organisations mainly from within the UK. The locations of the current meter moorings held in the inventory are shown on Map 1c. in Appendix 1.

4.2 General Web Searches

This section lists the details of other individuals and organisations that hold relevant data:

Centre for Environment, Fisheries and Aquaculture Science (CEFAS) www.cefas.co.uk/homepage.htm

FRS Marine Laboratory www.marlab.ac.uk

International Council for the Exploration of the Seas (ICES) www.ices.dk/
National Oceanographic Library www.library.soton.ac.uk/nol/

The Scottish Association for Marine Science (SAMS) at Dunstaffnage Marine Laboratory, Oban, holds a large amount of relevant data, some of which are unpublished Membership is required for access to the SAMS library. www.sams.ac.uk

OceanNET is the portal for the UK Global Ocean Observing System Action Group (GOOS) and the UK Marine Environmental Data Network (MED) action groups. Both are operated by the Inter-Agency Committee on Marine Science and Technology (IACMST) www.oceannet.org/. GOOS is charged with maintaining an overview of all marine observations and their application, focusing specifically on operational oceanography and forecasting. MED is a partnership between 12 government

SEA8 Oceanography and Hydrography

departments, agencies and user groups, which aims to improve the accessibility and availability of UK marine environmental data.

Southampton Oceanography Centre www.soc.soton.ac.uk

US National Oceanographic Data Center www.nodc.noaa.gov/

WOCE ADCP Data Assembly Centre ilikai.soest.hawaii.edu/sadcp/

WOCE Hydrographic Programme Office whpo.ucsd.edu

WOCE Meteorological Data Assembly Centre www.coaps.fsu.edu/woce/

The Irish Marine Data Centre (ISMARÉ, Dublin) has an electronic database (Extended EDMED for Ireland) www.marine.ie

The Irish EDMED database is based on the format used by the British Oceanographic Data Centre www.bodc.ac.uk

The Marine Biological Association (MBA): www.mba.ac.uk

Plymouth Marine Laboratory (PML): www.pml.ac.uk

Fisheries Research Services, Marine Laboratory, Aberdeen www.marlab.ac.uk

UKMIC UK Marine Information Council www.ukmarine.org

CoastNET is the UK's national network that supports those who care for and manage our diverse coastline. It was established in 1995 and has evolved to provide a practical network for the exchange of information, ideas and expertise in the sustainable management of the coastal and marine environment. www.coastnet.org.uk

The Inter-Agency Committee on Marine Science and Technology (IACMST) maintains an overview of marine activities across Government. It encourages links between Government and the national marine community, the wider application of

marine science and technology, optimum use of major UK marine facilities, training and education and international links. www.marine.gov.uk/iacmst_publications.htm

The Marine and Land Based Inputs to Sea (MLIS) research programme is commissioned by Marine, Land and Liability division of DETR to support the development of UK marine environmental policy and its co-ordination with marine science. The programme particularly supports the development of the UK input to the work of the Assessment and Monitoring Committee (ASMO) set up under the 1992 Convention for the Protection of the Marine Environment of the North East Atlantic (the OSPAR Convention), www.ospar.org. The full list of research projects that have been funded by the Department as part of the MLIS Research Programme, since the programme's inception in 1988 can be found at:

www.defra.gov.uk/environment/marine/mlis/rplist.htm

The Environment Agency holds a very large amount of data and reports relating to the inshore waters. Oceanographic data are mainly collected on behalf of Water Companies in support of applications for the discharge of wastewater, or on behalf of developers, Port Authorities or any others requiring permissions for marine works. The Tidal Waters Team based at Exeter maintains a database of marine reports for the south west region (from Christchurch following the coastline to Bristol). Contact debbie.tyrrell@environment-agency.gov.uk.

Also contact <u>david.lothian@environment-agency.gov.uk</u> for oceanographic data collected along the south coast. <u>www.environment-agency.gov.uk</u>

'Neptune' is a geo-referenced meta-database of marine environmental research around the British Isles. The database was prepared by CEFAS and BGS in the late 1990s for DETR (now DEFRA) and is described in Rowlatt *et al.* (1999). www.cefas.co.uk

Titan Environmental Surveys hold a large amount of oceanographic data relating to marine studies conducted along the southern Welsh coast and the Bristol Channel. For a small administration fee, the data is available from Titan provided permission has been granted from the client who commissioned the work.

www.titansurveys.com/

4.3 Addresses of Relevant Contacts and Organisations

Dr Lesley Rickards

British Oceanographic Data Centre

Bidston Observatory Bidston Hill, Prenton Merseyside CH43 7RA, UK

Tel: 0151-653-1510 Fax: 0151-652-3950

e-mail: enquiries@bodc.ac.uk

www.bodc.ac.uk/

Pauline Simpson Information Services,

National Oceanographic Library

Southampton Oceanography Centre

Waterfront Campus European Way

Southampton

SO14 3ZH

Tel 02380 596111 Fax 02380 596115

nol@soc.soton.ac.uk

www.library.soton.ac.uk/nol/

Southampton Oceanography Centre

Waterfront Campus European Way Southampton, SO14 3ZH

UK

Tel: 023-8059-6666 www.soc.soton.ac.uk

Scottish Association for Marine Science

Dunstaffnage Marine Laboratory Dunbeg

Oban, Argyll

Scotland

Tel: 01631 559000 Fax: 01631 559001 e-mail: mei@dml.ac.uk

www.sams.ac.uk

Ed Hill

Proudman Oceanographic Laboratory

Bidston Observatory Bidston Hill, Prenton

Merseyside CH43 7RA, UK

Tel: 0151-653-1510 Fax: 0151-652-3950

e-mail: enquiries@bodc.ac.uk

www.bodc.ac.uk/

Jule Harries

Inter-Agency Committee on Marine Science and Technology (IACMST)

Southampton Oceanography Centre,

European Way, Empress Dock,

Southampton. SO14 3ZH Tel: 023 8059 6611 Fax: 023 8059 6395

Email: enquiries@marine.gov.uk

www.marine.gov.uk

Centre for Environment, Fisheries and Aquaculture Science (CEFAS)

Lowestoft Laboratory

Pakefield Road

Lowestoft

Suffolk NR33 0HT, UK

Tel: 01502-562-244 Fax: 01502-513-865

www.cefas.co.uk/homepage.htm

Dr Reg Uncles

Plymouth Marine Laboratory

Prospect Place

The Hoe

Plymouth

England

PL1 3DH

Tel: +44 (0)1752 633 100 Fax: +44 (0)1752 633 101 Internet: www.pml.ac.uk

General Email: forinfo@pml.ac.uk

School of Earth, Ocean and Environmental Sciences,

University of Plymouth,

Drake Circus,

Plymouth

PL4 8AA.

United Kingdom

Tel. +44 (0)1752 232456 Fax. +44 (0)1752 233035

English Nature

Northminster House

Peterborough

PE1 1UA

Main Switchboard

Tel: +44 (0)1733 455000 Fax: +44 (0) 1733 568834

Email: enquiries@english-nature.org.uk

www.english-nature.org.uk

Dr Peter Jonas

Environment Agency

South West Region

Manley House

Kestrel Way

Sowton Industrial Estate

Exeter EX2 7LQ.

Tel: 01392 444000 Fax: 01392 444238

Email: peter.jonas@environment-agency.gov.uk

David Lothian

Environment Agency,

Southern Region,

Guildbourne House,

Chatsworth Road,

Worthing,

West Sussex, BN11 1LD Tel: 01903 832000 Fax: 01903 821832

Email: david.lothian@environment-agency.gov.uk

Emma Harris

Environment Agency Wales

Cambria House 29 Newport Road

Cardiff CF24 0TP

Tel 029 20770088 Fax 029 20798555

Email: emma.harris@environment-agency.gov.uk

Department for Environment Food and Rural Affairs (DEFRA)

Nobel House 17 Smith Square London SW1P 3JR

Tel: 08459 33 55 77. Fax: 020 7238 6609

email: defra.library@defra.gsi.gov.uk

www.defra.gov.uk

Dr Mark L. Tasker

Joint Nature Conservancy Council

Dunnet House 7 Thistle Place Aberdeen AB1 1UZ

Tel: +44(0) 1224 655701 Fax: +44(0(1224 621488 Email: mark.tasker@jncc.gov.uk

HR Wallingford Ltd,

Tom Coates (Business Manager)

Howbery Park, Wallingford, Oxfordshire, OX10 8BA,

United Kingdom

Tel: +44 (0) 1491 835381 Fax: +44 (0) 1491 832233 Email: <u>info@hrwallingford.co.uk</u>

www.hrwallingford.co.uk

Simon Burgess

Southern Water

Southern House

Lewes Road

Falmer

Brighton

East Sussex

BN1 9PY

Tel: 01273 663148

Email: simon.burgess@southernwater.co.uk

Web: www.southernwater.co.uk

Paul McNie

South West Water

Peninsula House, Rydon Lane

Exeter, EX2 7HR
Tel: 01392 446688
Fax: 01392 434966

Email: pmcnie@south-west-water.co.uk

Institut Français de Recherche pour l'exploitation de la Mer (IFREMER)

French Research Institute for Exploitation of the Sea

Technopolis 40

155 rue Jean-Jacques Rousseau 92138 ISSY-LES-MOULINEAUX

Tel 33 (0)1 46 48 21 00

Fax 33 (0)1 46 48 22 48IFREMER

www.ifremer.fr/anglais/

Simon Shaw

Emu Ltd.

1 Mill Court

The Sawmills

Durley

Southampton, SO32 2EJ

Tel: (+44) 1489 - 86 00 50 Fax: (+44) 1489 - 86 00 51 Email: mail@emulimited.com

www.emulimited.com

Water Research Council (WRc) plc.,

Frankland Road

Blagrove Swindon Wiltshire SN5 8YF

Tel: 01793 865000 Fax: 01793 865001 www.wrcplc.co.uk

British Maritime Technology Limited

Orlando House 1 Waldegrave Road Teddington TW11 8LZ

Tel: +44 (0)20 8943 5544 Fax: +44 (0)20 8977 9304

www.bmt.org

ABP Marine Environmental Research Ltd

Pathfinder House Maritime Way Southampton SO14 3AE

Tel: 02380 338 100 Fax: 02380 338 040

www.abports.co.uk/customer/other_operations/abp_research.asp

Ian Davis

Fisheries Research Services (FRS) Marine Laboratory

Marine Laboratory PO Box 101

375 Victoria Road

Aberdeen, AB11 9DB

Tel: 01224 876544 Fax: 01224 295511 www.marlab.ac.uk

Mike Thomson/Jim Knight

Titan Environmental Surveys Limited

Penybont STW Ogmore by Sea Nr. Bridgend

Mid. Glamorgan, CF32 OQP

Tel: 01656 881221 Fax: 01656 881225

Email: jim.knight@titansurveys.co.uk

www.titansurveys.com/

Rhod Powell

Lyndhurst Oceanographics

17 Furzedown Road, Southampton, SO17 1PN Tel: 02380 554625

Email: info@lynhurst-oceanographics.co.uk

www.lyndhurst-oceanographics.co.uk

Karen Stapleton

Metoc plc,

Exchange House, Station Road,

Liphook,

Hampshire, GU30 7DW

Tel: +44 (0)1428 727800 Fax: +44 (0)1428 727122 Email: webinfo@metoc.co.uk

www.metoc.co.uk

International Council for the Exploration of the Seas (ICES)

Palægade 2-4 DK-1261 Copenhagen K Denmark

Tel: +45-3315-4225 Fax: +45-3393-4215 e-mail: info@ices.dk

www.ices.dk/

US National Oceanographic Data Center

SSMC3, 4th Floor, 1315 East-West Highway Silver Spring, MD 20910 USA

Tel: 1-301-713-3277 Fax: 1-301-713-3302

e-mail: services@nodc.noaa.gov

www.nodc.noaa.gov/

WOCE ADCP Data Assembly Centre

National Oceanographic Data Center/ National Coastal Data Development Centers Joint Archive for Shipboard ADCP 1000 Pope Rd. MSB 307 Honolulu, Hawaii 96822 USA

Tel: +1-808-956-4105 Fax: +1-808-956 -2352

e-mail: Patrick.Caldwell@noaa.gov

ilikai.soest.hawaii.edu/sadcp/

WOCE Hydrographic Programme Office

UCSD/Scripps Institution of Oceanography 9500 Gilman Drive 0214 La Jolla, CA 92093-0214 USA

Tel: +1-858-822-1770 Fax: +1-858-534-7383 e-mail: whpo@ucsd.edu

whpo.ucsd.edu

WOCE Meteorological Data Assembly Centre

Center for Ocean Atmospheric Prediction Studies Florida State University Tallahassee, FL, 32306-2840

Tel: +1-850-644-6918 Fax: +1-850-644-4841


e-mail: wocemet@coaps.fsu.edu

www.coaps.fsu.edu/woce/

5 References

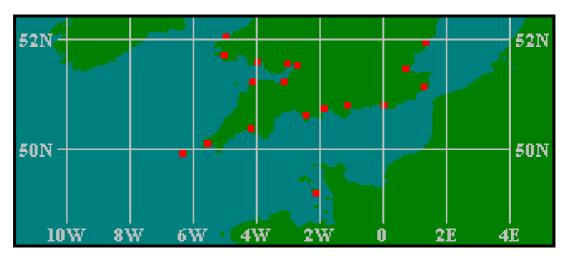
Pingree, R.D., 1980. Physical Oceanography of The Celtic Sea and English Channel. In: The Northwest European Shelf Seas: The Sea Bed And The Sea In Motion. Physical and Chemical. Chapter 13. p415 – 465

DETR (2000) Quality Status Report of the Marine and Coastal Areas of the Irish Sea and Bristol Channel 2000. Department of the Environment, Transport and Regions, London.

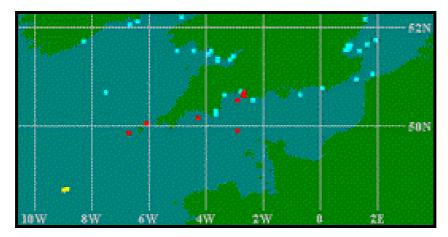


Appendix 1

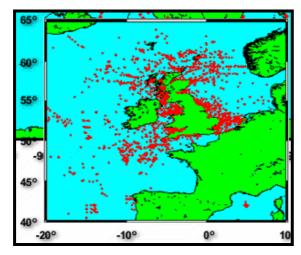
Maps



Map 1a UK NTSLF Tide Gauges (from British Oceanographic Data Centre)



Map 1b Locations for Wave Data Recorders. blue markers indicate short term wave statistics; yellow markers indicate directional wave spectra; red markers indicate one dimentional wave spectra (from British Oceanographic Data Centre)



Map 1c Locations of UK Moored Current Meters (from British Oceanographic Data Centre)

Appendix 2

Endnote© file (on compact disk)

- Storm surges, river flow and combined effects. International workshop, held 8-12 April 1991, Hamburg, Federal Republic of Germany. A contribution to the UNESCO-IHP project H-2-2. Source: ; [Paris: Unesco. 290pp.] 1991.
- The annual cycle of temperature in a temperate estuary and associated heat fluxes to the coastal zone. Source: Journal of Sea Research; Land-Ocean Interactions in the Coastal Zone. 4. International LOICZ Open Science Meeting, Bahia Blanca, Buenos Aires (Argentina), Nov 1999; VOL. 46, NO. 2, pp. 143-159. R. J. S. Uncles, J.A.; Crossland, C.; Raaphorst, W. van; Kremer, H. | Crossland, C.; Raaphorst, W. van,; Elsevier Science, Earth Sciences Deptartment.
- 4.26 million pound study of tidal power. [Severn barrage.]. <u>Source:</u>; <u>The Times, 17</u> February 1987, p.2.
- Admiralty tidal stream atlas: Portmouth Harbour and approaches. Edition 2. <u>Source:</u> ; <u>Taunton: Hydrographic Office. Unpaginated. 1991. [NP 219]</u>.
- The artificial reef project: Poole Bay. Source: ; Dock & Harbour Authority, 71 [818], 30-31. 1990.
- Tidal barrage plans in the Severn Estuary. <u>Source:</u>; <u>Marine Pollution Bulletin</u>, <u>18 [12]</u>, <u>620-621</u>. <u>1987</u>.
- The transport of fresh water from river to coastal zone through a temperate estuary.

 <u>Source: Journal of Sea Research; Land-Ocean Interactions in the Coastal Zone. 4. International LOICZ Open Science Meeting, Bahia Blanca, Buenos Aires (Argentina), Nov 1999; VOL. 46, NO. 2, pp. 161-175. R. J. L. Uncles, R.E.; Crossland, C.; Raaphorst, W. van; Kremer, H. | Crossland, C.; Raaphorst, W. van,; Elsevier Science, Earth Sciences Deptartment.</u>
- RRS John Murray: Cruises 11/75 leg 1 15-22 August 1975: 13/75 leg 2 23-29
 September 1975: 14/75 leg 3 10-17 October 1975. Source: ; WORMLEY,
 ENG. (SURREY) INSTITUTE OF OCEANOGRAPHIC SCIENCES. CRUISE
 REPORT 42, 35 pp; 1976, illus., No abs., no refs.
- Coastal engineering survey. <u>Source:</u>; <u>Dock and Harbour Authority</u>, 73 [839], 59-74. 1993.
- Cardiff Bay barrage. <u>Source:</u>; <u>Hydraulics Research Summary</u>, <u>No.159</u>, <u>1pp</u>. [1990]. Barrage blues. [Severn Barrage]. Source:; New Scientist, 121 [1651], p.27. 1989.
- British Isles and adjacent waters co-tidal and co-range lines. Chart 5058. Scale 1:2,130,000 at mid lat 55. Source: ; Taunton: Hydrographic Department. 5058. 1986.
- Physical and biological sampling on the Nymphe Bank, Celtic Sea and in the vicinity of the Goban Spur using a batfish and continuous surface water sampling. Source: I.O.S. CRUISE REP; Issue 86; 19 Pages; Year 1979.
- R. R. S. Discovery cruise 74 leg 2, 15 September 26 September 1975. Seismic reflection profiling across the continental margin in the South West Approaches (North Biscay) Unpublished manuscript. Source: Institute of Oceanographic Sciences. Cruise Report; IOS; Wormley (UK), no. 33; 1975.
- RV Edwards Forbes cruise 16/17 26 September-4 October 1977 investigation of turbidity structures in the Severn Estuary and inner Bristol Channel. <u>Source:</u> I.O.S. CRUISE REP; Issue 93; 4 Pages; Year 1977.
- RV Edward Forbes cruise 5/75, 2 April 14 April 1975. Investigation of turbidity structures in the Severn estuary and upper Bristol Channel. Source: Institute of Oceanographic Sciences. Cruise Report; IOS; Taunton (UK), no. 23; 1975.
- RV Edward Forbes cruise 7/75, 1 May 12 May 1975. Investigation of turbidity

- structures in the Severn estuary and upper Bristol Channel. <u>Source: Institute of Oceanographic Sciences. Cruise Report; IOS; Taunton (UK), no. 32;</u> 1975.
- UKDMAP. Source: ; Hydrographic Journal, No.73, p.44. 1994.
- UK Digital Marine Atlas. Source: ; Ocean Challenge, 4 [1/2], p.12. 1993.
- Dover Harbour. Source: ; Hydraulics Research Summary, No.152, 2pp. 1987.
- Dover Strait Pilot. Source: ; Taunton: Hydrographer of the Navy. 406pp. & supplement. 1985 NP.28 [2nd revised edition].
- Rising tides of concern. Source: ; Marine Pollution Bulletin, 18 [11] , p.575. 1987.
- Flood risk for British ports. Source: ; Pollution, 22 [8] , 5-6. 1992.
- Temperature de surface de la mer: cartes mondiales. [Monthly charts of world ocean]. Source: ; Met Mar, No.148, 1990-; 1990.
- UK south coast survey warns on the dangers of global warming. <u>Source:</u>; <u>Dredging and Port Construction</u>, 19 [11], p.6. 1992.
- Study of coastal waters from space. <u>Source:</u>; <u>Dock and Harbour Authority, 74 [846]</u>, p.153. 1993.
- Symposium Manche/Channel Symposium, 2-4 Septembre, 1992, IFREMER Centre de Brest, France, organised by IFREMER and INSU. Abstracts. <u>Source:</u>; Plouzane, France: IFREMER. 64pp. 1992.
- Radar measures currents and waves: award-winning OSCR plots ocean variables from the land. Source: ; DTI, Wealth from the Oceans, 1992, Spring, [p.2].
- Flood defence. Source: ; Hydraulics Research Ltd. Collective Summary, No.10, 7pp. [1991].
- ESTUARIES AND COASTAL WATERS OF THE BRITISH ISLES. A bibliography of recent scientific papers, 1977-. Source: ; Plymouth: Marine Biological

 Association of the United Kingdom. [Whole series published as supplements to Bibliography of estuarine research, [ed.P.Head] . NERC Publications

 Series, No.17, 1113pp., 1976.].
- Bathymetric data from Irish waters. B. Datasets.
- Baylor wavestaff measurements at the Marathon Gas Platform off Ireland. B. Datasets.
- BELGICA CTD data set (1984-2000). B. Datasets.
- BELGICA Underway data set (1984-2000). B. Datasets.
- BODC Bottom-mounted Pressure Recorder Data (West Bexington (d)). B. Datasets.
- BODC FM Pressure Transducer Data (Bee Sands). B. Datasets.
- BODC FM Pressure Transducer Data (Budleigh Salterton). B. Datasets.
- BODC FM Pressure Transducer Data (Hall Sands). B. Datasets.
- BODC FM Pressure Transducer Data (Port Talbot). B. Datasets.
- BODC FM Pressure Transducer Data (Slapton (a)). B. Datasets.
- BODC FM Pressure Transducer Data (Slapton (b)). B. Datasets.
- BODC FM Pressure Transducer Data (West Bexington (c)). B. Datasets.
- BODC Ocean Data Acquisition System (D.B. 1). B. Datasets.
- BODC Ocean Data Acquisition System (D.B. 2). B. Datasets.
- BODC Shipborne Wave Recorder and Waverider Buoy Data (Weather Station Boyle). B. Datasets.
- BODC Shipborne Wave Recorder Data (Channel Lightvessel). B. Datasets.
- BODC Shipborne Wave Recorder Data (Helwick Lightvessel). B. Datasets.
- BODC Shipborne Wave Recorder Data (Owers Lightvessel). B. Datasets.
- BODC Shipborne Wave Recorder Data (Saint Gowan Lightvessel). B. Datasets.
- BODC Shipborne Wave Recorder Data (Seven Stones Lightvessel). B. Datasets.

```
BODC Shipborne Wave Recorder Data (Shambles Lightvessel). B. Datasets.
```

BODC Shipborne Wave Recorder Data (Varne Lightvessel). B. Datasets.

BODC Waverider Buoy Data (Eddystone). B. Datasets.

BODC Waverider Buoy Data (Lyme Bay). B. Datasets.

BODC Waverider Buoy Data (Scilly Isles). B. Datasets.

BODC Waverider Buoy Data (Seaford). B. Datasets.

BODC Waverider Buoy Data (Severn Estuary, Site A1). B. Datasets.

BODC Waverider Buoy Data (Severn Estuary, Site A2). B. Datasets.

BODC Waverider Buoy Data (Severn Estuary, Site B). B. Datasets.

BODC Waverider Buoy Data (Severn Estuary, Site C). B. Datasets.

BODC Waverider Buoy Data (Swansea Bay (Scarweather Bank)). B. Datasets.

BODC Waverider Buoy Data (West Bexington (a)). B. Datasets.

BODC Waverider Buoy Data (West Bexington (b)). B. Datasets.

BP current meter data from the North Sea and English Channel (1971-1992). B. Datasets.

Bristol Channel current meter data (1975-1978). B. Datasets.

Bristol Channel Suspended Sediments Data Bank (collected by IOS, Taunton) (1974-1978). B. Datasets.

CEFAS Laboratory, Lowestoft, moored current meter data set (1968-). B. Datasets.

Chemical variability (temperature, salinity, dissolved oxygen, pH, suspended solids) in the Tamar estuary (July 1976 - March 1978). B. Datasets.

Coastal Studies of 3-Dimensional Sand Transport Processes and Morphodynamics (1997-2001). B. Datasets.

Compilation of wave and wind data in the Irish sector of the Celtic Sea. B. Datasets.

Compilation of wave and wind data in the Porcupine Offshore area west of Ireland. B. Datasets.

Computer modelling of waves, wave energy and water circulation in Irish waters. B. Datasets.

CRUISE SUMMARY REPORT (ROSCOP) forms from RV Belgica 1989-2000. B. Datasets.

Current meter data collected at sites around the UK and in the Rockall Trough and Channel (1978-1988). B. Datasets.

Current meter data from Rockall Trough, Moray Firth, Porcupine Bank, west of Shetland and South West Approaches (1978-1984). B. Datasets.

Current meter data from the South West Approaches, English Channel (November 1982). B. Datasets.

Current meter data in coastal and offshore waters around Ireland. B. Datasets.

Current velocities and water temperatures in the Celtic Sea (1984). B. Datasets.

Current, water level and wind data collected near five UK power stations (1975-1988). B. Datasets.

Current, water level and wind data from surveys of UK estuaries and coastal sites around the UK (1975-1988). B. Datasets.

FLUXMANCHE Data Set, English Channel (1991,1992). B. Datasets.

HF Radar (OSCR) in the Dover Strait (1990-1991). B. Datasets.

Hindcast sea level model run archive (1955 onwards). B. Datasets.

Hydrographic stations (CTD and fluorimeter) in Irish waters. B. Datasets.

Hydrographic Surveys in the Severn Estuary, Bristol Channel (1935-). B. Datasets.

Hydrographic, geophysical and environmental data sets from the North West

European Continental Shelf and the east coast of S America. B. Datasets.

Instrumentally recorded wave data, mostly around the UK (1959-90). B. Datasets.

Internal wave climate off South West Approaches (1982). B. Datasets.

Irish ocean temperature data set. B. Datasets.

JGOFS 1990 - T,S,pH,O2, chlorophyll, navigation and met. data for RV Belgica cruise 90/18. B. Datasets.

Joint Evaluation of Remote Sensing Information for Coastal Defence and Harbour Organisations - shallow water wave modelling. B. Datasets.

LIPID - T,S, chlorophyll, navigation and met. data for RV Belgica cruise 1989/16. B. Datasets.

MAFF Coastal Sea Surface Temperature Data Set (England and Wales) (1963-1990). B. Datasets.

MAFF Sea Surface Temperature and Salinity Data Set (ship routes to and from the UK) (1963-1990). B. Datasets.

Marine particle size data from the UK continental shelf and adjacent slopes (1966-). B. Datasets.

Meteorological observations at Irish lightvessels. B. Datasets.

Meteorological Records, Avonmouth, Bristol Channel (1952-). B. Datasets.

Miscellaneous data relating to marine engineering projects. B. Datasets.

Near surface sea temperature in coastal waters of the North Sea, English Channel and Irish Sea (1877-). B. Datasets.

Near Westerly Groundfish Surveys (1988-). B. Datasets.

Numerically generated site-specific wave data from sites mostly around the UK. B. Datasets.

NW European Shelf Tidal Current Constituent Data Bank (1970- 1988). B. Datasets.

Oceanographic profile data from the North Atlantic and adjacent seas (1896 onwards). B. Datasets.

One-dimensional Wave Spectra collected by UK Laboratories (1976-). B. Datasets.

Particle dynamics, particulate carbon and oxygen in the Tamar estuary, south west England (August 1980). B. Datasets.

PML physical oceanography in the Bay of Biscay and Celtic Sea (1980-). B. Datasets.

POL Databank of Bottom Pressure Recorder Data from the shelf seas around the UK (1970-1983). B. Datasets.

POL Databank of CTD/STD profiles (1974-). B. Datasets.

POL Moored Current Meter Databank (1968-). B. Datasets.

PROPHEZE Project Data Set - physical and biological characteristics of shelf waters of the Celtic Sea, 2000. B. Datasets.

Radiocarbon dates on sea-level position and change indicators (0-10,000 yrs B.P.). B. Datasets.

Regional (European) atmosphere only limited area model. B. Datasets.

Routine weather reports from Irish lighthouses. B. Datasets.

Salinity, temperature, currents and turbidity in the Tamar Estuary (1976-1988). B. Datasets.

SCOPAC Bibliographic Database. B. Datasets.

Sea bed characteristics and depths in Irish waters. B. Datasets.

Sea level data in coastal and offshore waters around Ireland. B. Datasets.

SeaWiFS European Archive (1997-). B. Datasets.

Sediment levels at 30 sites in the Tamar estuary, south west England, between December 1981 and January 1983. B. Datasets.

Sediment mobility and trace metal recycling in the Tamar estuary, south west England (1979-1980). B. Datasets.

Shelf break sediment samples from the Gulf of Biscay and the English Channel (1988-90). B. Datasets.

Shell UK Exploration current meter data from the North Sea and Celtic Sea (1973-1990). B. Datasets.

Short-term wave data sets collected at Christchurch Bay Tower (1984). B. Datasets. Storm surges greater than 0.6m (1956-). B. Datasets.

Suspended matter in European waters of the NE Atlantic. B. Datasets.

Temperature, salinity, chemical and phytoplankton data from Station E1, western English Channel (1928-1987). B. Datasets.

The depth-averaged residual circulation on the North West European Shelf, August 1988 - October 1989. B. Datasets.

The POL Operational Storm Surge Model Data Archive (1982-). B. Datasets.

Tidal Level Data from Avonmouth and Clevedon, Bristol Channel (1925-). B. Datasets.

Tidal Stream Data from the upper Severn estuary, Bristol Channel (1898-). B. Datasets.

Tide Gauge Data - Avonmouth. B. U. T. Gauges.

Tide Gauge Data - Bournemouth. B. U. T. Gauges.

Tide Gauge Data - Devonport. B. U. T. Gauges.

Tide Gauge Data - Dover. B. U. T. Gauges.

Tide Gauge Data - Hinkley. B. U. T. Gauges.

Tide Gauge Data - Ilfracombe. B. U. T. Gauges.

Tide Gauge Data - Milford Haven. B. U. T. Gauges.

Tide Gauge Data - Mumbles. B. U. T. Gauges.

Tide Gauge Data - Newhaven. B. U. T. Gauges.

Tide Gauge Data - Newlyn. B. U. T. Gauges.

Tide Gauge Data - Newport. B. U. T. Gauges.

Tide Gauge Data - Portsmouth. B. U. T. Gauges.

Tide Gauge Data - St. Mary's. B. U. T. Gauges.

Tide Gauge Data - Weymouth. B. U. T. Gauges.

U.K. Meteorological Office European Waters Wave Model Archive (1986-). B. Datasets.

UK Admiralty Co-tidal and Co-Range Charts around the British Isles (1985-1988). B. Datasets.

UK Admiralty Tidal Stream Atlases around the British Isles (1973-1991). B. Datasets.

UK Admiralty Wrecks Database. B. Datasets.

UK classical hydrographic station data set (1893-). B. Datasets.

UK coastline and depth contour digital dataset. B. Datasets.

UK Digital Marine Atlas (Third Edition). B. Datasets.

UK Meteorological Office European Wave Model Archive (1986-95). B. Datasets.

UK National Databank of CTD/STD profiles (1975-). B. Datasets.

UK National Databank of Moored Current Meter Data (1967-). B. Datasets.

UK National Databank of Wave Data (Short term statistics) (1955-1985). B. Datasets.

UK National Tide Gauge Chart Archive. B. Datasets.

UK Offshore Operators Association (UKOOA) Met/Ocean Data Set (1973-1988). B. Datasets.

UKOOA current, wind and wave data sets (1973-1988). B. Datasets.

Voluntary Observing Ships reports within 200km of the Irish coast. B. Datasets.

WAM - deep water wave model, for the area north, west and south of Ireland (1993).

- B. Datasets.
- Water level data from the Duddon Estuary (1992) and surface current data from the Severn Estuary (1988). B. Datasets.
- Wave and current dissipation and sediment transport in Carmarthen Bay, Bristol Channel (February 1991). B. Datasets.
- Wave and wind observations in Celtic Sea (1949-1984). B. Datasets.
- Wave data for three sites in waters around Ireland. B. Datasets.
- Wave data from eight sites around the UK (1962-1993). B. Datasets.
- Wave data from lightvessels in the Irish Sea. B. Datasets.
- Wave data from six sites around the United Kingdom (1978-1983). B. Datasets.
- Wave model output in the open seas around Ireland. B. Datasets.
- Wave rider buoy and current measurements, Celtic Sea (1970-1973). B. Datasets.
- Wave rider or wave staff measurements in the south Celtic Sea (1974-1977). B. Datasets.
- Wave staff measurements at Kinsale Gas Platform Alpha (1980- 1990). B. Datasets.
- West Bexington pressure transducer one dimensional wave spectra (1987-1992). B. Datasets.
- West Bexington pressure transducer short term wave statistics (1983-1987). B. Datasets.
- Western English Channel Groundfish Survey using charter vessels Bogey and Carhelmar (1985-). B. Datasets.
- Western European Shelf Groundfish Survey (1982-). B. Datasets.
- Wind and air temperature data from the Marathon Gas Platform off Ireland. B. Datasets.
- (1984). City of Portsmouth Sewage Disposal Investigation. Part 1.
- [, I. O. H. Hydrological data UK, 1981- Data for 1981-1988 in loose leaf binder; Hydrometric register and statistics, 1981-85; then annual volumes. <u>Source:</u> Wallingford: Institute of Hydrology.; 1990.
- Abdullah, M. I., H. M. Dunlop, et al. Chemical and hydrographic observations in the Bristol Channel during April and June 1971. Source: Journal of the Marine Biological Association of the United Kingdom [J. Mar. Biol. Assoc. U.K.]; vol. 52, no. 2, pp. 299-319; 1973.
- Abramov, R. V., B. VI, et al. The pattern and scale of temperature inhomogeneities on the surface of the Atlantic Ocean.
- Kharakter i masshtaby temperaturnykh neodnorodnostej na poverkhnosti Atlanticheskogo okeana. <u>Source: Rossiiskaya Akademiya Nauk.</u> Okeanologiya; vol. 15, no. 5, pp. 826-829; 1975.
- ACCOUNTS., H. O. C. C. O. P. Coastal defences in England. Minutes of evidence taken Monday 22 June 1992: Ministry of Agriculture, Food and Fisheries, Sir Derek Andrews, KCB, CBE: National Rivers Authority, Mr E. Gallagher and Mr C. Birks. Source: ; London: Her Majestys Stationery Office. 34pp. [Session 1992-93. 85-i].
- Acinas, J. R. and C. A. e. Brebbia Computer Modelling of Seas and Coastal Regions III. Source: ; Computational Mechanics Publications, Boston (USA), 442 pp; 1998.
- Ackroyd, D. R., G. E. Millward, et al. Periodicity in the trace metal content of estuarine sediments. <u>Source: Oceanologica Acta; vol. 10, no. 2, pp. 161-168;</u> 1987.
- Aelbrecht, D., G. C. d'Hieres, et al. A 3-D coastal tidal rectification process: observations, theory and experiments. <u>Source: Continental Shelf Research;</u>

- VOL. 19, NO. 15-16, pp. 1869-1903; 1999.
- Aelbrecht, D., G. C. D'Hieres, et al. Experimental study of the Ekman layer instability in steady or oscillating flows. <u>Source: Continental Shelf Research; VOL. 19,</u> NO. 15-16, pp. 1851-1867; 1999.
- Aelbrecht, D. and F. U. J. F. Grenoble-1 Univ., Grenoble (France) (Experimental study of the rectification of an alternating coastal flow in a rotary fluid and of the transition to turbulence of an oscillating Ekman layer. Application to the tidal currents in the Eastern Channel)
- Etude experimentale de la rectification d'un ecoulement alternatif parietal en milieu tournant et de la turbulence d'une couche d'Ekman oscillante. Application aux courants de maree en Manche orientale. Source: ; Universite Joseph Fourier: Grenoble France), 207 pp; 1995.
- Agoumi, A., M. J. Enderle, et al. Modelization of the thermal regime in the English Channel. Modelisation du regime thermique de la Manche. <u>Source:</u> Oceanologica Acta; vol. 6, no. 4, pp. 393-406; 1983.
- AGOUMI, A., P. GOSSE, et al. Numerical modelling of the influence of the vertical thermal structure on phytoplanktonic growth in the English Channel. Source: ; pp.23-38 in, Proceedings of the Nineteenth European Marine Biology Symposium, Plymouth, Devon, 16-21 September 1984, [ed.P.E.Gibbs]. Cambridge: Cambridge University Press. 541pp.
- Ahmad, F. Heat exchange processes at the water surface in the eastern Irish Sea.

 <u>Source: Pakistan Journal of Scientific and Industrial Research; vol. 25, no. 5;</u>

 1982.
- Aiken, J. Temperature measurments with the Continuous Plankton Recorder during 1975. Source: International Council for the Exploration of the Sea. Annales Biologiques; 32, p.28-29; 1977.
- Al Ani, S., K. R. Dyer, et al. Measurement of the influence of salinity on floc density and strength. Source: Geo-Marine Letters; Special issue.; s.vol. 11, no. 3-4, pp. 154-158; 1991; (CHARACTERIZATION OF MUD SEDIMENTS; Wartel, S. (ed.)).
- ALCOCK, G. A. Research on tides, surges and waves. <u>Source:</u>; pp.59-75 in, <u>Coastal management:</u> proceedings of the conference organized by the <u>Maritime Engineering Board of the Institution of Civil Engineers</u>, Bournemouth, 9-11 May, 1989. <u>London: Thomas Telford.</u> 307pp.
- Alcock, G. A. Off shore bottom pressure records; Celtic Sea 1980. <u>Source: DATA REP. INST. OCEANOGR. SCI., WORMLEY; INSTITUTE OF OCEANOGRAPHIC SCIENCES: WORMLEY (UK): Unpublished manuscript.; no. 28, 41 pp; 1982.</u>
- ALCOCK, G. A. and R. A. FLATHER Estimating extreme still-water levels and currents offshore. <u>Source:</u>; pp.137-152 in, <u>Advances in underwater technology</u>, ocean science and offshore engineering, Vol.6, Oceanology. <u>London: Graham & Trotman. 486pp.</u>; 1986.
- Alcock, G. A., D. C. C. MacDonald, et al. Offshore bottom pressure records from the Celtic Sea and South-West Approaches to the UK, 1978. Source: IOS Data Rep; Data Rep. Inst. Oceanogr. Sci., Wormley, (no. 22), 61 p., Publ. by: Institute of Oceanographic Sciences; Wormley (UK). Unpublished manuscript.; 1980.
- Alcock, G. A. and D. T. Pugh Observations of tides in the Severn Estuary and Bristol Channel. A report prepared for the Department of Energy. <u>Source:</u>; <u>Rep. Inst. Oceanogr. Sci., Wormley, (no. 112), 63 p., Publ. by: Institute of</u>

- Oceanographic Sciences; Wormley (UK). Unpubulished manuscript.; 1980.
- Allen, J. R. L. Salt-marsh growth and stratification: A numerical model with special reference to the Severn Estuary, southwest Britain. <u>Source: Marine Geology:</u> vol. 95, no. 2, pp. 77-96; 1990.
- Allen, J. R. L. Late Flandrian (Holocene) tidal palaeochannels, Gwent Levels (Severn Estuary), SW Britain: character, evolution and relation to shore. <u>Source:</u>
 <u>Marine Geology; VOL. 162, NO. 2-4; Earth Sciences, pp. 353-380; 2000</u>.
- ALLEN, J. R. L. Tidally influenced marshes in the Severn Estuary, southwest Britain.

 <u>Source:</u>; pp.123-147 in, Saltmarshes. Morphodynamics, conservation and engineering significance, [ed.J.R.L.Allen & K.Pye]. Cambridge: Cambridge University Press. 184pp.; 1992.
- Allen, J. R. L. The Severn Estuary in southwest Britain: Its retreat under marine transgression, and fine-sediment regime. <u>Source: Sedimentary Geology; vol. 66, no. 1-2, pp. 13-28; 1990</u>.
- Allen, J. R. L. Large-scale textural patterns and sedimentary processes on tidal salt marshes in the Severn Estuary, southwest Britain. <u>Source: Sedimentary Geology</u>; vol. 81, no. 3-4, pp. 299-318; 1992.
- Allen, J. R. L. (1991). "Salt-Marsh Accretion and Sea-Level Movement in the Inner Severn Estuary, Southwest Britain the Archaeological and Historical Contribution." Journal of the Geological Society **148**: 485-494.
- Allen, J. R. L. and M. J. Duffy Temporal and spatial depositional patterns in the Severn Estuary, southwestern Britain: intertidal studies at spring-neap and seasonal scales, 1991-1993. <u>Source: Marine Geology; VOL. 146, NO. 1-4; Elsevier Science B.V., pp. 147-171; 1998.</u>
- Allen, J. R. L. and J. E. Rae Vertical salt-marsh accretion since the Roman period in the Severn Estuary, southwest Britain. <u>Source: Marine Geology; vol. 83, no. 1-4, pp. 225-235; 1988.</u>
- Al-Rasheid, K. A. S. and M. A. Sleigh Distribution and abundance of interstitial ciliates in Southampton Water in relation to physicochemical conditions, metal pollution and the availability of food organisms. <u>Source: Estuarine, Coastal and Shelf Science; VOL. 41, NO. 1, pp. 61-80; 1995</u>.
- Amarov, G. L. and B. I. Dubrovin Horizontal water circulation in the Celtic Sea.
- Gorizontal'naya tsirkulyatsiya vod Kel'tskogo morya. Source: ; Tr. Atlantniro;
 AtlantNIRO; Kaliningrad (USSR), no. 58, pp. 21-25; 1975; ((Oceanological studies, fishery biology and fisheries in the Atlantic Ocean and the Baltic Sea).
 Okeanologicheskie issledovaniya, biologiya i promysel ryb v
 Atlanticheskomokeane i bassejne Baltijskogo morya; Samyshev EhZ;(ed.)).
- AMIARD, J.-C., F. QUEGUINER, et al. Spatial variations of metal concentrations [Cd, Cu, Pb] in waters of the Celtic Sea. Source: ; Oceanologica Acta, 14 [2], 141-150. [In French, English abstract] ; 1991.
- Amin, M. and R. A. Flather (1995). <u>Investigation into the Possibilities of Using Bristol</u>
 <u>Channel Models for Tidal Predictions</u>. Estuarine and coastal modeling, San
 Diego; CA, American Society of Civil Engineers.
- Amin, M. and R. A. Flather (1996). "Calibration of a numerical model with a limited number of tidal constituents." <u>Estuarine Coastal and Shelf Science</u> **43**(5): 637-652.
- ANDERSON, A. Power from the Severn waters. <u>Source:</u>; <u>Nature, 322 [6076]</u>, p.202.; 1986.
- Anderson, J. M. and R. D. Callison The general applicability of airborne thermographic surveys to the measurement of sea surface temperatures.

- Source: Royal Society of Edinburgh. Proceedings. Section B [Biological Sciences] | Royal Society of Edinburgh. Proceedings. Section B. Biology; vol. 92, no. 3-4, pp. 237-255; 1987; (THE ENVIRONMENT OF THE TAY ESTUARY. A SYMPOSIUM ORGANISED BY THE ROYAL SOCIETY OF EDINBURGH AND HELD IN THE TOWER BUILDING, UNIVERSITY OF DUNDEE ON SATURDAY, 23 NOVEMBER 1985; McManus, J. (ed.)).
- Anderson, T. R. and P. J. I. B. Williams Modelling the seasonal cycle of dissolved organic carbon at Station E sub(1) in the English Channel. <u>Source: Estuarine</u>, <u>Coastal and Shelf Science</u>; VOL. 46, NO. 1, pp. 93-109; 1998.
- Angel, M. e. Waves at Shambles Light Vessel, Portland Bill, during 1968. <u>Source:</u>;

 <u>Draper, L.! #(Inst. Oceanogr. Sci., Wormley, Godalming, Surrey, UK)In:A</u>

 <u>voyage of Discovery. George Deacon 70th anniversary volume.</u>, <u>Publ.by:</u>

 <u>Pergamon, Oxford (UK).</u>, p.429-438; 1977.
- Anon. UK again looks at tidal power. <u>Source: Energy Review; Summary only.; vol.</u> 11, no. 3, p. 89; 1984.
- [Anon.] Wavepower simulator. Source: Naval Architect; (6), 243; 1980.
- [Anon]. Currents in the North Sea and Celtic Sea. <u>Source: OFFSHORE RES</u> FOCUS; (no. 15), 6; 1979.
- Antia, A. N., J. Maassen, et al. Spatial and temporal variability of particle flux at the N.W. European continental margin. <u>Source: Deep-Sea Research. Part 2:</u>
 <u>Topical Studies in Oceanography; VOL. 48, NO. 14-15, pp. 3083-3106; 2001.</u>
- Anwar, H. O. Velocity profile in shallow coastal waters. <u>Source: Journal of Hydraulic Engineering; VOL. 122, NO. 4, pp. 220-224; 1996</u>.
- ANWAR, H. O. Spread of a surface plume in the decelerating phase of coastal water. Source: ; Proceedings of the Institution of Civil Engineers, Part 2, Research and Theory, 91 [September], 435-449.; 1991.
- Aranuvachapun, S. Parameters of JONSWAP spectral model for surface gravity waves -- 2. Predictability from real data. <u>Source: Ocean Engineering; vol. 14, no. 2, pp. 101-115; 1987.</u>
- ARISTODEMOU, E., D. V. SMITH, et al. Theoretical and practical aspects of a hydrodynamic and water quality study of the tidal River Axe, Weston-S-Mare. Source: ; pp.241-252 in, Hydraulic and environmental modelling: estuarine and river waters, Volume 2, [ed.R.A.Falconer, K.Shiono & R.G.S.Matthew] . Vermont, USA: Ashgate Publishing Company. 521pp.; 1992.
- Armstrong, F. A. J., E. I. Butler, et al. Hydrographic and nutrient chemistry surveys in the western EnglishChannel during 1965 and 1966. <u>Source: Marine Biological Association of the United Kingdom. Journal</u>; 1974.
- ASHKENAZI, V., G. A. BASKER, et al. The resolution of the British sea slope anomaly by GPS. Source: ; pp.344-355 in, INSMAP 90: Proceedings, International Symposium on Marine Positioning, Miami, Florida, 15-19
 October 1990, [ed.M.Kumar & G.A.Maul] . Washington, DC: Marine Technology Society. 593pp.
- ASHKENAZI, V., G. A. BASKER, et al. Dynamic sea level and the geoid by gravimetric and GPS measurements. <u>Source:</u>; <u>University of Nottingham, Institute of Engineering Surveying and Space Geodesy, NERC/SERC Grant Ref.No.GST/02/142, Final Report, 69pp.; 1990</u>.
- Atkins, W. Portobello Deemed to Full Consent Modelling Audit Report.
- Atkins, W. Less Sensitive Areas Modelling studies Hastings Wind Data Analysis.
- Atkins, W. HNDA Water Quality Surveys Review of BenOss Model.
- Atkins, W. (1998). Worthing/Shoreham HNDA Comprehensive Study Modelling Audit

Report.

- AUFFRET, J., D. ALDUC, et al. Isopach cartography of the unconsolidated sedimentary formations of the eastern English Channel and bathymetry if the top of the bedrock CONFERENCE NUMBER #79-0040 DATES: 23 APRIL TO 25 APRIL 1979. Source: Reunion Annuelle des Sciences de la Terre; CONFERENCE ABSTRACT; Issue 7; Page 19; Year 1979.
- AUSTIN, R. M. Modelling Holocene tides on the NW European continental shelf. Source: Terra Nova; Terra Nova, 3 [3], 276-288.; 1991.
- Austin, R. M. (1991). "Modeling Holocene Tides on the Nw European Continental-Shelf." <u>Terra Nova</u> **3**(3): 276-288.
- AUSTIN, W. E. N., J. D. SCOURSE, et al. The evolution of seasonal stratification in the Celtic Sea during the Holocene. Source: ; p.21 in, UK Oceanography '96. University of Wales, Bangor, 2-6 September 1996. Programme and abstracts. Bangor: University of Wales for Challenger Society for Marine Science. 299pp.
- Avoine, J. and C. Larsonneur Dynamics and behaviour of suspended sediment in macrotidal estuaries along the south coast of the English Channel. Source: Continental Shelf Research; vol. 7, no. 11-12, pp. 1301-1305; 1987; (DYNAMICS OF TURBID COASTAL ENVIRONMENTS. (EBSA 16th ANNUAL SYMPOSIUM); Uncles, R.J. (ed.)).
- Backhaus, J. O. and D. Hainbucher A finite difference general circulation model for shelf seas and its application to low frequency variability on the North European shelf. Source: Elsevier Oceanography Series; Incl. bibliogr.: 34 ref.; NYvol. 45, pp. 221-244; 1987; (THREE DIMENSIONAL MODELS OF MARINE AND ESTUARINE DYNAMICS; Nihoul, J.C.J.; Jamart, B.M. (eds.)).
- BACKHAUS, J. O., T. POHLMANN, et al. Regional aspects of the circulation of the north European shelf. <u>Source:</u>; <u>International Council for the Exploration of the Sea, Hydrography Committee, C.M.1986/C: 38, 9pp. & figs.</u>; 1986.
- Bacon, S. Waves recorded at Channel Light Vessel 1979-1985. Source: REP. INST. OCEANOGR. SCI., DEACON LAB | Rep Inst Oceanogr Sci; no. 263, 65 pp; 1989.
- BACON, S. From trough to crest: measuring waves in the English Channel. <u>Source:</u>; Practical Boat Owner, No. 275, 33-34.; 1989.
- Bacon, S. and D. J. T. Carter Waves recorded at Seven Stones Light Vessel 1962-86. Source: REP. INST. OCEANOGR. SCI., DEACON LAB; no. 268, 94 pp; 1989.
- Bacon, S. and D. L. Institute of Oceanograhic Sciences (Great Britain) Waves recorded west of the Scilly Isles 1979-1986. <u>Source: REP. INST.</u>

 <u>OCEANOGR. SCI., DEACON LAB | Rep Inst Oceanogr Sci; no. 246, 64 pp;</u>
 1987.
- Bailly du Bois, P., J. C. Salomon, et al. A quantitative estimate of English Channel water fluxes into the North Sea from 1987 to 1992 based on radiotracer distribution. Source: Journal of Marine Systems; VOL. 6, NO. 5-6, pp. 457-481; 1995.
- BAKER, A. C. The development of functions relating cost and performance of tidal power schemes and their application to small scale sites. [Contains table of 24 tidal schemes studied]. Source: ; pp.331-344 in, Tidal power. Proceedings of the symposium organized by the Institution of Civil Engineers, London, 1986. London: Thomas Telford. 379pp. [Discussion: 354-360.].
- BAKER, A. C. Flood of tidal power reports. [Forthcoming symposium, 28-29

- November 1989, Third Symposium on Tidal Power, organised by the Institution of Civil Engineers.]. Source: ; Professional Engineering, 2 [7], p.18.: 1989.
- Baker, T. F., R. J. Edge, et al. Tidal gravity and ocean tide loading in Europe. Source: Geophysical Journal International; vol. 107, no. 1, pp. 1-11; 1991.
- Baldock, T. E., A. J. Baird, et al. Measurements and modeling of swash-induced pressure gradients in the surface layers of a sand beach. <u>Source: J G R: Journal of Geophysical Research: Oceans; VOL. 106, NO. C2, pp. 2653-2666; 2001</u>.
- Bale, A. J., C. D. Barrett, et al. Use of in-situ laser diffraction particle sizing for particle transport studies in estuaries. <u>Source: INT. SYMP. SER; pp. 133-138; 1989; (DEVELOPMENTS IN ESTUARINE AND COASTAL STUDY TECHNIQUES; McManus, J.;Elliott, M. (eds.)).</u>
- Bale, A. J. and A. W. Morris Laboratory Simulation of Chemical Processes Induced by Estuarine Mixing: The Behaviour of Iron and Phosphate in Estuaries.

 <u>Source: Estuarine, Coastal and Shelf Science; VOL. 13, NO. 1, pp. 1-10; 1981.</u>
- Bale, A. J., A. W. Morris, et al. Seasonal sediment movement in the Tamar Estuary. Source: Oceanologica Acta; vol. 8, no. 1, pp. 1-6; 1985.
- Banner, F. T., M. B. Collins, et al. The north-west European shelf seas: the sea bed and the sea in motion. 2. Physical and chemical oceanography, and physical resources. Source: ; Elsevier oceanography series. Amsterdam, Oxford, New York NY, (no. 24B), 625 p., Publ. by: Elsevier; Amsterdam (Netherlands). Incl. Appendix: Institutes; Author, Locality and Subject Indexes.; 1980.
- Baptista, A. M., J. J. Westerink, et al. Tides in the English Channel and southern North Sea. A frequency domain analysis using model TEA-NL. <u>Source:</u> Advances in Water Resources; vol. 12, no. 4, pp. 166-183; 1989.
- BARKHAM, J. P., F. A. S. MACGUIRE, et al. Sea-level rise and the UK. A report to Friends of the Earth. <u>Source:</u>; <u>London: Friends of the Earth Trust Ltd. 82pp.</u>; 1992.
- BARNE, J. H., C. F. ROBSON, et al. Coasts and seas of the United Kingdom, Region 9 Southern England: Hayling Island to Lyme Regis. <u>Source:</u>; Peterborough: Joint Nature Conservation Committee. 249pp.; 1996.
- BARR, D. M. Getting the power away. <u>Source:</u>; pp.93-106 in, <u>Developments in tidal</u> energy. <u>Proceedings of the third conference on tidal power organised by the Institution of Civil Engineers, London, 1989. <u>London: Thomas Telford. 334pp.</u></u>
- Barr, D. M. and I. o. C. E. (UK) Transmission and control. <u>Source:</u>; pp. 125-134; <u>1987; (TIDAL POWER: PROCEEDINGS OF THE SYMPOSIUM ORGANIZED BY THE INSTITUTION OF CIVIL ENGINEERS AND HELD IN LONDON, 30-31 OCTOBER 1986).</u>
- BARRAGY, E., G. F. CAREY, et al. Application of Conjugate Gradient methods to tidal simulation. <u>Source:</u>; <u>Advances in Water Resources</u>, <u>16 [3]</u>, <u>163-171.</u>; 1993.
- BARRETT, E. C., C. KIDD, et al. The Great Storm of 15/16 October 1987: passive microwave evaluations of associated rainfall and marine wind speeds.

 <u>Source:</u>; <u>Meteorological Magazine</u>, 119 [1418], 177-187.; 1990.
- Barrie, J. V. (1981). "Hydrodynamic Factors Controlling the Distribution of Heavy Minerals (Bristol Channel)." <u>Estuarine Coastal and Shelf Science</u> **12**(5): 609-619.
- Barton, M. L., J. A. Stephens, et al. Particle fall velocities and related variables in the

- Tamar Estuary.
- MILIEUX ESTUARIENS ET LITTORAUX: INTERCOMPARAISONS SPATIALES ET TEMPORELLES. Source: ; Int. symp. ser., pp. 31-36; 1991; (ESTUARIES AND COASTS: SPATIAL AND TEMPORAL INTERCOMPARISONS; Elliott, M.; Ducrotoy, J.-P. (eds.)).
- Bastos, A. C., N. H. Kenyon, et al. Sedimentary processes, bedforms and facies, associated with a coastal headland: Portland Bill, Southern UK. <u>Source:</u> Marine Geology; vol. 187, no. 3-4, pp. 235-258; 2002,; Elsevier Science B.V.
- Bates, C. R. and P. W. Byham Bathymetric sidescan techniques for near shore surveying. Source: Hydrographic Journal; no. 100, pp. 13-18; 2001.
- Baumert, H., G. Chapalain, et al. Modelling and numerical simulation of turbulence, waves and suspended sediments for pre-operational use in coastal seas.

 <u>Source: Coastal Engineering; VOL. 41, NO. 1-3; Elsevier, pp. 63-93; 2000</u>.
- Baxter, A. J., W. C. Camplin, et al. Radiocaesium in the seas of northern Europe: 1975-79. Source: Fisheries research data report. Directorate of Fisheries Research (Gt.Brit.).; no. 28, 167 pp; 1992.
- Baxter, P., G. E. Gardner, et al. Transmission system reinforcement for Severn tidal power barrage system. Source: ; pp. 135-146; 1987; (TIDAL POWER: PROCEEDINGS OF THE SYMPOSIUM ORGANIZED BY THE INSTITUTION OF CIVIL ENGINEERS AND HELD IN LONDON, 30-31 OCTOBER 1986).
- Beck, C., P. Clabaut, et al. Sand bodies and sand transport paths at the English Channel-North Sea border: Morphology, hydrodynamics and radioactive tracing.
- Corps sableux et transits sedimentaires au confins Manche-Mer du Nord:
 Morphologie, hydrodynamisme, tracage radioactif. Source: Oceanologica
 Acta; vol. sp.iss., no. 11, pp. 111-121; 1991; ((PROCEEDINGS OF THE
 INTERNATIONAL SYMPOSIUM ON ENVIRONMENT OF EPICONTINENTAL
 SEAS, LILLE, 20-22 MARCH 1990.) [ACTES DE COLLOQUE
 INTERNATIONAL SUR L'ENVIRONNEMENT DES MERS
 EPICONTINENTALES, LILLE, 20-22 MARS 1990.]; Chamley, H. (ed.)).
- Becker, G., A. Corten, et al. Recent high salinity in the English Channel/southern North Sea. Source: ; ICES: COPENHAGEN (DENMARK): ICES: COPENHAGEN (DENMARK), 11 pp; 1992.
- BECKER, G. and H. DOOLEY The 1989/91 high salinity anomaly in the North Sea and adjacent areas. Source: Ocean Challenge; Ocean Challenge, 6 [1], 52-57.; 1995.
- Beckers, P. M. and R. J. Neves A semi-implicit tidal model of the North European continental shelf. <u>Source: Applied Mathematical Modelling; vol. 9, no. 6, pp.</u> 395-402; 1985.
- Bei, L. and T. Shifang (2001). 3-Dimensional Numerical Simulation of Tidal Flow, Salinity and Sediment in the Dredging Channel in an Estuary. <u>Hydraulics for Maritime Engineering</u>. G. Li, S. Xie and J. M. G. Garrido. **E:** 256-264.
- Belderson, R. H., R. D. Pingree, et al. Low sea-level tidal origin of Celtic Sea sand banks -- evidence from numerical modelling of M sub(2) tidal streams. Source: Marine Geology; vol. 73, no. 1-2, pp. 99-108; 1986.
- BELDERSON, R. H., R. D. PINGREE, et al. Low sea-level tidal origin of Celtic Sea sand banks evidence from numerical modelling of M2 tidal streams. <u>Source:</u> ; Marine Geology, 73 [1/2], 99-108.; 1986.
- BELFAST, Q. U. O. The UK's shoreline and nearshore wave energy resource.

 <u>Source:</u>; <u>Department of Trade and Industry, Energy Technology Support Unit,</u>

- ETSU WV 1683, 189pp.; 1992.
- Bentley, D., V. Hart, et al. (1999). "Dissolved nutrient distributions in the Central English Channel role of thermohaline stratification." Continental Shelf Research 19(15-16): 2083-2099.
- BENTLEY, D., R. LAFITE, et al. Nutrients fluxes between the English Channel and the North Sea. Actual situation and evolution since 10 years. Source: ; p.38 in, Symposium Manche/Channel Symposium, 2-4 Septembre, 1992, IFREMER Centre de Brest, France, organised by IFREMER and INSU. Abstracts.

 Plouzane, France: IFREMER. 64pp.
- BENTLEY, D. and C. MAILLARD-QUISTHOUDT Physico-chemical characteristics of transects from the coast of the open sea in the central English Channel: a comparison with data from the Strait of Dover. Source: ; Journal de Recherche Oceanographique, 15 [3/4] , 135-141. [In French, English abstract] ; 1990.
- Bessero, G. A new technique for the harmonic analysis of tidal currents and its application to observations from the English Channel.
- Eine neue Methode fuer die harmonische Analyse von Gezeitenstroemen und ihre Anwendung auf Messungen aus dem Englischen Kanal. Source: Meteor Forschungsergebnisse. Reihe A. Allgemeines, Physik und Chemie des Meeres; (no. 22), 43-51; 1980.
- Binnie, C. J. A., D. E. Roe, et al. Civil engineering aspects of an English Stones barrage. Source: ; pp. 71-88; 1987; (TIDAL POWER: PROCEEDINGS OF THE SYMPOSIUM ORGANIZED BY THE INSTITUTION OF CIVIL ENGINEERS AND HELD IN LONDON, 30-31 OCTOBER 1986).
- BIRD, P. A. D. and G. N. BULLOCK Field measurements of the wave climate.

 Source: ; pp.25-34 in, Developments in coastal engineering,

 [ed.D.H.Peregrine & J.H.Loveless] . Bristol: University of Bristol. 151pp.;

 1991.
- Birmingham, U. o. (1984). A Water Quality Model of the Hamble Estuary.
- Bishop, J. R. Wave force data from the second Christchurch Bay Tower. <u>Source: Off-Shore Technology Conference. Proceedings; vol. 2, pp. 503-516; 1985; (SEVENTEENTH ANNUAL OFFSHORE TECHNOLOGY CONFERENCE. 1985 PROCEEDINGS)</u>.
- BISHOP, J. R. Wave force experiments at the Christchurch Bay Tower with simulated hard marine fouling. <u>Source:</u>; <u>Department of Energy, Offshore Technology Information, OTI 89 541, 11pp. & 21 figs.</u>; 1989.
- Bishop, J. R. and F. U. National Maritime Institute Measurements of wave particle motion at the Christchurch Bay Tower using a perforated ball instrument. Source: ; Rep. Natl. Marit. Inst, (no. 55), 16 p.; 1979.
- Bishop, J. R. and F. U. National Maritime Institute The Christchurch Bay Tower: its role in wave force predictions. /[Presented at: Joint Institute of Structural Engineers/Building Research Establishment Seminar on the Use of Physical Models in the Design of Offshore Structures; Watford (UK); 15 Nov 1979]. Source: ; Rep. Natl. Marit. Inst. Feltham, (no.88), 10 p.; 1979.
- BISHOP, J. R. and J. C. SHIPWAY Wave force coefficients for horizontal and vertical cylinders with kelp fouling, measured at the Christchurch Bay Tower. Source: ; Department of Energy Offshore Technology Report, OTH 87 268, 57pp.; 1988.
- Bishop, J. R., J. C. Shipway, et al. Measurement of water particle velocities using perforated ball probes. <u>Source:</u>; pp. 107-121; 1986; (PAPERS PRESENTED

- AT THE INTERNATIONAL CONFERENCE ON MEASURING TECHNIQUES OF HYDRAULICS PHENOMENA IN OFFSHORE, COASTAL AND INLAND WATERS. LONDON, ENGLAND: 9-11 APRIL, 1986).
- Blackman, D. L. (1985). "New Estimates of Annual Sea-Level Maxima in the Bristol Channel." <u>Estuarine Coastal and Shelf Science</u> **20**(2): 229-232.
- Blackman, D. L. and J. Graff The analysis of annual extreme sea levels at certain ports in southern England. <u>Source: Institution of Civil Engineers. Proceedings</u>

 <u>Institution of Civil Engineers. Proceedings. Part 2: Research and Theory;</u>
 Part 2(65), 339-357; 1978.
- Bois, P. B. d., P. Guegueniat, et al. Percentage contribution of inputs from the Atlantic, Irish Sea, English Channel and Baltic into the North Sea during 1988: A tracer-based evaluation using artificial radionuclides. Source: Netherlands Journal of Sea Research; vol. 31, no. 1, pp. 1-17; 1993.
- BOORMAN, L. A., J. D. GOSS-CUSTARD, et al. Climatic change, rising sea level and the British coast. Source: ; London: Her Majesty's Stationery Office.

 24pp.; 1989 SE [Institute of Terrestrial Ecology, ITE Research Publication No.1.].
- BOOTH, D. A. and D. T. MELDRUM North East Atlantic satellite-tracked buoy drifts. Source: ; Department of Energy, Offshore Technology Report, OTH 87 270, 95pp.; 1987.
- Bowers, D. G. and J. H. Simpson Geographical variations in the seasonal heating cycle in northwest European shelf seas. <u>Source: Continental Shelf Research;</u> vol. 10, no. 2, pp. 185-199; 1990.
- BOXALL, S. 15,000 Pounds left in the middle of the ocean: flux of materials through English Channel. [retrieval of moorings]. Source: ; Earth Challenge, No.2, p.5.; 1992.
- BOXALL, S., L. CABIOCH, et al. FLUXMANCHE II: hydrodynamics and biogeochemical processes and fluxes in the Channel. Source: ; pp.122-136 in, Marine Sciences and Technologies. Second MAST days and Euromar market, 7-10 November 1995, Project reports Volume 1, [ed.M.Weydert, E.Lipiatou, R.Goni, C.Fragakis, M.Bohle-Carbonell & K-G.Barthel]. Luxembourg: Office for Official Publications of the European Communities. 788pp.
- BOXALL, S. R. and T. F. GROUP. Measurement of fluxes through the Straits of Dover. Source: ; In, UK Oceanography 90. Challenger Society conference held Polytechnic South West, Plymouth, 10-14 September, 1990. Programme and abstracts of papers. Plymouth: Polytechnic South West.
- BOXALL, S. R. and A. MATTHEWS Results of the CASI campaign in the west Solent. Source: ; pp.255-257 in, Proceedings of the NERC symposium on airborne remote sensing, Keyworth, Nottingham, 1990, [ed.S.J.White]. Swindon: Natural Environment Research Council. 342pp.
- BRAMPTON, A. H. and P. J. HAWKES Wave data around the coast of England and Wales. A review of instrumentally recorded information. <u>Source:</u>; <u>Hydraulics</u> Research Ltd., Report No.SR113, 13pp. & figs.; 1990.
- Bray, M. J. Episodic shingle supply and the modified development of Chesil Beach, England. Source: Air & Waste Management Association. Meeting

 Proceedings | Journal of Coastal Research; Air & Waste Management

 Association 90. Annual Meeting, Toronto, Ontario (Canada), 8-13 Jun 1997;

 VOL. 13, NO. 4; AIR & WASTE MANAGEMENT ASSOCIATION,

 PITTSBURGH, PA 15222 (USA), pp. 1035-1049.

- BRAY, M. J., D. J. CARTER, et al. Sea-level rise and global warming: scenarios, physical impacts and policies. Report to SCOPAC. <u>Source:</u>; <u>Portsmouth University</u>, <u>Department of Geography\SCOPAC [Standing Conference on Problems Associated with Coastline]</u>. 166pp. & bibliography.; 1992.
- Bray, M. J., D. J. Carter, et al. Littoral cell definition and budgets for central southern England. Source: Journal of Coastal Research; Sediment dynamics, deposition and erosion in temperate salt marshes, Cocodrie, LA (USA), April 1993; VOL. 11, NO. 2, pp. 381-340.
- Breton, M. and J. C. Salomon A 2D long term advection-dispersion model for the Channel and southern North Sea. Part A: Validation through comparison with artificial radionuclides. <u>Source: Journal of Marine Systems; VOL. 6, NO. 5-6, pp. 495-513; 1995</u>.
- Brierley, R. W., K. Shiono, et al. An integrated system for measuring estuarine turbulence. Source: ; pp. 359-366; 1986; (PAPERS PRESENTED AT THE INTERNATIONAL CONFERENCE ON MEASURING TECHNIQUES OF HYDRAULICS PHENOMENA IN OFFSHORE, COASTAL AND INLAND WATERS. LONDON, ENGLAND: 9-11 APRIL, 1986).
- BRIERLEY, R. W., J. R. WEST, et al. The measurement of turbulence in estuaries. Source: ; pp.75-83 in, Advances in water modelling and measurement, [ed.M.H.Palmer] . Cranfield, Bedford: BHRA [Information Services] . 402pp.; 1989.
- Brink, K. H., F. F. G. Abrantes, et al. Group report: How do coastal upwelling systems operate as integrated physical, chemical, and biological systems and influence the geological record? The role of physical processes in defining the spatial structures of biological and chemical variables. SOURCE: ENVIRON.SCI. RES. REP; JOHN WILEY & SONS; EPno. 18, pp. 103-124; 1995; (UPWELLING IN THE OCEAN: MODERN PROCESSES AND ANCIENT RECORDS; Summerhayes, C.P.; Emeis, K.-C.; Angel, M.V.; Smith, R.L.; Zeitzschel, B. (eds.)).
- Brossier, C., C. I. Provost, et al. Seasat altimeter measurements over the English Channel. An error analysis of marine tides. <u>Source: ; / Analyse des mesures altimetriques de la surface libre de la mer par satellite. Observations de Seasat-A dans la Manche.</u>, 50 p. Contrat CNEXO 78/1967. ; 1980.
- BROWN, J. Observations of the physical structure and seasonal jet-like circulation of the Celtic Sea and St. George's Channel of the Irish Sea. Source: Continental Shelf Research; Volume 23 No 6. L. F. CARRILLO, L.; HORSBURGH, K.J.; HILL, A.E.; YOUNG, Emma F; MEDLER, K J, Swets Blackwell Ltd.
- Brown, J., W. R. Turrell, et al. Aerial surveys of axial convergent fronts in UK estuaries and the implications for pollution. <u>Source: Marine Pollution Bulletin; vol. 22, no. 8, pp. 397-400; 1991</u>.
- Brylinski, J. M., C. Brunet, et al. Hydrography and phytoplankton biomass in the eastern English Channel in spring 1992. <u>Source: Estuarine, Coastal and Shelf Science; VOL. 43, NO. 4, pp. 507-519; 1996</u>.
- Brylinski, J. M., Y. Lagadeuc, et al. The coastal flow: An important hydrological phenomenon in the eastern English Channel. Example of the Dover Strait.
- Le fleuve cotier: Un phenomene hydrologique important en Manche orientale.

 Exemple du Pas-de-Calais. Source: Oceanologica Acta; vol. sp.iss., no. 11,

 pp. 197-203; 1991; ((PROCEEDINGS OF THE INTERNATIONAL

 SYMPOSIUM ON ENVIRONMENT OF EPICONTINENTAL SEAS, LILLE, 20
 22 MARCH 1990.) [ACTES DE COLLOQUE INTERNATIONAL SUR

- <u>L'ENVIRONNEMENT DES MERS EPICONTINENTALES, LILLE, 20-22 MARS 1990.]; Chamley, H. (ed.)).</u>
- BRYLINSKI, J.-M. and Y. LAGADEUC The inshore/offshore waters interface off the French coast in Dover Strait: a frontal area. <u>Source:</u>; <u>Compte Rendus Academie des Sciences</u>, <u>Paris</u>, <u>Serie 2</u>, <u>311</u>, <u>535-540</u>. [In French, abridged <u>English version</u>]; <u>1990</u>.
- Buckland, W. M. and I. o. C. E. (UK) Implementation, organisation and project planning. Source: ; pp. 281-292; 1987; (TIDAL POWER: PROCEEDINGS OF THE SYMPOSIUM ORGANIZED BY THE INSTITUTION OF CIVIL ENGINEERS AND HELD IN LONDON, 30-31 OCTOBER 1986).
- BURROWS, R. A case for inclusion of individual waveheight modelling in specifications of the offshore environment. <u>Source:</u>; <u>Proceedings of the Institution of Civil Engineers</u>, <u>Part 2</u>, <u>85 [June]</u>, <u>p.353</u>.; <u>1988</u>.
- BURROWS, R. and B. A. SALIH Statistical modelling of long-term wave climates.

 <u>Source:</u>; pp.42-56 in, <u>Proceedings 20th Coastal Engineering Conference</u>,

 <u>Taiwan, 1986, Volume 1. [ed.B.L.Edge] New York: American Society of Civil Engineers.</u>
- Cabioch, L. Hydrodynamics and biogeochemical fluxes in the Eastern Channel; Fluxes into the North Sea. FLUXMANCHE MAST 0053 C (EDB) Final Report (June 1990-August 1993). Source: ; MAST FLUXMANCHE PROJECT: ROSCOFF (FRANCE): This document is a collection of papers that will appear separately in various periodicals., 174 pp; 1994.
- Callison, R. D., P. Blake, et al. The quantitative use of Airborne Thematic Mapper thermal infrared data. Source: International Journal of Remote Sensing;

 Special issue: NERC airborne mapping campaigns 1983 and 1984.; vol. 8, no. 1, pp. 113-126.
- CAMPBELL, A. R., J. H. SIMPSON, et al. Effects of turbulence on suspended sediment concentrations in a tidal flow. Source: ; p.49 in, UK Oceanography '96. University of Wales, Bangor, 2-6 September 1996. Programme and abstracts. Bangor: University of Wales for Challenger Society for Marine Science. 299pp.
- Campbell, J. M., et al and S. U. Southampton Oceanography Centre RRS Charles Darwin Cruise 121, 20 Apr-4 May. Ocean Engineering Division instrument trials over the Goban Spur, Pendragon Escarpment and Porcupine Abyssal Plain. Source: Southampton Oceanography Centre. Cruise Report; no. 31, 44 pp; 2000,; Southampton Oceanography Centre; Southampton (UK).
- Camplin, W. C. and A. k. Steele Radiocaesium in the seas of northern Europe: 1980-84. Source: Fisheries research data report. Directorate of Fisheries Research (Gt.Brit.).; no. 25, 174 pp; 1991.
- Camus, Y. Contribution to the automatic analysis of the surface water temperature of the Atlantic.
- Contribution a l'analyse automatique des temperatures superficielles du proche Atlantique. Source: Annales Hydrographiques; vol. 3, no. 1, pp. 17-24; 1975.
- Carling, P. A. An appraisal of the velocity-reversal hypothesis for stable pool-riffle sequences in the River Severn, England. <u>Source: Earth Surface Processes and Landforms; vol. 16, no. 1, pp. 19-31; 1991</u>.
- Carr, A. P. The long Chesil shingle. <u>Source: Geographical Magazine; 50(10), 677-</u>680; 1978.
- CARR, J. F., C. M. DE TURVILLE, et al. Water temperature in the Solent estuarine system. <u>Source:</u>; <u>Natural Environment Research Council Publication Series</u>

- C, No.22, 36-43.; 1980.
- Carr, J. F., C. M. d. Turville, et al. Water temperatures in the Solent estuarine system. Source: Publ Ser C Nat Environ Res Counc; Nat. Environ. Res. Counc. Publs., Ser. C, (no. 22)., In: The Solent estuarine system. An assessment of present knowledge., p. 36-43., Natural Environment Research Council, Swindon (UK)., Publ. by: Nat. Environ. Res. Counc.; Swindon (UK).; 1980.
- CARR, J. G. The economics of the Severn barrage. <u>Source:</u>; pp.307-320 in, <u>Developments in tidal energy. Proceedings of the third conference on tidal power organised by the Institution of Civil Engineers, London, 1989. <u>London: Thomas Telford. 334pp.</u></u>
- Carr, J. G. and I. o. C. E. (UK) The economics and possible financing of the two Severn barrages. Source: ; pp. 159-192; 1987; (TIDAL POWER:

 PROCEEDINGS OF THE SYMPOSIUM ORGANIZED BY THE INSTITUTION OF CIVIL ENGINEERS AND HELD IN LONDON, 30-31 OCTOBER 1986).
- CARTER, D. J. e. a. SCOPAC coastal sediment database. <u>Source: ; Portsmouth:</u> Portsmouth Polytechnic, Department of Geography. [10pp.] .; 1990.
- CARTER, D. J. T. and P. G. CHALLENOR Estimation of extreme waves. <u>Source:</u>; pp.7-66 and Appendices 2-3 [pp.110-112 and 113-115] in, Metocean parameters wave parameters. <u>Supporting document to 'Offshore installations: guidance on design, construction and certification environmental considerations'</u>. <u>Department of Energy, Offshore Technology Report OTH 89 300, 116pp.</u>; 1990.
- CARTER, D. J. T., P. G. CHALLENOR, et al. Estimation of individual waves. <u>Source:</u>
 ; pp.67-101 and Appendix 4 [p.116] in, Metocean parameters wave
 parameters. <u>Supporting document to 'Offshore installations: guidance on design, construction and certification environmental considerations'.</u>
 <u>Department of Energy, Offshore Technology Report OTH 89 300, 116pp.;</u>
 1990.
- Centre de Meteorol. Marit., B. F. (Water temperature in the near (North East) Atlantic. 1981 second term.)
- Temperature de la mer sur le proche Atlantique. <u>Source: Met Mar; Temperature</u> charts.; lancourtno. 114, pp. 34-41; 1982.
- Centre de Meteorologie Maritime, B. F. (Sea water temperature in the near North East Atlantic. 1982 second term.)
- Temperature de la mer sur le proche Atlantique. 2eme trimestre 1982. <u>Source: Met Mar; Temperature charts.</u>; lancourtno. 117, pp. 48-54; 1982.
- Centre de Meteorologie Maritime, B. F. (Sea water temperature in the near North East Atlantic. 1981 fourth term.)
- Temperature de la mer sur le proche Atlantique. 4eme trimestre 1981. <u>Source: Met Mar; Temperature charts.</u>; <u>lancourtno. 116, pp. 42-48; 1982</u>.
- Centre de Meteorologie Maritime, B. F. (Sea water temperature in the near North East Atlantic. 1981 third term.)
- Temperature de la mer sur le proche Atlantique. 3eme trimestre 1981. <u>Source: Met Mar; Temperature charts.</u>; lancourtno. 115, pp. 34-40; 1982.
- Centre de Meteorologie Maritime, B. F. (Sea water temperature in the near North East Atlantic. 1982 first term.)
- Temperature de la mer sur le proche Atlantique. <u>Source: Met Mar; Temperature</u> charts.; lancourtno. 117, pp. 45-51; 1982.
- Centre, W. R. (1980). A Mathematical Model for Prediting Water Quality in the

- Medway Estuary.
- Centre, W. R. (1984). Test Estuary Water Quality Model: Interim Report to Southern Water Authority.
- CHABERT D'HIERES, G. Interaction entre la couche limite d'Ekman sous un ecoulement de maree et une couche limite cotiere, et instabilites barotropes. [Frictional effect of tidal currents along a coastline, studied with a rotating laboratory model.]. Source: ; Oceanologica Acta, Special issue No.11, 81-91. [In French, English abstract] ; 1991.
- CHABERT D'HIERES, G. Flux et processus a l'echelle d'une mer macrotidale.

 Source: ; p.18 in, Symposium Manche/Channel Symposium, 2-4 Septembre,

 1992, IFREMER Centre de Brest, France, organised by IFREMER and INSU.

 Abstracts. Plouzane, France: IFREMER. 64pp.
- CHADWICK, A. J. An unsteady flow bore model for sediment transport in broken waves. Part 2: the properties, calibration and testing of the numerical model.

 <u>Source:</u>; <u>Proceedings of the Institution of Civil Engineers, Part 2, Research and Theory, 91 [December], 739-753.; 1991.</u>
- CHADWICK, A. J. An unsteady flow bore model for sediment transport in broken waves. Part 1: the development of the numerical model. Source: 3
 Proceedings of the Institution of Civil Engineers, Part 2, Research and Theory, 91 [December], 719-737.; 1991.
- CHADWICK, A. J. Field measurements and numerical model verification of coastal shingle transport. <u>Source:</u>; pp.381-402 in, <u>Advances in water modelling and measurement</u>, [ed.M.H.Palmer] . <u>Cranfield</u>, <u>Bedford:</u> <u>BHRA [Information Services]</u> . 402pp.; 1989.
- Chadwick, A. J., D. J. Pope, et al. Shoreline directional wave spectra. Part 2. Instrumentation and field measurements. <u>Source: Institution of Civil Engineers. Proceedings. Water, Maritime and Energy; VOL. 112, NO. 3, pp. 209-214; 1995</u>.
- Chadwick, A. J., D. J. Pope, et al. Shoreline directional wave spectra. Part 1. An investigation of spectral and directional analysis techniques. <u>Source:</u>
 <u>Institution of Civil Engineers. Proceedings. Water, Maritime and Energy; VOL. 112, NO. 3, pp. 198-208; 1995.</u>
- Challenor, P. G. and W. U. I. o. O. S. G. B. Institute of Oceanographic Sciences A new method for the analysis of extremes applicable to one years data.

 <u>Source: REP. INST. OCEANOGRAPHIC SCI., WORMLEY; no. 142, 25 pp; 1982</u>.
- CHAMLEY, H. E. Environnement des mers epicontinentales Environment of epicontinental seas. [Actes du Colloque, Lille, 20-22 mars 1990]. <u>Source:</u>; Oceanologica Acta, Special issue No.11, 336pp. & xvii.; 1991.
- Channon, R. D. and D. Hamilton Wave and tidal current sorting of shelf sediments southwest of England. <u>Source: Sedimentology; vol. 23, no. 1, pp. 17-42; 1976</u>.
- CHAPALAIN, G., H. SMAOUI, et al. Modelling of tidally-induced hydro-sedimentary processes in the coastal zone of the southern part of the Dover Strait. <u>Source:</u> ; Oceanologica Acta, 16 [5/6], 517-529.; 1993.
- Chapalain, G. and L. Thais (2000). "Tide, turbulence and suspended sediment modelling in the eastern English Channel." <u>Coastal Engineering</u> **41**(1-3): 295-316.
- Chapalain, G., L. Thais, et al. Modeling of a tidal bottom boundary layer with suspended sediment. <u>Source: Hydrobiologia; Kluwer Academic Publishers;</u> vol. 414, pp. 1-12; 1999.

- Chardy, P. and L. e. Cabioch Channel symposium: Fluxes and processes within a macrotidal sea.
- Symposium manche: Flux et processus a l'echelle d'une mer macrotidale. <u>Source:</u> <u>Oceanologica Acta; vol. 16, no. 5-6, pp. 435-712; 1993.</u>
- Chardy, P. and L. e. Cabioch Year-long measurements of flow through the Dover Strait by H.F. radar and acoustic Doppler current profilers (ACDP). Source:

 Oceanologica Acta; vol. 16, no. 5-6, pp. 457-468; 1993; (CHANNEL SYMPOSIUM: FLUXES AND PROCESSES WITHIN A MACROTIDAL SEA.#SYMPOSIUM MANCHE: FLUX ET PROCESSUS A L'ECHELLE).
- CHARDY, P. E. and L. E. CABIOCH Channel symposium: fluxes and processes within a macrotidal sea. [Papers presented at a symposium, IFREMER, 2-4 September 1992, Brest, France]. Source: ; Oceanologica Acta, 16 [5/6], 433-712. [Some contents in French, English abstracts]; 1993.
- CHEOK, J. V. S., J. H. SIMPSON, et al. Modelling of the seasonal cycle of thermal stratification in the N.W. European shelf seas. Source: ; p.206 in, UK

 Oceanography '96, University of Wales, Bangor, 2-6 September 1996.

 Programme and abstracts. Bangor: University of Wales, Bangor, Challenger Society for Marine Science, 299pp.
- CHESHER, T. J. and G. V. MILES The concept of a single representative wave for use in numerical models of long term sediment transport predictions. Source:; pp.371-380 in, Hydraulic and environmental modelling: coastal waters, Volume 1, [ed.R.A.Falconer, S.N.Chandler-Wilde & S.Q.Liu]. Vermont, USA: Ashgate Publishing Company. 539pp.; 1992, Ashgate [Aldershot].
- Clabaut, P. and D. Davoult (1989). "Interaction between Benthic Macrofaunas and Associated Sediments of a High-Energy Subtidal Zone Example of Baie De Wissant (Eastern English-Channel)." Comptes Rendus De L Academie Des Sciences Serie Ii 308(15): 1349-1356.
- CLARE, R. An introduction to the Severn Barrage Development Project: project promotion aspects. Source: ; pp.3-9 in, Developments in tidal energy.

 Proceedings of the third conference on tidal power organised by the Institution of Civil Engineers, London, 1989. London: Thomas Telford. 334pp.
- Clare, R. and I. o. C. E. (UK) The way forward. <u>Source:</u>; pp. 367-372; 1987; (TIDAL POWER: PROCEEDINGS OF THE SYMPOSIUM ORGANIZED BY THE INSTITUTION OF CIVIL ENGINEERS AND HELD IN LONDON, 30-31 OCTOBER 1986).
- Clare, R. and I. o. C. E. (UK) An introduction to the work of the Severn Tidal Power Group 1983-1985. Source: ; pp. 3-16; 1987; (TIDAL POWER: PROCEEDINGS OF THE SYMPOSIUM ORGANIZED BY THE INSTITUTION OF CIVIL ENGINEERS AND HELD IN LONDON, 30-31 OCTOBER 1986).
- Clarke, F. J. P. (1982). <u>Severn Barrage scheme from 1849 onwards</u>. Severn Barrage: proceedings of a symposium organised by the Institution of Civil Engineers, London, 8-9 October 1981, London, Thomas Telford.
- CLAYTON, K. M. Long-term sea-level change. <u>Source:</u>; pp.191-202 in, <u>Future climate change and radioactive waste disposal</u>, [ed.C.M.Goodess & <u>J.P.Palutikof</u>]. <u>Norwich: University of East Anglia, Climatic Research Unit.</u> <u>261pp.</u>; 1991.
- CLIFTON, R. J. The use of radionuclides [unsupported 210Pb, 7Be and 137Cs] in describing the mixing characteristics of estuarine sediments. Source: ; pp.255-264 in, Radionuclides in the study of marine processes, [ed.P.J.Kershaw & D.S.Woodhead] . London: Elsevier. 393pp.; 1991.

- Cloet, R. L. Comparison of two close line surveys of south Sandettie sandwave field. Source: Hydrographic Journal; (no.17), 19-30; 1980.
- Cloet, R. L. The effect of line spacing on survey accuracy in a sandwave area. Source: Hydrographic Journal; vol. 2, no. 4, pp. 5-11; 1976.
- Cloet, R. L. and R. V. B. Read Cleaning the data of a Start Bay sandwaves survey. Source: Hydrographic Journal; no. 22, pp. 23-28; 1981.
- COEFFE, Y., S. COURTIER, et al. Tidal sea mathematical modelling: current applications and future developments. <u>Source:</u>; <u>Coastal Engineering</u>, <u>11 [5/6]</u>, 479-511.; 1987.
- COEFFE, Y., S. DAL SECCO, et al. A finite element method for storm surge and tidal computation. Source: ; pp.1209-1224 in, Proceedings of 19th Coastal Engineering Conference, Houston, Texas, 3-7 September 1984, vol.2, [ed.B.L.Edge] . New York: American Society of Civil Engineers. 3282pp. [3 vols].
- COLLAR, P. G. and M. J. HOWARTH A comparison of three methods of measuring surface currents in the sea: radar, current meters and surface drifters. <u>Source:</u> ; <u>Department of Energy, Offshore Technology Report, OTH 87 272, 46pp.;</u> 1987.
- COLLAR, P. G., C. A. HUNTER, et al. Measurement of near-surface currents using a satellite telemetering buoy. <u>Source:</u>; <u>Journal of the Institution of Electronic and Radio Engineers</u>, 58 [6], 258-265.; 1988.
- Collins, M. Supply, distribution, and transport of suspended sediment in a macrotidal environment: Bristol Channel, U.K. Source: Canadian Journal of Fisheries and Aquatic Sciences; Incl. bibliogr.: 58 ref.; vol. 40, no. suppl.1, pp. 44-59; 1983; (PROCEEDINGS OF THE SYMPOSIUM ON THE DYNAMICS OF TURBID COASTAL ENVIRONMENTS).
- Collins, M. Sediment transport in the Bristol Channel: A review. <u>Source: Geologists'</u>
 <u>Association. Proceedings; vol. 98, no. 4, pp. 367-383; 1987; (GEOLOGY AND SEDIMENTS OF OFFSHORE WALES AND ADJACENT AREAS; Bassett, M.G. (ed.)).</u>
- Collins, M. B. and G. Ferentinos (1984). "Residual Circulation in the Bristol Channel, as Suggested by Woodhead Sea-Bed Drifter Recovery Patterns."

 Oceanologica Acta **7**(1): 33-42.
- Collins, M. B., X. Ke, et al. Tidally-induced flow structure over intertidal flats. <u>Source:</u> Estuarine, Coastal and Shelf Science; VOL. 46, NO. 2, pp. 233-250; 1998.
- Cooper, B. and R. Dun Swansea Bay coastline response study. <u>Source: ; SAMARA: CARDIGAN, DYFED (UK), pp. 489-495; 1995; (DIRECTIONS IN EUROPEAN COASTAL MANAGEMENT; Healy, M.G.; Doody, J.P. (eds.)).</u>
- Cooper, L. H. N. (1967). "The physical oceanography of the Celtic Sea." Oceanography and Marine Biology Annual Review **5**: 99-110.
- Cooper, N. J., J. M. Hooke, et al. Predicting coastal evolution using a sediment budget approach: a case study from southern England. <u>Source: Ocean & Coastal Management; vol. 44, no. 11-12, pp. 711-728; 2001.</u>
- Cooper, N. J., D. M. King, et al. Collaborative research studies at Elmer Beach, West Sussex, UK. Source: ; SAMARA PUBLISHING LTD.: CARDIGAN (UK), pp. 369-376; 1996; (PARTNERSHIP IN COASTAL ZONE MANAGEMENT; Taussik, J.; Mitchell, J. (eds.)).
- COOPER, V. A., D. JOHNSON, et al. Controlling and monitoring tidal water quality the way ahead. <u>Source:</u>; pp.149-160 in, <u>Advances in water modelling and measurement</u>, [ed.M.H.Palmer]. <u>Cranfield</u>, <u>Bedford:</u> <u>BHRA [Information</u>

- Services] . 402pp.; 1989.
- Copeland, G. J. M. An inverse method of kinematic flow modelling based on measured currents. <u>Source: Institution of Civil Engineers. Proceedings. Water, Maritime and Energy; vol. 106, no. 3, pp. 249-258; 1994.</u>
- Corry, D. and C. Brown (1998). "Temperature and heat flow in the Celtic Sea basins." Petroleum Geoscience **4**(4): 317-326.
- Cossa, D., J. Sanjuan, et al. Mercury transport in waters of the Strait of Dover. Source: Marine Pollution Bulletin; vol. 28, no. 6, pp. 385-388; 1994.
- Cotte-Krief, M., A. J. Thomas, et al. Trace metal (Cd, Cu, Ni and Pb) cycling in the upper water column near the shelf edge of the European continental margin (Celtic Sea). Source: Marine Chemistry; vol. 79, no. 1, pp. 1-26; 2002,; Elsevier Science B.V.
- COUPER, A. Physical conditions in the Celtic Sea. <u>Source: Offshore Oil; Issue 10/9; Page 14; Year 1975</u>.
- Crabb, J. A., J. S. Driver, et al. An intercomparison between six wave recorders at NMI Tower, Christchurch Bay. <u>Source: REP. INST. OCEANOGRAPHIC SCI.</u>, WORMLEY; no. 154, 74 pp; 1983.
- Cramp, A., M. Coulson, et al. (1991). "A Note on the Observed and Predicted Flow Patterns around Islands Flat Holm, the Bristol Channel." <u>International</u> Journal of Remote Sensing **12**(5): 1111-1118.
- Crisp, G. N. and I. o. O. S. G. Britain) An experimental comparison of a shipborne wave recorder and a waverider buoy conducted at the Channel lightvessel. Source: REP. INST. OCEANOGRAPHIC SCI., WORMLEY; no. 235, 181 pp; 1987.
- Culver, S. J. Differential two-way sediment transport in the Bristol Channel and Severn Estuary, U.K. <u>Source: Marine Geology; 34, M39-M43; 1980</u>.
- Cundy, A. B. and I. W. Croudace Sediment accretion and recent sea-level rise in the Solent, Southern England: Inferences from radiometric and geochemical studies. <u>Source: Estuarine, Coastal and Shelf Science; VOL. 43, NO. 4, pp. 449-467</u>: 1996.
- Dahlgaard, H. Radioactive tracers as a tool in coastal oceanography: An overview of the MAST-52 project. <u>Source: Journal of Marine Systems; VOL. 6, NO. 5-6, pp. 381-389; 1995.</u>
- Dahlgaard, H., J. Herrmann, et al. A tracer study of the transport of coastal water from the English Channel through the German Bight to the Kattegat. <u>Source:</u> <u>Journal of Marine Systems; VOL. 6, NO. 5-6, pp. 415-425; 1995</u>.
- DAHLGAARD, H., H. NIES, et al. Studies on the transport of coastal water from the English Channel to the Baltic Sea using radioactive tracers [MAST project]. [Abstract]. Source: ; p.365 in, Radionuclides in the study of marine processes, [ed.P.J.Kershaw & D.S.Woodhead] . London: Elsevier. 393pp.; 1991.
- Darbyshire, E. J. and J. R. West The turbidity maximum in the Tamar Estuary.

 <u>Source: Netherlands Journal of Aquatic Ecology; vol. 27, no. 2-4, pp. 121-133;</u>

 1993; (MARINE AND ESTUARINE GRADIENTS).
- DARBYSHIRE, E. J. and J. R. WEST Turbulence and shear induced mixing processes in estuaries. Source: ; pp.75-99 in, Dynamics and exchanges in estuaries and the coastal zone, [ed.D.Prandle]. Washington, D.C.: American Geophysical Union. 647pp. [Coastal and Estuarine Studies 40]; 1992.
- Darbyshire, E. J., J. R. West, et al. Spatial and temporal turbulence characteristics in the Tamar Estuary.
- MILIEUX ESTUARIENS ET LITTORAUX: INTERCOMPARAISONS SPATIALES ET

- TEMPORELLES. <u>Source:</u>; <u>Int. symp. ser., pp. 37-42; 1991; (ESTUARIES AND COASTS: SPATIAL AND TEMPORAL INTERCOMPARISONS; Elliott, M.;Ducrotoy, J.-P. (eds.)).</u>
- Davies, A. G. Field observations of the threshold of sediment motion by wave action. Source: Sedimentology; vol. 32, no. 5, pp. 685-704; 1985.
- Davies, A. G. and I. o. O. S. G. Britain) Field observations of wave-induced motion above the seabed and of the resulting sediment movement. <u>Source: REP. INST. OCEANOGRAPHIC SCI., WORMLEY; no. 179, 171 pp; 1984.</u>
- Davies, A. G., N. A. Frederiksen, et al. The movement of non-cohesive sediment by surface water waves. Part 2. Experimental study. <u>Source: Rep Inst Oceanogr Sci; Rep. Inst. Oceanogr. Sci., Wormley, (no.46), Publ.by: IOS, Wormley (UK).</u>, 82 p.; 1977.
- Davies, A. G. and R. H. Wilkinson The movement of non-cohesive sediment by surface water waves. Part 1. Literature survey. <u>Source:</u>; <u>Rep. Inst. Oceanogr. Sci.</u>, Wormley, (no.45), Publ.by: IOS, Wormley (UK)., 81 p.; 1977.
- Davies, A. M. A three-dimensional model of the Northwest European continental shelf, with application to the M sub(4) tide. <u>Source: Journal of Physical Oceanography; vol. 16, no. 5, pp. 797-813; 1986.</u>
- Davies, A. M. A three dimensional numerical model of semi-diurnal tides on the European continental shelf. Source: Elsevier Oceanography Series; Incl. bibliogr.: 21 ref.; NYvol. 45, pp. 573-590; 1987; (THREE DIMENSIONAL MODELS OF MARINE AND ESTUARINE DYNAMICS; Nihoul, J.C.J.; Jamart, B.M. (eds.)).
- Davies, A. M. On the importance of time varying eddy viscosity in generating higher tidal harmonics. Source: J G R: Journal of Geophysical Research: Oceans Journal of Geophysical Research; vol. 95, no. C11, pp. 20,287-312; 1990.
- Davies, A. M. On extracting tidal current profiles from vertically integrated two-dimensional hydrodynamic models. <u>Source: J G R: Journal of Geophysical Research: Oceans | Journal of Geophysical Research; vol. 95, no. C10, pp. 18317-342: 1990.</u>
- DAVIES, A. M. A numerical simulation of tidal currents on the United Kingdom continental shelf. <u>Source:</u>; <u>Department of Energy, Offshore Technology</u> Report, OTH 87 271, 62pp.; 1987.
- DAVIES, A. M. Numerical modelling of marine systems. <u>Source:</u>; pp.1-24 in, <u>Numerical modelling:</u> applications to marine systems, [ed.J.Noye] .; 1987 SE <u>Amsterdam: North-Holland. 295pp.</u>
- DAVIES, A. M. The numerical development of three dimensional shelf sea tidal models. Source: ; pp.1389-1394 in, Finite element analysis in fluids, [ed.T.J.Chung & G.R.Karr] . Huntsville: University of Alabama in Huntsville Press. 1599pp.; 1989.
- Davies, A. M. Application of a spectral model to the calculation of wind drift currents in an idealized stratified sea. <u>Source: Continental Shelf Research; vol. 5, no. 5, pp. 579-610; 1986.</u>
- Davies, A. M. and R. A. Flather Computing extreme meteorologically induced currents, with application to the Northwest European continental shelf. <u>Source: Continental Shelf Research; vol. 7, no. 7, pp. 643-683; 1987.</u>
- Davies, A. M. and J. E. Jones A three-dimensional wind driven circulation model of the Celtic and Irish Seas. Source: Continental Shelf Research; vol. 12, no. 1, pp. 159-188; 1992; (JONSMOD '90. PROCEEDINGS OF A WORKSHOP OF THE JOINT NUMERICAL SEA MODELLING GROUP ON MATHEMATICAL

- MODELS OF THE NORTH SEA AND SURROUNDING CONTINENTAL SHELF SEAS; Dyke, P.P.G.;Davies, A.M. (eds.)).
- Davies, A. M. and J. E. Jones A three dimensional model of the M sub(2), S sub(2), N sub(2), K sub(1) and O sub(1) tides in the Celtic and Irish seas. Source:

 Progress in Oceanography; VOL. 29, NO. 3, pp. 197-234; 1992.
- DAVIES, A. M. and J. E. JONES A three dimensional model of the M2, S2, N2, K1 and O1 tides in the Celtic and Irish Seas. <u>Source: Progress in Oceanography; Progress in Oceanography, 29 [3], 197-234.; 1992.</u>
- Davies, A. M. and J. E. Jones On improving the bed stress formulation in storm surge models. <u>Source: J G R: Journal of Geophysical Research: Oceans Journal of Geophysical Research; vol. 98, no. C4, pp. 7023-7038; 1993</u>.
- Davies, A. M. and J. E. Jones Application of a three-dimensional turbulence energy model to the determination of tidal currents on the Northwest European shelf.

 <u>Source: J G R: Journal of Geophysical Research: Oceans | Journal of Geophysical Research; vol. 95, no. C10, pp. 18143-162; 1990.</u>
- Davies, A. M. and J. E. Jones (1992). "A 3-Dimensional Wind-Driven Circulation Model of the Celtic and Irish Seas." <u>Continental Shelf Research</u> **12**(1): 159-188.
- Davies, A. M. and S. C. M. Kwong (2000). "Tidal energy fluxes and dissipation on the European continental shelf." <u>Journal of Geophysical Research-Oceans</u> **105**(C9): 21969-21989.
- Davies, A. M., S. C. M. Kwong, et al. On determining the role of wind wave turbulence and grid resolution upon computed storm driven currents. <u>Source:</u> <u>Continental Shelf Research; VOL. 20, NO. 14, pp. 1825-1888; 2000</u>.
- Davies, A. M. and J. Lawrence Modeling the effect of wave-current interaction on the three-dimensional wind-driven circulation of the eastern Irish Sea. <u>Source:</u> <u>Journal of Physical Oceanography; VOL. 25, NO. 1, pp. 29-45; 1995</u>.
- Davies, P., A. T. Williams, et al. Sediment supply from solid geology cliffs into the intertidal zone of the Severn Estuary/Inner Bristol Channel, UK.
- MILIEUX ESTUARIENS ET LITTORAUX: INTERCOMPARAISONS SPATIALES ET TEMPORELLES. <u>Source:</u>; <u>Int. symp. ser., pp. 17-24; 1991; (ESTUARIES AND COASTS: SPATIAL AND TEMPORAL INTERCOMPARISONS; Elliott, M.; Ducrotoy, J.-P. (eds.)</u>).
- Dawson, A. G., R. M. W. Musson, et al. Abnormal historic sea-surface fluctuations, SW England. Source: Marine Geology; VOL. 170, NO. 1-2; Elsevier, pp. 59-68; 2000.
- de Haas, H., T. C. E. van Weering, et al. Organic carbon in shelf seas: sinks or sources, processes and products. <u>Source: Continental Shelf Research; VOL.</u> 22, NO. 5, pp. 691-717; 2002.
- de Wilde, P. A. W. J., G. C. A. Duineveld, et al. Late-summer mass deposition of gelatinous phytodetritus along the slope of the N.W. European Continental Margin. <u>Source: Progress in Oceanography; VOL. 42, NO. 1-4, pp. 165-187;</u> 1998.
- DEACON, M. British oceanographers and the Challenger Society, 1903 to 1922. Source: ; Deutsche Hydrographische Zeitschrift, Erganzungsheft, B, No.22, 34-40.; 1990.
- Dearnaley, M. P., A. H. Brampton, et al. Physical impacts of mineral extraction.

 <u>Source:</u>; Irish Sea Forum. Seminar on mineral extraction from the Irish Sea,
 University of Liverpool, 7th October 1997. p.24-30. Irish Sea Forum.
- Deleersnijder, E., J.-M. Campin, et al. The concept of age in marine modelling I.

- Theory and preliminary model results. <u>Source: Journal of Marine Systems;</u> <u>VOL. 28, NO. 3-4, pp. 229-267; 2001</u>.
- Delhez, E. J. M. (1996). "Reconnaissance of the general circulation of the North-Western European Continental Shelf by means of a three-dimensional turbulent closure model." <u>Earth-Science Reviews</u> **41**(1-2): 3-29.
- Delhez, E. J. M. and E. Deleersnijder The concept of age in marine modelling II.

 Concentration distribution function in the English Channel and the North Sea.

 Source: Journal of Marine Systems; vol. 31, no. 4, pp. 279-297; 2002.
- Delhez, E. J. M. and E. J. M. Delhez Macroscale ecohydrodynamic modeling on the Northwest European Continental Shelf. <u>Source: Journal of Marine Systems;</u> 28. Int. <u>Liege Colloquium on Ocean Hydrodynamics, Liege (Belgium), 6-10 May 1996; VOL. 16, NO. 1-2; Elsevier Science B.V., P.O. Box 211, pp. 171-190.</u>
- Delo, E. A. and T. N. Burt Dispersion of sidecast dredged spoil -- a mathematical prediction and field study. <u>Source: The Dock & Harbour Authority; vol. 66, no. 778, pp. 285-290; 1986</u>.
- Derbyshire, E., R. G. Cooper, et al. Recent movements on the cliff at St Mary's Bay, Brixham, Devon. Source: The Geographical Journal | The Geographical Journal; 145(1), 86-96; 1979.
- Devine, M. F., M. G. Norton, et al. Estimating particulate dispersiveness and accumulation at nearshore ocean dumpsites. <u>Source: Marine Pollution Bulletin; vol. 17, no. 10, pp. 447-452; 1986.</u>
- Didden, N. Performance evaluation of a shipboard 115-kHz acoustic Doppler current profiler. Source: Continental Shelf Research; vol. 7, no. 10, pp. 1231-1243; 1987.
- Dimitropoulos, K. and J. A. Donato The gravity anomaly of the St. George's Channel Basin, southern Irish Sea -- a possible explanation in terms of salt migration. Source: Geological Society. Journal; vol. 140, no. 2, pp. 239-244; 1983.
- Dixon, M. J. and J. A. Tawn Trends in UK extreme sea-levels: A spatial approach. Source: Geophysical Journal International; vol. 111, no. 3, pp. 607-616; 1992.
- DJENIDI, S., J. C. J. NIHOUL, et al. Modele mathematique du transport des radionuclides sur le plateau continental nord-europeen. <u>Source:</u>; pp.373-383 in, Radionuclides: a tool for oceanography, [ed.J.C.Guary, P.Guegueniat and R.J.Pentreath]. London: Elsevier Applied Science. 461pp.; 1988.
- DRAPER, L. Wave climate atlas of the British Isles. <u>Source:</u>; <u>Offshore Technology</u> <u>Report OTH 89 303, 11pp. & plates.</u>; <u>1991</u>.
- Draper, L. (1980). Wave Climatology of the UK Continental Shelf. <u>The North-West European shelf seas: the sea bed and the sea in motion II. Physical and chemical oceanography, and physical resouces.</u> F. T. Banner, M. B. Collins and K. S. Massie. Amsterdam, Elsevier.
- Draper, L. and T. M. Bownass Wave devastation behind Chesil beach. <u>Source:</u> Weather; vol. 38, no. 11, pp. 346-351; 1983.
- Druon, J. N., G. Langlois, et al. Simulating vertical mixing in a shelf-break region: addition of a shear instability model, accounting for the overall effect of internal tides, on top of a one-dimensional turbulence closure mixed layer model. Source: Continental Shelf Research; VOL. 21, NO. 4, pp. 423-454; 2001.
- Duffett, G. L., G. B. Ward, et al. Power generation studies of a barrage on the Severn. Source: ; pp. 101-114; 1987; (TIDAL POWER: PROCEEDINGS OF THE SYMPOSIUM ORGANIZED BY THE INSTITUTION OF CIVIL

ENGINEERS AND HELD IN LONDON, 30-31 OCTOBER 1986).

- Dupont, J. P., M. B. Collins, et al. Annual variations in suspended particulate matter within the Dover Strait. Source: Oceanologica Acta; vol. 16, no. 5-6, pp. 507-516; 1993; (CHANNEL SYMPOSIUM: FLUXES AND PROCESSES WITHIN A MACROTIDAL SEA.#SYMPOSIUM MANCHE: FLUX ET PROCESSUS A L'ECHELLE; Chardy, P.;Cabioch, L. (eds.)).
- DUPONT, J. P., M. B. COLLINS, et al. Annual variation of suspended particulate matter in the Strait of Dover. Source: ; p.24 in, Symposium Manche/Channel Symposium, 2-4 Septembre, 1992, IFREMER Centre de Brest, France, organised by IFREMER and INSU. Abstracts. Plouzane, France: IFREMER. 64pp.
- Dupont, J. P., R. Lafite, et al. (Comparison of the dynamics of suspended matter in the coastal waters of the eastern English Channel and the southern part of the North Sea.)
- Comparaison de la dynamique du materiel en suspension dans les eaux cotieres de la Manche Orientale et de la Baie Meridionale de la Mer du Nord. Source: ;

 Int. symp. ser., pp. 57-62; 1991; (ESTUARIES AND COASTS: SPATIAL AND TEMPORAL INTERCOMPARISONS [MILIEUX ESTUARIENS ET LITTORAUX: INTERCOMPARAISONS SPATIALES ET TEMPORELLES.];

 Elliott, M.;Ducrotoy, J.-P. (eds.)).
- DUPONT, J.-P., R. LAFITE, et al. La dynamique des masses d'eaux et des matieres en suspension en Manche orientale. [Water masses and suspended matter dynamics in the eastern Channel.]. <u>Source:</u>; <u>Oceanologica Acta, Special issue No.11, 177-186. [In French, English abstract]</u>; 1991.
- Dyer, K. R. Velocity profiles over a rippled bed and the threshold of movement of sand. <u>Source: Estuarine and Coastal Marine Science</u>; 10(2), 181-199; 1980.
- DYER, K. R. Estuaries: the sensitive fringe of the ocean. <u>Source:</u>; <u>Ocean Challenge</u>, 1 [Summer], 24-30.; 1990.
- Dyer, K. R. Sedimentation and sediment transport. <u>Source:</u>; <u>Nat. Environ. Res. Counc. Publs.</u>, <u>Ser. C, (no. 22).</u>, <u>In: The Solent estuarine system. An assessment of present knowledge.</u>, <u>p. 20-24.</u>, <u>Natural Environment Research Council, Swindon (UK).</u>, <u>Publ. by: Nat. Environ. Res. Counc.</u>; <u>Swindon (UK).</u>; <u>1980</u>.
- Dyer, K. R. Mixing caused by lateral internal seiching within a partially mixed estuary. Source: Estuarine, Coastal and Shelf Science; vol. 15, no. 4, pp. 443-458; 1982.
- DYER, K. R. Fine sediment particle transport in estuaries. <u>Source:</u>; pp.295-310 in, <u>Physical processes in estuaries, [ed.J.Dronkers & W.Van Leussen]</u>. <u>Berlin:</u> <u>Springer Verlag. 560pp.</u>; 1988.
- Dyke, P. P. G. Tidal streams in shallow water. <u>Source: Elsevier Oceanography Series; Incl. bibliogr.: 21 ref.; NYvol. 45, pp. 441-453; 1987; (THREE DIMENSIONAL MODELS OF MARINE AND ESTUARINE DYNAMICS; Nihoul, J.C.J.; Jamart, B.M. (eds.)).</u>
- DYRYNDA, P. E. J. Hydrodynamic gradients and bryozoan distributions within an estuarine basin [Poole Harbour, UK]. <u>Source:</u>; pp.57-63 in, <u>Biology and palaeobiology of bryozoans</u>, [ed.P.J.Hayward, J.S.Ryland & P.D.Taylor]. <u>Fredensborg: Olsen & Olsen. 240pp.</u>; 1994.
- EBER, L. E. CHARACTERISTICS OF SEA-SURFACE TEMPERATURE
 ANOMALIES. <u>Source: U.S. NATIONAL OCEANIC AND ATMOSPHERIC</u>
 ADMINISTRATION. NATIONAL MARINE FISHEIRES SERVICE. FISHERY

- <u>BULLETIN</u> | Fish. Bull. Us Dep. Comm; 69(2): 345-355, APRIL 1971., See 71-4B -01599 IN ABSTRACT JOURNAL.
- [Editor], N. S. T. F. and I. C. F. T. E. O. T. S. [Editor] North Sea quality status report 1993. Source: ; London: Oslo and Paris Commissions. 132pp.; 1993.
- Elliott, A. and Z. Li Thermocline depths and water temperatures at selected sites in the N.W. European shelf seas. <u>Source: Marine Pollution Bulletin; vol. 22, no. 6, pp. 282-286; 1991.</u>
- Elliott, A. J. and T. Clarke Seasonal stratification in the northwest European shelf seas. Source: Continental Shelf Research; vol. 11, no. 5, pp. 467-492; 1991.
- Elliott, A. J., T. Clarke, et al. Monthly distributions of surface and bottom temperatures in the northwest European shelf seas. <u>Source: Continental Shelf Research; vol. 11, no. 5, pp. 453-466; 1991.</u>
- Elliott, A. J., A. C. Dale, et al. Modelling the movement of pollutants in the UK shelf seas. <u>Source: Marine Pollution Bulletin; vol. 24, no. 12, pp. 614-619; 1992.</u>
- ELLIOTT, A. J. and Z. LI A mixed-layer model for predicting the acoustic structure of shallow seas. Source: ; pp.485-500 in, Ocean variability and acoustic propagation, [ed.J.Potter & A.Warn-Varnas] . Dordrecht: Kluwer Academic. 608pp.; 1991.
- EMU Suspended Sediment Concentration Study Sandown Bay IOW.
- EMU (1999). Suspended Sediment Concentration Study Sandown Bay Isle of Wight.
- EMU (1999). Motney Hill Outfall Extension Field Survey 2 Interim Report.
- EMU (1999). Motney Hill Outfall Extension Field Survey 3 Interim Report.
- EMU (1999). Motney Hill Outfall Extension Field Survey 4 Interim Report.
- EMU (1999). Motney Hill Outfall Extension Field Survey 5 Interim Report.
- EMU (1999). Sandown ADCP Suspended Sediment Study.
- EMU (1999). ADCP Fixed Deployment Sandown Bay IOW.
- EMU (2000). Sandown Transect Study Sandown Bay Isle of Wight.
- EMU (2000). Ashlett Creek Geophysical and Geotechnical Survey.
- EMU (2000). Motney Hill Outfall Extension Field Survey 1.
- EMU (2000). Sandown ADCP Suspended Sediment Study Sandown Bay IOW.
- EMU (2001). Sandown Seabed Construction Impacts Study Sediment Report.
- ENERGY, D. O. Severn Barrage development project. <u>Source:</u>; <u>Department of Energy Information Bulletin</u>, Issue 1-, 1987-; 1987.
- ENERGY., D. O. The Severn Barrage Project: general report. <u>Source:</u>; <u>London: Her Majesty's Stationery Office.</u> 100pp. [Department of Energy, Energy Paper No.57].; 1989.
- ENERGY., D. O. Metocean parameters parameters other than waves. Supporting document to 'Offshore installations: guidance on design, construction and certification environmental considerations'. <u>Source:</u>; <u>Department of Energy, Offshore Technology Report OTH 89 299, 151pp.; 1990</u>.
- ENERGY., D. O. Metocean parameters wave parameters. Supporting document to 'Offshore installations: guidance on design, construction and certification environmental considerations'. <u>Source:</u>; <u>Department of Energy, Offshore</u> Technology Report OTH 89 300, 116pp.; 1990.
- ENGINEERS., I. O. C. Tidal power. Proceedings of the symposium organised by the Institution of Civil Engineers and held in London, 30-31 October 1986. <u>Source:</u> ; London: Thomas Telford. 379pp.; 1987.
- ENGINEERS., I. O. C. Developments in tidal energy. Proceedings of the third conference on tidal power organised by the Institution of Civil Engineers, London, 28-29 November 1989. <u>Source:</u>; <u>London: Thomas Telford. 334pp.</u>;

1990.

- ENGINEERS., I. O. C. A statistical survey of storm damage to coastal defences, Winter 1989-90. Prepared by the Maritime Engineering Board, Coastal Engineering Research Advisory Committee. Source: ; London: Institution of Civil Engineers. 7pp. & figs.; 1990.
- ENVIRONMENT., D. O. T. Listing of DoE WRM research contract reports. <u>Source:</u>; <u>London: Department of the Environment. [1pp.] [Unpublished manuscript]</u>; 1992.
- Evans, J. J. (1982). "Tides in the Bristol Channel." <u>Geophysical Journal of the Royal Astronomical Society</u> **69**(1): 296-296.
- Evans, J. J., D. T. Pugh, et al. An analysis of a year of sea-level data at Flat Holm, Severn Estuary. Source: REP. INST. OCEANOGRAPHIC SCI., WORMLEY | Rep Inst Oceanogr Sci; REP. INST. OCEANOGR. SCI., WORMLEY, NO. 129, 19 pp; IOS, WORMLEY (UK); 1981.
- EVERITT, D. R. and A. G. DAVIES The wave-current bottom boundary layer: a comparison of model and field observations. Source: ; In, UK Oceanography 90. Challenger Society conference held Polytechnic South West, Plymouth, 10-14 September, 1990. Programme and abstracts of papers. Plymouth: Polytechnic South West.
- EZRATY, R. and J. F. RACAPE Directional and omnidirectional sea state information obtained from instrumental buoys. <u>Source:</u>; pp.315-321 in, MDS'86 Marine <u>Data Systems International Symposium:</u> proceedings. Washington, DC: <u>Marine Technology Society.</u>; 1986.
- FALCONER, R. A. Water quality simulation study of a natural harbour. <u>Source:</u> <u>Journal of Waterway, Port, Coastal & Ocean Engineering, 112 [1], 15-34.;</u> 1986.
- FALCONER, R. A. and Y. CHEN An improved representation of flooding and drying and wind stress effects in a two-dimensional tidal numerical model. <u>Source:</u>; <u>Proceedings of the Institution of Civil Engineers, Part 2, Research and Theory, 91 [December]</u>, 659-678.; 1991.
- FALCONER, R. A. and P. H. OWENS Numerical simulation of flooding and drying in a depth-averaged tidal flow model. <u>Source: Institution of Civil Engineers.</u>

 <u>Proceedings. Part 2: Research and Theory; Proceedings of the Institution of Civil Engineers</u>, Part 2, 83 [March], 161-180.; 1987.
- FARNHAM, W. F. and G. M. BISHOP Survey of the Fal Estuary, Cornwall. <u>Source:</u> ; <u>Progress in Underwater Science</u>, 10, 53-63.; 1985.
- Fennessy, M. J., K. R. Dyer, et al. INSSEV: An instrument to measure the size and settling velocity of flocs in situ. <u>Source: Marine Geology; vol. 117, no. 1-4, pp. 107-117; 1994.</u>
- FEVRE, J. L. and S. FRONTIER Influence of temporal characteristics of physical phenomena on plankton dynamics, as shown by North-West European marine ecosystems. Source: ; pp.245-272 in, Toward a theory on biological-physical interactions in the World Ocean, [ed.B.J.Rothschild]. Dordrecht: Kluwer. 650pp.; 1988.
- FITZPATRICK, F. The use of Airborne Thematic Mapper data in the correlation of surface waters and sedimentary environments: Plymouth Sound. <u>Source:</u>; pp.235-248 in, <u>Proceedings of the NERC symposium on airborne remote sensing, Keyworth, Nottingham, 1990, [ed.S.J.White]</u>. <u>Swindon: Natural Environment Research Council.</u> 342pp.
- FLATHER, R. A. Storms of winter 1989/90 the storm surges and sea levels.

- <u>Source:</u>; Paper presented at MAFF Conference of River and Coastal Engineers, Loughborough, July 1990. 9pp. & figs. [Unpublished manuscript].
- FLATHER, R. A., R. PROCTOR, et al. Oceanographic forecast models. <u>Source:</u>; pp.15-30 in, Computer modelling in the environmental sciences, [ed. <u>D.G.Farmer & M.J.Rycroft]</u>. Oxford: Clarendon Press. 379pp.; 1991.
- FLATHER, R. A., J. M. VASSIE, et al. Sea levels. <u>Source:</u>; pp.23-43 in, <u>Metocean parameters parameters other than waves. Supporting document to 'Offshore installations: guidance on design, construction and certification environmental considerations'. <u>Section 2.7 On mean water depth prepared by Marine Technology Support Unit, Harwell. Department off Energy, Offshore Technology Report OTH 89 299, 151pp.; 1990.</u></u>
- FLATT, D., G. GRIFFITHS, et al. Measurement of current profiles. <u>Source:</u>; pp.157-166 in, Advances in underwater technology, ocean science and offshore engineering. Vol.16. Oceanology '88. <u>London: Graham & Trotman for the Society for Underwater Technology.</u> 304pp.; 1988.
- Fletcher, B. N. The geology of the area of the proposed Severn Barrage. <u>Source:</u>; pp. 185-191; 1980; (AN ENVIRONMENTAL APPRAISAL OF TIDAL POWER STATIONS: WITH PARTICULAR REFERENCE TO THE SEVERN BARRAGE; Shaw, T.L. (ed.)).
- Folami, S., E. A. Hailwood, et al. Evidence for late Cretaceous and early Cenozoic oceanographic events in the NE Atlantic from magnetometric studies of IPOD sediment cores. <u>Source: Eos; Abstract only.;</u> . <u>American Geophysical Union.vol.</u> 63, no. 51, p. 1278; 1982.
- Fong, S. W. and N. S. Heaps Note on quarter-wave tidal resonance in the Bristol Channel. <u>Source:</u>; <u>Rep. Inst. Oceanogr. Sci., Wormley, (no.63)</u>.
- Fornerino, M. and G. Chabert d'Hieres (Study of the M sub(2) tidal current in the English Channel, using the physical rotating model of Grenoble.)
- Etude des courants de la maree M sub(2) dans la Manche a l'aide du modele reduit de Grenoble. Source: Annales Hydrographiques; vol. 10, no. 757, pp. 13-31; 1982.
- Fornerino, M. and C. Le Provost A model for prediction of the tidal currents in the English Channel. <u>Source: International Hydrographic Review; vol. 62, no. 2, pp. 143-166; 1985.</u>
- Fortnum, B. C. H. and H. M. Tann Waves at Seven Stones Light Vessel (50 degree 04'N, 06 degree 04'W): January 1968 to June 1974. Source: Inst. Oceanogr. Sci. Rep; (no.39), Publ.by: Inst. of Oceanogr. Sci., Wormley (UK)., 51 p. Unpublished manuscript.; 1977.
- Foster, I. D. L. High energy coastal sedimentary deposits; an evaluation of depositional processes in southwest England. <u>Source: Earth Surface Processes and Landforms; vol. 16, no. 4, pp. 341-356; 1991.</u>
- Fraizier, A., P. Guegueniat, et al. Time-dependent impact of seaward radioactive discharges on waters of one coastal station of the English Channel.
- Aspects temporels de l'impact de rejets radioactifs, effectues en mer, sur les eaux d'une station littorale de la Manche. <u>Source: Oceanologica Acta; vol. 15, no. 1, pp. 75-85; 1992</u>.
- FREEMAN, P. Power from the sea. <u>Source:</u>; <u>Electronics Today International</u>, <u>19 [8]</u>, <u>32-35.</u>; <u>1990</u>.
- FREROT, O. Description of a forecast model for 'overcoasts' [surges] in the English Channel and North Sea. <u>Source:</u>; <u>Revue Technique Service de Phares Balises</u>, No. 77, 33-71. [In French]; 1988.

- Galloway, J. S. Field investigation of suspended-sediment clouds under plunging breakers. <u>Source: Estuarine, Coastal and Shelf Science; vol. 27, no. 2, pp. 119-130</u>: 1988.
- Gao, S. and M. Collins Net sand transport direction in a tidal inlet, using foraminiferal tests as natural tracers. <u>Source: Estuarine, Coastal and Shelf Science; VOL.</u> 40, NO. 6, pp. 681-697; 1995.
- Gao, S. and M. Collins Sinking depths of sand surface over an intertidal area within a tidal inlet channel. <u>Source: Journal of Coastal Research; International Geological Correlation Programme (IGCP) Project 367, Dumblane (Scotland), 13-20 Sep 1994; VOL. 12, NO. 4, pp. 1000-1004.</u>
- Gao, S. and M. B. Collins Analysis of grain size trends, for defining sediment transport pathways in marine environments. <u>Source: Journal of Coastal</u> Research; vol. 10, no. 1, pp. 70-78; 1994.
- Gao, S. and M. B. Collins Changes in sediment transport rates caused by wave action and tidal flow time-asymmetry. <u>Source: Journal of Coastal Research;</u> VOL. 13, NO. 1, pp. 198-201; 1997.
- GAO, S. and M. B. COLLINS Stability of natural systems as a criterion in coastal management. Source: ; pp.542-550 in, BORDOMER 95 Coastal change.

 Volume II. [Proceedings of International Conference organized by BORDOMER and COI/IOC UNESCO, 6-10 Feb 1995, Bordeaux, France].

 Bordeaux: BORDOMER. Various pagination.
- Gao, S., A. F. Velegrakis, et al. Observation of a shallow water internal oscillation event. <u>Source: Chinese Journal of Oceanology and Limnology; VOL. 20, NO. 1, pp. 86-90; 2002.</u>
- Garcia, C. A. E. and I. S. Robinson Sea surface velocities in shallow seas extracted from sequential Coastal Zone Color Scanner satellite data. <u>Source: J G R:</u>
 <u>Journal of Geophysical Research: Oceans; vol. 94, no. C9, pp. 12681-691;</u>
 1989.
- Garcia-Soto, C., E. Fernandez, et al. Evolution and structure of a shelf coccolithophore bloom in the western English Channel. <u>Source: Journal of Plankton Research; VOL. 17, NO. 11, pp. 2011-2036; 1995</u>.
- Garcia-Soto, C. and R. D. Pingree Late autumn distribution and seasonality of chlorophyll-a at the shelf-break/slope region of the Armorican and Celtic Shelf. Source: Marine Biological Association of the United Kingdom. Journal; VOL. 78, NO. 1, pp. 17-33; 1998.
- Garreau, P. Hydrodynamic characteristics of the English Channel.
- Caracteristiques hydrodynamiques de la Manche. <u>Source: Oceanis; Institut</u> <u>Oceanographique: Paris (France); es.vol. 23, no. 1, pp. 65-87; 1997.</u>
- Gekeler, J. [Data assimilation in a tide model of a marginal sea applied to the Irish and the Celtic Sea.]
- Datenassimilation in ein Randmeergezeitenmodell mit Anwendung in der Irischen und Keltischen See. Source: BERICHTE AUS DEM ZENTRUM FUER

 MEERES-UND KLIMAFORSCHUNG, REIHE B: OZEANOGRAPHIE;

 Bibliogr.: 85 ref.; IMAFORSCH. UNIV. HAMB. (B OZEANOGR.)no. 12, 155 pp.; 1994.
- Gekeler, J. Assimilating data into a tidal model of the Irish and Celtic seas. <u>Source:</u> Continental Shelf Research; VOL. 15, NO. 11-12, pp. 1381-1408; 1995.
- George, K. Correcting co-tidal charts produced by numerical models. <u>Source: Tellus. Series A: Dynamic Meteorology and Oceanography; 6. Biennal JONSMOD Workshop, Copenhagen (Denmark), Aug 1992; VOL. 46A, NO. 2, pp. 222-</u>

227.

- George, K. J. and J. Buxton Amphidromic movement and tidal distortion in the English Channel. Source: Hydrographic Journal; no. 29, pp. 41-46; 1983.
- GEORGE, K. J. and E. M. EVANS Using tidal stream data to tune a fine-mesh tidal numerical model. <u>Source:</u>; pp.221-233 in, <u>Tidal hydrodynamics</u>, [ed.B.B.Parker]. New York: John Wiley & Sons. 883pp.; 1991.
- GEORGE, K. J. and E. M. EVANS Semi-diurnal and quarter-diurnal tidal streams. Source: ; Hydrographic Journal, No.38, 13-27.; 1985.
- George, K. J. and D. K. Thomas The Morning Cloud storm surge in the English Channel. <u>Source: Weather; 33(6), 227-235; 1978</u>.
- George, K. J. and D. K. Thomas Two notable storm surges of the South coast of England. Source: Hydrographic Journal; vol. 2, no. 4, pp. 13-16; 1976.
- Geotechnics, R. (1992). Ventnor Wastewater Disposal Scheme Hydrographic and Geophysical Survey.
- Gerkema, T. A unified model for the generation and fission of internal tides in a rotating ocean. Source: Journal of Marine Research; VOL. 54, NO. 3, pp. 421-450; 1996.
- Gilfillan, A. W., G. C. Mackie, et al. Steel caissons for tidal barrages. <u>Source: ; pp. 307-330; 1987; (TIDAL POWER: PROCEEDINGS OF THE SYMPOSIUM ORGANIZED BY THE INSTITUTION OF CIVIL ENGINEERS AND HELD IN LONDON, 30-31 OCTOBER 1986)</u>.
- GLEN, N. C. The tidal survey of the British Isles. <u>Source:</u>; <u>International Hydrographic Review</u>, 63 [1], 153-159.; 1986.
- GLORIOSO, P. and R. FLATHER Coupled wave-hydrodynamics model applied to the Bristol Channel [abstract: OA2: Open session on coastal/shelf sea dynamics. EGS 22nd General Assembly, Vienna, 1997]. Source: Ann Geophys Part 2 Hydrol Oceans Atmos NonlinearGeophys; Issue 15supp-2; Page C377; Year 1997.
- GOLDWAG, E. and R. POTTS Energy production. <u>Source:</u>; pp.75-91 in, <u>Developments in tidal energy. Proceedings of the third conference on tidal power organised by the Institution of Civil Engineers, London, 1989. <u>London: Thomas Telford. 334pp.</u></u>
- Gordon, D. C., Jr. Introduction to the Symposium on the Dynamics of Turbid Coastal Environments. Source: Canadian Journal of Fisheries and Aquatic Sciences; vol. 40, no. suppl.1, pp. 3-6; 1983; (PROCEEDINGS OF THE SYMPOSIUM ON THE DYNAMICS OF TURBID COASTAL ENVIRONMENTS; Gordon, D.C.,Jr.;Hourston, A.S. (eds.)).
- GORNITZ, V. and A. SOLOW Observations of long-term tide-gauge records for indications of accelerated sea-level rise. Source: ; pp.347-367 in,

 Greenhouse-gas-induced climatic change: a critical appraisal of simulations and observations, [ed.M.E.Schlesinger]. Amsterdam: Elsevier. 615pp.; 1991

 SE [Developments in Atmospheric Science, 19].
- GOSSE, P. and M. KHALANSKI La modelisation appliquee a l'evaluation d'impact hydrobiologique. <u>Source:</u>; <u>Revue Generale Nucleaire</u>, <u>No.1</u>, <u>46-51</u>.; <u>1987</u>.
- Graham, D. I., P. W. James, et al. Measurement and prediction of surface shear stress in annular flume. <u>Source: Journal of Hydraulic Engineering; vol. 118, no. 9, pp. 1270-1286; 1992</u>.
- GRAY, W. G. A finite element study of tidal flow data for the North Sea and English Channel. <u>Source: Advances in Water Resources; Advances in Water Resources, 12 [3]</u>, 143-154.; 1989.

- Gray, W. G., J. Drolet, et al. A simulation of tidal flow in the southern part of the North Sea and the English Channel. <u>Source: Advances in Water Resources; vol. 10, no. 3, pp. 131-137; 1987</u>.
- Great Britain, I. o. O. S. R. R. S. Challenger cruise 79/5, 10 April-23 April 1979. physical and biological sampling on the Nymphe Bank, Celtic Sea and in the vicinity of the Goban Spur using a batfish and continuous water sampling.

 Source: ; Wormley, Eng., Institute of Oceanographic Sciences, 1979.; 19, [6] p., ill., 30 cm.; Cruise report Institute of Oceanographic Sciences no. 81; Physical and biological sampling on the Nymphe Bank, Celtic Sea and in the vicinity of the Goban Spur.
- GREEN, G. and B. FLETCHER The geology of the Severn barrage area. <u>Source:</u> ; 8 Pages Year 1976, NERC for Institute of Geological Sciences [London].
- GRIFFITHS, C. R. Extreme residual current speeds upon the UK continental shelf.

 <u>Source:</u>; Health and Safety Executive Offshore Technology Report, OTH 94

 437, 46pp.; 1996.
- GRIFFITHS, G. Estimates of eddy diffusion in the upper ocean based on the backscatter strength measurements of an Acoustic Doppler Current Profiler.

 <u>Source:</u>; pp.259-270 in, Advances in water modelling and measurement,

 [ed.M.H.Palmer]. Cranfield, Bedford: BHRA [Information Services]. 402pp.;
 1989.
- GROCHOWSKI, N., M. B. COLLINS, et al. Sediment transport paths in the eastern Channel. Source: ; p.27 in, Symposium Manche/Channel Symposium, 2-4
 Septembre, 1992, IFREMER Centre de Brest, France, organised by
 IFREMER and INSU. Abstracts. Plouzane, France: IFREMER. 64pp.
- Grochowski, N. T. L. and M. B. Collins Wave activity on the sea-bed of the English Channel. <u>Source: Marine Biological Association of the United Kingdom.</u>
 <u>Journal; vol. 74, no. 3, pp. 739-742; 1994.</u>
- Grochowski, N. T. L. and M. B. Collins (1994). "Wave Activity on the Sea-Bed of the English-Channel." <u>Journal of the Marine Biological Association of the United Kingdom</u> **74**(3): 739-742.
- GROCHOWSKI, N. T. L., M. B. COLLINS, et al. Sediment transport predictions for the English Channel, using numerical models. <u>Source: Geological Society.</u>
 Journal; Journal of the Geological Society, 150 [4], 683-695.; 1993.
- Grochowski, N. T. L., M. B. Collins, et al. Sediment transport pathways in the eastern English Channel. <u>Source: Oceanologica Acta; vol. 16, no. 5-6, pp. 531-537; 1993; (CHANNEL SYMPOSIUM: FLUXES AND PROCESSES WITHIN A MACROTIDAL SEA.#SYMPOSIUM MANCHE: FLUX ET PROCESSUS A L'ECHELLE; Chardy, P.;Cabioch, L. (eds.)).</u>
- GROUP, S. T. P. Description of studies to be undertaken during 1987/8.

 Consultation Document No.1. <u>Source:</u>; <u>Sidcup, Kent: Severn Tidal Power Group. 37pp. & appendices.</u>; <u>1987</u>.
- GROUP., S. T. P. Tidal power from the Severn. 3 vols Vol. 1. Report. 97pp. Vol. 2. Engineering and economic studies: English Stones scheme. Various pagination. Vol. 3. Engineering and economic studies: Cardiff Weston scheme. Various pagination. Source: ; London: Severn Tidal Power Group.; 1986.
- Guegueniat, P., P. Bailly du Bois, et al. Spatio-temporal evolution of super(125)Sb in the Dover strait and north sea waters (1987-1991). Determination of the transit lasting from the middle channel.
- Evolution spatio-temporelle du super(125)Sb dans les eaux du Pas-de-Calais et de

- la mer du Nord (1987-1991); determination des durees du transit a partir du centre de la Manche. Source: JOURNAL DE RECHERCHE

 OCEANOGRAPHIQUE; Union des Ocenographes de France: Paris (France); vol. 20, no. 3-4, p. 150; 1995; ((Proceedings of the 20th symposium of the Union des Ocenographes de France, paris, 24-25 november 1994: Spatial and temporal scales of the ocean. Methods and problems). Actes du 20eme colloque de l'Union des Oceanographes de France, Paris, 24-25 novembre 1994. Echelles spatiales et temporelles dans l'Ocean. Methodes et problemes; Dauvin, J.C. (ed.)).
- Guegueniat, P., P. Bailly du Bois, et al. FLUXMANCHE radiotracers measurements:
 A contribution to the dynamics of the English Channel and North Sea. <u>Source:</u>
 <u>Journal of Marine Systems; VOL. 6, NO. 5-6, pp. 483-494; 1995.</u>
- Guegueniat, P., P. B. Du Bois, et al. Spatial and temporal distribution (1987-91) of super(125)Sb used to trace pathways and transit times of waters entering the North Sea from the English Channel. <u>Source: Estuarine, Coastal and Shelf Science; VOL. 39, NO. 1, pp. 59-74; 1994.</u>
- GUILLAM, Y. Realisation de l'atlas de courants de maree du Pas de Calais. <u>Source:</u> ; <u>Service Hydrographique et Oceanographique de la Marine, Section Oceanographique, EPSHOM, Rapport No.330, EPSHOM/E/OC/NP, 12pp. & appendices.</u>; 1989.
- GUILLAUME, A. Statistical tests for the comparison of surface gravity wave spectra with application to model validation. <u>Source:</u>; <u>Journal of Atmospheric and Oceanic Technology</u>, 7 [4], 551-567.; 1990.
- Hadley, M. L. (1964). "Wave-induced bottom currents in the Celtic Sea." Marine Geology **2**(1-2): 164-167.
- HAINBUCHER, D., J. O. BACKHAUS, et al. Atlas of climatological and actual seasonal circulation patterns in the North Sea and adjacent shelf regions: 1969-1981. Source: ; Institut fur Meereskunde der Universitat Hamburg, Technical Report No.1-86, 201pp. [Unpublished manuscript] ; 1986.
- HAMILTON, D., J. SOMMERVILLE, et al. Sediment movement in the Celtic Sea CONFERENCE NUMBER #77-0430 DATES: 26 SEPTEMBER TO 26 SEPTEMBER 1977. Source: Geological Society. Journal; CONFERENCE ABSTRACT; Issue 135/4; Page 468; Year 1978.
- Hamilton, J. The quarter-diurnal tide in the English Channel. <u>Source: Royal Astronomical Society Geophysical Journal; 53(3), 541-552; 1978</u>.
- Hammond, F. D. C. and I. o. O. S. G. Britain) Physical processes concerning the movement of fluvial gravels and its relevance to marine gravels: A literature survey. Source: REP. INST. OCEANOGRAPHIC SCI., WORMLEY | Rep Inst Oceanogr Sci; INSTITUTE OF OCEANOGRAPHIC SCIENCES: WORMLEY (UK): Unpublished manuscript.; no. 131, 78 pp; 1982.
- Hantel, M. The entrainment influence on the ocean surface layer in tropical latitudes. Source: Journal of Physical Oceanography; VOL. 1, NO. 2, pp. 130-138; 1971.
- HARDISTY, J. Laboratory and site measurements of nearbed currents and sediment movement beneath waves: a spectral approach. Source: pp.271-289 in, Advances in water modelling and measurement, Jed.M.H.Palmer]. Cranfield, <a href="Bedford: BHRA [Information Services]. 402pp.; 1989.
- HARDISTY, J. The British seas: an introduction to the oceanography and resources of the North-west European continental shelf. <u>Source:</u>; <u>London:</u> <u>Routledge.</u> 272pp.; 1990.

- Hardisty, J., J. Collier, et al. A calibration of the Bagnold beach equation. <u>Source:</u> Marine Geology; vol. 61, no. 1, pp. 95-101; 1984.
- Harrison, S. J., N. D. Argent, et al. Monitoring the microclimate of the inter-tidal zone: Chichester Harbour 1978. Source: IMRP REP; no. 2, vp; 1981.
- Hartnoll, R. G. and S. J. Hawkins The emersion curve in semidiurnal tidal regimes. Source: Estuarine, Coastal and Shelf Science; vol. 15, no. 4, pp. 365-372; 1982.
- Haslett, S. K., F. Strawbridge, et al. Vertical Saltmarsh Accretion and its Relationship to Sea-level in the Severn Estuary, U.K.: An Investigation using Foraminifera as Tidal Indicators. <u>Source: Estuarine, Coastal and Shelf Science; VOL. 52, NO. 1; Academic Press, pp. 143-153; 2001.</u>
- HEAPS, N. Development of a three-layer spectral model for the motion of a stratified sea. <u>Source: Eos; Issue 64/45; Page 928; Year 1981</u>.
- Heaps, N. S. Tides, storm surges and coastal circulations. <u>Source: Lecture Notes on Coastal and Estuarine Studies; vol. 12, pp. 3-54; 1985; (OFFSHORE AND COASTAL MODELLING; Dyke, P.P.G.; Moscardini, A.O.; Robson, E.H. (eds.)).</u>
- Heaps, N. S. and J. E. Jones Development of a three-layered spectral model for the motion of a stratified sea. 2. Experiments with a rectangular basin representing the Celtic Sea. Source: Elsevier Oceanography Series; no. 35, pp. 401-465; 1983; (PHYSICAL OCEANOGRAPHY OF COASTAL AND SHELF SEAS; Johns, B. (ed.)).
- Heaps, N. S. and J. E. Jones Density currents in the Irish Sea. <u>Source: Royal</u> Astronomical Society Geophysical Journal; 51(2), 393-429; 1977.
- HEARN, C. J. On the value of the mixing efficiency in the Simpson-Hunter h/u3 criterion. Source: ; Deutsche Hydrographische Zeitschrift, 38 [3] , 133-145.; 1985.
- Hearn, C. J. On the value of the mixing efficiency in the Simpson-Hunter h/u super(3) criterion. Source: Deutsche Hydrographische Zeitschrift; vol. 38, no. 3, pp. 133-145; 1985.
- Heath, R. A. (1981). "Resonant Period and Q of the Celtic Sea and Bristol Channel." <u>Estuarine Coastal and Shelf Science</u> **12**(3): 291-301.
- Heathershaw, A. D. and J. M. Codd Sandwaves, internal waves and sediment mobility at the shelf-edge in the Celtic Sea. <u>Source: Oceanologica Acta; vol. 8, no. 4, pp. 391-402; 1985</u>.
- HEATHERSHAW, A. D. and D. N. LANGHORNE Observations of near-bed velocity profiles and seabed roughness in tidal currents flowing over sandy gravels.

 <u>Source: Estuarine, Coastal and Shelf Science; Estuarine, Coastal and Shelf Science, 26 [5], 459-482.; 1988.</u>
- Heathershaw, A. D., A. L. New, et al. Internal tides and sediment transport at the shelf break in the Celtic Sea. <u>Source: Continental Shelf Research; vol. 7, no. 5, pp. 485-517; 1987</u>.
- Heathershaw, A. D. and P. D. Thorne Sea-bed noises reveal role of turbulent bursting phenomenon in sediment transport by tidal currents. <u>Source: Nature:</u> vol. 316, no. 6026, pp. 339-342; 1985.
- Heemink, A. W. and H. Kloosterhuis Data assimilation for non-linear tidal models. Source: International Journal for Numerical Methods in Fluids; vol. 11, no. 8, pp. 1097-1112; 1990.
- HEIJNE, I. S. and G. M. WEST Chesil Sea Defence Scheme: Paper 2: design of interceptor drain. Source: ; Proceedings of the Institution of Civil Engineers, Part 1, Design and Construction, 90 [August] , 799-817.; 1991.

- Henderson, G. and N. B. Webber Wind-wave relationships for a coastal site in the central English Channel. <u>Source: Estuarine and Coastal Marine Science; 9(1),</u> 29-39; 1979.
- Henderson, G. and N. B. Webber Storm surge in the UK south coast. <u>Source: The Dock & Harbour Authority | The Dock & Harbour Authority ; 58(678), pp. 21-22; 1977, illus.</u>, No abs., no refs.
- Henderson, G., N. B. Webber, et al. Summary of wave conditions in Poole Bay 1975-78. Source: ; 9 p., Publ. by: SU/DCE; Southampton (UK). ; 1979.
- Henderson, G., N. B. Webber, et al. Waves in Poole Bay. <u>Source:</u>; <u>19 p. -</u> [Unpublished manuscript].; 1979.
- Hendry, R. M. and D. Bedford Inst. of Oceanography, N.S. (Canada) Hydrographic measurements from C.S.S. Hudson Cruise 82-002. Source: CAN. TECH. REP. HYDROGR. OCEAN SCI; no. 118, 116 pp; 1989.
- Herman, P. M. J., K. Soetaert, et al. The seafloor as the ultimate sediment trapusing sediment properties to constrain benthic-pelagic exchange processes at the Goban Spur. <u>Source: Deep-Sea Research. Part 2: Topical Studies in Oceanography; VOL. 48, NO. 14-15, pp. 3245-3264; 2001.</u>
- Herrmann, J., P. J. Kershaw, et al. The distribution of artificial radionuclides in the English Channel, southern North Sea, Skagerrak and Kattegat, 1990-1993. Source: Journal of Marine Systems; VOL. 6, NO. 5-6, pp. 427-456; 1995.
- HERSH, S. L. To catch a speeding current. <u>Source:</u>; <u>Sea Frontiers</u>, <u>38 [2]</u>, <u>p.9.</u>; <u>1992</u>.
- HEYSE, I., H. CHAMLEY, et al. Sediment transport and bedform mobility in a sandy shelf environment. Source: ; pp.1394-1408 in, Marine Sciences and Technologies. Second MAST days and Euromar market, 7-10 November 1995, Project reports Volume 2, [ed.M.Weydert, E.Lipiatou, R.Goni, C.Fragakis, M.Bohle-Carbonell & K-G.Barthel]. Luxembourg: Office for Official Publications of the European Communities. pp.793-1424.
- Hill, D. C. A methodology for numerical estimation of physical sediment parameters in coastal waters. <u>Source:</u>; <u>Bangor:</u> <u>University of Wales.</u> (<u>Thesis</u>); <u>1998</u>, University of Wales Bangor, School of Ocean Sciences.
- HILL, G. Barrage threat to the magnificent Severn bore. <u>Source:</u>; <u>The Times, 4 April</u> 1985, p.12. [Ensuing correspondence attached].
- Hoch, T., P. Garreau, et al. Phytoplankton dynamics in the English Channel: A simplified three-dimensional approach. <u>Source: Journal of Marine Systems;</u> 28. Int. <u>Liege Colloquium on Ocean Hydrodynamics, Liege (Belgium), 6-10 May 1996; VOL. 16, NO. 1-2; Elsevier Science B.V., P.O. Box 211, pp. 133-150</u>.
- Hochman, H. T., J. J. Walsh, et al. Analysis of ocean color components within stratified and well-mixed waters of the western English Channel. Source: J G R: Journal of Geophysical Research: Oceans; VOL. 100, NO. C6, pp. 10,777-10,787; 1995.
- Hogben, N. and D. J. T. Carter Estimation of extreme wave heights: A review of guidance issued by the UK Department of Energy. <u>Source: Underwater</u> Technology; vol. 18, no. 1, pp. 15-23; 1992.
- Holt, J. T., I. D. James, et al. An s coordinate density evolving model of the northwest European continental shelf 2, Seasonal currents and tides. <u>Source:</u> <u>J G R: Journal of Geophysical Research: Oceans; VOL. 106, NO. C7, pp.</u> 14,035-14,053; 2001.
- Holt, J. T. and S. A. Thorpe The propagation of high frequency internal waves in the

- Celtic Sea. <u>Source: Deep-Sea Research. Part 1: Oceanographic Research Papers | Deep-Sea Research; VOL. 44, NO. 12, pp. 2087-2116; 1997.</u>
- HOLT, J. T. and S. A. THORPE Bursts of internal waves in the Celtic Sea. <u>Source:</u>; p.19 in, UK Oceanography '96. University of Wales, Bangor, 2-6 September 1996. Programme and abstracts. Bangor: University of Wales for Challenger Society for Marine Science. 299pp.
- HOOK, B. J. and J. R. KEMBLE Chesil Sea Defence Scheme: Paper 1: concept, design and construction. <u>Source:</u>; <u>Proceedings of the Institution of Civil Engineers</u>, <u>Part 1</u>, <u>Design and Construction</u>, <u>90 [August]</u>, <u>783-798.</u>; <u>1991</u>.
- Hooper, P. RV Edward Forbes cruise 9/76, 11 May 24 May 1976. Sandwave research in the outer Thames Estuary and Start Bay. Source: I.O.S. CRUISE REP; Cruise Rep. Inst. Oceanogr. Sci., Wormley; IOS; Taunton (UK), no. 53A; 1976.
- Horn, D. P. and T. Mason Swash zone sediment transport modes. <u>Source: Marine</u> Geology; vol. 120, no. 3-4, pp. 309-325; 1994.
- Horsburgh, K. J., A. E. Hill, et al. (1998). "A summer jet in the St George's Channel of the Irish Sea." <u>Estuarine Coastal and Shelf Science</u> **47**(3): 285-294.
- HOWARTH, M. J. Atlas of tidal elevations and currents around the British Isles.

 <u>Source:</u>; Department of Energy, Offshore Technology Report, OTH 89 293, 16pp., appendix and charts.; 1990.
- HOWARTH, M. J. Currents. <u>Source:</u>; pp.45-71 in, <u>Metocean parameters parameters other than waves. Supporting document to 'Offshore installations: guidance on design, construction and certification environmental considerations'. <u>Department of Energy, Offshore Technology Report OTH 89</u> 299, 151pp.; 1990.</u>
- Howarth, M. J. and J. J. Evans Moored current meter records: Celtic Sea March-May, 1978. IOS Bidston moorings 142-154. Source: ; Data Rep. Inst.

 Oceanogr. Sci., Wormley, (no.18), 150 p., Publ. by: Institute of
 Oceanographic Sciences; Wormley (UK). Unpublished manuscript. ; 1980.
- Howarth, M. J. and A. J. Harrison RRS Challenger Cruise 10/87, 27 January 7 February 1987 and 12/87, 11-21 March 1987. Current profiles, Celtic Sea. Source: CRUISE REPORT. PROUDMAN OCEANOGRAPHIC LABORATORY, BIDSTON.; no. 6, 38 pp; 1989.
- Howarth, M. J. and A. J. Harrison RRS Frederick Russell Cruise 7/85, 21 August-3 September and 9/85, 1-15 October, 1985. Current profiles, Celtic Sea.

 <u>Source: CRUISE REPORT. PROUDMAN OCEANOGRAPHIC</u>

 <u>LABORATORY, BIDSTON.</u>; no. 4, 35 pp; 1989.
- Howarth, M. J. and S. G. Loch Moored current meter records Celtic Sea 2 June-7 July 1973: IOS Bidston moorings 30-36. Source: Inst. Oceanogr. Sci. Data Rep | IOS Data Rep; WORMLEY, ENG. (SURREY) INSTITUTE OF OCEANOGRAPHIC SCIENCES. DATA REPORT 6, 103 pp; 1976, illus., No abs., no refs.
- HOWARTH, M. J. and J. VENN Celtic sea surface current measurement by long range HF radar. Abstract. Source: ; In, UK Oceanography 88. Challenger Society conference, held University of East Anglia, Norwich, September 11-16, 1988. Programme and abstracts of papers. Norwich: University of East Anglia.
- Huault, M. F., R. Lafite, et al. (1994). "Diatoms as Particulate Tracers in the Water Column in the Eastern English-Channel." Netherlands Journal of Sea Research 33(1): 47-56.

- HUMPHERY, J. D. STABLE an instrument for studying current structure and sediment transport in the benthic boundary layer. Source: ; pp.57-62 in, Fifth International Conference on Electronics for Ocean Technology, Heriot-Watt University, Edinburgh, 1987. London: Institution of Electronic & Radio Engineers. 225pp. [I.E.R.E. Publication No.72].
- HUNTER, J. and D. DELBOURGO The Pritchard model revisited. Source: ; pp.162-165 in, Sixth International Biennial Conference on Physics of Estuaries and Coastal Seas [PECS'92], Margaret River, Western Australia, 8-10 December 1992. [Preprints]. Nedlands: University of Western Australia, Centre for Water Research. 241pp.
- Huntley, D. A. (1980). Tides on the North-West European Continental Shelf. The North-West European shelf seas: the sea bed and the sea in motion II.
 Physical and chemical oceanography and physical resources. F. T. Banner, M. B. Collins and K. S. Massie. Amsterdam, Elsevier.
- HUTHNANCE, J. M. The subtidal behaviour of the Celtic Sea III. A model of shelf waves and surges on a wide shelf. <u>Source:</u>; <u>Continental Shelf Research</u>, 5 [3] , 347-377.; 1986.
- Huthnance, J. M. The subtidal behaviour of the Celtic Sea -- 3. A model of shelf waves and surges on a wide shelf. <u>Source: Continental Shelf Research; vol.</u> 5, no. 3, pp. 347-377; 1986.
- Huthnance, J. M. Physical oceanography of the North Sea. <u>Source: Ocean and Shoreline Management; Special issue.</u>; <u>ANAGEvol. 16, no. 3-4, pp. 199-231; 1991; (NORTH SEA: ENVIRONMENT AND SEA USE PLANNING)</u>.
- Huthnance, J. M. A note on baroclinic Rossby wave reflection at sea-floor scarps. Source: Deep-Sea Research. Part A: Oceanographic Research Papers; VOL.28, NO. 1, pp. 83-91; 1981.
- HUTHNANCE, J. M. RRS Charles Darwin Cruise 105 Leg A: Lisbon to Vigo, and Leg B: Vigo to Southampton, 29 May 1997 to 22 June 1997. Source: ; Proudman Oceanographic Laboratory Cruise Report, No. 26, 48pp.; 1997.
- HUTHNANCE, J. M. Eastern boundary. <u>Source:</u> ; <u>Sigma, No.2, p.4. [Unpublished manuscript]</u> ; 1990.
- Huthnance, J. M. (1986). "The Subtidal Behavior of the Celtic Sea .3. A Model of Shelf Waves and Surges on a Wide Shelf." <u>Continental Shelf Research</u> **5**(3): 347-377.
- Huthnance, J. M., H. Coelho, et al. Physical structures, advection and mixing in the region of Goban Spur. <u>Source: Deep-Sea Research. Part 2: Topical Studies in Oceanography; VOL. 48, NO. 14-15, pp. 2979-3021; 2001</u>.
- HUTHNANCE, J. M., A. M. DAVIES, et al. Marine parameters. Source: ; pp.5-50, Chapter 2 in, River engineering Part II, structures and coastal defence works, [ed.T.W.Brandon] . London: Institution of Water and Environmental Management. 332pp. [Water Practice Manuals, No.8] ; 1989.
- HUTHNANCE, J. M. and A. J. HARRISON RRS Challenger Cruise 26/88, 10th March 29th March 1988. Mooring deployment and associated work at Hebrides Shelf edge and recoveries in Bristol Channel. Source: ; Proudman Oceanographic Laboratory, Cruise Report, No.1, 28pp.; 1988.
- Huynh-Thanh, S. and G. F. Institut Natl. Polytechnique Numerical study of oscillatory turbulent boundary layer in combined wave and current interaction in coastal zone.
- Etude numerique de la couche limite turbulente oscillatoire generee par l'interaction houle-courant en zone cotiere. <u>Source:</u>; <u>Institut National Polytechnique:</u>

- Grenoble (France), 297 pp; 1990.
- HUYNH-THANH, S. and A. TEMPERVILLE Modelisation numerique des transferts verticaux dans la couche limite benthique en zone cotiere. Source: ; p.22 in, Symposium Manche/Channel Symposium, 2-4 Septembre, 1992, IFREMER Centre de Brest, France, organised by IFREMER and INSU. Abstracts. Plouzane, France: IFREMER. 64pp.
- HYDES, D. J. Seasonal variation in dissolved aluminium concentrations in coastal waters and biological limitation of the export of the riverine input of aluminium to the deep sea. <u>Source: Continental Shelf Research; Continental Shelf Research</u>, 9 [10], 919-929.; 1989.
- Hydes, D. J. and e. al. RV G.A. Reay Cruise 1/86: 6-10 May 1986. Geochemical studies in the English Channel. Source: CRUISE REPORT. INSTITUTE OF OCEANOGRAPHIC SCIENCES, DEACON LABORATORY. | I.O.S. CRUISE REP; INSTITUTE OF OCEANOGRAPHIC SCIENCES, DEACON LABORATORY: WORMLEY (UK); no. 192, 18 pp; 1987.
- Hydes, D. J. and e. al. RRS Discovery Cruise 160A: 28 July-9 August 1986.

 Geochemical studies in the English Channel. <u>Source: CRUISE REPORT.</u>

 INSTITUTE OF OCEANOGRAPHIC SCIENCES, DEACON LABORATORY:

 WORMLEY (UK); no. 195, 46 pp; 1987.
- Hydes, D. J., e. al., et al. RRS Frederick Russell Cruise 12/85: 21-30 November 1985: Geochemical studies in the English Channel. Source: Institute of Oceanographic Sciences. Cruise Report | I.O.S. CRUISE REP; no. 177, 49 pp; 1986.
- Institute of Oceanographic Sciences, B. U. RRS John Murray Cruise 9/80: 27
 August 9 September 1980. RRS Challenger Cruise 16/80: 17-30 October 1980. Celtic Sea. Source: Institute of Oceanographic Sciences. Cruise
 Report; INSTITUTE OF OCEANOGRAPHIC SCIENCES: WORMLEY (UK): Unpublished Manuscript; no. 114, 52 pp; 1981.
- Institute of Oceanographic Sciences, T. U. RV Edwards Forbes Cruise 16/77, 26 September-4 October 1977. Investigation of turbidity structures in the Severn Estuary and Inner Bristol Channel. <u>Source: ; Cruise Rep. Inst. Oceanogr. Sci., Wormley, (no. 93), 6 p., Publ. by: IOS; Wormley (UK). Unpublished manuscript. ; 1977.</u>
- Institute of Oceanographic Sciences, W. U. R.R.S. John Murray. Cruises 2/77 Leg 1: 10-26 March 1977, 4/77 Leg 2: 16-29 April 1977. Source: ; Cruise Rep. Inst. Oceanogr. Sci., Wormley, (no. 66).
- Institute of Oceanographic Sciences, W. U. R.R.S. Challenger cruise 79/5. 10 April _ 23 April 1979. Physical and biological sampling on the Nymphe Bank, Celtic Sea, and in the vicinity of the Goban Spur using batfish and continuous surface water sampling. Source:; Cruise Rep. Inst. Oceanogr. Sci., Wormley, (no. 81), 28 p., Publ. by: IOS; Wormley (UK). Unpublished manuscript.; 1979.
- Institute of Oceanogrphic Sciences, T. U. RV Edwards Forbes Cruise 5/77, 18 April-3 May 1977. Investigation of turbidity structures in the Severn Estuary and Inner Bristol Channel. Source: ; Cruise Rep. Inst. Oceanogr. Sci., Wormley, (no. 92), 7 p., Publ. by: IOS; Wormley (UK). Unpublished manuscript. ; 1977.
- Jamart, B. M. and J. Ozer Some results and comments on the Tidal Flow Forum exercise. <u>Source: Advances in Water Resources; vol. 12, no. 4, pp. 211-220;</u>

1989.

- James, I. D. Theoretical studies of the formation and structure of fronts in the Celtic Sea. Joint Oceanographic Assembly; Edinburgh, (UK); 13 Sep 1976. Source: ; In: Book of Abstracts of papers presented at Joint Oceanographic Assembly, Edinburgh, UK, 13-24 September 1976, Publ.by: FAO, Rome (Italy), C.10, 205.
- James, I. D. A note on the circulation induced by a shallow-sea front. <u>Source:</u> <u>Estuarine and Coastal Marine Science; 7(2), pp. 197-202; 1978, illus., Abs., refs.</u>
- James, I. D. A model of the annual cycle of temperature in a frontal region of the Celtic Sea. Source: Estuarine and Coastal Marine Science; 5(3), pp. 339-353; 1977, illus., Abs., refs.
- James, I. D. Tidal currents at deep-sea moorings near the shelf edge. <u>Source: Deep-Sea Research; vol. 29, no. 9A, pp. 1099-1111; 1982</u>.
- James, I. D. Tidal currents at two deep-sea moorings near the shelf edge. <u>Source:</u> <u>Deep-Sea Research; vol. 29, pp. 1099-1111; 1982</u>.
- James, L. D. A three-dimensional numerical shelf-sea front model with variable eddy viscosity and diffusivity. <u>Source: Continental Shelf Research; vol. 3, no. 1, pp.</u> 69-98: 1984.
- JAMES, R. H., P. J. STATHAM, et al. FLUXMANCHE aspects of the geochemistry of dissolved and particulate Al, Cd, Co, Cu, Fe, Mn, Ni, Pb, and Zn in the Strait of Dover. Source: ; p.36 in, Symposium Manche/Channel Symposium, 2-4 Septembre, 1992, IFREMER Centre de Brest, France, organised by IFREMER and INSU. Abstracts. Plouzane, France: IFREMER. 64pp.
- JANIN, J. M. and J. C. GALLAND Numerical modelling of tidal currents along the West European continental shelf in order to predict the movements of polluted matters. Source: ; pp.65-78 in, Hydraulic and environmental modelling: coastal waters, Volume 1, [ed.R.A.Falconer, S.N.Chandler-Wilde & S.Q.Liu] . Vermont, USA: Ashgate Publishing Company. 539pp.; 1992, Ashgate [Aldershot].
- Janin, J.-M. and J.-C. Galland Numerical modelling of tidal currents along the west European continental shelf. <u>Source: Hydroecologie Appliquee; vol. 4, no. 1, pp. 21-36; 1992.</u>
- Jegou, A. M. and J. C. Salomon Coastal hydrodynamics: Comparison between thermal infrared imagery and numerical models of the English Channel.
- Hydrodynamique cotiere: Couplage imagerie thermique satellitaire-modeles numeriques. Application a la Manche. Source: Oceanologica Acta; vol. sp.iss., no. 11, pp. 55-62; 1991; ((PROCEEDINGS OF THE INTERNATIONAL SYMPOSIUM ON ENVIRONMENT OF EPICONTINENTAL SEAS, LILLE, 20-22 MARCH 1990.) [ACTES DE COLLOQUE INTERNATIONAL SUR L'ENVIRONNEMENT DES MERS EPICONTINENTALES, LILLE, 20-22 MARS 1990.]; Chamley, H. (ed.)).
- JEGOU, A.-M. and J.-C. SALOMON Hydrodynamique cotiere: couplage imagerie thermique satellitaire-modeles numeriques. Application a la Manche. [Coastal hydrodynamics: comparison between thermal infrared imagery and numerical model of the English Channel.]. Source: ; Oceanologica Acta, Special issue No.11, 55-61. [In French, English abstract] ; 1991.
- Jezequel, N., R. Maze, et al. Effects of stratification and vertical velocity on tidal dynamics over a continental slope. <u>Source: International Offshore and Polar Engineering Conference. Proceedings; 8. Int. Offshore and Polar Engineering</u>

- Conf., Montreal, QC (USA), 24-29 May 1998; Proceedings of the Eighth (1998) International Offshore and Polar Engineering Conference. Volume 3; /Proceedings of the International Offshore and Polar Engineering Conference, 709 pp; International Society of Offshore and Polar Engineers; 19980000.
- Johns, B. (1983). <u>Physical oceanography of coastal and shelf seas</u>. Amsterdam, Netherlands, Elsevier.
- JOINT, I. R. e. a. Cruise report: RRS Challenger, 6-25 June 1991. <u>Source:</u>; <u>Plymouth: Plymouth Marine Laboratory. 15pp.; 1991.</u>
- Jones, B. A Numerical Study of Wave Refraction in Shallow Tidal Waters. <u>Source:</u> <u>Estuarine, Coastal and Shelf Science; VOL. 51, NO. 3; Academic Press, pp. 331-347; 2000.</u>
- Jones, J. E. Charts of the O sub(1), K sub(1), N sub(2), M sub(2), and S sub(2) tides in the Celtic Sea including M sub(2) and S sub(2) tidal currents. <u>Source: REP. INST. OCEANOGRAPHIC SCI., WORMLEY; no. 169, 59 pp; 1983.</u>
- Jones, J. E. and B. U. I. o. O. S. G. B. Institute of Oceanographic Sciences Charts of the O1, K1, N2, M2, and S2 tides in the Celtic Sea including M2 and S2 tidal currents. Source: ; IOS: BIRKENHEAD (UK): NTIS Order No.: PB84-201110. Incl. data + tables., 63 pp; 1983.
- JONES, K. D. THE PHYSICAL OCEANOGRAPHY OF THE BRISTOL CHANNEL, SEVERN ESTUARY, CELTIC SEA AND IRISH SEA--A SELECT BIBLIOGRAPHY. Source: ; INSTITUTE OF COASTAL OCEANOGRAPHY AND TIDES. BIDSTON OBSERVATORY. INTERNAL REPORT 32, 1973. 27 PP.
- JONES, K. D. The Physical oceanography of the Bristol Channel, Severn Estuary, Celtic Sea and Irish Sea a bibliography. <u>Source:</u>; <u>Bidston, Birkenhead:</u> <u>Institute of Coastal Oceanography & Tides, 18pp.</u>; 1973.
- JONES, M. A. and J. E. RAE Sedimentary inorganic phosphorous release during sediment remobilisation events in the western Channel. <u>Source:</u>; p.31 in, <u>Symposium Manche/Channel Symposium, 2-4 Septembre, 1992, IFREMER Centre de Brest, France, organised by IFREMER and INSU. Abstracts. <u>Plouzane, France: IFREMER. 64pp.</u></u>
- JONES, S., C. F. JAGO, et al. Suspended sediment dynamics: measurement and modelling in the Dover Strait. <u>Source: ; pp.183-201 in, Mixing and transport in the environment, [ed.K.Beven, P.Chatwin & J.Millbank] . Chichester: John Wiley & Sons. 450pp.; 1994.</u>
- JONES, S. E., C. F. JAGO, et al. Suspended sediment dynamics, their measurement and modelling in the Dover Strait. <u>Source:</u>; p.11 in, <u>Physical mechanisms of transport and dispersion in the environment, [ed.D.W.Knight et al]</u>. <u>Lancaster: Lancaster University. Centre for Research on Environmental Systems for Challenger Society. 26pp. [Abstracts]</u>; 1992.
- JONES, S. R. Sea surface temperature observations at English and Welsh coastal stations in 1980 and 1981. Source: ; Annales Biologiques, 1982, 39, 42-48.
- Jones, S. R., T. M. Jeffs, et al. Near-surface sea temperatures in coastal waters of the North Sea, English Channel and Irish Sea. <u>Source: Fisheries research data report. Directorate of Fisheries Research (Gt.Brit.).</u>; no. 24, 70 pp; 1991.
- Josey, S. A., E. C. Kent, et al. New Insights into the Ocean Heat Budget Closure Problem from Analysis of the SOC Air-Sea Flux Climatology. <u>Source: Journal of Climate; VOL. 12, NO. 9, pp. 2856-2880; 1999.</u>
- Kaestner, D. Temperature measurements in the Celtic Sea in November 1973. Source: ANN. BIOL. CONS. PERM. INT. EXPLOR. MER, COPENH; vol. 31,

- pp. 34-35; 1976.
- KANJE, P. and G. WEGNER The hydrographic situation west and south of Ireland in April 1982. Source: ; Annales Biologiques, 1982, 39, 41-42.
- Kautsky, H. The distribution of the radio nuclide Caesium 137 as an indicator for North Sea watermass transport. <u>Source: Deutsche Hydrographische</u> Zeitschrift; vol. 26, no. 6, pp. 241-246; 1973.
- Keiller, D. C. and I. o. C. E. (UK) Some interactions between tides and tidal power schemes in the Severn Estuary. <u>Source:</u>; pp. 17-28; 1987; (TIDAL POWER: <u>PROCEEDINGS OF THE SYMPOSIUM ORGANIZED BY THE INSTITUTION OF CIVIL ENGINEERS AND HELD IN LONDON, 30-31 OCTOBER 1986</u>).
- KENYON, N., R. BELDERSON, et al. Offshore tidal sand-banks as indicators of net sand transport and as potential deposits. <u>Source: Spec Publ Int Assoc Sedimentol; Issue 5; Pages 257-268; Year 1981</u>.
- Kerr, D., W. T. Murray, et al. Civil engineering aspects of the Cardiff-Weston Barrage. Source: ; pp. 41-70; 1987; (TIDAL POWER: PROCEEDINGS OF THE SYMPOSIUM ORGANIZED BY THE INSTITUTION OF CIVIL ENGINEERS AND HELD IN LONDON, 30-31 OCTOBER 1986).
- KERR, D., B. SEVERN, et al. Severn barrage: civil engineering aspects. <u>Source:</u>; pp.29-51 in, <u>Developments in tidal energy. Proceedings of the third conference on tidal power organised by the Institution of Civil Engineers, London, 1989. London: Thomas Telford. 334pp.</u>
- KERR, D., B. F. WAREHAM, et al. Severn barrage: site investigation and barrage layout. Source: ; pp.11-28 in, Developments in tidal energy. Proceedings of the third conference on tidal power organised by the Institution of Civil Engineers, London, 1989. London: Thomas Telford. 334pp.
- KERSHAW, P. J. E. and D. S. E. WOODHEAD Radionuclides in the study of marine processes. [Proceedings of International Symposium, University of East Anglia, Norwich, 10-13 September, 1991]. Source: ; London: Elsevier Applied Science. 393pp.; 1991.
- KIRBY, R. Sediment problems arising from barrage construction in high energy regimes: an example from the Severn Estuary. Source: ; pp.233-244 in,

 Developments in tidal energy. Proceedings of the third conference on tidal power organised by the Institution of Civil Engineers, London, 1989. London: Thomas Telford. 334pp.
- KIRBY, R. Suspended fine cohesive sediment in the Severn Estuary and inner Bristol Channel, U.K. <u>Source:</u>; <u>Taunton, Somerset: Ravensrodd Consultants Ltd. 243pp. [Report No.ETSU-STP-4042 to United Kingdom Atomic Energy Authority under Contract No: E/5A/CON/4042/1394].; 1986.</u>
- Kirby, R. (1997). "Environmental consequences of tidal power in a hypertidal muddy regime: The Severn estuary (UK)." Houille Blanche-Revue Internationale De L Eau 52(3): 50-&.
- KIRBY, R. and W. PARKER A suspended sediment front in the Severn Estuary. Source: Nature; Issue 295/5848; Pages 396-399; Year 1982.
- Kirby, R. and W. R. Parker Sediment dynamics in the Severn Estuary. <u>Source:</u>; pp. 47-62; 1980; (AN ENVIRONMENTAL APPRAISAL OF TIDAL POWER STATIONS: WITH PARTICULAR REFERENCE TO THE SEVERN BARRAGE; Shaw, T.L. (ed.)).
- Kirby, R., W. R. Parker, et al. Settled Mud Deposits in Bridgwater Bay, Bristol Channel. <u>Source: REP. INST. OCEANOGRAPHIC SCI., WORMLEY; INSTITUTE OF OCEANOGRAPHIC SCIENCES: WORMLEY (UK):</u>

- Unpublished manuscript.; no. 107, 68 pp; 1980.
- Kirby, R. and I. o. C. E. (UK) Changes to the fine sediment regime in the Severn Estuary arising from two current barrage schemes. Source: ; pp. 221-234; 1987; (TIDAL POWER: PROCEEDINGS OF THE SYMPOSIUM ORGANIZED BY THE INSTITUTION OF CIVIL ENGINEERS AND HELD IN LONDON, 30-31 OCTOBER 1986).
- Kirby, R. R. and W. R. Parker The physical characteristics and environmental significance of fine-sediment suspensions in estuaries. Source: ; United States. National Research Council, Geophysics of Estuaries Panel.

 Estuaries, geophysics and the environment. p.110-120. Washington, D.C.: National Academy of Sciences.; 1977.
- Knight, P. J. Current profile, pressure and temperature records from the North Channel of the Irish Sea from a bottom mounted ADCP and WLR at 54 degree 46' N 05' 24' W. July 1993 October 1994. Source: REP. PROUDMAN OCEANOGR. LAB. BIDSTON; 267 pp; PROUDMAN OCEANOGRAPHIC LABORATORY, BIRKENHEAD, (UK); 1995.
- KNIGHT, P. J. The influence of wind and sea surface slope on the residual currents in the Dover Strait. Source: ; In, Oceanography 92. Challenger Society conference held University of Liverpool, 21-25 September 1992. Programme and abstracts of papers. Wormley: Challenger Society for Marine Science. Various pagination.
- Knight, P. J., M. J. Howarth, et al. Current profile and sea-bed pressure and temperature records: May 1990-July 1991. Dover Strait. Source: Report of the Proudman Oceanographic Laboratory, Bidston.; no. 22, 234 pp; 1992.
- KNIGHT, P. J. and R. PROCTOR Vertical structure of current in the Celtic Sea.

 Abstract. Source: ; In, UK Oceanography 88. Challenger Society conference,
 held University of East Anglia, Norwich, September 11-16, 1988. Programme
 and abstracts of papers. Norwich: University of East Anglia.
- KNOCK, C. and S. C. RYRIE A varying time step finite-element method for the shallow water equations. <u>Source:</u>; <u>Applied Mathematical Modelling</u>, <u>18 [4]</u>, <u>224-230.</u>; <u>1994</u>.
- Knox, S., D. R. Turner, et al. Statistical Analysis of Estuarine Profiles: Application to Manganese and Ammonium in the Tamar Estuary. <u>Source: Estuarine, Coastal and Shelf Science; vol. 13, no. 4, pp. 357-371; 1981</u>.
- Kwong, S. C. M., A. M. Davies, et al. (1997). "A three-dimensional model of the principal tides on the European shelf." <u>Progress in Oceanography</u> **39**(3): 205-262.
- LAANE, R. W. P. M., G. GROENEVELD, et al. Nutrients [P, N, Si] in the Channel and the Strait of Dover: seasonal and year to year variation and fluxes to the North Sea. Source: ; p.39 in, Symposium Manche/Channel Symposium, 2-4
 Septembre, 1992, IFREMER Centre de Brest, France, organised by
 IFREMER and INSU. Abstracts. Plouzane, France: IFREMER. 64pp.
- Laane, R. W. P. M., A. J. Southward, et al. Changes and causes of variability in salinity and dissolved inorganic phosphate in the Irish Sea, English Channel, and the Dutch coastal zone. Source: I C E S Journal of Marine Science;

 Academic Press: London (UK); .vol. 53, no. 6, pp. 933-944; 1996; (Changes in the North Sea Ecosystem and Their Causes: Aarhus 1975 Revisited.

 Proceedings of an ICES International Symposium held in Aarhus, Denmark;

 Daan, N. (ed.);Richardson, K. (ed.);Colijn, F. (ed.);Hislop, J.R.G.

 (ed.);Pedersen, B. (ed.);Pope, J.G. (ed.);Serchuk, F.M. (ed.)).

- Lafite, R., S. Shimwell, et al. Suspended particulate matter fluxes through the Straits of Dover, English Channel: observations and modelling. <u>Source:</u>
 <u>Oceanologica Acta; VOL. 23, NO. 6, pp. 687-700; 2000</u>.
- LAFITE, R., S. J. SHIMWELL, et al. Suspended particulate matter fluxes through the Strait of Dover. Source: ; p.25 in, Symposium Manche/Channel Symposium, 2-4 Septembre, 1992, IFREMER Centre de Brest, France, organised by IFREMER and INSU. Abstracts. Plouzane, France: IFREMER. 64pp.
- Lagadeuc, Y., J. M. Brylinski, et al. Temporal variability of the vertical stratification of a front in a tidal Region Of Freshwater Influence (ROFI) system. <u>Source:</u>

 <u>Journal of Marine Systems; 27. Int. Liege Colloquium on Ocean</u>

 <u>Hydrodynamics, Liege (Belgium), 8-12 May 1995; VOL. 12, NO. 1-4, pp. 147-155.</u>
- LAMB, H. Historic storms of the North Sea, British Isles and Northwest Europe. Source: ; Cambridge: Cambridge University Press. 204pp.; 1991.
- LAMBECK, K. Glacial rebound and sea-level change in the British Isles. <u>Source:</u> ; <u>Terra Nova</u>, 3 [4], 379-389.; 1991.
- Lambeck, K., P. Johnston, et al. Holocene glacial rebound and sea-level change in NW Europe. <u>Source: Geophysical Journal International; vol. 103, no. 2, pp. 451-468; 1990.</u>
- LANE, A. A dynamic model of thermal stratification. <u>Source:</u>; <u>University College of North Wales</u>, <u>School of Ocean Sciences</u>, <u>M.Sc. thesis</u>, <u>37pp.</u> & figs.; 1992.
- Langhorne, D. N. RRS John Murray 15/76, 28 October 11 November 1976.

 Research on sea bed mobility East Coast and Start Bay. Source: I.O.S.

 CRUISE REP; Cruise Rep. Inst. Oceanogr. Sci., Wormley; IOS; Taunton (UK), no. 53B; 1976.
- Langhorne, D. N., A. D. Heathershaw, et al. The mobility of seabed gravel in the West Solent: A report on site selection, seabed morphology and sediment characteristics. Source: REP. INST. OCEANOGRAPHIC SCI., WORMLEY | Rep Inst Oceanogr Sci; REP. INST. OCEANOGR. SCI., WORMLEY, NO. 140, 65 pp; IOS, WORMLEY (UK); 1982.
- Lauria, M. L. Physical constraints on phytoplankton in estuaries and shallow coastal waters. Source: ; Southampton University. (Thesis); 1998.
- Lauria, M. L., D. A. Purdie, et al. Contrasting phytoplankton distributions controlled by tidal turbulence in an estuary. <u>Source: Journal of Marine Systems; VOL. 21, NO. 1-4; Elsevier Science BV, pp. 189-197; 1999</u>.
- Le Floch, J. [Some aspects of the physical oceanography of the continental shelf off Brittany]
- Quelques aspects de l'oceanographie physique du plateau continental armoricain.

 <u>Source: JOURNAL DE RECHERCHE OCEANOGRAPHIQUE; 3(2), 5-18;</u>

 1978.
- Le Fournier, J. Modern analogue of transgressive sand bodies off eastern English Channel. <u>Source: Bulletin des Centres de Recherches Exploration-Production</u> Elf-Aquitaine. Memoire; 4(1), 99-118; 1980.
- Le Provost, C. Studies of shallow water tides: 2. Characteristics determination by a physical reduced model. Application to the English Channel.
- Etude des marees dans les Mers Littorales. 2. Determination de leus caracteristiques a l'aide d'un modele reduit. Application a la manche. <u>Source:</u> Annales Hydrographiques; vol. 4, no. 1, pp. 19-31; 1976.
- Le Provost, C. Studies of shallow water tides: 1. Theorical analysis of the spectral structure.

- Etude des marees dans les mers littorales. 1. Analyse theorique de leur structure spectrale. Source: Annales Hydrographiques; vol. 4, no. 1, pp. 7-18; 1976.
- Le Provost, C. A Model of Prediction of Tidal Elevations Over the English Channel. Source: Oceanologica Acta; vol. 4, no. 3, pp. 279-288; 1981.
- Le Provost, C. and M. Fornerino Tidal spectroscopy of the English Channel with a numerical model. <u>Source: Journal of Physical Oceanography; vol. 15, no. 8, pp. 1009-1031; 1985</u>.
- Le Provost, C. and F. Grenoble-1 Univ. [A study of the tides in shallow water. Application to the English Channel]. <u>Source:</u>; / <u>Contribution a l'etude des marees dans les mers littorales</u>. <u>Application a la Manche.</u>, 228 p.; 1974.
- Le Provost, C., G. Rougier, et al. Numerical Modeling of the Harmonic Constituents of the Tides, With Application to the English Channel. <u>Source: Journal of Physical Oceanography; vol. 11, no. 8, pp. 1123-1138; 1981.</u>
- Lee, A. J., J. W. Ramster, et al. Atlas of the Seas Around the British Isles. <u>Source:</u>; <u>MINISTRY OF AGRICULTURE, FISHERIES AND FOOD: LONDON (UK): 75</u> <u>Color Maps Covering Physical, Chemical and Biological Aspects of the Region, 5 pp; 1981.</u>
- Leonard, B. P., G. J. Vachtsevanos, et al. Unsteady-state, two-dimensional salinity intrusion model for an estuary. /[Presented at: 1. International Conference on Mathematical Modelling; Southampton (UK); Jul 1977]. Source: ; n: Applied Mathematical Modelling. !!Brebbia,C.A. (ed.) !!Publ.by: Halstead; New York, NY (USA). !1978. !p. 113-123.
- LI, Z. and A. J. ELLIOTT A turbulence closure model of the thermal structure of the UK shelf seas. Source: ; In, UK Oceanography 90. Challenger Society conference held Polytechnic South West, Plymouth, 10-14 September, 1990. Programme and abstracts of papers. Plymouth: Polytechnic South West.
- LIMITED, N. D. A. A. Environmental parameters on the United Kingdom continental shelf. Source: ; Department of Energy, Offshore Technology Report, OTH 84 201, 30pp. & figs.; 1985.
- Lin, B. and R. A. Falconer (2001). "Numerical modelling of 3-d tidal currents and water quality indicators in the Bristol Channel." <u>Proceedings of the Institution of Civil Engineers-Water and Maritime Engineering</u> **148**(3): 155-166.
- Little, C. Possible biological effects. <u>Source: ; pp. 75-86; 1980; (AN ENVIRONMENTAL APPRAISAL OF TIDAL POWER STATIONS: WITH PARTICULAR REFERENCE TO THE SEVERN BARRAGE; Shaw, T.L. (ed.))</u>.
- LOCKWOOD, P., A. JENSEN, et al. The artificial reef in Poole Bay. <u>Source:</u>; <u>Ocean Challenge</u>, <u>2 [Summer/Autumn]</u>, <u>35-39.</u>; <u>1991</u>.
- LOCKWOOD, S. J. Marine environment data inventory for the Bay of Biscay, Celtic Sea and west of Ireland, March-July 1977. Source: ; Ministry of Agriculture, Fisheries and Food Directorate of Fisheries Research Lowestoft, Fisheries Research Data Report, No. 6, 44pp.; 1985.
- LONG, A. J. Can the past be the key to the future? Holocene relative sea-level changes in southern England. <u>Source:</u>; <u>Intergovernmental Oceanographic</u> Commission Workshop Report, 105 Supplement, 139-149.; 1995.
- Long, A. J., A. J. Plater, et al. Holocene coastal sedimentation in the eastern English Channel: New data from the Romney Marsh region, United Kingdom. <u>Source:</u>

 <u>Marine Geology; VOL. 136, NO. 1-2; ELSEVIER SCIENCE B.V., pp. 97-120; 1996.</u>
- Long, S. R., R. J. Lai, et al. Blocking and trapping of waves in an inhomogeneous flow. Source: Dynamics of Atmospheres and Oceans; VOL. 20, NO. 1-2, pp.

79-106; 1993.

- Loring, D. H., R. T. T. Rantala, et al. Chemical composition of suspended particles in an estuarine turbidity maximum zone. Source: Canadian Journal of Fisheries and Aquatic Sciences; vol. 40, no. suppl.1, pp. 201-206; 1983; (PROCEEDINGS OF THE SYMPOSIUM ON THE DYNAMICS OF TURBID COASTAL ENVIRONMENTS).
- LTD, A. R. A. C. Numerical model studies: UK south coast. <u>Source:</u>; <u>Southampton:</u> ABP Research and Consultancy Ltd. 4pp.; 1994.
- Ltd, E. a. G. S. (1990). Langney Point Outfall Offshore Site Investigation.
- Ltd, E. a. G. S. (1992). Herne Bay Wastewater Treatment Scheme Kings Hall Outfall. Hydrographic and Marine Geophysical Survey.
- Ltd, E. a. G. S. (1992). Bembridge Marine Treatment Scheme Marine Sruvey Vol 2 Bathymetric.
- Ltd, H. R. (1983). Solent Outfalls Mathematical Modelling Volume 1 Description and Calilbration of Models.
- Ltd, M. T. The Measurement of Near-Shore Surface Currents off Eastburne by HF Radar.
- Ltd, M. T. (1989). Ocean Current Surface Radar Report on Measurements (Five Phases) Along the Hampshire, Sussex and Kent Coastlines.
- Ltd, M. T. (1993). A Survey of Currents off Shoreham.
- Ltd, S. S. Hydrographic Investigations of a Potential Wastewater Discharge Site off the Isle of Wight coast in the vicinity of Ventnor. Vol 1 Final Report.
- Ltd, S. S. Preliminary Hydrographic study of a Proposed Long Sea Outfall at East Worthing.
- Ltd, S. S. Norton Outfall Environmental Survey Drawings.
- Ltd, S. S. Drogue and Dye Tracing Drawings.
- Ltd, S. S. Information to Support Deemed to Full Consent Applications Bognor Regis Oceanographic Overview Report No.4.
- Ltd, S. S. Information to Support Deemed and Full Consent Application Littlehampton Aappendix III Oceanographic Survey Report.
- Ltd, S. S. Eastbourne HNDA Comprehensive Study Modelling Audit Report.
- Ltd, S. S. Information to Support Deemed to Full Consent Application Hastings and Bexhill App iii Oceanographic Survey Report.
- Ltd, S. S. Hastings Long Sea Outfall Environmental Impact Assessment Field Report.
- Ltd, S. S. (1989). Tidal Currents in the English Channel within 15km of the Coast.
- Ltd, S. S. (1989). Langney Point Outfall Dye Tracer Surveys: Vol 1.
- Ltd, S. S. (1989). Norton Outfall Environmental Survey.
- Ltd, S. S. (1989). Seaford Bay Long Sea Outfall Environmental Impact Assessment 1 Year 1.
- Ltd, S. S. (1990). Environmental Impact Assessment Eastney Long Sea Outfall.
- Ltd, S. S. (1990). A Dye Tracing Investigatin of the Wastewater Discharge from the Bognor Regis Long Sea Outfall.
- Ltd, S. S. (1990). The Simulation of Neap Tide Discharges from the Proposed Langney Outfall.
- Ltd, S. S. (1990). Discussion of Tidal Investigations at the Norton Outfall Isle of Wight.
- Ltd, S. S. (1990). Norton Outfall Tidal Current Measurements.
- Ltd, S. S. (1990). Nab Tower Sewage Disposal Ground Environmental Impact Assessment 1988.

- Ltd, S. S. (1990). Nab Tower Sewage Disposal Ground Environmental Impact Assessment 1989.
- Ltd, S. S. (1990). Pennington Outfall Dye Tracing Surveys.
- Ltd, S. S. (1990). Nab Tower Sewage Disposal Ground Environmental Impact Assessment 1990.
- Ltd, S. S. (1991). Eastney LSO Environmental Impact Assessment 1989.
- Ltd, S. S. (1991). A Dye Tracing Investigation of the Wastewater Discharge from the Calshot Outfall.
- Ltd, S. S. (1991). Summary of Marine Survey Work Undertaken in the Solent and Adjoining Waters for Southern Water Services (1986-1991).
- Ltd, S. S. (1991). Eastney Long Sea Outfall Environmental Impact Assessment 1989.
- Ltd, S. S. (1991). A Dye Tracing Investigation of the Wastewater discharge form the Ashlett Creek Outfall.
- Ltd, S. S. (1991). Hydrographic Investigation of Potential Wastewater Discharge Sites off the Isle of Wight Coast in the Vicintity of Ventnor Vol 1 final report.
- Ltd, S. S. (1992). Environmental Impact Assessment Eastney LSO 1991.
- Ltd, S. S. (1992). Mathematical Model Investigation of Wastewater discharges off the Sussex Coast in the Vicinity of Shoreham.
- Ltd, S. S. (1992). Hydrographic Investigations of Potential Wastewater Discharge sites off the West Sussex coast in the Vicinity of Worthing.
- Ltd, S. S. (1992). A Review of the Studies of the Coastal Waters in the Vicinity of Worthing.
- Ltd, S. S. (1992). Summary of Mathematical Modelling and Hydrographic Studies Carried Out for the Langney Point Outfall.
- Ltd, S. S. (1992). Offshore Winds at Eastbourne and their Effects on Wastewater Discharges from the Proposed Langney Point Outfall.
- Ltd, S. S. (1992). Hydrographic Investigations of Potential Wastewater discharge Sites off the West Sussex Coast in the Vicinity of Worthing Vol 3 Geophysical Investigations.
- Ltd, S. S. (1992). Seaford Long Sea Outfall Environmental Impact Assessment 1991.
- Ltd, S. S. (1992). The Simulation of Wastewater discharged from the Proposed Languey Point Outfall.
- Ltd, S. S. (1992). Simulation of Viruses in Wastewater Discharges from the Worthing Outfall.
- Ltd, S. S. (1992). Mathematical Modellling of Wastewater Discharge off the sussex Coast in the Vicinity of Worthing.
- Ltd, S. S. (1992). Hydrographic Investigations of a Potential Wastewater Discharge Site off the IOW Coast in the Vicinity of Ventnor.
- Ltd, S. S. (1993). Seaford Long Sea Outfall Environmental Impact Assessment 1992.
- Ltd, S. S. (1993). Hydrographic Investigations of a Potential Wastewater Discharge Site off the West Sussex Coast in the Vcinity of Shoreham.
- Ltd, S. S. (1993). Hydrographic Investigations of a Potential Wastewater Discharge Site off the West Sussex Coast in the Vicinity of Shoreham Vol 9 Dye Tracing.
- Ltd, S. S. (1993). Hydrographic Investigations of a Potential Wastewater Discharge Site of the West Sussex Coast in the vicinity of Shoreham. Vol 5 Drogue Tracking.
- Ltd, S. S. (1993). Hydrographic Investigations of a Potential Wastewater Discharge Site of the West Sussex Coast in the vicinity of Shoreham. Vol 5 Dye Tracking.

- Ltd, S. S. (1993). Shoreham Wastewater Treatment Works LSO Supplementary Report on OSCRII Data and Hydrographic Investigations.
- Ltd, S. S. (1993). Hydrographic Investigations of a Potential Wastewater Discharge Site off the West Sussex Coast in the vicinity of shoreham Vol 1 :2km Site.
- Ltd, S. S. (1993). Worthing and Shoreham Outfalls Further Modelling Studiess.
- Ltd, S. S. (1993). Pennington Wastewater Treatment Scheme Environmental Impact Report Marine Issues.
- Ltd, S. S. (1993). Coastal Water Classifications Interim Report 2 Vol 2.
- Ltd, S. S. (1994). Oceanographic Investigations to Validate Mathematical Modelling in the Vicinity of Brighton, Sussex.
- Ltd, S. S. (1994). Water Quality Modelling Study for Bexhill-Hastings Long Sea Outfalls.
- Ltd, S. S. (1994). Data Review of Coastal UWWTD Schemes with Temporary or Deemed Consents Sandown.
- Ltd, S. S. (1994). Preliminary water Quality Modelling Study for Bexhill-hastings Long Sea Outfall.
- Ltd, S. S. (1994). Water Quality Modelling Studies for Bexhill/Hastings Long Sea Outfalls Wind Sensitivity Analysis.
- Ltd, S. S. (1994). Data Review of Coastal UWWTD Schemes with Temporary or Deemed Consents Littlehampton and Bognor Regis.
- Ltd, S. S. (1994). Less Sensitive Waters Study for Portobello Long Sea Outfall Computer Modelling Study.
- Ltd, S. S. (1994). Data Review of Coastal UWWTD Schemes with Temporary or Deemed Consents -Brighton.
- Ltd, S. S. (1994). Bognor Regis Littlehampton Long Sea Outfalls Preliminary Water Quality Modelling Study.
- Ltd, S. S. (1994). Pennington Wastewater Treatment Scheme Application For Discharge Consent Appendix 5 Hydrographic Studies.
- Ltd, S. S. (1994). Pennington Wastewater Treatment Scheme Application For Discharge Consent Appendix 6 Tidal and Pollution Modelling Studies.
- Ltd, S. S. (1994). Data Review of Coastal UWWTD Schemes with Temporary or Deemed Consents Bembridge.
- Ltd, S. S. (1994). Data Review of Coastal UWWTD Schemes with Temporary or Deemed Consents Ventnor.
- Ltd, S. S. (1994). Bognor Regis Littlehampton Long Sea Outfalls Initial Water Quality Modelling Study.
- Ltd, S. S. (1994). Data Review of Coastal UWWTD Schemes with Temporary or Deemed Consents Hastings.
- Ltd, S. S. (1994). Urban Wastewater Treatment Directive Portobello Wastewater Treatment Works Scheme S1071 Stage 1 Report Appendix J Marine Water Quality Modelling Study.
- Ltd, S. S. (1994). Additional Oceanographic Fieldwork at Portobello.
- Ltd, S. S. (1994). Pennington Wastewater Treatment Scheme Application for Discharge Consent Overview Report.
- Ltd, S. S. (1994). Water Quality Modelling Study Bexhill-Hastings LSO Interim Report.
- Ltd, S. S. (1994). Regional Marine Model Review.
- Ltd, S. S. (1994). River Ouse Study Vol IV Hydrology of the River Ouse Basin Model Setup and Calibration.
- Ltd, S. S. (1994). River Ouse Water Quality Study Vol V Investigations using Water

- Quality Modelling.
- Ltd, S. S. (1995). Review of the Oceanography in the Vicinity of Brighton Sussex.
- Ltd, S. S. (1995). Oceanographic Surveys in the Vicinity of Sandown Isle of Wight Volume 1.
- Ltd, S. S. (1995). Oceanographic Surveys in the Vicinity of Bognor Regis West Sussex Volume 1.
- Ltd, S. S. (1995). Data Review of Coastal UWWTD Schemes with Current Consents Cowes.
- Ltd, S. S. (1995). Data Review of Coastal UWWTD Schemes with Current Consents. Norton.
- Ltd, S. S. (1995). Data Review of Coastal UWWTD Schemes with Current Consents. Ryde.
- Ltd, S. S. (1995). Data Review of Coastal UWWTD Schemes with Current Consents Woodvale and Gurnard.
- Ltd, S. S. (1995). UWWTD Newhaven/Seaford Enhancement Scheme Water Quality Modelling Study.
- Ltd, S. S. (1995). Review of the Oceanography in the Vicinity of Hastings and Bexhill East Sussex.
- Ltd, S. S. (1995). Additional Drogue Tracking Investigations at Hastings East Sussex #Appendum to Report 94/2/914.
- Ltd, S. S. (1995). Information to Support Deemed to full Consent Application Littlehampton Report No. 4 Oceanographic Overview.
- Ltd, S. S. (1995). Information to Support Deemed to Full Consent Application Bognor Regis and Littlehampton Long Sea Outfalls Appendix II Hydrodynamic Model and Calibration and Verification.
- Ltd, S. S. (1995). Urban Wastewater Treatment Directive IRIS Scheme Preliminary Water Quality Modelling Study.
- Ltd, S. S. (1995). Iris Scheme Calibration and Verification of Hydrodynamic model for Sandown LSO Addendum 125m Grid Model.
- Ltd, S. S. (1995). Regional Wind Study.
- Ltd, S. S. (1996). Pennington Long Sea Outfall Improvement Scheme Initial Dilution and Secondary Dispersion Study.
- Ltd, S. S. (1996). Environmental Assessment of Dredging Activities Associated with the Construction of Proposed Sandown Long Sea Outfall Scoping Study.
- Ltd, S. S. (1996). Information to Support NRA Consent Application Sandown Long Sea Outfall Report No. 4 Oceanographic Overview.
- Ltd, S. S. (1996). HNDA Comprehensive Studies Oceanographic Surveys 1996.
- Ltd, S. S. (1996). Sandown Long Sea Outfall Appendix III Hydrodynamic Model Calibration and Verification.
- Ltd, S. S. (1996). Eastbourne Long Sea Outfall Hydrodynamic Model Calibration and Verification Report.
- Ltd, S. S. (1996). Worthing/Shoreham Long Sea Outfall Hydrodynamic Model and Calibration and Verification.
- Ltd, S. S. (1996). Information to Support NRA Consent Application Sandown Long Sea Outfall Report 4a Oceanographic Survey Report Addendum.
- Ltd, S. S. (1996). Bognor Regis Littlehampton LSO's UWWTD Water Quality Modelling Study.
- Ltd, S. S. (1996). Bexhill-Hastings LSO Appendix II Hydrodynamic Model Calibration and Verification.
- Ltd, S. S. (1996). Initial Dilution Studies Queenborough Wastewater Treatment

- Works.
- Ltd, S. S. (1997). A Review of the Mathematical Modelling Studies Carried Out to simulate Wastewater Discharges from the Proposed Langley Point Outfall.
- Ltd, S. S. (1997). UPM Study North Coast Isle of Wight.
- Ltd, S. W. W. S. (1992). Salcombe Marine Scheme. Scheme No. 4988 Report no.1 Oceanographic Overview.
- Ltd, S. W. W. S. (1992). Salcombe Marine Scheme. Scheme No. 4988 Report no.2 Information on Plume Behaviour.
- Ltd, S. W. W. S. (1992). Salcombe Marine Scheme. Scheme No. 4988 Report no. 3 Predictive Models.
- Ltd, S. W. W. S. (1992). Salcombe Marine Scheme. Scheme No. 4988 Report no. 4 Tracer Studies.
- Ltd, S. W. W. S. (1992). Salcombe Marine Scheme. Scheme No. 4988 Report no.5b Environmental Assessment.
- LTD., A. H. [Study of tides and currents affecting seaweed dispersal along the Sussex coast near Worthing]. <u>Source:</u>; <u>Hydrographic Journal</u>, <u>No.50</u>, p.39.; 1988.
- LTD., M. C. Energy industry metocean data around the U.K. <u>Source:</u>; <u>Department of Energy, Offshore Technology Report, OTH 86 227, 20pp. & appendices A-F.</u>; 1986.
- LYNCH, D. R. Tidal modeling. <u>Source:</u>; pp.294-304 in, <u>The Coastal Ocean</u>

 <u>Prediction System program: understanding and managing our coastal ocean,</u>

 <u>Volume II: Overview and invited papers. New Orleans: University of New Orleans.</u> 353pp.; 1990.
- LYNCH, D. R. and F. E. WERNER Three-dimensional velocities from a finite-element model of English Channel/Southern Bight tides. <u>Source: pp.183-200 in, Tidal hydrodynamics, [ed.B.B.Parker]</u>. <u>New York: John Wiley & Sons.</u> 883pp.; 1991.
- Lynch, D. R. and F. E. Werner Three-dimensional hydrodynamics on finite elements. Part 2: Non-linear time-stepping model. <u>Source: International Journal for Numerical Methods in Fluids; vol. 12, no. 6, pp. 507-533; 1991</u>.
- LYNCH, D. R. E. and W. G. E. GRAY Tidal flow forum. [Papers presented at the forum, Sixth International Conference at Laboratorio Nacional de Engenharia Civil and Universidade Tecnica de Lisboa, Portugal, 1986]. Source: ;

 Advances in Water Resources, 10 [3], 114-148.; 1987.
- MACMILLAN, D. H. The hydrography of the Solent and Southampton Water. <u>Source:</u> ; pp.51-65 in, A survey of Southampton and its region. [Prepared for British <u>Association meeting, Southampton, 26 Aug 2 Sep 1964]</u>, [ed. F.J.Monkhouse] . Southampton: Southampton University Press. 349pp.
- MADDOCK, L. A STATISTICAL ANALYSIS OF SOME TRENDS IN SEA TEMPERATURE AND CLIMATE IN THE PLYMOUTH AREA IN THE LAST 70 YEARS. <u>Source: Marine Biological Association of the United Kingdom.</u> Journal; 57(2): 317-338, 1977.
- Maddock, L. and R. D. Pingree Numerical simulation of the Portland tidal eddies.

 <u>Source: Estuarine and Coastal Marine Science; 6(4), pp. 353-363; 1978, illus., Abs., refs. (1 in Ger.)</u>.
- Maddock, L. and R. D. Pingree Mean heat and salt budgets for the eastern English Channel and Southern Bight of the North Sea. <u>Source: Marine Biological Association of the United Kingdom. Journal; vol. 62, no. 3, pp. 559-575; 1982</u>.
- MADDRELL, R., B. OSMOND, et al. Review of some 30 years beach replenishment

- experience at Dungeness nuclear power station, UK. <u>Source: ; pp.3548-3563 in, Coastal Engineering 1994. Volume 3: Proceedings of the twenty-fourth international conference, [ed.B.L.Edge] . New York: American Society of Civil Engineers. 3672pp. [in 3 Vols].</u>
- MAILLARD, C. Atlas hydrologique de l'Atlantique nord-est. <u>Source:</u>; <u>Brest:</u> <u>IFREMER. 32pp. & 133pls.</u>; <u>1986</u>.
- MANOHA, B., F. LEPEINTRE, et al. Le modele MITHRIDATE pour les ecoulements tridimensionnels: de nouvelles perspectives pour les etudes d'environnement. Source: ; Paper D8, 8pp. in, OSATES: Ocean Space Advanced Technologies European Show, 24-27 September 1991, Brest, France: proceedings. Brest: IFREMER. Various pagination in loose leaf binder. [In French, English abstract].
- Mardell, G. T. and J. Galloway An intercomparison of dual H.F. long range radar data with in situ current measurements. <u>Source: OFFSHORE TECHNOL.</u> <u>REP. DEP. ENERGY (G.B.); Incl. appendices.; P. DEP. ENERGY (G.B.)58 pp; 1989</u>.
- Mardell, G. T. and R. D. Pingree Half-Wave Rectification of Tidal Vorticity Near Headlands as Determined From Current Meter Measurements. <u>Source:</u> Oceanologica Acta; VOL. 4, NO. 1, pp. 63-68; 1981.
- MARIETTE, V. and B. L. CANN Simulation of the formation of Ushant thermal front. Source: ; Continental Shelf Research, 4 [6], 637-660.; 1985.
- Mauvais, J. L. The role of hydrodynamics in environmental studies. The case of tidal seas.
- Role de l'hydrodynamique dans les etudes d'environnement. Cas des mers a maree.

 <u>Source: Oceanologica Acta; vol. sp.iss., no. 11, pp. 29-46; 1991;</u>
 ((PROCEEDINGS OF THE INTERNATIONAL SYMPOSIUM ON

 <u>ENVIRONMENT OF EPICONTINENTAL SEAS, LILLE, 20-22 MARCH 1990.)</u>
 [ACTES DE COLLOQUE INTERNATIONAL SUR L'ENVIRONNEMENT DES

 <u>MERS EPICONTINENTALES, LILLE, 20-22 MARS 1990.]; Chamley, H.</u>
 (ed.)).
- MAY, V. Replenishment of resort beaches at Bournemouth and Christchurch, England. <u>Source:</u>; <u>Journal of Coastal Research, Special Issue No.6, 11-15.</u>; 1990.
- Maze, R. Generation and propagation of non-linear internal waves induced by the tide over a continental slope. <u>Source: Continental Shelf Research; vol. 7, no. 9, pp. 1079-1104; 1987</u>.
- Maze, R., Y. Camus, et al. [Formation of ocean surface thermal gradients, over a slope, by interaction between internal waves and mixing due to a vent.]
- Formation de gradients thermiques a la surface de l'ocean, au-dessus d'un talus, par interaction entre les ondes internes et le melange du au vent. Source: J. CONS. CIEM; vol. 42, no. 3, pp. 221-240; 1986.
- MAZE, R., P. GARREAU, et al. Campagne ONDINE 85 exploitation des mesures physiques en liaison avec les modeles theoriques. <u>Source:</u>; <u>Service Hydrographique et Oceanographique de la Marine, Rapport d'Etude No. 006/90, 140pp.</u>; 1990.
- Maze, R. and J. Y. Le Tareau Interaction between internal tides and energetic fluxes across the atmosphere-ocean interface over a continental shelf break. Source: Journal of Marine Research; vol. 48, no. 3, pp. 505-541; 1990.
- McCabe, J. C. and P. U. Polytechnic of the South West Observations of estuarine turbulence and floc size variations. <u>Source:</u> ; 213 pp; 1991.

- MCGLYNN, R. Regional economic impact of the Severn barrage. Source: ; pp.285-298 in, Developments in tidal energy. Proceedings of the third conference on tidal power organised by the Institution of Civil Engineers, London, 1989.

 London: Thomas Telford. 334pp.
- MCLAREN, P., M. B. COLLINS, et al. Sediment dynamics of the Severn Estuary and inner Bristol Channel. <u>Source: Geological Society. Journal; Journal of the Geological Society</u>, 150 [3], 589-603.; 1993.
- McLaverty, A. (1993). Experiences of Offshore Energy Developments in the Celtic Sea. Environmental awareness and offshore energy developments, Dublin, Department of Civil Structural and Environmental Engineering Trinity College Dublin.
- McManus, J. P. and D. Prandle Comparisons between observations and model simulations of dissolved trace metal concentrations in the southern North Sea. Source: Marine Pollution Bulletin; vol. 28, no. 7, pp. 451-455; 1994.
- Metoc (2000). Weatherlees WWTW Initial Dilution Calculations for Secondary Treatment.
- Mettam, C. The intertidal ecosystem. <u>Source:</u>; pp. 87-108; 1980; (AN ENVIRONMENTAL APPRAISAL OF TIDAL POWER STATIONS: WITH PARTICULAR REFERENCE TO THE SEVERN BARRAGE; Shaw, T.L. (ed.)).
- Mettam, C. Stratification of water in the Severn Estuary: photographic evidence. Source: Bristol Naturalists' Society. Proceedings; 37, 99-103; 1979.
- MICHEL, P., B. AVERTY, et al. Evaluation du flux d'arsenic dissous et particulaire dans le detroit du Pas de Calais [FLUXMANCHE]. Source: ; p.37 in,
 Symposium Manche/Channel Symposium, 2-4 Septembre, 1992, IFREMER
 Centre de Brest, France, organised by IFREMER and INSU. Abstracts.
 Plouzane, France: IFREMER. 64pp.
- Michel, P., B. Averty, et al. (1993). "Evaluation of Dissolved and Particulate Arsenic Flux in the Dover Strait (Fluxmanche Program)." Oceanologica Acta 16(5-6): 585-591.
- Miles, G. V. and D. G. Webb Influence of Severn Barrage on the tidal regime.

 Source: ; pp. 37-46; 1980; (AN ENVIRONMENTAL APPRAISAL OF TIDAL POWER STATIONS: WITH PARTICULAR REFERENCE TO THE SEVERN BARRAGE; Shaw, T.L. (ed.)).
- Miller, A. E. Seasonal Investigations of Dissolved Organic Carbon Dynamics in the Tamar Estuary, U.K. <u>Source: Estuarine, Coastal and Shelf Science; VOL. 49, NO. 6; Academic Press, pp. 891-908; 1999</u>.
- MILLER, A. E. J. and R. F. C. MANTOURA Investigation of dissolved organic carbon in the Tamar Estuary, using high-temperature catalytic oxidation and persulphate-promoted ultraviolet photo-oxidation techniques. Source:; In, UK Oceanography 92. Challenger Society conference held University of Liverpool, 21-25 September, 1992. Programme and abstracts of papers. Wormley: Challenger Society for Marine Science. Various pagination.
- MILLIGAN, S. P. Marine environment data inventory for the Bay of Biscay, Celtic Sea and west of Ireland, March-July 1980, 1983 and 1986. Source: ; Ministry of Agriculture, Fisheries and Food, Directorate of Fisheries Research, Lowestoft, Fisheries Research Data Report, No. 17, 32pp.; 1989.
- Millward, G. E., G. A. Glegg, et al. Zn and Cu removal kinetics in estuarine waters. Source: Estuarine, Coastal and Shelf Science; vol. 35, no. 1, pp. 37-54; 1992.
- MILNE, R. Tidal power ruffles feathers. <u>Source: New Scientist; New Scientist, 118 [1614]</u>, 38-39.; 1988.

- MILNE, R. Testing the ground for the Severn's tidal power. <u>Source:</u>; <u>New Scientist</u>, <u>115 [1579]</u>, p.35.; <u>1987</u>.
- Mohd. Nasir, S., A. Camerlengo, et al. (1996). "Numerical Simulation of the M2 Tide of the Bristol Channel." <u>Jurnal Fizik Malaysia</u> **17**(1/2): 45-52.
- MOON, R. H. The local authorities' view of the Severn barrage. <u>Source:</u>; pp.299-306 in, <u>Developments in tidal energy. Proceedings of the third conference on tidal power organised by the Institution of Civil Engineers, London, 1989. <u>London: Thomas Telford. 334pp.</u></u>
- MOORHEAD, H. J., R. POTTS, et al. Update on Severn Barrage project studies.

 <u>Source:</u>; pp.231-243 [& discussion: 257-261] in, Tidal power: trends and developments, [ed R.Clare, R.Price, B.Madge, C.J.A.Binnie and E.A.Wilson]. London: Thomas Telford. 332pp.; 1992.
- MORIN, P., O. CONAN, et al. Shelf-sea tidal fronts: Armorican shelf and Celtic Sea thermal fronts. Source: ; Oceanis, Paris, 20 [6], 21-43. [In French, English abstract]; 1994.
- Morris, A. W., A. J. Bale, et al. Chemical Variability in the Tamar Estuary, South-West England. <u>Source: Estuarine, Coastal and Shelf Science; vol. 14, no. 6, pp. 649-661; 1982.</u> A. J. H. BALE, R.J.M., Swets Blackwell Ltd.
- Morris, A. W., D. H. Loring, et al. Particle Dynamics, Particulate Carbon, and the Oxygen Minimum in an Estuary. <u>Source: Oceanologica Acta; vol. 5, no. 3, pp.</u> 349-353; 1982.
- Morris, A. W., R. F. C. Mantoura, et al. Very low salinity regions of estuaries: important sites for chemical and biological reactions. <u>Source: Nature;</u> 274(5672), 678-680; 1978.
- Morton, K. M. Bangor Outfall Study Stage 1 Mathematical Modelling and Environmental Impact.
- MUIRHEAD, S. J. The environmental effects of tidal energy. <u>Source:</u>; <u>Harwell,</u> Oxon: ETSU for the Department of Energy. ETSU-L-31, [11pp.] .; 1990.
- Murphy, C. M., P. Moore, et al. Short-arc calibration of the TOPEX/POSEIDON and ERS 1 altimeters utilizing in situ data. <u>Source: J G R: Journal of Geophysical Research: Oceans; VOL. 101, NO. C6, pp. 14191-14200; 1996</u>.
- MURRAY, A. J. The provision of marine sediments for beach recharge. <u>Source:</u>; pp.283-290 in, <u>Coastal zone planning and management</u>, [ed.M.G.Barrett]. <u>London: Thomas Telford. 327pp.</u>; 1992.
- MURRAY, J. W. A METHOD OF DETERMINING PROXIMITY OF MARGINAL SEAS TO AN OCEAN. Source: Marine Geology; 22(2): 103-119, October 1976.
- Murray, J. W., J. W. Weston, et al. Sedimentary indicators of water movement in the Western Approaches to the English Channel. <u>Source: Continental Shelf Research; vol. 1, no. 4, pp. 339-352; 1983</u>. J. F. S. WESTON, S., Swets Blackwell Ltd.
- Muskananfola, M. R. The influence of biological, sedimentological and physical factors on sediment stability in intertidal waters. <u>Source:</u>; <u>Southampton University.</u> 296p. (Thesis); 1994.
- Myrhaug, D. (1990). "A Generalized Specification for (Depth-Varying) Eddy Viscosity in Tidal Flows." <u>International Journal of Engineering Fluid Mechanics</u> **3**(4): 445-464.
- Myrhaug, D. and O. H. Slaattelid Bottom shear stresses and velocity profiles in stratified tidal planetary boundary layer flow from similarity theory. <u>Source:</u> <u>Journal of Marine Systems; VOL. 14, NO. 1-2, pp. 167-180; 1998</u>.
- Natural Environment Research Council, S. U. The Solent estuarine system. An

- assessment of present knowledge. <u>Source:</u>; <u>Nat. Environ. Res. Counc.</u> <u>Publs., Ser. C, (no. 22)., 104 p., Publ. by: Nat. Environ. Res. Counc.;</u> <u>Swindon (UK).</u>; <u>1980</u>.
- NB, W. and D. C. E. Univ. Southampton, UK The tidal hydraulics of the Solent and its estuaries. Source: ; Pentech Press Ltd.; London (UK); 1975; (Pollution criteria for estuaries. Proceedings of the conference held at the University of Southampton, July 1973; Helliwell, P. R. ;Bossanyi, J.).
- NECE, R. E. and R. A. FALCONER Hydraulic modelling of tidal circulation and flushing in coastal basins. <u>Source:</u>; <u>Proceedings of the Institution of Civil Engineers</u>, <u>Part 1</u>, <u>86 [October]</u>, <u>913-935.</u>; <u>1989</u>.
- Nelson-Smith, A. and S. E. Shackley Bibliography of the physical and biological features of the eastern English Channel together with various other topics related to coastal and offshore activities necessary in the construction of a fixed-link Channel crossing. Source: ; 10p. (Unpublished mimeographed bibliography); 1985.
- NEVES, R., A. DOS SANTOS, et al. Development of a 3-D prognostic primitive equation model. <u>Source:</u>; <u>pp.B-51 B-64 in, Ocean Margin EXchange:</u> <u>OMEX. First Annual Report [August 1994]</u>. <u>Brussels: Universite Libre de Bruxelles.</u> Various pagination. [Unpublished manuscript].
- New, A. L. and K. R. Dyer On the generation of lateral internal waves by a surface seiche in a partially mixed estuary. <u>Source: Estuarine, Coastal and Shelf Science; vol. 24, no. 4, pp. 557-566; 1987.</u>
- NEW, A. L. and K. R. DYER Internal waves and mixing in stratified estuarine flows. Source: ; pp.239-254 in, Physical processes in estuaries, [ed.J.Dronkers & W.Van Leussen] . Berlin: Springer Verlag. 560pp.; 1988.
- New, A. L. and D. Smythe-Wright Aspects of the circulation in the Rockall Trough. Source: Continental Shelf Research; VOL. 21, NO. 8-10, pp. 777-810; 2001.
- Newlands, A. G. and F. E. C. BHRA, London (UK) Developments in hydrographic data collection from coastal power station sites. Source: ; pp. 275-290; 1986; (PAPERS PRESENTED AT THE INTERNATIONAL CONFERENCE ON MEASURING TECHNIQUES OF HYDRAULICS PHENOMENA IN OFFSHORE, COASTAL AND INLAND WATERS. LONDON, ENGLAND: 9-11 APRIL, 1986).
- Ng, B. The prediction of nearshore wind-induced surface currents from wind velocities measured at nearby land stations. <u>Source: Journal of Physical Oceanography; vol. 23, no. 8, pp. 1609-1617; 1993</u>.
- NG, B. and D. NEWMAN Functional representation of surface velocities derived from OSCR measurements. Source: ; In, Oceanography 92. Challenger Society conference held University of Liverpool, 21-25 September 1992. Programme and abstracts of papers. Wormley: Challenger Society for Marine Science. Various pagination.
- Nguyen, K. D. and A. Ouahsine 2D Numerical study on tidal circulation in Strait of Dover. Source: Journal of Waterway, Port, Coastal, and Ocean Engineering; VOL. 123, NO. 1, pp. 8-15; 1997.
- Nicholls, R. J. and N. B. Webber The past, present and future evolution of Hurst Castle Spit, Hampshire. <u>Source: Progress in Oceanography; Special issue: Hydrodynamic, sedimentary consequences of sea-level change.</u>; vol. 18, no. 1-4, pp. 119-137; 1987.
- NICOL, D. A. C. and N. R. C. BIRKETT Optimal control for the Severn Barrage.

 <u>Source:</u>; Central Electricity Generating Board, Technology Planning &

- Research Division, Marchwood Engineering Laboratories, TPRD/M/1522/N85, 8pp.; 1985.
- Nielsen, S. P. A box model for north-east Atlantic coastal waters compared with radioactive tracers. <u>Source: Journal of Marine Systems; VOL. 6, NO. 5-6, pp. 545-560; 1995.</u>
- Nihoul, J. C. J., E. Deleersnijder, et al. Modelling the general circulation of shelf seas by 3D k- epsilon models. <u>Source: Earth Science Reviews; vol. 26, no. 3, pp.</u> 163-189; 1989.
- Nihoul, J. C. J. and S. Djenidi Perspective in three-dimensional modelling of the marine system. Source: Elsevier Oceanography Series; 11 ref.; Oxford, New York NYvol. 45, pp. 1-33; 1987; (THREE DIMENSIONAL MODELS OF MARINE AND ESTUARINE DYNAMICS; Nihoul, J.C.J.; Jamart, B.M. (eds.)).
- Nihoul, J. C. J., S. Djenidi, et al. Mathematical visualization of the general circulation. Source: ; ICES: COPENHAGEN (DENMARK): Only avail. from the author., 15 pp; 1989.
- Norris, S. W. Near-surface sea temperatures in coastal waters of the North Sea, English Channel and Irish Sea Volume II. Source: Sci. Ser. Data Rep. Cent. Environ. Fish. Aquac; no. 40, 31 pp; 2001, Centre for Environment, Fisheries & Aquaculture Science (CEFAS); CEFAS; Lowestoft (UK) SE CEFAS. Science Series Data Reports No 40.
- Nunny, R. S. Lyme Bay environmental study. Volume 2. The physical environment: Sediments. Source: ; London: Kerr-McGee Oil. [98p.].; 1995.
- Nunny, R. S. Lyme Bay environmental study. Volume 1. The physical environment: Hydrography. <u>Source:</u>; <u>London: Kerr-McGee Oil. [61p.].</u>; 1995.
- NUTTALL, N. Mersey favoured over the Severn. <u>Source:</u>; <u>The Times, 21 November, p.7.; 1989</u>.
- O'Brien, D. J., R. J. S. Whitehouse, et al. The cyclic development of a macrotidal mudflat on varying timescales. <u>Source: Continental Shelf Research; VOL. 20, NO. 12-13, pp. 1593-1619; 2000</u>.
- O'CONNOR, B. A. Prediction of seabed sand waves. <u>Source:</u>; pp.321-338 in, <u>Computer modelling of seas and coastal regions, [ed.P.W.Partridge].</u>
 <u>Southampton: Computational Mechanics Publications/Elsevier Applied Science.</u> 524pp.; 1992.
- ODUYEMI, K. Statistical properties of turbulence in estuaries. Source:; pp.173-179 in, Estuarine water quality management: monitoring, modelling and research, [ed.W.Michaelis]. Berlin: Springer Verlag. 478pp.; 1990 SE [Coastal and Estuarine Studies, 36].
- Oduyemi, K. Sediment transport in the Tamar Estuary. <u>Source: Advances in Limnology; Referred to also as Archiv fuer Hydrobiologie. Spec. issue: Ergebnisse der Limnologie.: SCHWEIZERBART'SCHE
 VERLAGSBUCHHANDLUNG: STUTTGART (FRG); no. 47, pp. 485-490;
 1996; (SUSPENDED PARTICULATE MATTER IN RIVERS AND ESTUARIES. PROCEEDING OF AN INTERNATIONAL SYMPOSIUM; Kausch, H.; Michaelis, W. (eds.)).</u>
- Officer, C. B. Physical oceanography of estuaries (and associated coastal waters). Source: ; John Wiley & Sons, New York, 477 pp; 1976, illus., indexes, No abs., numerous refs. (Some in Fr.; Ger.), John Wiley [Chichester].
- OLESEN, K. W., W. R. PARKER, et al. Field, laboratory and mode feasibility of a tidal barrage in a muddy hypertidal estuary. Source: ; pp.279-295 [& discussion: 297-299] in, Tidal power: trends and developments, [ed R.Clare,

- R.Price, B.Madge, C.J.A.Binnie and E.A.Wilson] . London: Thomas Telford. 332pp.; 1992.
- Orbi, A. and J.-C. Salomon Tidal dynamics in the vicinity of the Channel Islands. Dynamique de maree dans le golfe normand-breton. <u>Source: Oceanologica Acta;</u> vol. 11, no. 1, pp. 55-64; 1988.
- Orford, J. D., R. W. G. Carter, et al. The relationship between the rate of mesoscale sea-level rise and the rate of retreat of swash-aligned gravel-dominated barriers. <u>Source: Marine Geology; VOL. 124, NO. 1-4, pp. 177-186; 1995.</u>
- OSBORNE, M. J. OSCR and Interocean S4 current measurements in Poole Bay. Source: Underwater Technology; Underwater Technology, 17 [1], 10-18.; 1991.
- Osborne, P. D. and C. E. Vincent Dynamics of large and small scale bedforms on a macrotidal shoreface under shoaling and breaking waves. <u>Source: Marine Geology; vol. 115, no. 3-4, pp. 207-226; 1993</u>.
- Osborne, P. D. and C. E. Vincent Vertical and horizontal structure in suspended sand concentrations and wave-induced fluxes over bedforms. <u>Source: Marine Geology; VOL. 131, NO. 3-4; ELSEVIER SCIENCE B.V., pp. 195-208; 1996.</u>
- OSMENT, J. Numerical modelling of the Severn Estuary. <u>Source:</u>; pp.133-144 in, <u>Hydraulic and environmental modelling: coastal waters, Volume 1, [ed.R.A.Falconer, S.N.Chandler-Wilde & S.Q.Liu]. Vermont, USA: Ashgate Publishing Company. 539pp.; 1992, Ashgate [Aldershot].</u>
- OTTO, S. Offshore sand banks and their role in coastal sedimentary processes: the Welsh coast of the outer Severn estuary, SW Britain. Source: jn: BENNETT, MR & DOYLE, P [Eds]: Issues in environmental geology: a British perspective; Pages 333-380; Year 1998, The Geological Society [Bath].
- OWENS, N. J. P. and C. S. LAW Natural variations in 15N content of riverine and estuarine sediments. <u>Source: Estuarine, Coastal and Shelf Science; Estuarine</u> Coastal and Shelf Science, 28 [4], 407-416.; 1989.
- Paphitis, D., A. F. Velegrakis, et al. Laboratory investigations into the threshold of movement of natural sand-sized sediments under unidirectional, oscillatory and combined flows. <u>Source: Sedimentology; VOL. 48, NO. 3, pp. 645-659; 2001</u>,; Blackwell Science Ltd.
- Park, J. K. and A. James Mass flux estimation and mass transport mechanism in estuaries. <u>Source: Limnology and Oceanography; vol. 35, no. 6, pp. 1301-1313; 1990.</u>
- PARK, J. K. and A. JAMES Mass flux estimation and mass transport mechanics in estuaries. Source: ; Limnology and Oceanography, 35 [6], 1301-1313.; 1990.
- parker, K. and K. Perry HF radar stakes further claims as viable remote sensor. Source: Sea Technology; vol. 32, no. 5, pp. 13-15, 16; 1991.
- PARKER, R. and R. KIRBY Cohesive sediment dynamics and sedimentation in the Severn Estuary and inner Bristol Channel CONFERENCE NUMBER #77-0430 DATES: 26 SEPTEMBER TO 26 SEPTEMBER 1977. Source:

 Geological Society. Journal; CONFERENCE ABSTRACT; Issue 135/4; Page 68; Year 1978.
- Parker, W. R. Observations on fine sediment transport phenomena in turbid coastal environments. <u>Source: Continental Shelf Research; vol. 7, no. 11-12, pp. 1285-1293; 1987; (DYNAMICS OF TURBID COASTAL ENVIRONMENTS. (EBSA 16th ANNUAL SYMPOSIUM); Uncles, R.J. (ed.))</u>.
- PARTRIDGE, P. W. and C. A. BREBBIA Effluent transport on the Solent by the boundary element dual reciprocity method. <u>Source:</u>; pp.463-474 in, Computer

- modelling of seas and coastal regions, [ed.P.W.Partridge]. Southampton: Computational Mechanics Publications/Elsevier Applied Science. 524pp.; 1992.
- PARTRIDGE, P. W. E. Computer modelling of seas and coastal regions.
 [Proceedings of International Conference on Computer Modelling of Seas and Coastal Regions and Boundary Elements and Fluid Dynamics, Southampton, U.K., April 1992]. Source: ; Southampton: Computational Mechanics
 Publications/Elsevier Applied Science. 524pp.; 1992.
- Paterson, D. M., R. M. Crawford, et al. Subaerial exposure and changes in the stability of intertidal estuarine sediments. <u>Source: Estuarine, Coastal and Shelf Science; vol. 30, no. 6, pp. 541-556; 1990</u>.
- Pattiaratchi, C., A. James, et al. Island wakes and headland eddies: A comparison between remotely sensed data and laboratory experiments. <u>Source: J G R: Journal of Geophysical Research: Oceans | Journal of Geophysical Research</u>; vol. 92, no. C1, pp. 783-794; 1987.
- Pedersen, F. B. The oceanographic and biological tidal cycle succession in shallow sea fronts in the North Sea and the English Channel. <u>Source: Estuarine, Coastal and Shelf Science; VOL. 38, NO. 3, pp. 249-269; 1994.</u>
- PENNYCUICK, L. A TIME-VARYING TEMPERATURE MODEL OF MIXING IN THE ENGLISH CHANNEL. <u>Source: Marine Biological Association of the United Kingdom</u>. Journal; 55(4): 975-992, November 1975.
- PENNYCUICK, L. TRANSFER OF HEAT, FRESH WATER AND NUTRIENTS THROUGH THE SEASONAL THERMOCLINE. <u>Source: Marine Biological Association of the United Kingdom. Journal</u>; 55(2): 261-274, May 1975.
- Perianez, R. (1998). "A three dimensional sigma-coordinate model to simulate the dispersion of radionuclides in the marine environment: application to the Irish Sea." <u>Ecological Modelling</u> **114**(1): 59-70.
- Perianez, R. (2000). "Modelling the tidal dispersion of Cs-137 and Pu-239, Pu-240 in the English Channel." Journal of Environmental Radioactivity **49**(3): 259-277.
- Perianez, R. and A. J. Elliott (2002). "A particle-tracking method for simulating the dispersion of non-conservative radionuclides in coastal waters." <u>Journal of Environmental Radioactivity</u> **58**(1): 13-33.
- Perianez, R. and J. Reguera A numerical model to simulate the tidal dispersion of radionuclides in the English Channel. <u>Source: Journal of Environmental Radioactivity; vol. 43, no. 1, pp. 51-64; 1999</u>.
- Pescod, R. W., R. W. Saunders, et al. Sea surface temperature images from Advanced Very High Resolution Radiometer (AVHRR) data. <u>Source:</u> <u>Meteorological Magazine; vol. 115, no. 1371, pp. 318-324; 1986.</u>
- PETTY, D. J. and A. MACDONALD Turbine generators for the Severn barrage.

 Source: ; pp.59-73 in, Developments in tidal energy. Proceedings of the third conference on tidal power organised by the Institution of Civil Engineers,

 London, 1989. London: Thomas Telford. 334pp.
- Phillips, A. J. Distribution of chemical species. <u>Source:</u>; <u>Nat. Environ. Res. Counc. Publs.</u>, <u>Ser. C, (no. 22).</u>, <u>In: The Solent estuarine system. An assessment of present knowledge.</u>, <u>p. 44-61.</u>, <u>Natural Environment Research Council</u>, <u>Swindon (UK).</u>; <u>1980.</u>
- PHILLIPS, R. L. Analysis of non-linear tidal propagation using a finite element hydrodynamic numerical model. <u>Source:</u>; <u>University College of Swansea</u>, Department of Earth Sciences, Ph.D.Thesis. Various pagination.; 1993.
- Pilgrim, D. A. Measurement and estimation of the extinction coefficient in turbid

- estuarine waters. <u>Source: Continental Shelf Research; vol. 7, no. 11-12, pp. 1425-1428; 1987; (DYNAMICS OF TURBID COASTAL ENVIRONMENTS. (EBSA 16th ANNUAL SYMPOSIUM); Uncles, R.J. (eds.))</u>.
- Pilgrim, D. A. and J. Aiken Measurement of the optical diffuse attenuation coefficient. Source: Hydrographic Journal; no. 54, pp. 23-27; 1989.
- PINGREE, R. and L. MADDOCK The tidal physics of headland flows and offshore tidal bank formation. <u>Source: Marine Geology; Issue 32/3-4; Pages 269-289; Year 1979.</u>
- PINGREE, R. D. TIDAL RESIDUALS IN THE ENGLISH CHANNEL. <u>Source: Marine Biological Association of the United Kingdom. Journal</u>; 57(2): 339-354, 1977.
- Pingree, R. D. The advance and retreat of the termocline on the continental shelf.

 <u>Source: Marine Biological Association of the United Kingdom. Journal; vol. 55, pp. 965-974; 1975</u>.
- Pingree, R. D. Baroclinic eddies bordering the Celtic Sea in late summer. <u>Source:</u>
 <u>Marine Biological Association of the United Kingdom. Journal; 59(3), 689-698; 1979.</u>
- PINGREE, R. D. TURBULENT CONVERGENT TIDAL FRONTS. <u>Source: Marine Biological Association of the United Kingdom. Journal; 54(2): 469-479, May 1974.</u>
- Pingree, R. D., F. T. Banner, et al. Physical oceanography of the Celtic Sea and English Channel. Source: ; Elsevier oceanography series. Amsterdam, Oxford, New York NY, (no. 24B), In: The north-west European shelf seas: the sea bed and the sea in motion. 2. Physical and chemical oceanography, and physical resources. , p. 415-466, Publ. by: Elsevier; Amsterdam (Netherlands).; 1980.
- Pingree, R. D. and B. L. Cann Celtic and Armorican slope and shelf residual currents. Source: Progress in Oceanography; vol. 23, no. 4, pp. 303-338; 1989.
- Pingree, R. D. and D. K. Griffiths Tidal friction for semidiurnal tides. <u>Source:</u> Continental Shelf Research; vol. 7, no. 10, pp. 1181-1209; 1987.
- Pingree, R. D. and D. K. Griffiths Currents driven by a steady uniform stress on the shelf seas around the British Isles. <u>Source: Oceanologica Acta; 3(2), 227-236</u>; 1980.
- Pingree, R. D. and D. K. Griffiths The bottom mixed layer on the continental shelf.

 <u>Source: Estuarine and Coastal Marine Science; 5(3), pp. 399-413; 1977, illus., Abs., refs.</u>
- Pingree, R. D., D. K. Griffiths, et al. Quarter diurnal shelf resonances and tidal bed stress in the English Channel. <u>Source: Continental Shelf Research; vol. 3, no. 3, pp. 267-289; 1984.</u>
- Pingree, R. D., D. K. Griffiths, et al. The structure of the internal tide at the Celtic Sea shelf break. <u>Source: Marine Biological Association of the United Kingdom.</u> <u>Journal; vol. 64, no. 1, pp. 99-113; 1984</u>.
- Pingree, R. D. and L. Maddock Rotary currents and residual circulation around banks and islands. Source: Deep-Sea Research; vol. 32, no. 8A, pp. 929-947; 1985.
- Pingree, R. D. and L. Maddock The M SUB-4 tide in the English Channel derived from a non-linear numerical model of the M SUB-2 tide. <u>Source: Deep-Sea Research</u>; 25(1), 53-63; 1978.
- Pingree, R. D. and L. Maddock Tidal eddies and coastal discharge. <u>Source: Marine Biological Association of the United Kingdom. Journal</u>; 57(3), pp. 869-875;

- 1977, illus., Sum., refs.
- Pingree, R. D. and L. Maddock Stokes, Euler and Lagrange aspects of residual tidal transports in the English Channel and the Southern Bight of the North Sea.

 <u>Source: Marine Biological Association of the United Kingdom. Journal; vol. 65, no. 4, pp. 969-982; 1985</u>.
- Pingree, R. D. and G. T. Mardell Coastal tidal jets and tidal fringe development around the Isles of Scilly. <u>Source: Estuarine, Coastal and Shelf Science; vol. 23, no. 5, pp. 581-594; 1986</u>.
- Pingree, R. D. and G. T. Mardell Slope turbulence, internal waves and phytoplankton growth at the Celtic Sea shelf-break. Source: Royal Society of London.

 Philosophical Transactions. Series A. Physical Sciences and Engineering |
 Royal Society of London. Philosophical Transactions. Series A. Mathematical and Physical Sciences; ROYAL SOCIETY: LONDON (UK); SER. Avol. 302, no. 1472, pp. 663-682; 1981; (CIRCULATION AND FRONTS IN CONTINENTAL SHELF SEAS).
- Pingree, R. D. and G. T. Mardell Solitary internal waves in the Celtic Sea. <u>Source: Progress in Oceanography; vol. 14, no. 1-4, pp. 431-441; 1985; (ESSAYS ON OCEANOGRAPHY: A TRIBUTE TO JOHN SWALLOW; Crease, J.;Gould, W.J.;Saunders, P.M. (eds.)) SE Progress in Oceanography, 14, 431-441.</u>
- Pingree, R. D., G. T. Mardell, et al. Celtic Sea and Armorican Current structure and the vertical distributions of temperature and chlorophyll. <u>Source: Continental Shelf Research; vol. 1, no. 1, pp. 99-116; 1982</u>.
- Pingree, R. D., G. T. Mardell, et al. A marginal front in Lyme Bay. <u>Source: Marine Biological Association of the United Kingdom. Journal; vol. 63, no. 1, pp. 9-15;</u> 1983.
- PINGREE, R. D., G. T. MARDELL, et al. The influence of tidal mixing on the timing of the spring phytoplankton development in the Southern Bight of the North Sea, the English Channel and on the northern Armorican Shelf. Source: pp.164-192 in, Tidal mixing and plankton dynamics, [ed.M.J.Bowman, C.M.Yentsch & W.T.Peterson]. Berlin: Springer-Verlag. 502pp.; 1986.
- Pingree, R. D. and A. L. New (1995). Structure, seasonal development and sunglint spatial coherence of the internal tide on the Celtic and Armorican shelves and in the Bay of Biscay. <u>Oceanographic Research Papers</u>. M. P. Bacon, Elsevier Science Inc. **42; Number 2:** 245.
- Pingree, R. D., P. R. Pugh, et al. Summer phytoplankton blooms and red tides along tidal fronts in the approaches to the English Channel. <u>Source: Nature; vol. 258, no. 5537, pp. 672-677; 1975.</u>
- Pingree, R. D., B. Sinha, et al. Seasonality of the European slope current (Goban Spur) and ocean margin exchange. <u>Source: Continental Shelf Research; VOL. 19, NO. 7, pp. 929-975; 1999</u>.
- PINGREE, R. D. e. a. Frederick Russell 2/85, 25 Feb 10 Mar 1985. Cruise Report.

 <u>Source:</u>; <u>Plymouth: Institute of Oceanographic Sciences, Deacon</u>

 <u>Laboratory/Marine Biological Association. [4pp.] [Unpublished manuscript];</u>
 1987.
- Pitt, E. G. A new empirically-based correction procedure for shipborne wave recorder data. <u>Source: Applied Ocean Research; vol. 13, no. 4, pp. 162-174; 1991</u>.
- Pitt, E. G. and I. o. O. S. G. Britain) The application of empirically determined frequency response functions to SBWR data. Source: Institute of Oceanographic Sciences. Deacon Laboratory. Annual Report; no. 259, 82 pp; 1988.

- Player, R. J. H.F. radar surface current measurements in the Dover Strait, June 1990-July 1991. <u>Source: Report of the Proudman Oceanographic Laboratory, Bidston.</u>; no. 25, 103 pp; 1992.
- PLAYER, R. J. OSCR II H.F. radar deployments in the Dover Strait, May 1990 September 1991. Source: ; In, UK Oceanography 92. Challenger Society conference held University of Liverpool, 21-25 September, 1992. Programme and abstracts of papers. Wormley: Challenger Society for Marine Science. Various pagination.
- Pohlmann, T., J. O. Backhaus, et al. Validation of a three dimensional dispersion model for Cs137 in the North European shelf sea. <u>Source: ICES COUNCIL MEETING 1987 (COLLECTED PAPERS); ICES: COPENHAGEN (DENMARK): Only avail. from author.; 12 pp.</u>
- Polytechnic, P. Langstone Harbour Study The Effect of Seweage Effluent on the Ecology of the Harbour.
- PRAAGMAN, N., J. DIJKZEUL, et al. A finite difference simulation model for tidal flow in the English Channel and the southern North Sea. <u>Source:</u>; Advances in Water Resources, 12 [3], 155-164.; 1989.
- Praagman, N., J. Dijkzeul, et al. Simulation of the tidal flow in the English Channel and the southern North Sea by a curvilinear finite difference model. <u>Source:</u> Advances in Water Resources; vol. 12, no. 4, pp. 204-210; 1989.
- Prandle, D. Response of the N.W. European Shelf Sea at subtidal frequencies. Source: Continental Shelf Research; vol. 7, no. 3, pp. 267-284; 1987.
- PRANDLE, D. Flow through the Dover Strait: results from year-long HF radar measurements. Source: ; p.16 in, Symposium Manche/Channel Symposium, 2-4 Septembre, 1992, IFREMER Centre de Brest, France, organised by IFREMER and INSU. Abstracts. Plouzane, France: IFREMER. 64pp.
- PRANDLE, D. Year-long measurements of flow through the Dover Strait by HF Radar and acoustic Doppler current profilers [ADCP]. <u>Source: Oceanologica Acta; Oceanologica Acta</u>, 16 [5/6], 457-468.; 1993.
- Prandle, D. RRS Challenger Cruise 66b/90, 3-17 June 1990. Measuring the flux of contaminants through the Dover Straits. Source: CRUISE REPORT.

 PROUDMAN OCEANOGRAPHIC LABORATORY, BIDSTON.; no. 9, 23 pp; 1990.
- PRANDLE, D. Part 1: Tidal and residual flow through the Dover Strait. Report to the Department of the Environment, PECD 7/8/153, 1/02/90 to 31/03/92. Source: ;

 <u>Birkenhead: Proudman Oceanographic Laboratory. 21pp. & figs. [Unpublished manuscript]</u>; 1993.
- PRANDLE, D. On salinity regimes and the vertical structure of residual flows in narrow tidal estuaries. <u>Source:</u>; <u>Estuarine</u>, <u>Coastal and Shelf Science</u>, <u>20 [5]</u>, <u>615-635.</u>; <u>1985</u>.
- PRANDLE, D. Measuring currents in shallow seas. <u>Source:</u>; p.159 in, XX General <u>Assembly of the International Union of Geodesy and Geophysics, Vienna, 11-24 August 1991: IAPSO Program and Abstracts. Paris: IUGG Publications.</u> 202pp.
- PRANDLE, D. Measuring transports through straits. <u>Source:</u>; pp.197-205 in, <u>Oceanography of Asian marginal seas, [ed.K.Takano]</u>. <u>Amsterdam: Elsevier.</u> 431pp.; 1991 SE [Elsevier Oceanography Series, 54].
- Prandle, D. and A. J. harrison Relating the potential difference measured on a submarine cable to the flow of water through the Strait of Dover. <u>Source:</u> <u>Deutsche Hydrographische Zeitschrift; vol. 28, no. 5, pp. 207-226; 1975.</u>

- Prandle, D., S. G. Loch, et al. Tidal flow through the Straits of Dover. <u>Source: Journal of Physical Oceanography; vol. 23, no. 1, pp. 23-37; 1993.</u>
- Prandle, D. and R. Player Residual currents through the Dover Strait measured by H.F. radar. <u>Source: Estuarine, Coastal and Shelf Science; VOL. 37, NO. 6, pp. 635-653; 1993.</u>
- Pratt, L. and J. Pedlosky Barotropic Circulation around Islands with Friction. <u>Source:</u> Journal of Physical Oceanography; VOL. 28, NO. 11, pp. 2148-2162; 1998.
- PREECE, R., J. SCOURSE, et al. The Pleistocene sea-level and neotectonic history of the eastern Solent, southern England. <u>Source: Royal Society of London.</u>

 <u>Philosophical Transactions. Biological Sciences; Issue 328/1249; Pages 425-477; Year 1990.</u>
- Proctor, R. and et al. (1998). Operational tide models and wind-driven currents in the Celtic Sea. The Sea Empress oil spill, Cardiff, Terence Dalton Publishers.
- Proctor, R. and R. A. Flather (1989). "Storm-Surge Prediction in the Bristol Channel the Floods of 13 December 1981." Continental Shelf Research 9(10): 889-918.
- PROCTOR, R. and J. A. SMITH The depth-averaged residual circulation on the north west European shelf, August 1988 to October 1989. <u>Source:</u>;

 <u>Proudman Oceanographic Laboratory, Report No.20, 255pp.; 1992.</u>
- PROVOST, C. L. Generation of overtides and compound tides. [Review.]. <u>Source:</u>; pp.269-295 in, <u>Tidal hydrodynamics</u>, [ed.B.B.Parker]. <u>New York: John Wiley & Sons.</u> 883pp.; 1991.
- Provost, C. L. and A. Poncet [On a new numerical method to compute oceanic and littoral tides]
- Sur une nouvelle methode numerique pour calculer les marees oceaniques et littorales. Source: C. R. Acad. Sci. Paris Ser. B; 285, 349-352; 1977.
- PUGH, D. and J. M. VASSIE Seasonal modulations of the principal semidiurnal lunar tide. Source: ; pp.247-267 in, Mixing and transport in the environment, [ed.K.Beven, P.Chatwin & J.Millbank] . Chichester: John Wiley & Sons. 450pp.: 1994.
- Pugh, D. T. Tidal Amphidrome Movement and Energy Dissipation in the Irish Sea. Source: Royal Astronomical Society Geophysical Journal; vol. 67, no. 2, pp. 515-527; 1981.
- PUGH, D. T. Is there a sea-level problem? <u>Source: Institution of Civil Engineers.</u>

 <u>Proceedings. Part 1: Design and Construction; Proceedings of the Institution of Civil Engineers, Part 1, Design and Construction, 88 [June], 347-366.

 <u>Discussion: Proceedings of the Institution of Civil Engineers, Water Maritime and Energy, 96 [2], 125-130, 1992.</u></u>
- PUGH, D. T., M. J. HOWARTH, et al. An assessment of the physical oceanography of the Liverpool Bay, the Severn estuary and Bristol Channel. <u>Source:</u> Birkenhead, Merseyside: Institute of Coastal Oceanography & Tides, 1971/72, 20pp., Institute of Coastal Oceanography & Tides SE Institute of Coastal Oceanography & Tides, Internal Reports No 31.
- Pugh, D. T. and W. U. I. o. O. S. G. B. Institute of Oceanographic Sciences Comparative tests of sea level data from the Newlyn tide well and an Aanderaa pneumatic system. <u>Source: Rep Inst Oceanogr Sci; REP. INST. OCEANOGR. SCI., WORMLEY, NO. 119, 24 pp; IOS, WORMLEY (UK); 1981.</u>
- PUGH, D. T. and K. R. THOMPSON The subtidal behaviour of the Celtic Sea I. Sea level and bottom pressures. <u>Source:</u> ; <u>Continental Shelf Research</u>, 5 [3],

- <u>293-319.; 1986</u>.
- Pugh, D. T. and K. R. Thompson The subtidal behaviour of the Celtic Sea -- 1. Sea level and bottom pressures. <u>Source: Continental Shelf Research; vol. 5, no. 3, pp. 293-319; 1986.</u>
- Pugh, D. T. and K. R. Thompson (1986). "The Subtidal Behavior of the Celtic Sea .1. Sea-Level and Bottom Pressures." Continental Shelf Research **5**(3): 293-319.
- Pugh, P. R. RRS Charles Darwin Cruise 85, 11 Apr-07 May 1994. Pelagic ecology of the Goban Spur shelf break. <u>Source: CRUISE REPORT. INSTITUTE OF OCEANOGRAPHIC SCIENCES, DEACON LABORATORY.</u>; 65 pp.; 1995.
- Quinn, R., J. M. Bull, et al. Buried scour marks as indicators of palaeo-current direction at the Mary Rose wreck site. <u>Source: Marine Geology; VOL. 140, NO. 3-4;</u> Elsevier Science B.V., pp. 405-413; 1997.
- Radach, G. and J. Gekeler Gridding of the NOWESP data sets. Annual cycles of horizontal distributions of temperature and salinity, and of concentrations of nutrients, suspended particulate matter and chlorophyll on the North-West European Shelf. Source: BERICHTE AUS DEM ZENTRUM FUER MEERES-UND KLIMAFORSCHUNG, REIHE B: OZEANOGRAPHIE; no. 27, 375 pp; 1997, Zentrum fur Meeres- und Klimaforschung der Universitat Hamburg (ZMK) SE (Berichte aus dem Zentrum fur Meeres- und Klimaforschung. Reihe B: Ozeanographie) Nr. 27.
- Radford, P. J., R. J. Uncles, et al. Simulating the Impact of Technological Change on Dissolved Cadmium Distribution in the Severn Estuary. <u>Source: Water</u> Research; vol. 15, no. 9, pp. 1045-1052; 1981.
- Raine, R. and T. McMahon (1998). "Physical dynamics on the continental shelf off southwestern Ireland and their influence on coastal phytoplankton blooms." <u>Continental Shelf Research</u> **18**(8): 883-+.
- RAISBECK, G. M., F. YIOU, et al. 129I from nuclear fuel reprocessing facilities at Sellafield [U.K] and La Hague [France] potential as an oceanographic tracer. Source: Journal of Marine Systems; Journal of Marine Systems, 6 [5/6], 561-570.; 1995.
- RAMSAY, D. L. and P. J. HAWKES A catalogue of synthetic wave data around the coast of England and Wales: interim report. <u>Source:</u>; <u>HR Wallingford, Report SR 373, 6pp. & appendices.</u>; 1993.
- Ramster, J. W., D. G. Hughes, et al. A 'Steadiness' factor for estimating the variability of residual drift in current meter records. <u>Source: Deutsche Hydrographische Zeitschrift; 31(6), 230-236; 1978</u>.
- Rattray, M., Jr. and J. G. Dworski Comparison of methods for analysis of the transverse and vertical circulation contributions to the longitudinal advective salt flux in estuaries. <u>Source: Estuarine and Coastal Marine Science; 11(5), 515-536; 1980.</u>
- Ray, R. D. Resonant Third-Degree Diurnal Tides in the Seas off Western Europe. Source: Journal of Physical Oceanography; VOL. 31, NO. 12, p. 3581; 2001.
- Reeves, A. D. and M. R. Preston The composition of lignin in estuarine suspended particulates and the distribution of particulate lignin in estuaries as determined by capillary gas chromatography of cupric oxide oxidation products. <u>Source:</u> <u>Estuarine, Coastal and Shelf Science; vol. 29, no. 6, pp. 583-599; 1989.</u>
- Reeves, A. D. and M. R. Preston A study of the composition and distribution of lignin in resuspended and permanently suspended particles in the river Tamar Estuary. <u>Source: Estuarine, Coastal and Shelf Science; vol. 32, no. 1, pp. 11-25; 1991.</u>

- Region, E. A. S. (1993). Dangerous substances directive. report on the investigations undertaken to define a mixing zone and point for discharges from East Cowes outfall.
- Region, E. A. S. (1993). Report on investigations undertaken to define mixing zones and monitoring points for discharges from enichem and rechem, southampton water.
- Region, E. A. S. (1993). Report on investigations undetaken to define mixing zones and monitoring points for discharges from three ESSO outfalls in Southampton Water.
- Region, E. A. S. (1994). Investigation to define mixing zone and monitoring points for discharges from millbrook WWTW outfall, Test estuary.
- Region, E. A. S. (1995). Interim report on the definition of the edge of mixing zone point for Aylesford STW.
- Region, E. A. S. (2003). Habitats Directive RoC Solent Maritime European Site Impacts of Effluents- Organic Enrichment Dissolved Oxygen.
- Reid, G. S. and D. Hamilton A reconnaissance survey of the Whittard Sea Fan, Southwestern Approaches, British Isles. <u>Source: Marine Geology; vol. 92, no. 1-2, pp. 69-86; 1990</u>.
- REID, P. C. and L. CABIOCH FLUXMANCHE: a study of fluxes through the Dover Strait. <u>Source:</u>; North Sea Task Force News, May 1992, p.11.
- Reynaud, J., B. Tessier, et al. Eustatic and hydrodynamic controls on the architecture of a deep shelf sand bank (Celtic Sea). <u>Source: Sedimentology:</u> VOL. 46, NO. 4; Blackwell Science Ltd, pp. 703-721; 1999.
- RICKARDS, L. J. The UK National Oceanographic Data Centre current meter data quality control and banking. <u>Source:</u>; <u>ICES Cooperative Research Report</u>, No.165, 37-43.; 1989.
- Riddle, A. M. and R. E. Lewis Dispersion Experiments in U.K. Coastal Waters.

 <u>Source: Estuarine, Coastal and Shelf Science; VOL. 51, NO. 2; Academic Press, pp. 243-254; 2000.</u>
- RIOU, Y. Procedures de traitement de donnees pour houlographe maregraphe SEADATA modele 635 et courantometre electromagnetique S4 interocean.

 <u>Source:</u>; <u>Journal de Recherche Oceanographique</u>, 11 [1], 18-21. [English abstract]; 1986.
- Riou, Y. Data processing for SEADATA model 635 wave and tide recorder and interocean S4 electromagnetic current-meter.
- Procedures de traitement de donnees pour houlographe maregraphe SEADATA modele 635 et courantometre electromagnetique S4 interocean. <u>Source:</u>
 <u>JOURNAL DE RECHERCHE OCEANOGRAPHIQUE; vol. 11, no. 1, pp. 18-21; 1986</u>.
- RIPPETH, T. P., J. V. S. CHEOK, et al. Vertical exchange in regions of thermal stratification on the North West European Shelf. Source: ; p.65 in, UK Oceanography '96. University of Wales, Bangor, 2-6 September 1996.

 Programme and abstracts. Bangor: University of Wales for Challenger Society for Marine Science. 299pp.
- Robins, D. B. and J. Aiken The Atlantic Meridional Transect: An oceanographic research programme to investigate physical, chemical, biological and optical variables of the Atlantic Ocean. <u>Source: Underwater Technology; VOL. 21, NO. 4, pp. 8-14; 1996.</u>
- Robinson, A. H. W. (1961). "The hydrography of Start Bay and its relationship to beach changes at Hallsands." <u>Geographical Journal</u> **127**: 63-77.

- ROBINSON, G. A., J. AIKEN, et al. Synoptic surveys of the western English Channel. The relationships between plankton and hydrography. Source: ;

 <u>Journal of the Marine Biological Association of the United Kingdom, 66 [1]</u>, 201-218.; 1986.
- Robinson, I. S. Tidal vorticity and residual circulation. <u>Source: Deep-Sea Research.</u> Part A: Oceanographic Research Papers; VOL.28, NO. 3, pp. 195-212; 1981.
- Robinson, I. S. A tidal flushing model of the Fleet -- an English tidal lagoon. <u>Source:</u> <u>Estuarine, Coastal and Shelf Science; vol. 16, no. 6, pp. 669-688; 1983.</u>
- Robinson, I. S. (1979). "The tidal dynamics of the Irish and Celtic seas." <u>The Geophysical Journal of the Royal Astronomical Society</u> **56**(1): 159-197.
- Robinson, I. S. (1981). "Tidal Power from Wedge-Shaped Estuaries an Analytical Model with Friction, Applied to the Bristol Channel." <u>Geophysical Journal of the Royal Astronomical Society</u> **65**(3): 611-626.
- Robinson, I. S. and M. e. Angel A theoretical model for predicting the voltage response of the Dover-Sangatte cable to typical tidal flows. Source: ; In:A voyage of Discovery. George Deacon 70th anniversary volume. , Publ.by: Pergamon, Oxford (UK). , p.367-391 ; 1977.
- Robinson, I. S., N. P. Ward, et al. Coastal Oceanography Applications of Digital Image Data from Marine Radar. <u>Source: Journal of Atmospheric and Oceanic Technology</u>; VOL. 17, NO. 5, pp. 721-735; 2000.
- Robinson, I. S., L. Warren, et al. Sea-level fluctuations in the Fleet, an English tidal lagoon. Source: Estuarine, Coastal and Shelf Science; vol. 16, no. 6, pp. 651-668; 1983.
- Rose, C. P. and P. D. Thorne Measurements of suspended sediment transport parameters in a tidal estuary. <u>Source: Continental Shelf Research; VOL. 21, NO. 15, pp. 1551-1575; 2001</u>.
- Rowbotham, F. The Severn bore. <u>Source:</u>; <u>DAVID & CHARLES:</u> <u>NEWTON ABBOT</u> (UK): 5.95 pounds sterling. Third edition., 104 pp; 1983.
- Royal Society, L. U. Circulation and fronts in continental shelf seas. <u>Source: Royal Society of London. Philosophical Transactions. Series A. Mathematical and Physical Sciences; ROYAL SOCIETY: LONDON (UK); (A. MATH. PHYS. SCI.)vol. 302, no. 1472, 179 pp; 1981.</u>
- Royal Society, L. U. United Kingdom research on physical sciences of the oceans 1975-1979. /[Presented at: 17. General Assembly of the IUGG; Canberra (Australia); 2 Dec 1979]. Source: ; 83 p., Publ. by: Royal Society; London (UK). ; 1979.
- Rusby, S., S. P. Waites, et al. The development and operational performance of the DB1 data buoy system in the South West Approaches to the British Isles. /[Presented at: Oceans '80; Seattle, WA (USA); 8 Sep 1980]. Source: ;

 Oceans '80, In: Oceans '80. An international forum on ocean engineering in the '80s., p. 548-553., Institute of Electrical and Electronics Engineers, Seattle, WA (USA)., Publ. by: IEEE; New York, NY (USA).; 1980.
- Russell, P. E. and D. A. Huntley A Cross-Shore Transport Shape Function for High Energy Beaches. <u>Source: Journal of Coastal Research; VOL. 15, NO. 1;</u> Coastal Education and Research Foundation, pp. 198-205; 1999.
- RYRIE, S. C. and D. T. BICKLEY Optimally controlled hydrodynamics for tidal power in the Severn Estuary. <u>Source:</u>; <u>Applied Mathematical Modelling</u>, 9 [1], 2-10.; 1985.
- Sager, G. Linear interpolation for tidal streams.
- Feininterpolation bei Gezeitenstroemen. Source: Beitraege zur Meereskunde; no.

- 36, pp. 73-84; 1975.
- SALOMON, J.-C. The north west European coastal river. <u>Source:</u> ; <u>Unesco</u> Technical Papers in Marine Science, 64, 213-224.; 1992.
- Salomon, J. C. System of currents in the English Channel contribution of a mathematical model.
- Courantologie de la Manche: L'apport du modele mathematique. <u>Source: JOURNAL DE RECHERCHE OCEANOGRAPHIQUE; vol. 16, no. 3-4, p. 78; 1992</u>.
- Salomon, J. C. and M. Breton Long-term tidal currents in the English Channel.
- Courants residuels de maree dans la Manche. Source: Oceanologica Acta; vol. sp.iss., no. 11, pp. 47-53; 1991; ((PROCEEDINGS OF THE INTERNATIONAL SYMPOSIUM ON ENVIRONMENT OF EPICONTINENTAL SEAS, LILLE, 20-22 MARCH 1990.) [ACTES DE COLLOQUE INTERNATIONAL SUR L'ENVIRONNEMENT DES MERS EPICONTINENTALES, LILLE, 20-22 MARS 1990.]; Chamley, H. (ed.)).
- Salomon, J. C., M. Breton, et al. A 2D long term advection-dispersion model for the Channel and southern North Sea. Part B: Transit time and transfer function from Cap de La Hague. Source: Journal of Marine Systems; VOL. 6, NO. 5-6, pp. 515-527; 1995.
- SALOMON, J. C., P. GARREAU, et al. The Lagrangian barycentric method to compute 2D and 3D long term dispersion in tidal environments. Source:; pp.59-76 in, Mixing in estuaries and coastal seas, [ed.C.Pattiaratchi]. Washington, DC: American Geophysical Union. 515pp.; 1996 SE [Coastal and Estuarine Studies, 50].
- SALOMON, J. C., P. GUEGUENIAT, et al. Mathematical model of 125Sb transport and dispersion in the Channel. <u>Source: ; pp.74-83 in, Radionuclides in the study of marine processes, [ed.P.J.Kershaw & D.S.Woodhead] . London: Elsevier. 393pp.; 1991</u>.
- SALOMON, J. C., P. GUEGUENIAT, et al. A Lagrangian model for long term tidally induced transport and mixing. Verification by artificial radionuclide concentrations. Source:; pp.384-394 in, Radionuclides: a tool for oceanography, [ed.J.C.Guary, P.Guegueniat and R.J.Pentreath]. London: Elsevier Applied Science. 461pp.; 1988.
- Salomon, J.-C. and M. Breton An atlas of long-term currents in the Channel. <u>Source:</u>

 Oceanologica Acta; vol. 16, no. 5-6, pp. 439-448; 1993; (CHANNEL

 SYMPOSIUM: FLUXES AND PROCESSES WITHIN A MACROTIDAL

 SEA.#SYMPOSIUM MANCHE: FLUX ET PROCESSUS A L'ECHELLE;

 Chardy, P.;Cabioch, L. (eds.)).
- Salomon, J.-C., M. Breton, et al. Computed residual flow through the Dover Strait.

 Source: Oceanologica Acta; vol. 16, no. 5-6, pp. 449-455; 1993; (CHANNEL SYMPOSIUM: FLUXES AND PROCESSES WITHIN A MACROTIDAL SEA.#SYMPOSIUM MANCHE: FLUX ET PROCESSUS A L'ECHELLE; Chardy, P.;Cabioch, L. (eds.)).
- Sanvicente-Anorve, L. and A. Lepretre Typology of oceanographic stations in the eastern English Channel: Comparison of spatial interpolation methods.
- Typologie des stations oceanographiques en Manche orientiale: Comparaison de methodes d'interpolation spatiale. <u>Source: JOURNAL DE RECHERCHE OCEANOGRAPHIQUE; vol. 20, no. 1-2, pp. 27-32; 1995</u>.
- Savidge, G. and P. Foster Phytoplankton biology of a thermal front in the Celtic Sea. Source: Nature; 271(5641), pp. 155-157; 1978, illus., No abs., refs.
- SCHERNECK, H.-G. Regional ocean tide modelling. Source: ; pp.345-354 in,

- Proceedings of the Eleventh International Symposium on Earth Tides, Helsinki, 1989, [ed.J.Kakkuri] . Stuttgart: E.Schweizerbart'sche Verlagsbuchhandlung [Nagele u. Obermiller] . 662pp.
- SCHONFELD, W. Numerical simulation of the dispersion of artificial radionuclides in the English Channel and the North Sea. <u>Source:</u>; <u>Unpublished manuscript.</u> <u>19pp. & figs.</u>; <u>1995</u>.
- Sciences., I. o. O. R.R.S. Challenger Cruise 79/5, 10 April-23 April 1979. Physical and biological sampling on the Nymphe Bank, Celtic Sea and in the vicinity of the Goban Spur using a batfish and continuous surface water sampling.

 Source: ; Cruise Report. Institute of Oceanographic Sciences, (81), [27p.]; 1979.
- Scoon, A. and I. Robinson Meteorological and oceanographic surface roughness phenomena in the English Channel investigated using ERS synthetic aperture radar and an empirical model of backscatter. Source: J G R: Journal of Geophysical Research: Oceans; VOL. 105, NO. c3, pp. 6469-6482; 2000.
- SCOON, A. and I. S. ROBINSON SAR imaging of dynamical features in the English Channel. Source: ; pp.119-124 in, Proceedings of the First ERS-1
 Symposium, Space at the service of our environment, 4-6 November 1992,
 Cannes, France, Vol.I, [ed.B.Kaldeich] . Noordwijk: European Space Agency.
 930pp. [ESA SP-359].
- Scottish Marine Biological Association, O. U. D. M. R. L. Cruise report: R.R.S. Challenger . Cruise 11/79, 2 _ 15 August 1979 [locality: northeastern Atlantic, from Whittard Canyon in the Southwestern Approaches to the Rockall Trough up to latitude 57°N]. Source: ; Cruise Rep. Scott. Mar. Biol. Assoc, 21 p., Publ. by : SMBA; Oban (UK). ; 1979.
- Scottish Marine Biological Association, O. U. D. M. R. L. Cruise report: R.R.S. Challenger. Cruise 7/81, 28 April-12 May 1981. [Locality: SMBA permanent station (55°N 12°W), and Porcupine Sea Bight and the Goban Spur (49°20'N to 52°30'N; 11°00'W to 15°00'W.]. Source: ; Cruise Rep. Scott. Mar. Biol. Assoc, (no.7/81), 12 p., Publ. by: Scottish Marine Biological Association; Oban (UK). ; 1981.
- Scourse, J. D. and W. E. N. Austin Quaternary shelf sea palaeoceanography: recent developments in Europe. <u>Source: Marine Geology; vol. 191, no. 3-4, pp. 87-94; 2002,</u>; Elsevier Science B.V.
- SEA, I. C. F. T. E. O. T. ICES inventory of oceanographic activities [compiled August 1992]. Source: ; Copenhagen: ICES. 39pp.; 1992.
- SEA, I. C. O. T. P. O. T. N. Quality status of the North Sea. Second International Conference on the Protection of the North Sea, London, 24-25 November 1987. Volume 1. Contribution from Belgium. 55pp. & figs. Volume 2. Contribution from Denmark. 35pp. Volume 4. Contribution from France. 128pp. Volume 5. Contribution from The Netherlands. 30pp. & figs. Volume 6. Contribution from Norway. 38pp. Volume 7. Contribution from Sweden. 36pp. & figs. Volume 8. Contribution from United Kingdom. 131pp. NOTE. There is no Volume 3. Source: ; 1987.
- SEA., I. C. F. T. E. O. T. Inventory on hydrographic activities in the oceanic ICES area. Source: ; Copenhagen: ICES. 29pp.; 1990.
- SEA., I. C. F. T. E. O. T. Inventory on hydrographic activities in the oceanic ICES area. [Compiled July 1989]. Source: ; Copenhagen: ICES. 25pp.; 1989.
- SELF, J. R. A buoyant outlook for tidal power. <u>Source:</u>; <u>Professional Engineering, 3 [3], 37-39.</u>; 1990.

- Sentchev, A., M. Karpychev, et al. (2000). "Application of the nestling model approach to fine grid modeling of circulation and tracer dispersion in the eastern English Channel [abstract: OA6: Open session on coastal/shelf seas. EGS 25th General Assembly, 2000 (CD-ROM)]." Geophysical Research Abstracts(2).
- Sentchev, A. and M. Yaremchuk Tidal motions in the Dover Straits as a variational inverse of the sea level and surface velocity data. <u>Source: Continental Shelf Research; VOL. 19, NO. 15-16, pp. 1905-1932; 1999.</u>
- Servain, J. Statistical study of the whole hydrological data collected since the beginning of the century in Celtic Sea.
- Etude statistique de l'ensemble des donnees hydrologiques recueillies depuis le debut du siecle en Mer Celtique. <u>Source:</u> ; 143 p. ; 1976.
- Servain, J. [Periodical anomalies of temperature of the Celtic Sea]
- Anomalies de temperature a caractere periodique en Mer Celtique. <u>Source:</u> JOURNAL DE RECHERCHE OCEANOGRAPHIQUE; 2(3), 21-29; 1977.
- Seuront, L. and Y. Lagadeuc Spatio-temporal structure of tidally mixed coastal waters: variability and heterogeneity. <u>Source: Journal of Plankton Research; VOL. 20, NO. 7, pp. 1387-1401; 1998</u>.
- Seuront, L., F. Schmitt, et al. Universal multifractal analysis as a tool to characterize multiscale intermittent patterns: example of phytoplankton distribution in turbulent coastal waters. <u>Source: Journal of Plankton Research; VOL. 21, NO. 5, pp. 877-822; 1999</u>.
- Shaw, S. M. Class A Network Dataring gauges--1987 data processing and analysis.

 <u>Source: REP. PROUDMAN OCEANOGR. LAB. BIDSTON; no. 5, 96 pp;</u>
 1988.
- Shaw, S. M. Class A Network Dataring Gauges 1990 data processing and analysis. Source: REP. PROUDMAN OCEANOGR. LAB. BIDSTON; no. 23, 116 pp; 1992.
- SHAW, S. M. Class A Network Dataring gauges 1991 data processing and analysis. Source: ; Proudman Oceanographic Laboratory, Report, No.26, 174pp.; 1992.
- Shaw, S. M. Class A Network Dataring gauges -- 1988 data processing and analysis. Source: REP. PROUDMAN OCEANOGR. LAB. BIDSTON; no. 9, 124 pp; 1989.
- Shaw, S. M. and B. U. Proudman Oceanographic Lab. Class A Network Dataring gauges -- 1989 data processing and analysis. <u>Source: REP. PROUDMAN OCEANOGR. LAB. BIDSTON; no. 18, 134 pp; 1991.</u>
- SHAW, T. L. Hydrodynamic modelling for a tidal power project. <u>Source:</u>; pp.631-647 in, <u>Dynamics and exchanges in estuaries and the coastal zone</u>, [ed.D.Prandle] . <u>Washington</u>, <u>D.C.:</u> <u>American Geophysical Union</u>. 647pp. [Coastal and Estuarine Studies 40]; 1992.
- SHAW, T. L. Ecological aspects of the Severn barrage. <u>Source: ; pp.245-262 in, Developments in tidal energy. Proceedings of the third conference on tidal power organised by the Institution of Civil Engineers, London, 1989. London: Thomas Telford. 334pp.</u>
- Shaw, T. L. An environmental appraisal of the Severn Barrage: Tides, currents and waves. Source: ; 1975; (An environmental appraisal of the Severn Barrage. A Collection of 12 essays by different authors; Shaw, T. L.; (ed.)).
- Shaw, T. L. and L. U. Institution of Civil Engineers Regional infrastructure and employment implications of tidal power barrages in the Severn Estuary.

- Source: ; pp. 293-306; 1987; (TIDAL POWER: PROCEEDINGS OF THE SYMPOSIUM ORGANIZED BY THE INSTITUTION OF CIVIL ENGINEERS AND HELD IN LONDON, 30-31 OCTOBER 1986).
- Shaw, T. L. and I. o. C. E. (UK) Environmental aspects of tidal power barrages in the Severn Estuary. Source: ; pp. 235-254; 1987; (TIDAL POWER:

 PROCEEDINGS OF THE SYMPOSIUM ORGANIZED BY THE INSTITUTION OF CIVIL ENGINEERS AND HELD IN LONDON, 30-31 OCTOBER 1986).
- Shaw, T. L. e. Physics of water movements in the Severn Estuary. <u>Source:</u>; pp. 1-36; 1980; (AN ENVIRONMENTAL APPRAISAL OF TIDAL POWER STATIONS: WITH PARTICULAR REFERENCE TO THE SEVERN BARRAGE).
- SHEARMAN, E. D. and L. R. WYATT High-frequency ground-wave radar remote measurement of ocean wave and current parameters in the Celtic Sea: project NURWEC 2. <u>Source:</u>; pp.165-173 in, Fifth International Conference on Electronics for Ocean Technology, Heriot-Watt University, Edinburgh, 1987. London: Institution of Electronic & Radio Engineers. 225pp. [I.E.R.E. Publication No.72].
- Shearman, E. D. R. Remote sensing of the sea-surface by dekametric radar. <u>Source:</u> Radio Electron. Eng., 50(11-12), 611-623; (1980).
- SHEARMAN, E. D. R. and M. D. MOORHEAD PISCES: a coastal groundwave HF radar for current, wind and wave mapping to 200 km ranges. <u>Source:</u>; pp.773-775 in, IGARSS 88 Symposium. Vol. 2. Noordwijk: ESA Publications Division. [ESA SP-284]; 1988.
- SHENNAN, I. E. Special IGCP Project 200 issue. Late Quaternary, sea-level changes and crustal movements in the British Isles. <u>Source:</u>; <u>Journal of Quaternary Science</u>, 4 [1], 1-89. [Special IGCP Project 200 issue]; 1989.
- SHERWIN, T. J. Cruise CS1 Celtic Sea, 28 May to 8 June 1984. Source: ; University College of North Wales, Unit for Coastal and Estuarine Studies, Report U84-1, 10pp. & fig; 1987.
- Sherwin, T. J. and P. J. C. Jonas The impact of ambient stratification on marine outfall studies in British waters. <u>Source: Marine Pollution Bulletin; vol. 28, no. 9, pp. 527-533; 1994.</u>
- Sherwin, T. J., P. J. C. Jonas, et al. Subduction and dispersion of a buoyant effluent plume in a stratified English Bay. <u>Source: Marine Pollution Bulletin; VOL. 34, NO. 10, pp. 827-839; 1997</u>.
- SHERWIN, T. J. and N. K. TAYLOR Modelling internal tide processes around the North-west European Shelf edge. <u>Source:</u>; pp.263-278 in, <u>Advances in underwater technology</u>, ocean science and offshore engineering. <u>Volume 12. Modelling the offshore environment. London: Graham and Trotman for Society for Underwater Technology. 352pp.; 1987.</u>
- Shuchman, R. A., D. R. Lyzenga, et al. Synthetic aperture radar imaging of ocean-bottom topography via tidal-current interactions: Theory and observations.

 <u>Source: International Journal of Remote Sensing; Special issue: Remote sensing using radio waves and microwaves.; vol. 6, no. 7, pp. 1179-1200; 1985.</u>
- Siedler, G., H. Bloebaum, et al. Variations of the heat content of the warm water sphere in the North Atlantic. Observational programme 1984-1986.
- Schwankungen des Waermehaushalts der Warmwassersphaere im Nordatlantik. Messprogramm 1984-1986. Source: Universitaet Kiel. Institut fur Meereskunde. Berichte; no. 181, 35 pp; 1988.

- Simon, B. [Study of the mean sea level variability in the English Channel] Etude de la variation du niveau moyen en Manche. Source: Annales Hydrographiques; 7(752), 27-46; 1979.
- SIMON, B. Calculation of the tide offshore for sounding reduction. <u>Source:</u> ; International Hydrographic Review, 67 [2], 149-164.; 1990.
- SIMON, B. The species concordance method of tide prediction. <u>Source:</u>; pp.725-735 in, Tidal hydrodynamics, [ed.B.B.Parker] . New York: John Wiley & Sons. 883pp.; 1991.
- Simpson, J. The Celtic Seas. Source: ; The Sea: Ideas and Observations on Progress in the Study of the Seas [The Sea: Ideas Obs. Prog. Study Seas];

 John Wiley & Sons, Inc.; 605 Third Ave. New York NY 10158 USA; vol. 11;
 1998.
- SIMPSON, J. H. A BOUNDARY FRONT IN THE SUMMER REGIME OF THE CELTIC SEA. Source: Estuarine and Coastal Marine Science; 4(1): 71-81, January 1976.
- Simpson, J. H. (1994). <u>The Celtic Seas (19,E)</u>. Coastal ocean advanced science and technology study; The sea, Liege, Belgium.
- SIMPSON, J. H. and P. B. TETT Island stirring effects on phytoplankton growth.

 <u>Source:</u>; pp.41-76 in, Tidal mixing and plankton dynamics, [ed.M.J.Bowman et al]. Berlin: Springer-Verlag. 502pp.; 1986.
- SINHA, B. and D. PINGREE The principal lunar semidiurnal tide and its harmonics: baseline solutions for M2 and M4 constituents on the north-west European continental shelf. <u>Source: Continental Shelf Research; Continental Shelf Research</u>, 17 [11], 1321-1365.; 1997.
- Sinha, B. and R. D. Pingree The principal lunar semidiurnal tide and its harmonics: Baseline solutions for M sub(2) and M sub(4) constituents on the North-West European continental shelf. <u>Source: Continental Shelf Research; VOL. 17, NO. 11, pp. 1321-1365; 1997.</u>
- Sinha, B. and R. D. Pingree (1997). "The principal lunar semidiurnal tide and its harmonics: baseline solutions for M-2 and M-4 constituents on the North-West European Continental Shelf." Continental Shelf Research 17(11): 1321-1365.
- SMITH, C. L. and P. TETT Development of one and two microplankton compartment models to simulate conditions on the Goban Spur. Source: ; p.30 in, UK
 Oceanography '96. University of Wales, Bangor, 2-6 September 1996.

 Programme and abstracts. Bangor: University of Wales for Challenger Society for Marine Science. 299pp.
- Smith, C. L. and P. Tett A depth-resolving numerical model of physically forced microbiology at the European shelf edge. <u>Source: Journal of Marine Systems; VOL. 26, NO. 1, pp. 1-36; 2000</u>.
- SMITH, D. V. Marine and modelling investigations for a proposed sea outfall at Charmouth, Dorset. <u>Source:</u>; pp.637-648 in, <u>Hydraulic and environmental modelling of coastal, estuarine and river waters, [ed.R.A.Falconer, P.Goodwin and R.G.S.Matthew]</u>. Aldershot: <u>Gower Technical. 694pp.</u>; 1989.
- SMITH, R. W. Review of recent developments in mixing and dispersion. <u>Source:</u>; pp.277-290 in, <u>Hydraulic and environmental modelling of coastal, estuarine and river waters, [ed.R.A.Falconer, P.Goodwin and R.G.S.Matthew].</u>
 <u>Aldershot: Gower Technical. 694pp.; 1989</u>.
- Soetaert, K., P. M. J. Herman, et al. Assessing organic matter mineralization, degradability and mixing rate in an ocean margin sediment (Northeast

- Atlantic) by diagenetic modeling. <u>Source: Journal of Marine Research; VOL.</u> <u>56, NO. 2, pp. 519-534; 1998</u>.
- SOULSBY, R. L. Tidal-current boundary layers. <u>Source:</u>; pp.523-566 in, <u>The Sea:</u> ideas and observations on progress in the study of the seas. Volume 9:

 <u>Ocean engineering science</u>, [ed.B.Le Mehaute & D.M.Hanes] . Part A. New York: Wiley-Interscience. 1301pp. & index [2 vols] .; 1990.
- Soulsby, R. L. Measurements of the Reynolds Stress Components Close to a Marine Sand Bank. Source: Marine Geology; VOL. 42, NO. 1/4, pp. 35-47; 1981.
- Soulsby, R. L., A. G. Davies, et al. The detailed processes of sediment transport by tidal currents and by surface waves. <u>Source: Rep Inst Oceanogr Sci; 80 pp;</u> 1983.
- SOULSBY, R. L. and J. D. HUMPHERY Turbulence measurements near the seabed under combined waves and currents. Abstract. Source: ; In, UK

 Oceanography 88. Challenger Society conference, held University of East

 Anglia, Norwich, September 11-16, 1988. Programme and abstracts of papers. Norwich: University of East Anglia.
- SOULSBY, R. L. and J. D. HUMPHERY Field observations of wave-current interaction at the sea bed. <u>Source:</u>; pp.413-428 in, Water wave kinematics, [ed.A.Torum & O.T.Gudmestad]. Dordrecht: Kluwer Academic. 771pp.; 1990.
- Sournia, A. A physical, chemical and biological characterization of the Ushant tidal front. Source: Internationale Revue der Gesamten Hydrobiologie; Bibliogr.: 78 ref.; der gesamte Hydrobiologie.vol. 73, no. 5, pp. 511-536; 1988.
- Southampton, U. o. (1997). Use of HFR data to Determine the Path of Dispersion of Outfall Material from the East Coast of IOW.
- Southward, A. J. The western English Channel _ an inconstant ecosystem? <u>Source:</u> Nature; 285(5764), 361-366; 1980.
- Stansby, P. K., K. Worden, et al. Improved wave force classification using system identification. <u>Source: Applied Ocean Research; vol. 14, no. 2, pp. 107-118;</u> 1992.
- STATHAM, P. J. RRS `Charles Darwin' Cruise 84. OMEX: Ocean Margin EXchange Study, 18 January 2 February 1994. <u>Source:</u> ; <u>University of Southampton</u>, <u>Department of Oceanography, Cruise Report, 94/11, 36pp.</u>; 1994.
- Statham, P. J., S. Leclercq, et al. Dissolved and particulate trace metal fluxes through the central English Channel, and the influence of coastal gyres.

 <u>Source: Continental Shelf Research; VOL. 19, NO. 15-16, pp. 2019-2040; 1999.</u>
- STATHAM, P. J., M. WARTEL, et al. FLUXMANCHE fluxes of Cd, Co, Cu, Fe, Mn, Ni, Pb, and Zn through the Strait of Dover into the southern North Sea.

 Source: ; p.34 in, Symposium Manche/Channel Symposium, 2-4 Septembre, 1992, IFREMER Centre de Brest, France, organised by IFREMER and INSU. Abstracts. Plouzane, France: IFREMER. 64pp.
- STEPHENS, C. V. A three-dimensional model for tides and salinity in the Bristol Channel. Source: ; Continental Shelf Research, 6 [4], 531-560.; 1986.
- Stephens, C. V. (1986). "A 3-Dimensional Model for Tides and Salinity in the Bristol Channel." Continental Shelf Research **6**(4): 531-560.
- Stephens, J. A., R. J. Uncles, et al. Bulk properties of intertidal sediments in a muddy, macrotidal estuary. <u>Source: Marine Geology; vol. 103, no. 1-3, pp.</u> 445-460; 1992.
- STONE, M. J. Rehabilitation of the beach and sea defence at Seaford. <u>Source: The Dock & Harbour Authority; Dock & Harbour Authority, 71 [819]</u>, 43-45.; 1990.

- STONE, S. J. and A. E. JAMES Yield stress determinations in the Severn and Mersey estuaries. Source: ; In, UK Oceanography 90. Challenger Society conference held Polytechnic South West, Plymouth, 10-14 September, 1990. Programme and abstracts of papers. Plymouth: Polytechnic South West.
- Stride, A. H. and R. H. Belderson Sand transport in the Bristol Channel east of Bull Point and Worms Head: A bed-load parting model with some indications of mutually evasive sand transport paths. <u>Source: Marine Geology; vol. 101, no. 1-4, pp. 203-207; 1991</u>.
- Stride, A. H. and R. H. Belderson A reassessment of sand transport paths in the Bristol Channel and their regional significance. <u>Source: Marine Geology; vol. 92, no. 3-4, pp. 227-236; 1990</u>.
- Stupples, P. Tidal cycles preserved in Late Holocene tidal rhythmites, the Wainway Channel, Romney Marsh, Southeast England. <u>Source: Marine Geology; vol. 182, no. 3-4, pp. 231-246; 2002,</u>; Elsevier Science.
- Sturley, D. R. and K. R. Dyer The Estuarine Thermistor Spar: An instrument for making thermal profiles in shallow water. <u>Source: Hydrographic Journal; no.</u> 55, pp. 13-21; 1990.
- SUCKLING, H., D. T. BICKLEY, et al. Interaction between hydrodynamic effects and control policies in a tidal power scheme. <u>Source: Applied Mathematical Modelling; Applied Mathematical Modelling, 16 [8], 423-430.; 1992.</u>
- SUCKLING, H. and S. C. RYRIE One-dimensional hydrodynamic model of a tidal estuary for optimal control. <u>Source: Applied Mathematical Modelling; Applied Mathematical Modelling, 14 [1], 36-45.</u>; 1990.
- Summerhayes, C. P. and N. Hamilton The Southampton Oceanography Centre and the legacy of the Challenger expedition. <u>Source: Underwater Technology;</u> VOL. 21, NO. 4, pp. 3-7; 1996.
- Sylaios, G. and S. R. Boxall A two-dimensional branching model for Southampton Water and its tributary estuaries. <u>Source: Journal of Marine Environmental Engineering; VOL. 6, NO. 2, pp. 129-152; 2001.</u>
- SYLAIOS, G. and S. R. BOXALL Circulation and mixing patterns of a partially-mixed estuary. Source: ; pp.96-100 in, 8th International Biennial Conference on Physics of Estuaries and Coastal Seas. Extended abstracts. The Hague: Netherlands Centre for Coastal Research. 200pp.; 1996.
- Sylaios, G. and S. R. Boxall Residual currents and flux estimates in a partially-mixed estuary. <u>Source: Estuarine, Coastal and Shelf Science; VOL. 46, NO. 5, pp. 671-682; 1998.</u>
- TABOR, A. R. United Kingdom Digital Marine Atlas. <u>Source:</u>; <u>NERC News, No.18, 17-20.</u>; <u>1991</u>.
- Taylor, A. H., P. C. Reid, et al. Year-to-year changes in the salinity of the eastern English Channel, 1948-1973: a budget. <u>Source: Marine Biological Association of the United Kingdom. Journal; 61(2), 489-507; 1981</u>.
- Taylor, A. H., P. C. Reid, et al. Year-to-year changes in the salinity of the southern North Sea, 1948 1973: A budget. Source: ; pp. 200-219; 1983; (NORTH SEA DYNAMICS; Suendermann, J.;Lenz, W. (eds.)).
- Taylor, A. H. and J. A. Stephens Seasonal and year-to-year changes in the temperatures of the English Channel and the southern North Sea, 1961-1976: A budget. Source: Oceanologica Acta; vol. 6, no. 1, pp. 63-72; 1983.
- TAYLOR, J. A. Tides and water movements in the Solent and adjacent areas. Source: ; ECSA Bulletin, No.10, p.20. [Abstract] ; 1992.
- TEIXEIRA, A. and J. PERAIRE An Euler-Taylor-Galerkin scheme for the solution of

- shallow water equations in conservative form. Source: ; pp.45-47 in, Computational methods in surface hydrology, [ed.G.Gambolati, A.Rinaldo, C.A.Brebbia, W.G.Gray & G.F.Pinder] . Southampton: Computational Mechanics Publications/Springer-Verlag. 556pp.; 1990.
- Thomas, D. K. and C. f. N. A. A. (UK) Storm surges in the English Channel. /[Thesis (M. Phil.)]. Source: ; [vp].; 1977.
- Thomas, Y. F. and P. F. Groupe de Recherches Coordonnees Manche (France); CNRS (Use of CZCS imagery for the study of suspended matter motions in the Channel.)
- Etude des transports de matieres en suspension en Manche par l'emploi de l' imagerie CZCS. Source: I F R E M E R Centre de Brest. Actes de Colloques; Publ. in Coop. with IFREMER: Minist. Environ.: Caen Univ. (France).; n de la Mer.no. 4, pp. 173-182; 1986; ((THE SEINE BAY. CNRS NATIONAL COLLOQUIUM, CAEN, 24-26 APRIL 1985.) [LA BAIE DE SEINE. COLLOQUE NATIONAL DU CNRS, 24-26 AVRIL 1985.]).
- Thompson, C. E. L. and C. L. Amos The Impact of Mobile Disarticulated Shells of Cerastoderma edulis on the Abrasion of a Cohesive Substrate. <u>Source:</u> Estuaries; vol. 25, no. 2, pp. 204-214; 2002.
- Thompson, K. R. Regression models for monthly mean sea level. <u>Source: Marine Geodesy; 2(3), 269-290; 1979</u>.
- Thompson, K. R. and D. T. Pugh The subtidal behaviour of the Celtic Sea -- 2. Currents. Source: Continental Shelf Research; vol. 5, no. 3, pp. 321-346; 1986.
- THOMPSON, K. R. and D. T. PUGH The subtidal behaviour of the Celtic Sea II. Currents. Source: ; Continental Shelf Research, 5 [3], 321-346.; 1986.
- Thompson, K. R. and D. T. Pugh (1986). "The Subtidal Behavior of the Celtic Sea .2. Currents." Continental Shelf Research **5**(3): 321-346.
- Thomsen, L. and T. C. E. Van Weering Spatial and temporal variability of particulate matter in the benthic boundary layer at the N.W. European Continental Margin (Goban Spur). Source: Progress in Oceanography; VOL. 42, NO. 1-4, pp. 61-76; 1998.
- Thorne, P. D. An intercomparison between visual and acoustic detection of seabed gravel movement. <u>Source: Marine Geology; vol. 72, no. 1-2, pp. 11-31; 1986</u>.
- Thorne, P. D., A. D. Heathershaw, et al. Acoustic detection of seabed gravel movement in turbulent tidal currents. <u>Source: Marine Geology; vol. 54, no. 3-4, pp. M43-M48; 1984</u>.
- Tinkler, J. A. Drainage and land quality. <u>Source:</u>; pp. 63-74; 1980; (AN ENVIRONMENTAL APPRAISAL OF TIDAL POWER STATIONS: WITH PARTICULAR REFERENCE TO THE SEVERN BARRAGE; Shaw, T.L. (ed.)).
- Tinkler, J. A. and D. C. E. Univ. Bristol, Avon, UK An environmental appraisal of the Severn Barrage: Drainage and land quality. <u>Source:</u>; 1975; (An environmental appraisal of the Severn Barrage. A collection of 12 essays by different authors; Shaw, T. L.; (ed.)).
- TOLMAN, H. L. North Sea wind waves on tides and storm surges. Source: ; pp.1214-1227 in, Proceedings 22nd Coastal Engineering Conference, The Netherlands, 1990, Volume 2, [ed.B.L.Edge] . New York: American Society of Civil Engineers. 3305pp. [In 3 Vols].
- Tosswell, P., N. B. Webber, et al. The development of a silt monitoring rig. <u>Source:</u> pp. 347-358; 1986; (PAPERS PRESENTED AT THE INTERNATIONAL CONFERENCE ON MEASURING TECHNIQUES OF HYDRAULICS

- PHENOMENA IN OFFSHORE, COASTAL AND INLAND WATERS. LONDON, ENGLAND: 9-11 APRIL, 1986).
- Townend, I. M. and I. A. Savell The application of ray methods to wave refraction studies. Source: Lecture Notes on Coastal and Estuarine Studies; vol. 12, pp. 137-164; 1985; (OFFSHORE AND COASTAL MODELLING; Dyke, P.P.G.; Moscardini, A.O.; Robson, E.H. (eds.)).
- TUCKER, M. J. Appendices: Return periods of environmental parameters. <u>Source:</u>; pp.141-151 in, <u>Metocean parameters parameters other than waves.</u>
 <u>Supporting document to 'Offshore installations: guidance on design, construction and certification environmental considerations'. Department of Energy, Offshore Technology Report OTH 89 299, 151pp.; 1990.</u>
- Tyhurst, M. F. Tidal conditions in Poole Bay. <u>Source: Civ. Eng. Tech | Civil Engineering Techniques</u>; 5(6), 6-11; 1978.
- Tyrrell, J. G. (1995). "Weather forecasts and freak waves in the Celtic Sea." <u>Journal of Meteorology</u> **20**(197): 77.
- Uncles, R. J. Residual currents in the Severn Estuary and their effects on dispersion. Source: Oceanologica Acta; vol. 5, no. 4, pp. 403-410; 1982.
- Uncles, R. J. A Numerical Simulation of the Vertical and Horizontal M sub(2) Tide in the Bristol Channel and Comparisons With Observed Data. <u>Source:</u> <u>Limnology and Oceanography; vol. 26, no. 3, pp. 571-577; 1981.</u>
- Uncles, R. J. A Note on Tidal Asymmetry in the Severn Estuary. <u>Source: Estuarine, Coastal and Shelf Science; vol. 13, no. 4, pp. 419-432; 1981.</u>
- Uncles, R. J. Modeling tidal stress, circulation, and mixing in the Bristol Channel as a prerequisite for ecosystem studies. <u>Source: Canadian Journal of Fisheries and Aquatic Sciences; vol. 40, no. suppl.1, pp. 8-19; 1983; (PROCEEDINGS OF THE SYMPOSIUM ON THE DYNAMICS OF TURBID COASTAL ENVIRONMENTS; Gordon, D.C., Jr.; Hourston, A.S. (eds.)).</u>
- UNCLES, R. J. M4 tides in a macrotidal, vertically mixed estuary: the Bristol Channel and Severn. <u>Source:</u>; pp.341-355 in, <u>Tidal hydrodynamics</u>, [ed.B.B.Parker]. <u>New York: John Wiley & Sons. 883pp.</u>; 1991.
- UNCLES, R. J. Coupling of hydrodynamic and ecosystems modelling applied to tidal estuaries. <u>Source:</u>; pp.309-356 in, <u>Coastal-offshore ecosystem interactions</u>, [ed.B-O.Jansson] . Berlin: <u>Springer-Verlag. 367pp.</u> [Lecture Notes on Coastal and Estuarine Studies 22]; 1988.
- UNCLES, R. J. Tidal dynamics of estuaries. <u>Source:</u>; pp.59-73 in, <u>Hydrodynamics of estuaries</u>, Vol. 1, [ed.B.Kjerfve] . <u>Boca Raton</u>, FA: CRC Press. 163pp.; 1988.
- UNCLES, R. J. Transport processes in the Tamar Estuary Research Review.

 <u>Source:</u>; pp.14-23 in, Institute for Marine Environmental Research, IMER

 1985. Plymouth: Institute for Marine Environmental Research. 119pp.
- Uncles, R. J. Estuarine physical processes research: some recent studies and progress. Source: Estuarine, Coastal and Shelf Science; 55(6), 829-856; 2002.
- Uncles, R. J. A comparison of the axial distributions of salt and SUP-137 Cs in the Severn Estuary during August 1974. Source: Estuarine and Coastal Marine Science; 9(5), 585-594; 1979.
- Uncles, R. J. (1981). "A Numerical-Simulation of the Vertical and Horizontal M2 Tide in the Bristol Channel and Comparisons with Observed Data." <u>Limnology and Oceanography</u> **26**(3): 571-577.
- Uncles, R. J. (1982). "Computed and Observed Residual Currents in the Bristol Channel." <u>Oceanologica Acta</u> **5**(1): 11-20.

- Uncles, R. J. (1984). "Hydrodynamics of the Bristol Channel." Marine Pollution Bulletin **15**(2): 47-53.
- UNCLES, R. J., M. L. BARTON, et al. Seasonal variability of mobile mud deposits in the Tamar Estuary. Source: ; pp.374-387 in, Mixing in estuaries and coastal seas, [ed.C.Pattiaratchi]. Washington, DC: American Geophysical Union. 515pp.; 1996 SE [Coastal and Estuarine Studies, 50].
- Uncles, R. J., M. L. Barton, et al. Seasonal variability of fine-sediment concentrations in the turbidity maximum region of the Tamar Estuary. <u>Source: Estuarine, Coastal and Shelf Science; VOL. 38, NO. 1, pp. 19-39; 1994.</u>
- Uncles, R. J., R. C. A. Elliott, et al. Observed and computed lateral circulation patterns in a partly mixed estuary. <u>Source: Estuarine, Coastal and Shelf Science</u>; vol. 22, no. 4, pp. 439-457; 1986.
- Uncles, R. J., R. C. A. Elliott, et al. Dispersion of salt and suspended sediment in a partly mixed estuary. <u>Source: Estuaries; vol. 8, no. 3, pp. 256-269; 1985</u>.
- Uncles, R. J., R. C. A. Elliott, et al. Observed fluxes of water, salt and suspended sediment in a partly mixed estuary. <u>Source: Estuarine, Coastal and Shelf Science</u>; vol. 20, no. 3, pp. 147-167; 1985.
- UNCLES, R. J., R. C. A. ELLIOTT, et al. Lateral distributions of water, salt and sediment transport in a partly mixed estuary. <u>Source: pp.3067-3077 in, Proceedings of 19th Coastal Engineering Conference, Houston, Texas, 3-7 September 1984, vol.3, [ed.B.L.Edge] . New York: American Society of Civil Engineers. 3282pp. [in 3 vols].</u>
- UNCLES, R. J., R. C. A. ELLIOTT, et al. Synoptic observations of salinity, suspended sediment and vertical current structure in a partly mixed estuary. Source: ; pp.58-70 in, Physics of shallow estuaries and bays, [ed.J. van de Kreeke]. Berlin: Springer-Verlag. 280pp. [Lecture Notes on Coastal and Estuarine Studies No.16] ; 1986.
- Uncles, R. J. and M. B. Jordan A one-dimensional representation of residual currents in the Severn Estuary and associated observations. <u>Source: Estuarine and Coastal Marine Science</u>: 10(1), 39-60 ; 1980.
- Uncles, R. J. and M. B. Jordan Residual fluxes of water and salt at two stations in the Severn Estuary. <u>Source: Estuarine and Coastal Marine Science</u>; 9(3), 287-302; 1979.
- UNCLES, R. J., M. B. JORDAN, et al. Temporal variability of elevations, currents and salinity in a well-mixed estuary. <u>Source: ; pp.103-122 in, Estuarine variability. [Proceedings of the Eighth Biennial International Estuarine Research Conference, University of New Hampshire, Durham, July 28 August 2, 1985] , [ed.D.A.Wolfe] . Orlando: Academic Press. 509pp.</u>
- Uncles, R. J., M. B. Jordan, et al. Temporal variability of elevations, currents and salinity in a well-mixed esturary. <u>Source: Estuaries; Abstract only.; bia SCvol. 8, no. 2B, p. 36A; 1985</u>.
- Uncles, R. J. and P. J. Radford Seasonal and spring-neap tidal dependence of axial dispersion coefficients in the Severn a wide, vertically mixed estuary. Source: Journal of Fluid Mechanics; 98(4), 703-726; 1980.
- Uncles, R. J. and J. A. Stephens The structure of vertical current profiles in a macrotidal, partly-mixed estuary. <u>Source: Estuaries; vol. 13, no. 4, pp. 349-361; 1990</u>.
- Uncles, R. J. and J. A. Stephens The freshwater-saltwater interface and its relationship to the turbidity maximum in the Tamar Estuary, United Kingdom. Source: Estuaries; vol. 16, no. 1, pp. 126-141; 1993; (ESTUARINE FRONTS:

- HYDRODYNAMICS, SEDIMENT DYNAMICS AND ECOLOGY; Largier, J.L. (ed.)).
- Uncles, R. J. and J. A. Stephens Distributions of suspended sediment at high water in a macrotidal estuary. <u>Source: J G R: Journal of Geophysical Research:</u> <u>Oceans | Journal of Geophysical Research; VOL. 94, NO. 10, pp. 14395-14405; 1989</u>.
- Uncles, R. J. and J. A. Stephens Computed and observed currents, elevations, and salinity in a branching estuary. <u>Source: Estuaries; vol. 13, no. 2, pp. 133-144;</u> 1990.
- UNCLES, R. J. and J. A. STEPHENS Calculation of estuarine contaminant transport with strong particulate-dissolved partitioning. <u>Source:</u>; pp.67-72 in, <u>Estuarine water quality management: monitoring, modelling and research, [ed.W.Michaelis]</u>. <u>Berlin: Springer Verlag. 478pp.</u>; 1990 SE [Coastal and Estuarine Studies, 36].
- UNCLES, R. J. and J. A. STEPHENS Salinity stratification and vertical shear transport in an estuary. Source: ; pp.137-150 in, Residual currents and longterm transport, [ed.R.T.Cheng] . New York: Springer Verlag. 544pp.; 1990 SE [Coastal and Estuarine Studies, 38].
- Uncles, R. J. and J. A. Stephens Nature of the turbidity maximum in the Tamar Estuary, U.K. <u>Source: Estuarine, Coastal and Shelf Science; vol. 36, no. 5, pp. 413-431; 1993</u>.
- Uncles, R. J. and J. A. Stephens Observations of currents, salinity, turbidity and intertidal mudflat characteristics and properties in the Tavy Estuary, UK. Source: Continental Shelf Research; VOL. 20, NO. 12-13, pp. 1531-1549; 2000.
- Uncles, R. J. and J. A. Stephens Seasonal variability of fine-sediment in the Tamar Estuary. Source: Advances in Limnology; Referred to also as Archiv fuer Hydrobiologie. Spec. issue: Ergebnisse der Limnologie.:

 SCHWEIZERBART'SCHE VERLAGSBUCHHANDLUNG: STUTTGART (FRG); no. 47, pp. 411-414; 1996; (SUSPENDED PARTICULATE MATTER IN RIVERS AND ESTUARIES. PROCEEDING OF AN INTERNATIONAL SYMPOSIUM; Kausch, H.; Michaelis, W. (eds.)).
- UNCLES, R. J., J. A. STEPHENS, et al. Observations of fine-sediment concentrations and transport in the turbidity maximum region of an estuary. Source: pp.255-276 in, Dynamics and exchanges in estuaries and the coastal zone, [ed.D.Prandle]. Washington, D.C.: American Geophysical Union. 647pp. [Coastal and Estuarine Studies 40]; 1992.
- Uncles, R. J., J. A. Stephens, et al. Seasonal variability of fine-sediment fluxes in the Tamar Estuary. Source: CHANGES IN FLUXES IN ESTUARIES:

 IMPLICATIONS FROM SCIENCE TO MANAGEMENT.; ECSA22/ERF

 Symposium, Plymouth (UK), 13-18 Sep 1992; NCE TO

 MANAGEMENT.OLSEN & OLSEN, FREDENSBORG, DENMARK, pp. 17-22.
- Uncles, R. J., J. A. Stephens, et al. The nature of near-bed currents in the upper reaches of an estuary.
- MILIEUX ESTUARIENS ET LITTORAUX: INTERCOMPARAISONS SPATIALES ET TEMPORELLES. Source: ; Int. symp. ser., pp. 43-47; 1991; (ESTUARIES AND COASTS: SPATIAL AND TEMPORAL INTERCOMPARISONS; Elliott, M.; Ducrotoy, J.-P. (eds.)).
- UNCLES, R. J., J. A. STEPHENS, et al. Observations of temporal variability in a partly mixed estuary using a new instrument package. <u>Source:</u>; pp.151-157

- in, Developments in estuarine and coastal study techniques: EBSA 17 Symposium, University of Dundee, Tay Estuary Research Centre, 14-18 September 1987, [ed. J.McManus & M.Elliot] Fredensborg: Olsen & Olsen. 158pp.
- Uncles, R. J., T. Y. Woodrow, et al. Influence of long-term sediment transport on contaminant dispersal in a turbid estuary. Source: Continental Shelf Research; vol. 7, no. 11-12, pp. 1489-1493; 1987; (DYNAMICS OF TURBID COASTAL ENVIRONMENTS. (EBSA 16th ANNUAL SYMPOSIUM); Uncles, R.J. (ed.)).
- Varney, M. and S. Bailey Environmental sources of electric field noise in Southampton Water. <u>Source: Journal of Marine Environmental Engineering: VOL. 5, NO. 4, pp. 289-309; 1999</u>.
- Velegrakis, A. F., S. Gao, et al. Resuspension and advection processes affecting suspended particulate matter concentrations in the central English Channel. Source: Journal of Sea Research; VOL. 38, NO. 1-2, pp. 17-34; 1997.
- Velegrakis, A. F., D. Michel, et al. Sources, sinks and resuspension of suspended particulate matter in the eastern English Channel. <u>Source: Continental Shelf Research; VOL. 19, NO. 15-16, pp. 1933-1957; 1999</u>.
- Velegrakis, A. F., D. Michel, et al. (1999). "Sources, sinks and resuspension of suspended particulate matter in the eastern English Channel measurements and prediction." <u>Continental Shelf Research</u> **19**(15-16): 1933-1957.
- VENN, J. F., G. T. MARDELL, et al. Current measurement by long range HF ground-wave radar. <u>Source:</u>; pp.783-786 in, IGARSS 88 Symposium. Vol. 2. <u>Noordwijk: ESA Publications Division. [ESA SP-284]</u>; 1988.
- Venn, J. F., G. T. Mardell, et al. Current measurement by long range HF (high frequency) ground-wave radar. <u>Source:</u> ; 4 pp; 1988.
- VERBOOM, G. K., J. G. D. RONDE, et al. A fine grid tidal flow and storm surge model of the North Sea. <u>Source: Continental Shelf Research; Continental Shelf Research</u>, 12 [2/3], 213-233.; 1992.
- Vincent, C. E., S. W. Marsh, et al. Spatial and temporal structures of suspension and transport over megaripples on the shore face. <u>Source: J G R: Journal of Geophysical Research: Oceans; VOL. 104, NO. C5, pp. 11,215-11,224; 1999.</u>
- Vincent, C. E. and P. D. Osborne Predicting suspended sand concentration profiles on a macro-tidal beach. <u>Source: Continental Shelf Research; VOL. 15, NO. 13, pp. 1497-1514; 1995.</u>
- Vincent, C. E. and O. J. Smith Measurements of waves in Southampton water and their variation with the velocity of the tidal current. <u>Source: Estuarine and Coastal Marine Science</u>; 4(6), pp. 641-652; 1976, illus., Abs., refs. (1 in Ger.).
- Visser, M., S. Batten, et al. Time series analysis of monthly mean data of temperature, salinity, nutrients, suspended matter, phyto- and zooplankton at eight locations on the Northwest European Shelf. <u>Source: Deutsche Hydrographische Zeitschrift; VOL. 48, NO. 3-4, pp. 299-323; 1996</u>.
- VOULGARIS, G. and M. B. COLLINS Suspended sediment transport in the nearshore region. Source: ; In, UK Oceanography 90. Challenger Society conference held Polytechnic South West, Plymouth, 10-14 September, 1990. Programme and abstracts of papers. Plymouth: Polytechnic South West.
- Voulgaris, G., M. P. Wilkin, et al. The in situ passive acoustic measurement of shingle movement under waves and currents: Instrument (TOSCA) development and preliminary results. <u>Source: Continental Shelf Research; VOL. 15, NO. 10, pp. 1195-1211; 1995</u>.

- Voulgaris, G., M. Workman, et al. Measurement Techniques of Shingle Transport in the Nearshore Zone. <u>Source: Journal of Coastal Research; VOL. 15, NO. 4, pp. 1030-1039; 1999</u>.
- VRIES, J. W. D. The implementation of the WAQUA/CSM-16 model for real time storm surge forecasting. <u>Source:</u>; <u>Koninklijk Nederlands Meteorologisch</u> Instituut, Technical Report TR-131, 36pp.; 1991.
- Walden, A. T. and P. Prescott Identification of trends in annual maximum sea levels using robust locally weighted regression. <u>Source: Estuarine, Coastal and Shelf Science; vol. 16, no. 1, pp. 17-26; 1983.</u>
- WALLACE, H. Sealevel & shoreline between Portsmouth & Pagham for the past 2500yrs with some thoughts on how the Sussex-Hampshire coastal plain may best survive the rising sea. Part 1. Source: ; UK: Hume Wallace. 61pp.; 1990.
- Wallingford, H. R. (1993). South coast Seabed Mobility Study Summary Report.
- Wallingford, H. R. (1999). Sandown Long Sea Outfall Sedimentation Study for Sandown Bay.
- Walters, R. A. A model for tides and currents in the English Channel and southern North Sea. <u>Source: Advances in Water Resources; vol. 10, no. 3, pp. 138-148; 1987.</u>
- WALTERS, R. A. and F. E. WERNER Nonlinear generation of overtides, compound tides, and residuals. <u>Source:</u>; pp.297-320 in, <u>Tidal hydrodynamics</u>, [ed.B.B.Parker] . New York: <u>John Wiley & Sons. 883pp.</u>; 1991.
- Wang, D.-P., D. Chen, et al. Coupling between mixing and advection in a shallow sea front. Source: Continental Shelf Research; vol. 10, no. 2, pp. 123-136; 1990.
- Water, S. Worthing HNDA Determination of Nutrient Box Model Exchange Rate.
- Water, S. (1982). A Preliminary Water Movement Study off Cowes Isle of Wight.
- Water, S. (1983). Eastney Outfall Solent Modelling Studies.
- Water, S. (1986). Newhaven Outfall Model Study.
- Water, S. (1988). Mathematical Modelling Study of a Sea Outfall for Cowes Isle of Wight.
- Water, S. (1996). Information to Support Deemed to Full Discharge Consent Application Hastings and Bexhill Long Sea Outfalls Report No 1.
- Water, S. (1996). HNDA Comprehensive Studies Determination of Nutrient Box Model Exchange Rate.
- Water, S. (1996). HNDA Comprehensive Study Determination of Nutrient Loads for Box Model.
- Water, S. (1996). HNDA Comprehansive Studies Determination of Nutrient Box Model Exchange Rate.
- Water, S. (1997). Water Quality modelling Study for the UPM Scheme of North Coast of Isle of Wight Woodvale/Gurnard Outfall.
- Water, S. (1997). Water Quality Modelling Study for the UPM Scheme of North Coast of Isle of Wight Norton Outfall.
- Water, S. (1997). Water Quality Modelling Study for the UPM Scheme of North Coast of Isle of Wight.
- Water, S. (1997). Newhaven Seaford Hydrodynamic Model Verification.
- Water, S. (1997). Bognor regis HNDA Determination of Nutrient Box Model Exchange Rate.
- Water, S. (1997). Shoreham HNDA Determination of Nutrient Box Model Exchange Rate.
- Water, S. (1997). Sandown HNDA Determination of Nutrient Box Model Exchange

- Rate.
- Water, S. (1997). Portobello HNDA Determination of Nutrient Box Model Exchange Rate.
- Water, S. (1997). Newhaven/Seaford HNDA Determination of Nutrient Box Model Exchange Rate.
- Water, S. (1997). Littlehampton HNDA Determination of Nutrient Box Model Exchange Rate.
- Water, S. (1997). Eastbourne HNDA Determination of Nutrient Box Model Exchange Rate.
- Water, S. (1997). Comprehensive Study Sandown Long Sea Outfall Main Report.
- Water, S. (1997). Comprehensive Study Eastbourne LSO Main Report.
- Water, S. (1997). Comprehensive Study Littlehampton Long Sea Outfall Main Report.
- Water, S. (1997). Comprehensive Study Worthing Long Sea Outfall Main Report.
- Water, S. (1997). Comprehensive Study Shoreham Long Sea Outfall Main Report.
- Water, S. (1997). Comprehensive Study Hastings Long Sea Outfall Main Report.
- Water, S. (1997). Portobello LSO Assessment of Initial Dilutions.
- Water, S. (1997). Bexhill/Hastings HNDA Determination of Nutrient Box Model Exchange Rate.
- Water, S. (1997). Portseaclean UWWTD Enhancement Scheme Initial Dilution and Secondary Dispersion Survey.
- Water, S. (1997). Environmental Impact of the Wastewater from Desalination Through the North Deal Outfall.
- Water, S. (1998). Worthing and Shoreham Long Sea Outfalls Wind Sensitivity Analysis.
- Water, S. (1998). Seaclean Wight north Coast Headworks and Transfer Mains Design Statement.
- Water, S. (1998). Water Quality Modelling Study for the UPM Scheme of North Coast of Isle of Wight Ryde Outfall.
- Water, S. (1998). Water Quality Modelling Study for the UPM Scheme of North Coast IOW Cowes Outfall.
- Water, S. (1998). Water Quality Modelling Study for the UPM Scheme of North Coast IOW Norton Outfall.
- Water, S. (1998). Water Quality Modelling Study for the UPM Scheme of North Coast IOW Woodvale/Gurnard outfall.
- Water, S. (1998). The Solent and the Isle of Wight Tidal Hydrodynamic Model Revisions.
- Water, S. (1999). Sandown UWWTD Enhancement Scheme Water Quality Modelling Modelling of the revised Outfall Position.
- Water, S. (1999). Springvale, Binstead, Salterns, Seagrove Bay and Seaview Preliminary Environmental assessment (Marine Issues).
- Water, S. (1999). "Little Testwood Lake Water Quality Modelling. Model Refinement, Calibration, and Verification Tests of Sensitivity to Winds, Abstraction Rates and Diffusive Structures.".
- WATSON, C. J. H., R. J. SOUTER, et al. Combinations of parameters. <u>Source:</u>; pp.117-139 in, <u>Metocean parameters parameters other than waves.</u>
 <u>Supporting document to 'Offshore installations: guidance on design, construction and certification environmental considerations'. Department of Energy, Offshore Technology Report OTH 89 299, 151pp.; 1990.</u>
- WEBB, B. Energy generation: six per cent of solution. [Department of Energy plans

- for Severn estuary barrage]. Source: ; Nature, 342 [6246], p.111.; 1989.
- Webb, M. P. and C. E. Vincent Comparison of time-averaged acoustic backscatter concentration profile measurements with existing predictive models. Source: Marine Geology; VOL. 162, NO. 1. pp. 71-90; Elsevier Science B.V., P.O. Box 211 AE Netherlands: E-mail: nlinfo-flsevier.nl.
- Webber, N. B. Hydrography and water circulation in the Solent. <u>Source:</u>; <u>Nat. Environ. Res. Counc. Publs.</u>, <u>Ser. C, (no. 22).</u>, <u>In: The Solent estuarine system. An assessment of present knowledge.</u>, <u>p. 25-35.</u>, <u>Natural Environment Research Council, Swindon (UK).</u>, <u>Publ. by: Nat. Environ. Res. Counc.</u>; <u>Swindon (UK).</u>; <u>1980</u>.
- WEBER, S. L. Surface gravity waves and turbulent bottom friction: the evolution of the wind-wave spectrum in shallow seas. <u>Source:</u>; <u>Rijksuniversiteit de Utrecht PhD Thesis</u>, 128pp.; 1989.
- Wells, N. C., D. J. Baldwin, et al. Modelling of extreme storm surge events in the English Channel for the period 14-18 December 1989. Source: Global Atmosphere and Ocean System; vol. 7, no. 4, pp. 275-294; 2001,; Gordon & Breach Science Publishers; International Publishers Distributor P.O. Box 3054 Langhorne PA 19047-3054 USA.
- WERNER, F. E. and D. R. LYNCH Harmonic structure of English Channel\Southern Bight tides from a wave equation simulation. <u>Source: Advances in Water Resources</u>; Advances in Water Resources, 12 [3], 121-142.; 1989.
- Werner, F. E. and D. R. Lynch Field verification of wave equation tidal dynamics in the English Channel and southern North Sea. <u>Source: Advances in Water Resources; vol. 10, no. 3, pp. 115-125; 1987</u>.
- WERNER, F. E. E. Second tidal flow forum. [Proceedings of the Seventh International conference on computational methods in water resources, Massachusetts Institute of Technology, Boston, 14 June 1988]. Source: ; Advances in Water Resources, 12 [3], 106-164, & 12 [4], 166-220.; 1989.
- West, E. A. S. (Ongoing). Tidal Waters Report Database.
- West, J. R. and K. O. K. Oduyemi Turbulence measurements of suspended solids concentration in estuaries. <u>Source: Journal of Hydraulic Engineering; vol. 115,</u> no. 4, pp. 457-474; 1989.
- West, J. R., K. O. K. Oduyemi, et al. The field measurement of sediment transport parameters in estuaries. <u>Source: Estuarine, Coastal and Shelf Science; vol.</u> 30, no. 2, pp. 167-183; 1990.
- West, J. R., K. O. K. Oduyemi, et al. Some observations on the effect of vertical density gradients on estuarine turbulent transport processes. <u>Source:</u> Estuarine, Coastal and Shelf Science; vol. 32, no. 4, pp. 365-383; 1991.
- West, J. R. and A. Y. A. Sangodoyin Depth-mean tidal current and sediment concentration relationships in three partially mixed estuaries. <u>Source:</u> <u>Estuarine, Coastal and Shelf Science; vol. 32, no. 2, pp. 141-159; 1991.</u>
- WEST, J. R. and K. SHIONO The structure of turbulence in partially mixed estuaries. Source: ; pp.196-210 in, Physical processes in estuaries, [ed.J.Dronkers & W.Van Leussen] . Berlin: Springer Verlag. 560pp.; 1988.
- WEST, J. R. and K. SHIONO Vertical turbulent mixing processes on ebb tides in partially mixed estuaries. <u>Source: Estuarine, Coastal and Shelf Science;</u> Estuarine Coastal and Shelf Science, 26 [1], 51-66.; 1988.
- West, J. R., R. J. Uncles, et al. Longitudinal dispersion processes in the upper Tamar Estuary. <u>Source: Estuaries; vol. 13, no. 2, pp. 118-124; 1990</u>.

- WHITE, P. A. Winds. Source: ; pp.1-22 in, Metocean parameters parameters other than waves. Supporting document to 'Offshore installations: guidance on design, construction and certification environmental considerations'.

 Department of Energy, Offshore Technology Report OTH 89 299, 151pp.; 1990.
- WHITE, P. A. Temperatures. <u>Source:</u>; pp.73-83 in, <u>Metocean parameters parameters other than waves. Supporting document to 'Offshore installations: guidance on design, construction and certification environmental considerations'. <u>Department of Energy, Offshore Technology Report OTH 89</u> 299, 151pp.; 1990.</u>
- WHITEHOUSE, R. and H. MITCHENER Observations of the morphodynamic behaviour of an intertidal mudflat at different timescales. Source: Spec Publ Geol Soc Lond; In: BLACK, KS; PATERSON, DM & CRAMP, A [Eds]: Sedimentary processes in the intertidal zone; Issue 139; Pages 255-271; Year 1998.
- Whitehouse, R. J. S., P. Bassoullet, et al. The influence of bedforms on flow and sediment transport over intertidal mudflats. <u>Source: Continental Shelf Research; VOL. 20, NO. 10-11, pp. 1099-1124; 2000</u>.
- Wilding, A. J., M. B. Collins, et al. Tidal and non-tidal variations in sea level. /[Presented at: Interdisciplinary Symposium on Industrialised Embayments and their Environmental Problems; Swansea (UK); 26 Sep 1979]. Source: ; In: Industrialised embayments and their environmental problems. A case study of Swansea Bay.; 1979.
- Wilkinson, R. H. Variation of roughness length of a mobile sand bed in a tidal flow. Source: Geo-Marine Letters; vol. 5, no. 4, pp. 231-239; 1986.
- WILLIAMS, J. J. Physical and dynamic properties of Lundy sand. <u>Source:</u> ; <u>Proudman Oceanographic Laboratory</u>, <u>Report</u>, <u>No.3</u>, <u>30pp.</u>; <u>1988</u>.
- Williams, J. J., P. D. Thorne, et al. Measurements of turbulence in the benthic boundary layer over a gravel bed. <u>Source: Sedimentology; vol. 36, no. 6, pp. 959-971; 1989</u>.
- Williams, J. J., P. D. Thorne, et al. Comparisons between acoustic measurements and predictions of the bedload transport of marine gravels. <u>Source:</u> Sedimentology; vol. 36, no. 6, pp. 973-979; 1989.
- Williams, W. P. and I. o. C. E. (UK) Electrical stability of the Severn Barrage generation. Source: ; pp. 115-124; 1987; (TIDAL POWER: PROCEEDINGS OF THE SYMPOSIUM ORGANIZED BY THE INSTITUTION OF CIVIL ENGINEERS AND HELD IN LONDON, 30-31 OCTOBER 1986).
- Williamson, H. J. and M. C. Ockenden ISIS: An instrument for measuring erosion shear stress in situ. Source: Estuarine, Coastal and Shelf Science; VOL. 42, NO. 1, pp. 1-18; 1996.
- Willmott, A. J. and P. D. Edwards A numerical model for the generation of tidally forced nonlinear internal waves over topography. <u>Source: Continental Shelf Research; vol. 7, no. 5, pp. 457-484; 1987</u>.
- Wingfield, R. (1992). <u>Modelling Holocene sea levels in the Irish and Celtic Seas</u>. International coastal congress, Kiel; Germany, Frankfurt am Main.
- Witting, J. M. Wave blocking by adverse ocean currents. <u>Source: Eos; Summary only.</u>; s. American Geophysical Union.vol. 64, no. 45, p. 732; 1983.
- Wolf, J. A 3-D model of the Severn Estuary. <u>Source: Elsevier Oceanography Series:</u>
 <u>Incl. bibliogr.: 22 ref.; NYvol. 45, pp. 609-624; 1987; (THREE DIMENSIONAL MODELS OF MARINE AND ESTUARINE DYNAMICS;</u>

- Nihoul, J.C.J.; Jamart, B.M. (eds.)).
- Wollast, R. and L. Chou Ocean Margin EXchange in the Northern Gulf of Biscay: OMEX I. An Introduction. <u>Source: Deep-Sea Research. Part 2: Topical Studies in Oceanography</u>; VOL. 48, NO. 14-15, pp. 2971-2978; 2001.
- Woodworth, P. L. A search for accelerations in records of European mean sea level.

 <u>Source: International Journal of Climatology; vol. 10, no. 2, pp. 129-143;</u>
 1990.
- WOODWORTH, P. L. Trends in U.K. mean sea level. <u>Source:</u>; <u>Marine Geodesy, 11</u> [1], 57-87.; 1987.
- WOODWORTH, P. L. Measuring and predicting long term sea level changes. Source: ; NERC News, No.15, 22-25.; 1990.
- Woodworth, P. L., S. M. Shaw, et al. Secular trends in mean tidal range around the British Isles and along the adjacent European coastline. <u>Source: Geophysical Journal International; vol. 104, no. 3, pp. 593-609; 1991.</u>
- Woodworth, P. L., N. E. Spencer, et al. European Network of Interest in the Measurement and Analysis of Mean Sea Levels from Tide Gauge Records. Source: REP. PROUDMAN OCEANOGR. LAB. BIDSTON; no. 7, 44 pp; 1989.
- Woodworth, P. L. and J. P. Thomas Determination of the major semidiurnal tides of the Northwest European continental shelf from GEOSAT altimetry. Source: J G R: Journal of Geophysical Research: Oceans | Journal of Geophysical Research; VOL. 95, NO. 3, pp. 3061-3068; 1990.
- Woolnough, S. J., J. R. L. Allen, et al. An exploratory numerical model of sediment deposition over tidal salt marshes. <u>Source: Estuarine, Coastal and Shelf Science</u>; VOL. 41, NO. 5, pp. 515-543; 1995.
- Wright, P. Long term changes to the positions and heights of sandwaves in the southern North Sea. <u>Source: International Hydrographic Review; vol. 69, no. 2, pp. 113-128; 1992.</u>
- Wu, W., W. Rodi, et al. (2000). "3D Numerical Modeling of Flow and Sediment Transport in Open Channels." <u>Journal of Hydraulic Engineering</u> **126**(1): 4-15.
- WU, X. and R. A. FLATHER Hindcasting waves using a coupled wave-tide-surge model. Source: ; pp.159-170 in, Third International Workshop on Wave hindcasting and forecasting, Montreal, Quebec, May 19-22, 1992. Preprints. Ontario: Environment Canada. 400pp.
- WU, X., R. A. FLATHER, et al. A third generation wave model of European continental shelf seas with depth and current refraction due to tides and surges and its validation using GEOSAT and buoy measurements. <u>Source:</u> Proudman Oceanographic Laboratory, Report, No.33, 48pp.; 1994.
- Wyatt, L. The effect of fetch on the directional spectrum of Celtic Sea storm waves. Source: Journal of Physical Oceanography; VOL. 25, NO. 6, pp. 1550-1559; 1995.
- WYATT, L. R. Ftech effects on the directional spectrum of storm waves in the Celtic Sea. Source: ; pp.41-42 in, UK Oceanography '94, University of Stirling, Scottish Association for Marine Science, 29 August-2 September 1994.

 Programme and abstracts. Stirling: University of Stirling, for Challenger Society for Marine Science. 101pp.
- WYATT, L. R. Significant waveheight measurement with HF radar. <u>Source:</u>; International Journal of Remote Sensing, 9 [6], 1087-1095.; 1988.
- Wyatt, L. R., J. Venn, et al. Ocean surface wave and current measurement with HF ground-wave radar. <u>Source:</u>; pp. 15-26; 1986; (PAPERS PRESENTED AT

- THE INTERNATIONAL CONFERENCE ON MEASURING TECHNIQUES OF HYDRAULICS PHENOMENA IN OFFSHORE, COASTAL AND INLAND WATERS. LONDON, ENGLAND: 9-11 APRIL, 1986).
- Xing, J. and A. M. Davies The influence of shelf edge flows and wind upon the circulation on the Malin Shelf and in the Irish Sea. <u>Source: Continental Shelf</u> Research; VOL. 21, NO. 1, pp. 21-45; 2001.
- Young, E. F., J. N. Aldridge, et al. Development and validation of a three-dimensional curvilinear model for the study of fluxes through the North Channel of the Irish Sea. <u>Source: Continental Shelf Research; VOL. 20, NO. 9, pp. 997-1035; 2000</u>.
- Young, E. F., J. Brown, et al. Application of a large area curvilinear model to the study of the wind-forced dynamics of flows through the North Channel of the Irish Sea. <u>Source: Continental Shelf Research; vol. 21, no. 13-14, pp. 1403-1434</u>; 2001.
- Yu, C. S., M. Fettweis, et al. Tidal flow simulation in the English Channel and southern North Sea. <u>Source: Advances in Water Resources; vol. 12, no. 4, pp. 194-203; 1989.</u>
- Zalesny, V. B. [Numerical analysis for tides in littoral seas]
- Calcul numerique des marees dans les mers littorales. <u>Source: Annales Hydrographiques</u>; 5(1), 249-253 ; 1977.