


North East
Marine Plan
Modifications
: overview
and summary
of
consultation



...ambitious for our seas and coasts

### © Marine Management Organisation 2020

You may use and re-use the information featured on this website (not including logos) free of charge in any format or medium, under the terms of the Open Government Licence. Visit <a href="https://www.nationalarchives.gov.uk/doc/open-government-licence/">www.nationalarchives.gov.uk/doc/open-government-licence/</a> to view the licence or write to:

Information Policy Team
The National Archives
Kew
London
TW9 4DU

Email: psi@nationalarchives.gsi.gov.uk

Information about this publication and further copies are available from:

Marine Management Organisation Lancaster House Hampshire Court Newcastle upon Tyne NE4 7YH

Tel: 0300 123 1032

Email: info@marinemanagement.org.uk

Website: <a href="https://www.gov.uk/mmo">www.gov.uk/mmo</a>

If referencing this document, please cite it as: North East Plan Modifications: overview and summary of consultation 2020

# **Contents**

1.	Introduction	4
2.	Purpose	4
3.	Engagement and consultation	4
	3.1 Stakeholder engagement prior to public consultation	.5
	3.2 Stakeholder engagement during the consultation	.5
	3.3 Assurance processes within plan production	.5
4.	Overview of consultation responses	6
	4.1 Assessment of the consultation responses	6
	4.2 Follow up discussions following consultation responses	6
	4.3 Respondent profile	.7
5.	Summary of changes to the consultation documents	8
	Following an overview of the consultation questions, a summary is provided of changes made (Table 1) or not made (Table 2) in response to a summary of the comments received from the consultation. The focus is on relevant comments where changes were suggested or requested rather than comments that did not require amendments, for example those in agreement with the draft plan text or which reiterated the importance of various aspects of a particular plan policy. Where comments or changes have not bee actioned a short explanation has been provided (see Table 2)	n .8 .8
Αı	nnex A4	
Fi M Fi ch	gures  gure 1 Breakdown of respondent profile to the consultation on the Draft North East arine Plan Documents by sector	h .9
Ta	ibles	
	ble 1 Table showing summary of change by section	

### 1. Introduction

The North East Marine Plan provides a framework to guide the sustainable development of the north east marine plan areas. It has been prepared and adopted under the <u>Marine and Coastal Access Act 2009</u>.

Public consultation on the <u>Draft North East Marine Plan and Technical Annex</u> (and on the Draft North West, South East, and South West Marine Plans and Technical Annexes) was held between the 14 January and 20 April 2020. The 'Revised statements of public <u>participation – North East'</u> describes the Marine Management Organisation's process for analysing the consultation responses, which includes the publication of a modifications report summarising the comments received and the resultant changes made to the <u>Draft North East Marine Plan and Technical Annex</u>.

In fulfilling its obligations as set out in the <u>Revised statements of public participation – North East</u>, the Marine Management Organisation has produced this modifications report, which includes:

- a summary of responses to the consultation
- an overview of changes made
- an overview of changes not deemed appropriate

# 2. Purpose

In accordance with the <u>Marine and Coastal Access Act 2009</u> Schedule 6, Section 15(7), the Marine Management Organisation are required to publish statements detailing the modifications made to the <u>Draft North East Marine Plan and Technical Annex</u> and the reasons for the amendments. The purpose of this document is to provide the above requirements and to summarise:

- previous engagement on the iterative process prior to the development of the <u>Draft</u>
   <u>North East Marine Plan and Technical Annex</u>
- the engagement process for the Draft North East Marine Plan and Technical Annex
- the responses received during consultation, including the levels of agreement with the marine plan supporting sustainable development and compliance with the <u>Revised statements of public participation – North East</u>
- the changes made to the <u>Draft North East Marine Plan and Technical Annex</u> following consultation

# 3. Engagement and consultation

Throughout the development of the North East Marine Plan, extensive engagement has been carried out with stakeholders prior to, during and following public consultation.

## 3.1 Stakeholder engagement prior to public consultation

The development of the Draft North East, North West, South East and South West Marine Plans was undertaken in parallel and followed an iterative process, which began in 2016 with an initial engagement period of launch events and a 'call for issues'. A total of three iterations of marine plan products were developed with stakeholder engagement and involvement throughout the process. Each of the three iterations were made up of nine month periods of marine plan development work, followed by three months of stakeholder engagement. After each period of engagement, stakeholder responses were analysed and used to build the next iteration.

Further details on the engagement undertaken for each iteration, including the number of responses received, are available at the links below:

- Marine plans iteration 1 engagement summary
- Marine planning: second outputs for north east, north west, south east and south west marine plan areas Marine Planning engagement events
- Marine Planning: Iteration 3 engagement for the north east, north west, south east and south west marine plan areas
- <u>Draft North East, North West, South East and South West Marine Plans: Consultation</u>
   <u>Summary 2020</u>

Between each iteration, targeted engagement was undertaken with stakeholder groups to address specific issues.

### 3.2 Stakeholder engagement during the consultation

The <u>Draft North East, North West, South East and South West Marine Plans: Consultation Summary 2020</u> details the stakeholder engagement undertaken to support the public consultation. In summary, the activities undertaken included:

- hosting the <u>Draft North East Marine Planning Consultations 2020 Webinar</u>, attended by 35 stakeholders: responses to the questions raised are provided within the published <u>questions and Answers from the North East Marine Planning Webinar</u> and have been shared with stakeholders
- providing implementation training sessions which were attended by 175
   representatives from 11 local authorities and other decision making groups
- publishing a range of communications and supporting material
- promoting interest around the launch of the consultation using both print and social media
- extending the consultation period by two weeks in response to the COVID-19 health emergency

## 3.3 Assurance processes within plan production

The development of the North East Marine Plan has been complemented and informed by several assurance processes, including formal statutory assessments (ie Habitats Regulations

Assessment and Sustainability Appraisal). Further assurances in the development of the North East Marine Plan were provided through the following:

- Marine Planning Programme Board: includes representatives from government departments and provides assurance on delivery of the marine planning programme
- Peer Review Panel: a small group of independent specialists and experts who
  provide technical and user assurance to ensure that processes and outputs are
  robust
- Stakeholder Focus Group: includes representatives from a range of stakeholders and acts as a sounding board rather than providing assurance
- Statutory Nature Conservation Bodies: ensure that the Habitats Regulations
   Assessment has been prepared correctly and are required to sign off the final
   appropriate assessment
- Sustainability Appraisal Advisory Group: includes a range of statutory and nonstatutory representatives, they advise on the processes and outputs of the Sustainability Appraisal

# 4. Overview of consultation responses

## 4.1 Assessment of the consultation responses

The Marine Management Organisation undertook a thorough process to analyse the comments received during the public consultation of the <u>Draft North East Marine Plan and Technical Annex</u>, including:

- importing the outputs of the Citizen Space consultation tool and transcribing written responses into an analysis database
- identifying whether comments required amendments to the marine plan documents and recording an action against every comment in the analysis database
- identifying whether further engagement with stakeholders, based on their consultation response, was required (see Section 4.2)
- identifying comments made in response to the Draft North East Marine Plan
   Documents that were also relevant to the Draft North West, South East and South
   West Marine Plan Documents
- identifying whether there were any unresolved issues which would require an Independent Investigation
- sending relevant comments to the external contractors to revise the Sustainability Appraisal
- testing the analysis approach with the Peer Review Panel

### 4.2 Follow up discussions following consultation responses

Where required, the Marine Management Organisation undertook targeted engagement with relevant stakeholders to follow up on specific comments raised during consultation on the <u>Draft North East Marine Plan and Technical Annex</u> to agree a suitable resolution. The engagement process included:

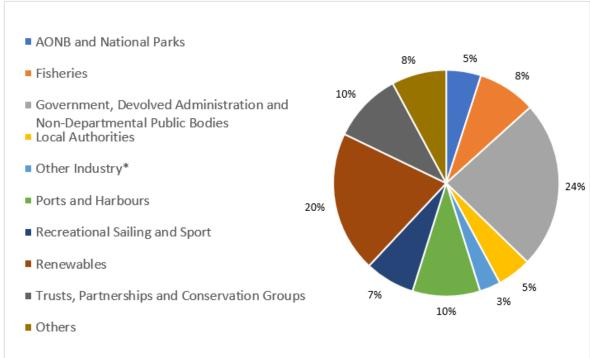
- discussing comments with 19 stakeholders to clarify comments made, or to discuss significant matters raised during consultation, where required; follow up emails were also sent to seek clarification on consultation responses
- where required, a note of the discussion was shared with stakeholders to confirm any outstanding actions and/or the resolution suggested
- following the assessment of comments received, government departments and delivery partners were engaged, in addition to any existing planned activities, through email and via telephone, as required

## 4.3 Respondent profile

A total of 91 responses, with 2,582 individual comments, were received to the consultation on the <u>Draft North East Marine Plan and Technical Annex</u>. Please note that these totals include responses received from stakeholders who had selected multiple plan areas to respond to in a single response.

A breakdown of the respondent profile to the consultation on the <u>Draft North East Marine Plan and Technical Annex</u>, by sector, is presented in <u>Error! Reference source not found.</u>.

Figure 1 Breakdown of respondent profile to the consultation on the Draft North East Marine Plan Documents by sector



<sup>\*</sup>Aggregates, Aquaculture, Cables, Carbon Capture and Storage, Oil and Gas

# 5. Summary of changes to the consultation documents

Following an overview of the consultation questions, a summary is provided of changes made (Table 1) or not made (Table 2) in response to a summary of the comments received from the consultation. The focus is on relevant comments where changes were suggested or requested rather than comments that did not require amendments, for example those in agreement with the draft plan text or which reiterated the importance of various aspects of a particular plan policy. Where comments or changes have not been actioned a short explanation has been provided (see Table 2).

# 5.1 Overview of questions asked of respondents

Respondents to the consultation were asked to answer questions on the Draft North East Marine Plan and Draft Technical Annex to structure their response. Questions are detailed in Annex A.

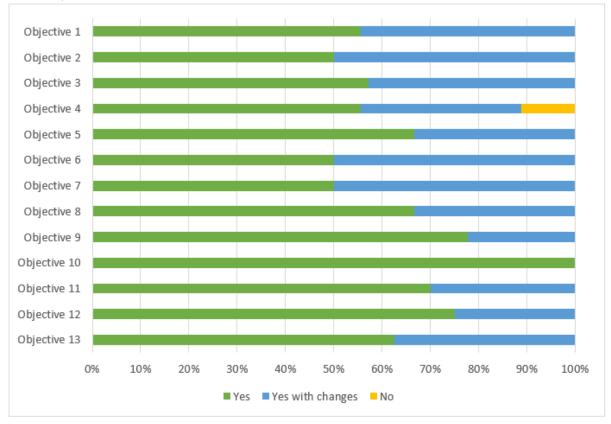
For each section, respondents were asked to state whether they agreed, agreed subject to change or disagreed with content and were invited to provide a comment to justify their answer and/or suggested changes.

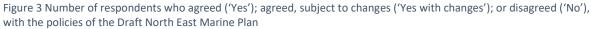
Stakeholder requests for amendments have been considered by taking account of the range of comments received, the marine plan evidence base, and other requirements such as the statutory assessments. Where, on balance, stakeholders were in favour of retaining the existing wording, or suggested a change that would contradict a legal or statutory requirement, the plan or technical annex has not been amended.

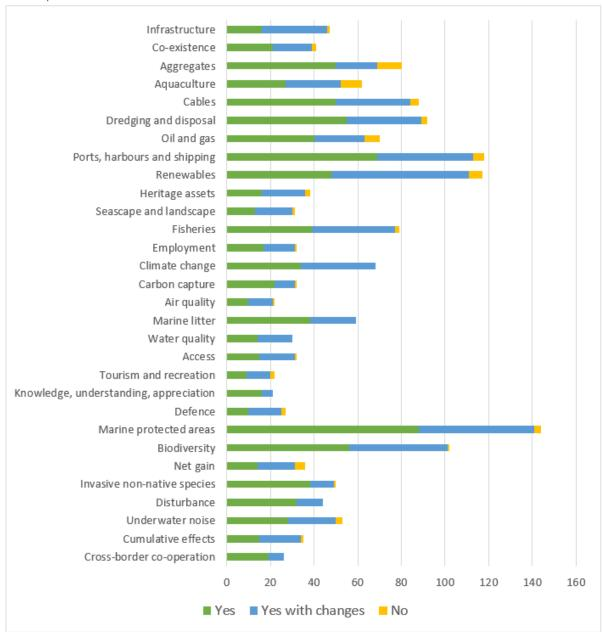
Figure 2 shows the proportion of respondents who agreed; agreed subject to changes; or disagreed, with the objectives of the Draft North East Marine Plan.

Figure 3 shows the number of respondents that agreed; agreed subject to changes; or disagreed with the policies of the <u>Draft North East Marine Plan</u>.









# 5.2 Summary of change by section

Table 1 provides a summary of the comments received from the consultation which resulted in changes being made to the North East Marine Plan and Technical Annex.

Where required, mitigation measures identified as part of the statutory Habitats Regulations Assessment and Sustainability Appraisal have been applied to policies and supporting text.

Structural changes have been made to all policies, including integration of the signposting sections into the policy supporting text and updating of hyperlinks, where required. The definitions provided in Annex 1 Glossary of the Technical Annex have also been updated to provide additional explanation, where necessary.

The North East Marine Plan and Technical Annex have been subjected to a full spelling and grammar check, in addition to an independent proof read of all material.

Table 1 Table showing summary of change by section

Section	Stakeholder comment summary	Resulting change made
Introduction	Clarify how the North East Marine Plan has been future	An additional paragraph clarifying how the marine plan policies have been
and	proofed.	future proofed has been added to Section 1.5 of the North East Marine Plan.
background		
	Clarify the role of the Marine Management	Sections 3.3 and 3.6 have been updated to clarify roles and responsibilities.
	Organisation in decision-making linked to nationally	
	significant infrastructure projects, pre-application	
	discussions and how bordering nations are included in	
	discussions.	
	Provide stronger recognition of the role of the	Reference to the environment strengthened throughout Section 1.2, including
	environment in supporting the local economy.	adding references to 'good environmental status'.

Section	Stakeholder comment summary	Resulting change made
	Clarify that the marine plan policies should not be considered in isolation and that the North East Technical Annex is a statutory document.	Clarification has been provided in Chapters 1 and 2 of the North East Marine Plan alongside guidance in Chapter 3 on how to apply the marine plan, including the technical annex.
	Acknowledge the spatial limitations of plans due to limited data.	Text updated to explain that plans also provide a framework for how and when activities might take place in the plan area and are not just to inform spatial considerations.
	Acknowledge the role coastal partnerships in marine planning and implementation.	Text updated to explain the role of coastal partnerships.
	Include the duty placed on all relevant authorities to have regard to the purposes of Areas of Outstanding Natural Beauty confirmed under the Countryside and Rights of Way Act (2000).	Text updated to reflect duties placed on authorities regarding Areas of Outstanding Natural Beauty.
	Add in-combination effects to the statement which states that plans will address potential cumulative effects.	Text updated to include in-combination effects.
Vision	The vision needs to be more specific to the north east.	The vision has been amended to include the role of the north east in delivering offshore renewable energy and contributing to achieving the UK's net zero target. Reference has also been made to the importance of co-existence and co-location in reducing conflict and balancing economic, environmental and social needs.
	Ensure consistency with other marine plans and the sectors that are included within them.	The structure of the vision across the North East, North West, South East and South West Marine Plans has been aligned to ensure consistency across marine plans.
		Plan Objectives
Overarching comments	No significant comments or associated changes.	

Section	Stakeholder comment summary	Resulting change made
Objective 1	Provide more up-to-date information regarding Teesport needs in Table 1 of the Technical Annex.	Requested amendments have been made.
Objective 2	No significant comments or associated changes.	
Objective 3		
Objective 4 Objective 5 Objective 6	Correct factual errors in the objective wording.	Errors have been corrected.
Objective 7	Update the objective text to include reference to submerged prehistoric landscapes.	Requested amendments have been made.
Objective 8	Update the objective text to include offshore muds as carbon sinks.  NE-CCUS-1 and NE-CCUS-2 should be referenced within	Requested amendments have been made.
	the objective text.	
Objective 9 Objective 10	No significant comments or associated changes.	
Objective 11	Emphasise the importance of enhancement as well as protecting, conserving and restoring biodiversity.	Requested amendments have been made.
Objective 12	No significant comments or associated changes.	
Objective 13	The objective should reference the importance of the Farne and Coquet Islands to seabird breeding.	Requested amendments have been made.
		ies – General Comments
Explore Marine Plans	Clarify that Explore Marine Plans is view only and that marine plan users should consult relevant authorities to discuss data gaps.	Section 3.5 has been updated. Specific references to <a href="Explore Marine Plans">Explore Marine Plans</a> have been included within policies that require consideration of up-to-date spatial data. A link to the <a href="Department for Environment, Food and Rural Affairs">Department for Environment, Food and Rural Affairs</a> <a href="Data Services Platform">Data Services Platform</a> has been added.

Section	Stakeholder comment summary	Resulting change made
Mitigation hierarchy	Clarify how the mitigation hierarchy should be applied, particularly regarding how 'stating the case for proceeding' does not compromise the environment.	The wording of the mitigation hierarchy has been standardised across policies. Section 3.2 of the North East Marine Plan has been updated to clarify the role of the hierarchy, how it should be applied and why the structure differs between policies. Specifically, standardised revisions to the wording and structure of the mitigation hierarchy have been applied to NE-ACC-1; NE-AGG-3; NE-AIR-1; NE-AQ-1; NE-BIO-1; NE-BIO-2; NE-BIO-3; NE-CAB-2; NE-CC-1; NE-CC-3; NE-CE-1; NE-CO-1; NE-DD-2; NE-DIST-1; NE-FISH-2; NE-FISH-3; NE-HER-1; NE-ML-2; NE-MPA-1; NE-MPA-2; NE-MPA-4; NE-PS-1; NE-SCP-1; NE-TR-1; NE-UWN-2 and NE-WQ-1.
Policy strength	Decrease/increase the strength of policies.	Policy strength is dictated by the strength of the underpinning evidence and legislation, as well as balancing individual policies against marine plan policy requirements. All marine plan policies have been assessed as part of the Sustainability Appraisal and Habitats Regulations Assessment.  Policy strength was also subject to engagement during Iteration 2, where economic, environmental and social objectives were considered, and stakeholders invited to choose their preferred option.  Unless otherwise stated (against the relevant policy in this table), policy strength has not changed since the Draft North East Marine Plan was published.
	Achieving a susta	inable marine economy
		astructure
Section 5.1	Include a policy to address existing safeguarded and non-safeguarded landing facilities in the north east.	SE-INF-2 has been adapted and added to the North East Marine Plan as NE-INF-2.
NE-INF-1	Ensure that the wording of NE-INF-1 is consistent across the North East, North West, South East and South West Marine Plans.	Requested amendments have been made.
	Provide a definition of 'appropriate infrastructure'.	Additional detail has been added to the definition of 'appropriate' within the supporting text.

Section	Stakeholder comment summary	Resulting change made		
Co-existence				
Section 5.2	n 5.2 No significant comments or associated changes.			
NE-CO-1	Provide additional information within the supporting text to support policy implementation by decision-makers.	The supporting text has been amended to include a definition of 'co-location' and to provide examples of co-existence, as well as clarifying policy intent with regard to minimising and/or optimising the footprint of a proposal. Additional information has also been added to include mitigation measures required under the Sustainability Appraisal.		
		The supporting text has been amended to acknowledge the need for spatial restrictions for certain activities in order to safeguard access to a resource.		
	A	ggregates		
Section 5.3	No significant comments or associated changes.			
NE-AGG-1	Clarify how 'other development or activities' might be	The policy text has been amended to refer to 'the proposal', rather than 'other		
NE-AGG-2	applied.	development or activity'.		
NE-AGG-3	Clarify whether 'areas of future technical opportunity' are the same as 'areas of high potential' and provide details on how these areas are defined and how they affect other marine users.	The supporting text has been amended to explain that areas of 'future technical opportunity' are based on technical limitation only and do not have regard for existing users of the marine estate, or other factors including cultural and natural resources. Information on the modelling of aggregate extraction areas from The Crown Estate has also been added to the supporting text.		
	Aq	uaculture		
Section 5.4	No significant comments or associated changes.			
NE-AQ-1	Recognition needs to be given to the pacific oyster as an invasive non-native species and the historical impacts associated with its introduction.	Further information regarding the pacific oyster and its historical impacts has been added to the supporting text.		
	Maps of the outputs of the <u>Identification of areas of aquaculture potential in English waters (MMO1184)</u> report must be included in the adopted plan.	Comments received, as part of the consultation, on the <u>I</u> report outputs were fed into validation of the aquaculture model. The outputs of the <u>Identification</u> of areas of aquaculture potential in <u>English waters (MMO1184)</u> report have		

Section	Stakeholder comment summary	Resulting change made
		been included in maps in section 5.4 of the Technical Annex, with instructions and examples, including how to use the mapped outputs.
NE-AQ-2	The policy gives unqualified support for aquaculture, especially if read in isolation.	The definition of 'sustainable aquaculture' and why it is important has been updated. The supporting text has also been amended to clarify that the policy should not be applied in isolation.
	Clarify that the onus is on proponents to ensure that they are avoiding significant adverse impacts on the environment.	Implementation text has been amended to include a non-exhaustive list of significant adverse environmental impacts that should be avoided. The list of consultees has been updated and links to regulatory guidance and tools have been added.
		Cables
Section 5.5	Ensure that the use of terminology is consistent, particularly with regards to the terms 'subsea', 'submarine', 'interconnector' and 'export cables'.	The supporting text has been amended to ensure consistency of subsea and submarine cables. The difference between an interconnector and export cables has also been clarified.
NE-CAB-1	Change 'burial' in the policy to clarify that the intent of burial is for cable protection.	Add clarification of 'burial'.
	Provide more context in the supporting text on when burial is appropriate and when it is not.	Included information on when burial is appropriate to the implementation text.
NE-CAB-2	Define 'future landfall opportunities' and provide further information on how they can be differentiated from 'existing landfall sites'.	The supporting text has been amended to include suggested evidence sources on the determination of 'potential future landfall sites'. Reference to cable bundling/sharing as mitigation measures for reducing impacts on existing landfall sites has also been provided.
	Clarify that NE-CAB-2 is only applicable to the north east inshore marine plan area.	The policy aim has been amended to clarify that NE-CAB-2 applies to the north east inshore marine plan area only.
NE-CAB-3	Clarify how 'compatibility with existing cable assets' should be demonstrated.	The supporting text has been amended to include definitions of ongoing function, maintenance and decommissioning of cables.

Section	Stakeholder comment summary	Resulting change made		
Dredging and disposal				
Section 5.6	Ensure that the <u>Coast Protection Act 1949</u> is referenced	All references to the Coast Protection Act 1949 have been checked, and		
	correctly.	amended where necessary, to ensure that they are correct.		
	Include reference to port and harbour powers that fall under local acts.	Reference to port and harbour powers that fall under local acts has been added into the supporting text.		
	Provide reference to inlets as an example of clearance dredging.	The example of inlets has been added as an example of clearance dredging.		
	Provide a definition of 'major' and 'minor' ports.	Reference to 'major' and 'minor' ports has been removed.		
	Remove the redundant description of 'adjacent areas'.	The description of 'adjacent areas' has been removed.		
	Remove examples of activities that have the potential to impact dredging activity.	Examples of activities that have the potential to impact on dredging activity have been removed.		
NE-DD-1	Add 'significant' to the proponent section of the supporting text.	The proponent section of the supporting text has been amended to include the term 'significant'.		
NE-DD-2	Add 'significant' to the proponent section of the supporting text.	The proponent section of the supporting text has been amended to include the term 'significant'.		
	Change the term 'areas' in the policy wording to 'sites'.	The term 'areas' in the policy wording has been amended to 'sites'.		
	Add reference to The Water Environment (Water	Reference to The Water Environment (Water Framework Directive) (England		
	<u>Framework Directive</u> ) (England and Wales) Regulations 2017.	and Wales) Regulations 2017 has been added.		
NE-DD-3	Clarify the licensing process, particularly with regards	Clarity around the waste hierarchy has been added. The role of the Centre for		
	to alternative use sites.	Environment, Fisheries and Aquaculture Science has been added.		

Section	Stakeholder comment summary	Resulting change made
	Include 'alternative use' in the policy wording for NE-	Alternative use is considered as part of best practice. Clarification that
	DD-3.	alternative use sites are considered as disposal sites has been added to the
		supporting text.
	Add references to the River Basin Management Plans	References to the River Basin Management Plans and Port Maintenance
	and Port Maintenance Dredge Protocol.	Dredge Protocol have been added.
	Add references to The Water Environment (Water	References to The Water Environment (Water Framework Directive) (England
	Framework Directive) (England and Wales) Regulations	and Wales) Regulations 2017, River Basin Management Plans and Port
	2017, River Basin Management Plans and Port	Maintenance Dredge Protocol have been added.
	Maintenance Dredge Protocol.	
		and gas
Section 5.7	No significant comments or associated changes.	
NE-OG-1	Clarify the safeguarding intent of the policy.	Clarification on the implementation of the safeguarding element of the policy
		has been added.
NE-OG-2	No significant comments or associated changes.	
	Ports, harbo	ours and shipping
Section 5.8	Reference to 'harbour administration area' must be	The policy supporting text and associated maps have been amended to reflect
	updated to the correct terminology, 'statutory harbour	correct terminology.
	area'.	
		Mana have been abacked and undeted to answer that they include as many
	Some ports were omitted in the figures or named	Maps have been checked and updated to ensure that they include as many
	incorrectly.	ports as possible given space limitations.
NE-PS-1	The policy needs to better reflect the support for	The policy has been amended to explicitly support sustainable port and
	sustainable port development, as in the National policy	harbour development, in line with the <u>National policy statement for ports</u> .
	statement for ports, align the policy with those in the	
	devolved administration plans.	

Stakeholder comment summary	Resulting change made
The policy should reflect the role of statutory harbour	The policy has been amended to reflect safety of navigation, and compliance
masters to avoid the potential of putting a port or	by statutory harbour authorities with the Open Port Duty and the Port marine
harbour authority in a position that would	safety code.
detrimentally and materially affect safety of navigation,	
or the compliance by the harbour authority with the	
Open Port Duty or the <u>Port marine safety code</u> .	
The supporting text should put a greater emphasis on	Clarification on the role of the harbour master has been added.
consultation with the harbour master.	
The supporting text should put a greater emphasis on	Clarification on the role of the harbour master has been.
consultation with the harbour master.	
	Reference to the Mapping UK shipping density and routes from AIS
	(MMO1066) report, the evidence project that developed the methodology,
	has been added.
	Requested change has been made.
	newables
	Renewable energy targets have been updated.
commitments made in the Conservative Manifesto.	
Clarify the relationship between The Crown Estate and	A paragraph on the relationship between The Crown Estate and the Marine
Marine Planning.	Management Organisation has been added.
This section should consider the future deployment of	An introductory paragraph on floating offshore wind technology has been
technology types other than fixed foundation offshore wind.	added. Updated the supply chain paragraph to also reference opportunities presented by floating offshore wind. A description of location and depth requirements for floating offshore wind has been added and reference to theoretical generating capacity of wave and tidal generating devices provided.
	The policy should reflect the role of statutory harbour masters to avoid the potential of putting a port or harbour authority in a position that would detrimentally and materially affect safety of navigation, or the compliance by the harbour authority with the Open Port Duty or the Port marine safety code.  The supporting text should put a greater emphasis on consultation with the harbour master.  The supporting text should put a greater emphasis on consultation with the harbour master.  Include the methodology for high density shipping as shown in the East Marine Plan and South Marine Plan Technical Annex.  Add reference to environmental legislation.  Rel Update renewable energy targets to reflect the commitments made in the Conservative Manifesto.  Clarify the relationship between The Crown Estate and Marine Planning.  This section should consider the future deployment of technology types other than fixed foundation offshore

Section	Stakeholder comment summary	Resulting change made	
NE-REN-1	Clarify how the policy could be applied in the intertidal	References have been updated to demonstrate how the policy can be applied,	
	area, specifically that this is a marine plan policy that is	specifically reference to the <u>Maximising the socio-economic benefits of marine</u>	
	to be used in conjunction with terrestrial policies.	planning for English coastal communities (MMO1001) report has been	
		replaced with links to supply chain directories and the Offshore Wind: Sector	
		<u>Deal</u> .	
NE-REN-2	No significant comments or associated changes.		
NE-WIND-1	Include other renewable energy technology types.	NE-WIND-1 has become NE-REN-3 and expanded to cover floating offshore	
		wind, wave and tidal energy types.	
	The policy gives unqualified support for renewable	A caveat has been added to the policy wording to reference relevant	
	energy developments, specifically in relation to visual	assessments. A section has been added to make it explicit that NE-REN-3 does	
	impacts on designated landscapes.	not preclude the need to undertake other assessments in order to comply	
		with existing legislation. The link to NE-SCP-1 has been strengthened.	
	Clarify where the spatial data layers underpinning NE-	Link to Marine Data Exchange added for access to Round 4 characterisation	
	WIND-1 are sourced.	reports. Updated layer name in the associated map in line with The Crown	
		Estate terminology.	
	Ensuring a strong, healthy and just society		
		tage assets	
Section 5.10	No significant comments or associated changes.		
NE-HER-1	NE-HER-1 does not differentiate between 'substantial	NE-HER-1 has been amended to differentiate between 'substantial harm', 'less	
	harm', 'less than substantial harm' and 'no harm' as per	than substantial harm' and 'no harm' for greater compatibility with <u>National</u>	
	terrestrial planning.	<u>Planning and Policy Framework</u> . Further amendment has been made to the	
		supporting text to clarify designated and non-designated assets.	
	Seascape and landscape		
Section 5.11	No significant comments or associated changes.		
NE-SCP-1	Include references to protected landscape designations	NE-SCP-1 has been amended to take account of the character, quality and	
	and specific areas or landmarks in the supporting text.	distinctiveness of seascape and landscape generally. Amendments explicitly	
		recognise the specific statutory purposes of designated areas (ie national	
		parks and areas of outstanding natural beauty) as well as world heritage sites	
		and heritage coasts.	

Section	Stakeholder comment summary	Resulting change made	
	Fisheries Fisher		
Section 5.12	Clarify whether policies apply to both recreational and commercial fishing.	Clarification has been added to NE-FISH-1, NE-FISH-2 and NE-FISH-3 to explain that for the purposes of the marine plan, recreational fishing is considered as an activity that falls under the tourism and recreation policy.	
	Policies should reflect the seasonal nature of fisheries. Amend the maps to identify where there is no data rather than no essential fish habitat or activity and add more data for smaller fishing vessels.	The supporting text has been updated to highlight that temporal and seasonal aspects of fisheries activities must be considered, as well as the spatial aspect. Data gaps for smaller fishing vessel activity or essential fish habitat have been highlighted, as well as recommendations to gather additional data from local sources.	
	The historical importance of fisheries to local communities and the need to diversify to remain sustainable should be reflected in the policy supporting text.	Detail has been added to encourage support for diversifying markets into locally-caught fishery products, or proposals that lead to a rejuvenation of local fisheries. Data gaps for smaller fishing vessel activity have been highlighted, as well as recommendations to gather additional data from local sources. A definition of what constitutes a 'sustainable fishery' has been added to NE-FISH-1, NE-FISH-2 and NE-FISH-3 drawing on the Fisheries Bill. Additional examples of predicted climate change impacts on fisheries have been added to the supporting text.	
NE-FISH-1	No significant comments or associated changes.	,	
NE-FISH-2	Concerns were raised that the term 'significant' can be used as a loophole in the Environmental Impact Assessment process and is often detrimental to fishing in decision-making.	Clarification that 'significant adverse impacts' also include the impediment, and not just the prevention of access has been added, as well as the specification that information on traditional fishing grounds should be obtained.	
	Additional spatial information on smaller vessels is required and further clarification on where the burden of proof lies where data is lacking.	Caveats have been added to highlight gaps in the data and to encourage proponents and decision-makers to refer to additional sources of information, particularly for coastal waters.	
NE-FISH-3	Concerns about data gaps in the nursery and spawning grounds map.	Explanations on data gaps have been added, with a recommendation for proponents and decision-makers to gather additional data from local sources.	

Section	Stakeholder comment summary	Resulting change made
	Net gain should be represented in this policy. A	Environmental caveats have been added to the supporting text including
	definition of environmental limits for implementation	signposting to the net gain box within the North East Marine Plan and an
	to be possible is required.	emphasis on the need for an ecosystem approach.
	Em	ployment
Section 5.13	No significant comments or associated changes.	
NE-EMP-1	NE-EMP-1 should recognise the importance of	Policy wording has been updated to clarify support for proposals that will
	maintaining existing employment opportunities and support the creation of quality jobs. Reference to	maintain existing employment opportunities. Supporting text has been amended to acknowledge the importance of maintaining existing and
	relevant plans and strategies should also be provided.	traditional employment opportunities in delivering a net increase in marine- related employment. Support for the creation of quality jobs and land-based skills that support marine-based employment opportunities has also been clarified.
	Provide further detail on identifying 'most deprived areas' beyond the use of national deprivation indices.	The role of Local Planning Authorities in providing additional area specific information on local deprivation beyond the national deprivation indices has been acknowledged.
	Acknowledge the provision of land-based skills that	Reference to relevant supporting plans and strategies has been added.
	support marine-based employment opportunities.	
	Clim	ate change
Section 5.14	No significant comments or associated changes.	
NE-CC-1	Supporting text should illustrate the benefits habitats	The policy wording has been amended to align with Department for
	have on carbon sequestration, including references to submerged peat deposits and forests. Include	Environment, Food and Rural Affairs guidance on climate change. New supporting text has been added, including reference to the net gain box within
	references to habitat restoration and suitable reuse of dredged material.	the Technical Annex which replaces the net gain policy (NE-NG-1). References to peat bogs for carbon sequestration, habitat restoration and better references to Shoreline Management Plans and flood and coastal erosion risk management have been added.
NE-CC-2	Clarify the impacts if proponents cannot meet the policy requirements.	Further guidance has been added for decision-makers for when the policy has not been met.

Section	Stakeholder comment summary	Resulting change made
NE-CC-3	Include references to Shoreline Management Plans, coastal change management areas and flood and coastal erosion risk management.	The suggested references have been added.
	Carbon captur	e, usage and storage
Section 5.15	There should be an additional policy on new carbon capture, usage and storage infrastructure.	NE-CCUS-3 has been introduced to focus on developments associated with industrial clusters and to reflect the current government guidance for clean growth, carbon capture, usage and storage.
	Supporting text for NE-CCUS-1 and NE-CCUS-2 should include outcomes of the Department for Business,	Minor changes have been made to the existing introductory text to reflect the additional NE-CCUS-3 policy and removal of Box 2 which contained
	Energy and Industrial Strategy consultation on the use of oil and gas assets for capture, usage and storage projects.	information on new infrastructure for carbon capture, usage and storage.
NE-CCUS-1	Inconsistencies with wording across the North East Marine Plan and Technical Annex must be corrected.	The policy wording of NE-CCUS-1 has been updated to be consistent throughout the North East Marine Plan and Technical Annex.
NE-CCUS-2	No significant comments or associated changes.	
	Ai	r quality
Section 5.16	Add a reference to net zero carbon emissions.	The definition of 'air quality' has been updated to include reference to net zero. The supporting text has also been updated to include reference to the <a href="Climate Change Act 2008">Climate Change Act 2008</a> target of net zero emissions by 2050.
NE-AIR-1	Clarify that climate change targets apply in relation to this policy.	The supporting text has been updated to include reference to the <u>Climate</u> <u>Change Act 2008</u> target of net zero emissions by 2050.
	Clarify the definition of 'air pollutants'.	The definition of 'air pollution' has been updated to list specific pollutants.
	The supporting text should highlight cross-boundary effects of air quality and emissions.	The supporting text has been updated to highlight cross-boundary effects and signpost to NE-CBC-1.

Section	Stakeholder comment summary	Resulting change made
	Check consistency of policy wording and supporting text between marine plan areas.	Minor changes were made to the policy wording to ensure consistency between marine plans. The policy intent was clarified by amending the title to 'air quality and emissions'.
	Clarify that proposals not meeting legal requirements will not be supported within the policy aim.	Amendments have been made to the policy aim to clarify that proposals that do not meet legal requirements must not be supported.
	Ma	rine litter
Section 5.17	Include negative impacts from recreation as well as tourism.	The supporting text has been amended to recognise that tourism and recreation contribute to marine litter.
	Highlight the links between shellfish aquaculture and marine litter.	The supporting text has been amended to highlight the links between shellfish aquaculture and marine litter.
NE-ML-1	Clarify the definition of lost or discarded fishing gear, the removal of marine litter, waste management and the role of the waste planning authority. Additional clarifications on the definition of 'public authority jurisdiction' and 'marine litter' are also required.	Further clarification of definitions, terms and supporting legislation have been provided in the supporting text, including the provision of examples, where relevant.
	Provide further information on the sources and risks of marine litter.	The supporting text has been amended to further highlight the impacts of marine litter, as well as providing examples of potential sources and pathways of marine litter, including from the terrestrial environment.
	Explain how the application of this policy helps to address the issue of abandoned, lost or discarded fishing gear.	Other revisions to the supporting text include highlighting policy benefits in reducing marine litter and the provision of further information on policy implementation.
NE-ML-2	Acknowledge that it might not be possible to avoid or minimise marine litter. Provide examples to demonstrate how marine litter could be avoided, minimised or mitigated.	Explanation added that mitigation may be required as a means by which the impacts of marine litter can be reduced, if introduction cannot be avoided or minimised. Examples of mitigation have been provided in the supporting text.

Section	Stakeholder comment summary	Resulting change made
	Provide examples of what should be considered in a waste management approach.	Examples of avoiding or minimising marine litter have been added to the supporting text.
		Added requirement that proposals should include information about how they will provide well designed, functional and accessible refuse and recycling storage space which allows for ease of collection.
	Wat	ter quality
Section 5.18	No significant comments or associated changes.	
NE-WQ-1	Update the supporting text to reflect the different requirements for implementation in the inshore and offshore marine plan areas.  Include 'protect' in the policy wording.	The supporting text has been amended to clarify the implementation approaches regarding <a href="The-Water Environment">The Water Environment (Water Framework Directive)</a> (England and Wales) Regulations 2017 out to one nautical mile and then <a href="The-Marine Strategy Regulations">The Marine Strategy Regulations</a> 2010 out to the outer limit of the Exclusive Economic Zone. Reference to the <a href="Estuary Edges">Estuary Edges</a> ecological design advice and how it can support the implementation of this policy has been provided. Reference to proposals clearly outlining baseline classification status for local waterbodies which may be influenced by the activity has also been included. Policy wording has been amended to clarify support for proposals that 'protect' water quality.
		Access
Section 5.19	No significant comments or associated changes.	
NE-ACC-1	Recognise requirements to restrict public access, in certain areas (eg for health, safety and security reasons), and ensure that increased public access does not compromise nature conservation objectives by increasing disturbance to protected species and habitats.	Additional definitions and clarification of policy terms have been included within the supporting text to further recognise public access restriction requirements for policy implementation. Examples of disturbance resulting from increased public access have been included within the supporting text.
	Recognise role of plans and strategies in supporting policy implementation.	The supporting text has been amended to recognise the role of relevant plans and strategies in supporting policy implementation.

Section	Stakeholder comment summary	Resulting change made
Tourism and recreation		
Section 5.20	No significant comments or associated changes.	
NE-TR-1	Highlight potential adverse impacts of tourism and recreation.	The supporting text has been amended to provide additional resources to support decision-makers when implementing the policy, including examples. Amendments have also been made to make the supporting text more specific to the north east marine plan areas.
	Knowledge, understandiı	ng, appreciation and enjoyment
Section 5.21	No significant comments or associated changes.	
NE-SOC-1	NE-SOC-1 is aspirational and needs to not only 'consider', but demonstrate how proposals will enhance public knowledge, understanding, appreciation and enjoyment of the marine environment.	The policy wording has been amended to require proponents to demonstrate how their proposal shall enhance public knowledge, understanding, appreciation and enjoyment of the marine environment.
		Defence Defence
Section 5.22	No significant comments or associated changes.	
NE-DEF-1	Address the differences in the supporting texts between the North East, South East, North West and South West Marine Plans.	Amendments to the supporting texts have been made to ensure consistency across the North East, South East, North West and South West Marine Plans.
	Living within o	environmental limits
	Marine p	protected areas
Section 5.23	Explain which marine protected sites are international, European and national.	Explanations of international, European and national marine protected areas have been added.
NE-MPA-1	Clarify that Ramsar sites are treated as European sites.	Amendments have been made to the supporting text to clarify the legislative process and to signpost to the most up-to-date case law. Reference to relevant byelaws for marine conservation and management of fishing activities has been added.
NE-MPA-2	Provide clearer examples for minimisation and mitigation are needed.	The supporting text has been updated to clarify the legislative process for marine protected areas and the need to consider the latest case law. Marine conservation and management of fishing activities byelaws have been signposted to in the supporting text, including examples.

Section	Stakeholder comment summary	Resulting change made
NE-MPA-3	Standardise the supporting text so that it is in line with	Terminology has been updated to 'may' from 'will likely' to ensure climate
	terminology used by Natural England.	change is not foreseen as inevitable in the text.
NE-MPA-4	The policy needs to be clear that it covers geodiversity.	NE-MPA-4 policy wording has been amended so that 'designated geodiversity' appears in the initial line of the policy. Explanation of geological conservation review sites has been updated. The supporting text now also signposts to the relevant byelaws for marine conservation and management of fishing activities.
	Explain that adverse impacts on geodiversity may	Explanation of wider impacts of adverse impacts on geodiversity has been
	impact areas outside the marine plan areas.	added.
	Bio	odiversity
Section 5.24	There are discrepancies between the policy aim text in	The policy aims of the biodiversity policies have been updated and amended
	the North East Marine Plan and Technical Annex.	to address the discrepancies between the marine plan and technical annex.
	Provide information on habitats and species in the local	Local information on habitats and species has been incorporated into the
	area to improve the local specificity of the marine plan.	supporting text.
NE-BIO-1	Clarify compensation requirements.	The supporting text has been amended to highlight statutory requirements for assessments within marine protected areas, including Habitats Regulations Assessment.
NE-BIO-2	No significant comments or associated changes.	
NE-BIO-3	Clarify that the policy aims to protect habitats from the effect of coastal squeeze.	The supporting text has been amended to clarify the policy's intent to protect habitats from the effects of coastal squeeze.
	Concern about the net gain element of the policy.	The net gain element of NE-BIO-3 has been removed. NE-BIO-3 retains a positive enhancement element of the net gain policy (NE-NG-1) to encourage recovery, enhancement and restoration of coastal habitats.

Section	Stakeholder comment summary	Resulting change made
	Net gain ar	nd natural capital
Section 5.25	Provide further clarity on the implementation of net gain, particularly in relation to proposals within the offshore marine area. Net gain should be delivered	An information box has been provided in the marine plan detailing current biodiversity net gain obligations for terrestrial planning decisions and how biodiversity and net gain principles should be implemented in the marine
	across all proposals, and not just for those that cannot avoid, minimise or mitigate significant adverse impacts.	environment, following engagement with the Department for Environment, Food and Rural Affairs.
NE-NG-1	NE-NG-1 should be removed as the government is yet to determine its approach to delivering net gain in the marine area and discussions over the intertidal biodiversity metric are still ongoing.	NE-NG-1 has been removed from the North East Marine Plan.
		on-native species
Section 5.26	No significant comments or associated changes.	
NE-INNS-1	The policy aim should cover proposals seeking to eradicate invasive non-native species, or those that will avoid or minimise the introduction and/or spread of invasive non-native species.	The policy aim has been amended to include reference to eradication as a biosecurity measure.
	The supporting text should be made specific to the north east marine plan areas. Further examples and clarification of biosecurity measures should be provided within supporting text.	Amendments have been made to the supporting text, including the addition of information specific to the north east marine plan areas and an additional example of a biosecurity measure.
	Clarify what happens if proposals do not adhere to the policy.	The supporting text has been amended to state that proposals will not be supported if they do not adhere to policy.
	Acknowledge that monitoring of invasive non-native species is generally poor.	A statement acknowledging the importance of, and encouraging, monitoring has been added to the supporting text.
NE-INNS-2	Acknowledge that monitoring of invasive non-native species is generally poor.	A statement acknowledging the importance of, and encouraging, monitoring has been added to the supporting text.

Section	Stakeholder comment summary	Resulting change made
	Dis	turbance
Section 5.27	No significant comments or associated changes.	
NE-DIST-1	Additional information on the types and impacts of	Requested amendments have been made.
	disturbance to highly mobile species and management	
	measures is required.	
		rwater noise
Section 5.28	No significant comments or associated changes.	
NE-UWN-1	No significant comments or associated changes.	
NE-UWN-2	The mitigation and minimise examples given in the	Amendments have been made to the supporting text to provide appropriate
	supporting text are incorrect and need to be changed.	examples of measures used to avoid, minimise and mitigate the impacts of
		underwater noise.
		good governance
		ative effects
Section 5.29	No significant comments or associated changes.	
NE-CE-1	Clarify the definition of 'effect'.	Amendments have been made to the supporting text to provide additional
		clarification of 'effect'.
	Include heritage assets as features that may be	
	impacted by cumulative effects.	Reference to heritage assets as potential receptors to cumulative effects has
	impacted by cumulative effects.	been provided.
	Proposals must also consider cross-border cumulative	A section has been added to the supporting text outlining the need for
	effects.	proposals to account for cross-border cumulative effects outside of the north
		east marine plan areas. An additional statement has also been added
		regarding policy implementation and the requirements for cumulative effects
		to be resolved.
	Cross-bore	der co-operation
Section 5.30	No significant comments or associated changes.	
NE-CBC-1	Incorporate 'duty to co-operate' as part of the	The terminology used within the supporting texts has been updated, including
	management process for marine and terrestrial	reference to 'duty to co-operate' within the implementation section.
	planning.	

Section	Stakeholder comment summary	Resulting change made
	Monitoring, review	and reporting overview
Monitoring,	No significant comments or associated changes.	
review and		
reporting		

# 5.3. Summary of no change by section

Table 2 provides a summary of the comments received from the consultation which requested or suggested changes but which did not lead to revision of the North East Marine Plan and Technical Annex Error! Not a valid bookmark self-reference...

Table 2 Table showing summary of no change by section

Section	Stakeholder comment summary	Reason for no change
Vision	Include sector level information in the vision.	Suggested changes to the visions were not made as they were either not
		feasible or were not within the remit of marine planning.
	Marine Pl	an Objectives
Objective 1	Amendments to the high level marine objectives.	The high level marine objectives are set out in the Marine Policy Statement.
Objective 2		
Objective 3	Reassign policies to different objectives.	The marine plan policies will contribute to the delivery of more than one
Objective 4		marine plan objective. However, for clarity of presentation, marine plan
Objective 5		policies have been assigned to the most relevant objective. Marine plan
Objective 6		policies should not be taken in isolation and the plan applied as a whole, as
Objective 7		set out in Section 2.3 of the North East Marine Plan.
Objective 8		
Objective 9		
Objective 10		
Objective 11		
Objective 12		
Objective 13		
		Plan Policies
Policies	Consider other sectors/environment, social or	Marine plan policies should not be taken in isolation and the marine plan
overview	economic impacts within sector specific marine plan policies.	applied as a whole, as set out in Section 2.3 of the North East Marine Plan.
	Two-part policies should be split into separate policies.	Two-part policies have both protect and conserve elements. Which part of the policy is applicable is dependent on the proposal and should be
		determined by the decision-maker.

Section	Stakeholder comment summary	Reason for no change
Definition of terms	Significant.	Significance can vary on the type, scale and location of a proposal.
	Provide sector specific terminology.	Sector specific terminology is used throughout the marine plan documents and is defined in the North East Marine Plan Technical Annex, Annex 1 Glossary.
Co-existence	Potential research opportunities for future evidence projects.	Future research opportunities have been noted and will be considered as part of the Marine Management Organisation's evidence prioritisation.
Aggregates	Define 'proposal'.  Add 'safeguarding' into the policy texts.	'Proposal' as it is written for NE-AGG-1 and NE-AGG-2, incorporates both aggregate and non-aggregate proposals and is for the decision-maker to define.
		Safeguarding is already implied in the policy aim.
Cables	The policy should be clearer that burial is not the preferred option in all cases.	The policy encourages burial but does also recognise that burial is not always appropriate and therefore provides alternatives.
	Change NE-CAB-2 to include consented as well as existing cables.	Changes to policy wording to include 'operation' have not been included as these aspects are captured under 'ongoing function'. The request to change the policy to include consented as well as existing cables has not been actioned. It would be challenging to demonstrate compatibility with a cable that does not yet exist particularly when the exact details of that cable may not yet have been defined.
Dredging and disposal	Narrow the scope of NE-DD-1 to include only navigation maintenance dredging.	The Marine Policy Statement requires that marine plans support all types of dredging activity, where appropriate.
	Change the intention of NE-DD-1 from preventing impacts on dredge activity from other proposals, to support dredging activities in a more positive way.	The current approach of preventing impacts was preferred by most stakeholders during the options development process and stakeholder engagement. Sector level marine plan policies require that proposals for dredging activities consider impacts on other sectors. Furthermore, marine plan policies should not be taken in isolation and the marine plan applied as a whole.

Section	Stakeholder comment summary	Reason for no change
	Specify the criteria within the waste hierarchy in NE-DD-3.	The criteria within the waste hierarchy are referenced within the policy.  Marine plans do not seek to reiterate or replace existing legislation.
	Reference specific types of dredge or disposal activity, such as water injection dredging, in NE-DD-3.	The preferred method of dredge and disposal activity depends on sediment type, transport requirements and environmental implications, therefore it is not appropriate to specify a specific methodology in NE-DD-3.
	Outline how implementation of the activity will be monitored.	A detailed description of monitoring was not included in the marine plan as requirements be would set through licence conditions applied to the proposal.
Oil and gas	The inclusion of oil and gas policies during a period of transition to a more carbon neutral economy is not consistent with the Paris Agreement and UK climate change policies.	The current importance of oil and gas to the UK energy mix in existing legislation needs to be reflected in marine plans.
Ports, harbours and shipping	Include a policy for statutory harbour masters in line with NE-DEF-1 or include the <u>National policy statement</u> for ports in the NE-PS-1 policy text to bring the plan in line with those of other UK devolved administrations.	The <u>National policy statement for ports</u> has been added to the policy wording of NE-PS-1, removing the need for an additional policy.
	NE-PS-2 and NE-PS-3 should be combined.	NE-PS-2 reinforces longstanding international management measures. It accounts for the needs of shipping in International Maritime Organization routes and highlights their importance across all sectors. NE-PS-3 is specific and can only be delivered through marine plans. It bridges the gap in the shipping network, connecting International Maritime Organization measures and proactively makes the case for space for shipping in the face of growing industries with permanent footprints (eg offshore wind farms).
	'Encroach upon' should be removed from NE-PS-2 or added to other policies.	The definition of 'encroachment' is a gradual advance beyond usual or acceptable limits or overstepping a boundary (in this case the International Maritime Organization routes and their buffer zones). This does not apply to

Section	Stakeholder comment summary	Reason for no change
		other sectors as those proposals and their boundaries, as defined by The Crown Estate, are temporary (ie for the duration of the licence, so will not need to be added to other policies or removed from NE-PS-2).
	NE-PS-3 should provide a provision over time to represent future growth in shipping, noting that navigation routes will vary in both position and traffic density over time.	A particular navigation route that might be identified as a constraint during the planning phase of an offshore wind farm could become redundant by the time that development would be due to progress into the offshore construction phase.
Renewables	Spatially define NE-REN-1 to remove automatic support for any proposals that relate to the supply chain.	NE-REN-1 could be applied to a diverse range of businesses. Spatially defining the policy could inadvertently restrict future development of supply chains.
	The policy precludes the requirements of Environmental Impact Assessment, Habitats Regulations Assessment and Sustainability Appraisals.	Introductory text to the marine plan outlines the legislative basis in which marine plan policies sit. The marine plan policies reiterate that policy compliance does not remove the requirement to undertake statutory assessments. The supporting text states that marine plan policies do not preclude any existing requirements.
	Include a nuclear policy.	Nuclear power generation is a nationally significant infrastructure project and largely covered by the terrestrial planning regime. Marine impacts of nuclear deployment are covered by other policies (eg water quality).
Fisheries	Include examples of significant adverse impacts to NE-FISH-2.	Specific examples of significant adverse impacts were not added to NE-FISH-2 as a non-exhaustive list of examples is already included.
	Combine NE-FISH-2 and NE-FISH-3.	NE-FISH-2 could not be combined with NE-FISH-3 because they cover different subjects.
	Include 'conserve' in NE-FISH-3.	The addition of 'conserve' to NE-FISH-3 is not necessary as the mitigation hierarchy manages impacts of other activities on essential fish habitat.

Section	Stakeholder comment summary	Reason for no change
	Information provided by proponents to support	The type and quality of information required is to be determined by the
	applications is biased and inaccurate information.	decision-maker and is determined by legislative requirements (eg <u>The Town</u> and Country Planning (Environmental Impact Assessment) Regulations 2017).
	Provide a definition of what constitutes a sustainable fishery.	Providing a definition of what constitutes a sustainable fishery is not within the remit of marine planning, the supporting text explains that the Fisheries Bill should be consulted for such a definition.
Employment	Include sector specific strategies and reports.	Explicit mention to sector specific strategies and reports has not been provided as they are supported by the higher level policy/guidance documents already referenced in the supporting text. Furthermore, the supporting text clarifies that the policy criteria is not exhaustive and may be supported by other relevant employment and skills strategies.
Climate change, resilience and adaptation	Remove 'significant' from the policy wording of NE-CC-1.	The word 'significant' has been retained in NE-CC-1 as it maintains the proportionality of the policy as habitats in marine protected areas are covered by stronger regulations.
	Explain why NE-CC-1 applies the north east offshore marine plan area.	Offshore sediments also perform carbon sequestration and must therefore be considered in NE-CC-1.
Carbon capture, usage and storage	Provide further guidance on policy implementation, including more detail on infrastructure types or decommissioning standards.	It is not within the remit of the Marine Management Organisation or the marine plan to determine parameters such as decommissioning standards, as this lies with the relevant government departments.
Air quality	Add 'significant' to NE-AIR-1.	Changes do not align with government aspirations within the Clean Air Strategy 2019 and Net Zero 2050 target.
	Align the policy with Local Authority air quality limits and reference carbon neutrality. Add 'local' in front of 'air quality' in the policy text.	The supporting text already accounts for consideration against local targets.
	Provide more scope on proportionality.	The supporting text already allows for decision-makers to apply a proportionate approach, as well as detailing how the mitigation hierarchy should be implemented.

Section	Stakeholder comment summary	Reason for no change
Marine litter	Include reference to the 'collaborative approach' and add an additional clause within the mitigation hierarchy of NE-ML-2 to secure compensation.	Inclusion of the 'collaborative approach' within the policy wording of NE-ML-1 could constrain policy implementation. Information on collaborative approaches has been added to the supporting text. A compensation clause has not been included within the mitigation hierarchy of NE-ML-2 as the comment was resolved through plan-level standardisation of the mitigation hierarchy.
	A government-led, top-down approach to reduce plastic use and prevent waste should be applied.	A government-led approach to reduce plastic use and to prevent waste is not within the remit of marine planning.
Water quality	Clarify the purpose of the reference to the Article 4.7 derogation route by which developments that are beneficial to society can still be progressed even if they are likely to cause deterioration in Water Framework Directive water body status?	Information on the Article 4.7 derogation route was included upon request from the Department for Environment, Food and Rural Affairs.
	The information on waste from sea toilets is of minor concern compared to other sources of water pollution is not directly relevant.	Information concerning sea toilets has been retained as an appropriate signpost to addressing local water quality issues associated with house boats.
Access	Include a map of public access infrastructure.	A map of public access infrastructure has not been included as the data would not be visible on a regional map.
	Provide criteria for determining what is 'appropriate' public access.	Criteria for determining the degree to which a proposal is 'appropriate' will vary based on type, scale and location of a proposal. A definition of 'appropriate public access' is provided in the supporting text.
Tourism and recreation	Separate tourism and recreation into two distinct policies.	Tourism and recreation are considered together in line with the Marine  Policy Statement. Information highlighting the similarities between tourism and recreation activities is included in the supporting text of NE-TR-1, as well as the socio-economic benefits of recreational boating.

Section	Stakeholder comment summary	Reason for no change
Knowledge, understanding, appreciation and enjoyment	Provide definitions for 'coastal typologies', 'the marine environment' and 'devices for education and interpretation'.	Definitions are provided in Annex 1 Glossary of the North East Marine Plan Technical Annex.
Defence	Clarify which Ministry of Defence areas and activities the policy intends to cover (eg radar coverage areas).	Following consultation with other government departments, suggested changes were not considered to be appropriate. NE-DEF-1 enables Ministry of Defence interests to be identified and requirements considered through the relevant consenting processes on a case-by-case basis.
Marine protected areas	Include an additional clause within the mitigation hierarchy for compensation and offsetting of adverse impacts for NE-MPA-1 and NE-MPA-2.	NE-MPA-1 and NE-MPA-2 cover all marine protected area designations. The inclusion of a mitigation clause related to compensation and the offsetting of adverse impacts within the policy wording is therefore not appropriate. The derogation process is outlined in the North East Technical Annex.
	Integrate NE-MPA-4 into NE-MPA-1.	The integration of NE-MPA-4 into NE-MPA-1 is not appropriate as NE-MPA-4 concerns both statutory and non-statutory protected geodiversity.
	Widen the scope of NE-MPA-3 to include boundary change in response to climate change.	Widening the scope of NE-MPA-3 is beyond the remit of Marine Planning.
	Include a hierarchy of policies within the North East Marine Plan.	Marine plan policies have been developed under the framework of the Marine Policy Statement which does not prioritise or give weighting to particular policy sectors over others. While policies do not sit within a hierarchy within the plan, policy weighting is achieved through the wording strength of individual policies, the legislative and national policy framework that governs the management of the subject matter of the policy, and other material considerations that will be accounted for by the decision-maker at the proposal level.
	Amend the relevant map of marine protected sites to include site names.	Site names have not been added to the spatial map as marine protected area data can be interrogated on <a href="Explore Marine Plans">Explore Marine Plans</a> .

Section	Stakeholder comment summary	Reason for no change
Biodiversity	The mitigation hierarchy for the biodiversity policies (NE-BIO-1, NE-BIO-2 and NE-BIO-3) is not strong enough for designated sites.	Biodiversity policies aim to protect non-designated habitats and species and do not seek to replicate statutory legislation or regulations. Designated species or habitats are protected by their primary legislation.
	Concern that there is currently no legislative basis for the net gain element of NE-BIO-3.	Proposals will not be required to apply net gain until the approach has been developed by government. The implementation of net gain within the marine area is detailed within the supporting text. Elements of net gain remain within NE-BIO-3 to address the requirements, as set out in the <a href="National Policy Planning Framework">National Policy Planning Framework</a> on land and in the intertidal area.
Invasive non- native species	Remove 'adequate' from the policy wording of NE-INNS-2.	The word 'adequate' is necessary to provide proportionality.
Disturbance	Broaden the policy to protect all species against disturbance, not just highly mobile species.	The policy covers specific issues related to highly mobile species, broadening the policy would not be proportionate.
	Amend the policy wording to include an additional clause within the mitigation hierarchy concerning the provision of compensation for disturbance to highly mobile species.	The inclusion of a mitigation clause to compensate for disturbance in the marine area is not feasible as it is a concept that is not currently defined.
Underwater noise	Clarify terms concerning operational and construction sound.	No changes have been made as the supporting text already provides examples of operational noise (vibrational) and construction (piling).
Cumulative effects	Amend the policy wording to include an additional clause within the mitigation hierarchy concerning the provision of compensation for cumulative effects.	The addition of a compensation option would weaken the policy strength. The policy covers a broad range of receptors. Given the difficulties of delivering compensation in the marine environment, the policy seeks to manage these impacts at source, rather than allowing the impact to occur and providing compensation afterwards. Where compensation is a viable option for a particular receptor, compensation provision is provided in the relevant marine plan policy for that given receptor.
Cross-border co-operation	Emphasise cross-border joint plan working.	Comments related to the clarification of policy implementation are more appropriately addressed through the provision of implementation training.

S	ection	Stakeholder comment summary	Reason for no change
		Provide further guidance on policy implementation,	Guidance and examples related to policy implementation have been provided
		particularly regarding the management of conflicting	in the supporting text.
		regularity priorities.	

## Annex A

### **Background**

Does the Draft North East Inshore and Offshore Marine Plan provide adequate background information on the marine planning process and the north east inshore and offshore marine areas?

Yes / Yes, subject to changes / No

### Vision

The Draft North East Inshore and Offshore Marine Plan provides a 20 year vision for the north east inshore and offshore marine areas. Do you support the Draft North East Inshore and Offshore Marine Plan vision statement?

Yes / Yes, subject to changes / No

#### **Policies**

Do you support policy [Name] and its aim?
Yes / Yes, subject to changes / No

Do you support policy [Name] implementation text?
Yes / Yes, subject to changes / No

Do you have any other comments on Section 5.X (Sector)?

### **Objectives**

By reference to the sections on objectives, and particularly Table 1 of the Technical Annex, do you agree that the relevant high level marine objectives are appropriate to use as the marine plan objectives for the North East Inshore and Offshore Marine Plan? Yes / Yes, subject to changes / No

Do you agree that the marine plan objectives, as set out in the sections on objectives and particularly Table 1 of the Technical Annex, will lead to the achievement of the Draft North East Inshore and Offshore Marine Plan Vision Statement (Section 2.1 of the Draft Marine Plan)?

Yes / Yes, subject to changes / No

Do you agree that the following policies support the achievement of Objective [Objective]?

Yes / Yes, subject to changes / No

Do you have any other comments about the North East Inshore and Offshore Marine Plan Objectives?

Yes / No

### Applying the Plan as a whole

Do you consider Section 3 of the Draft North East Inshore and Offshore Marine Plan provides adequate information about using and implementing the Marine Plan once adopted?

Yes / Yes, subject to changes / No

Do you agree that all relevant policies together form a coherent package supporting decisions which will generally involve a number of policies?

Yes / Yes, subject to changes / No

Do you agree in applying the Plan as a whole that the policies will collectively achieve the sustainable development, objectives and vision for the north east inshore and offshore marine plan areas?

Yes / Yes, subject to changes / No

### **Other Comments**

Do you have any other comments about the Draft North East Inshore and Offshore Marine Plan?

Do you have any other comments about the Draft North East Inshore and Offshore Plan Technical Annex?

## **Draft Sustainability Appraisal**

Do you have any comments on the findings of the Sustainability Appraisal for the Draft North East Inshore and Offshore Marine Plan?

Yes / No

## **Consultee Feedback on the Online Survey**

Overall, how satisfied are you with our online consultation tool?

Very satisfied / Satisfied / Neither satisfied nor dissatisfied / Dissatisfied / Very dissatisfied / Don't know

Do you agree that the MMO has taken all reasonable steps to engage with people or groups with an interest in marine planning in the north east as outlined in the approved Statement of Public Participation?

Strongly Agree / Agree / Neither agree or disagree / Disagree / Strongly Disagree