

South West: lower tier local authority watchlist – epidemiological charts

Produced 07 December 2020

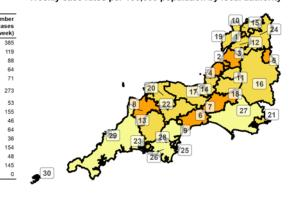
NOTES

- This data is provided by Public Health England for the purpose of monitoring and supporting the management of Covid-19 infections in Local Authorities.
- The reports are produced using 2019 ONS population data
- If you would like to know the weekly trend for the case rate charts and persons tested chart please see Lower-tier local authority watchlist.
- The age pyramid charts have been replaced by age heatmaps to provide a clearer understanding of the cases by age over time.
- The age heatmap range is now 0-500+ due to the decrease in case rates across England.

Weekly case rate per 100,000 population by local authority: 26 Nov to 02 Dec 2020

South West
COVID-19 cases: 26 Nov to 02 Dec 2020
Weekly case rates per 100,000 population by local authority

Rank	Local Authority	Case Rate (per 100,000)	Number of cases (1 week)	Rank	Local Authority	Case Rate (per 100,000)
- 1	Gloucester	168.8	218	16	Wiltshire	77.0
2	Bristol, City of	140.5	651	17	Somerset West and Taunton	76.7
3	South Gloucestershire	136.8	390	18	Mendip	76.1
4	North Somerset	126.5	272	19	Forest of Dean	73.7
5	Swindon	120.2	267	20	North Devon	73.1
6	East Devon	109.4	160	21	Bournemouth, Christchurch and Poole	69.1
7	South Somerset	103.4	174	22	Mid Devon	64.4
8	Torridge	101.1	69	23	Plymouth	59.1
9	Exeter	99.7	131		Cotswold	51.2
10	Tewkesbury	92.6	88	25	Torbay	47.0
11	Bath and North East Somerset	91.6	177	26	South Hams	41.4
12	Stroud	82.5	99	27	Dorset	40.7
13	West Devon	82.4	46	28	Teignbridge	35.8
14	Sedgemoor	80.4	99	29	Cornwall	25.5
15	Cheltenham	80.0	93	30	Isles of Scilly	0.0

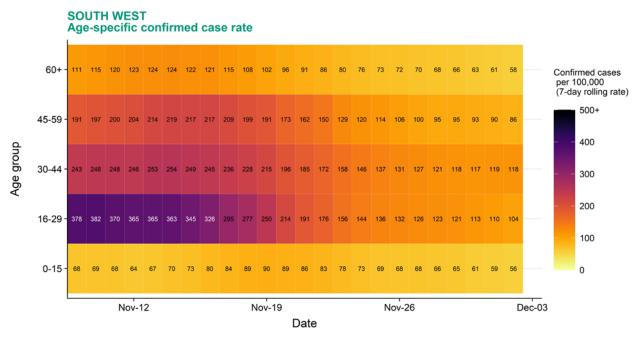




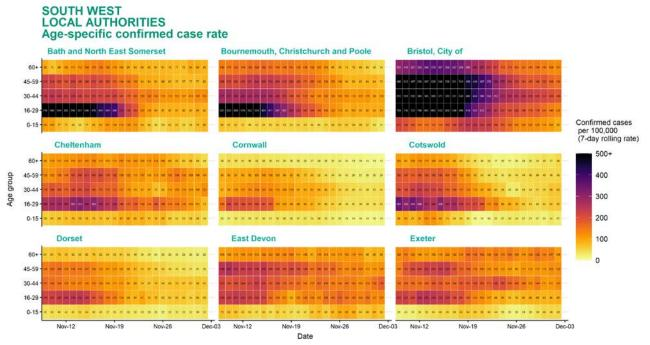
Data from SGSS; Pillar 1 and 2 testing. Figure by Outbreak Surveillance Team, Public Health England.

Contains National Statistics data including 2019 population estimates Å© Crown copyright and database right 2020

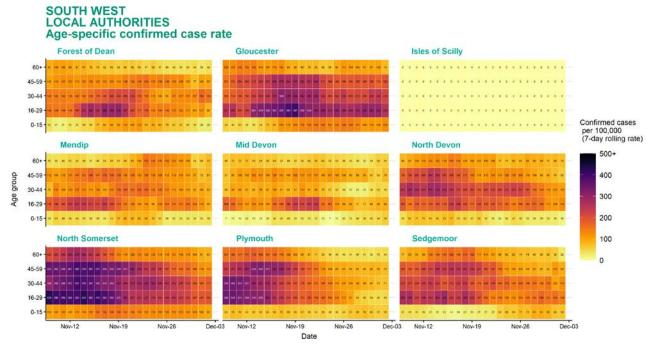
Age-stratified heatmap of weekly case rate for South West : 09 Nov to 02 Dec 2020



Source: Case data from SGSS. Produced by Outbreak Surveillance Team, PHE Contains National Statistics data © Crown copyright and database right 2020



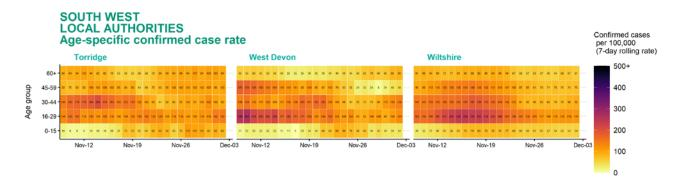
Source: Case data from SGSS. Produced by Outbreak Surveillance Team, PHE Contains National Statistics data A© Crown copyright and database right 2020



Source: Case data from SGSS. Produced by Outbreak Surveillance Team, PHE Contains National Statistics data A© Crown copyright and database right 2020



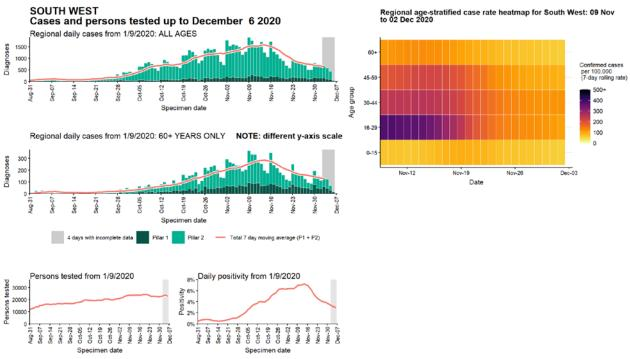
Source: Case data from SGSS. Produced by Outbreak Surveillance Team, PHE
Contains National Statistics data A© Crown copyright and database right 2020



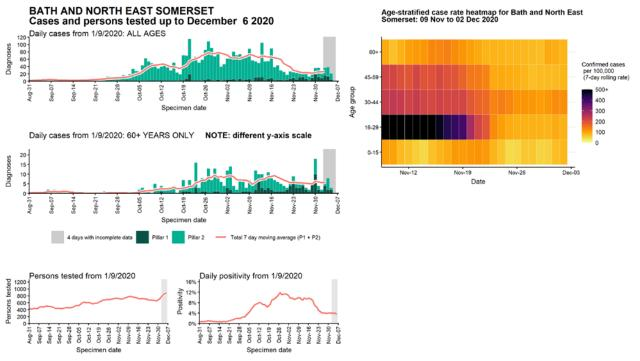
Date

Source: Case data from SGSS. Produced by Outbreak Surveillance Team, PHE
Contains National Statistics data A® Crown copyright and database right 2020

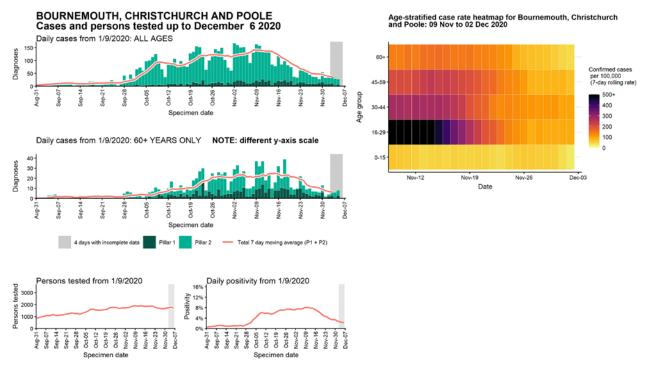
Regional case numbers, testing numbers and positivity, South West: 01 Sep to 06 Dec 2020



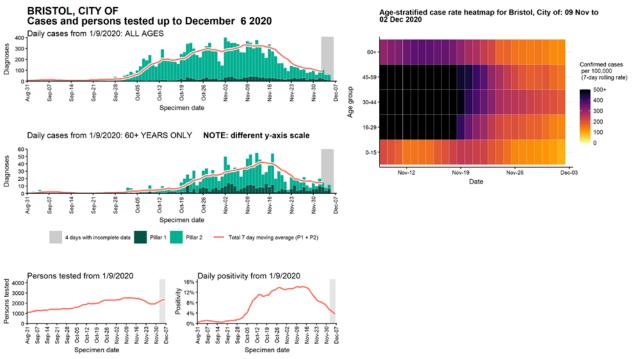
Case numbers, testing numbers and positivity, Bath and North East Somerset: 01 Sep to 06 Dec 2020



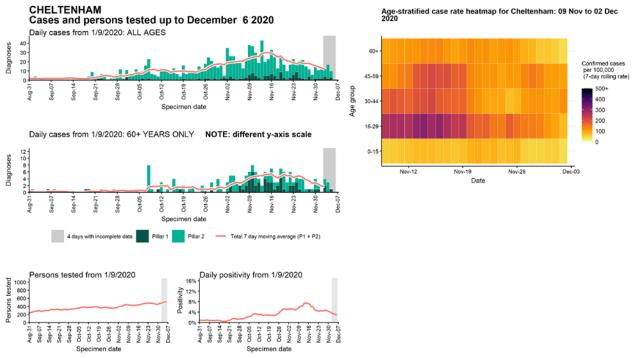
Case numbers, testing numbers and positivity, Bournemouth, Christchurch and Poole : 01 Sep to 06 Dec 2020



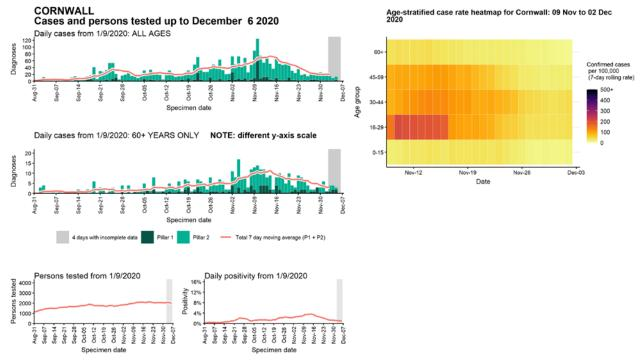
Case numbers, testing numbers and positivity, Bristol, City of : 01 Sep to 06 Dec 2020



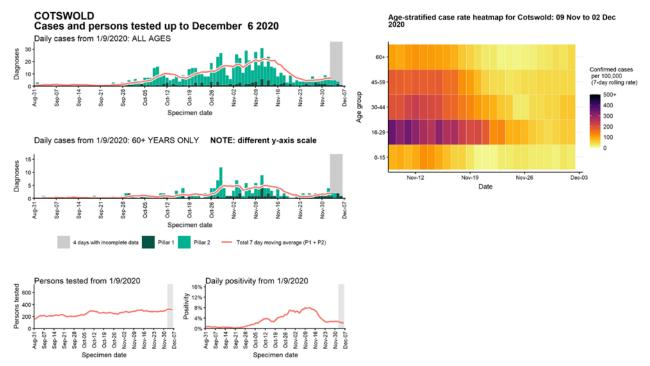
Case numbers, testing numbers and positivity, Cheltenham : 01 Sep to 06 Dec 2020



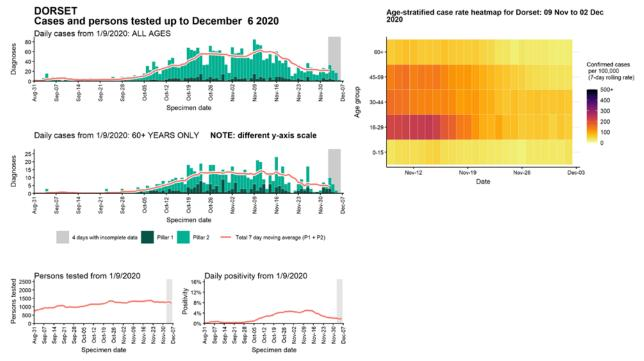
Case numbers, testing numbers and positivity, Cornwall : 01 Sep to 06 Dec 2020



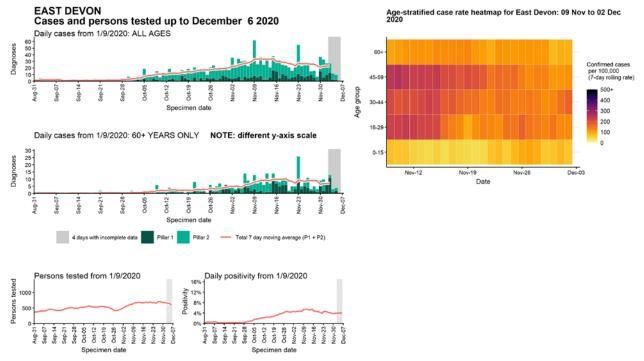
Case numbers, testing numbers and positivity, Cotswold : 01 Sep to 06 Dec 2020



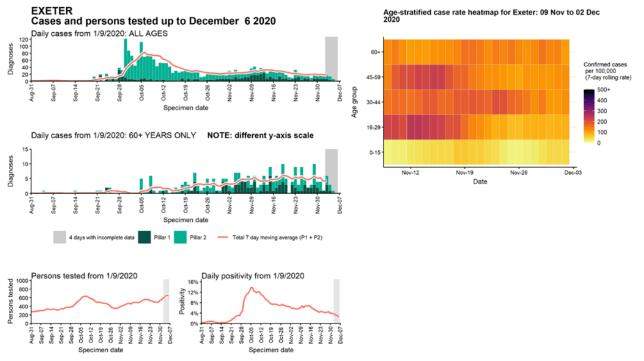
Case numbers, testing numbers and positivity, Dorset: 01 Sep to 06 Dec 2020



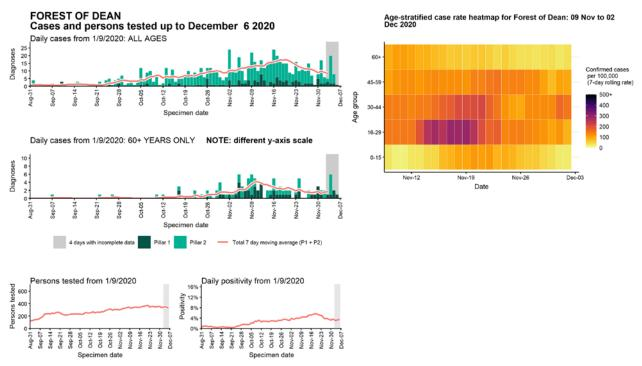
Case numbers, testing numbers and positivity, East Devon : 01 Sep to 06 Dec 2020



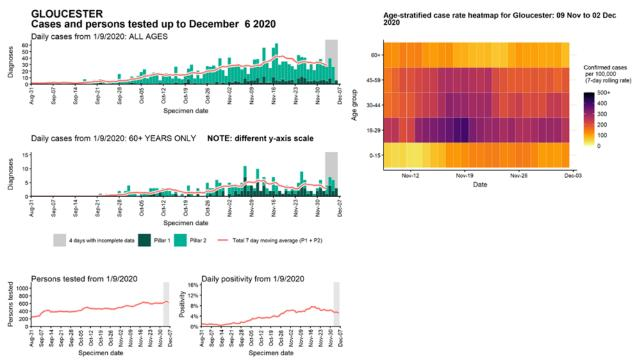
Case numbers, testing numbers and positivity, Exeter: 01 Sep to 06 Dec 2020



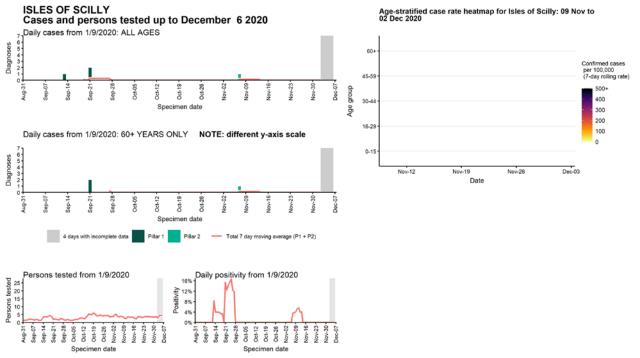
Case numbers, testing numbers and positivity, Forest of Dean : 01 Sep to 06 Dec 2020



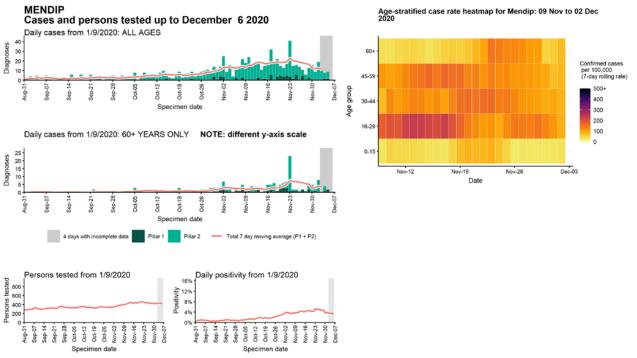
Case numbers, testing numbers and positivity, Gloucester : 01 Sep to 06 Dec 2020



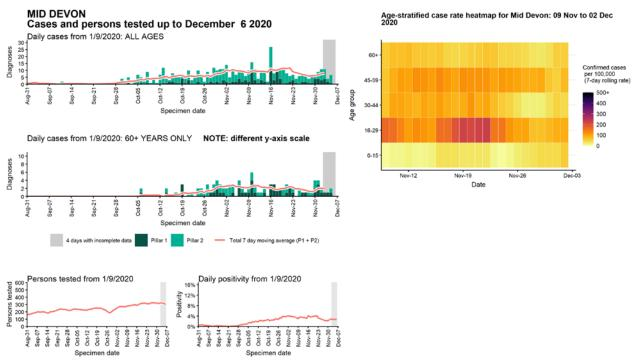
Case numbers, testing numbers and positivity, Isles of Scilly : 01 Sep to 06 Dec 2020



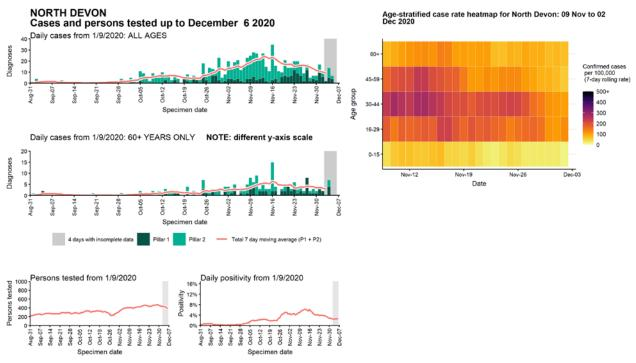
Case numbers, testing numbers and positivity, Mendip: 01 Sep to 06 Dec 2020



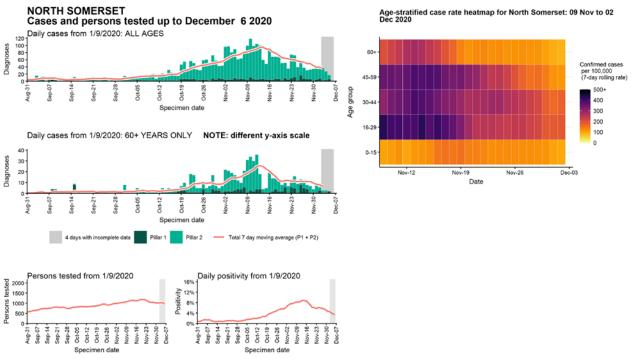
Case numbers, testing numbers and positivity, Mid Devon : 01 Sep to 06 Dec 2020



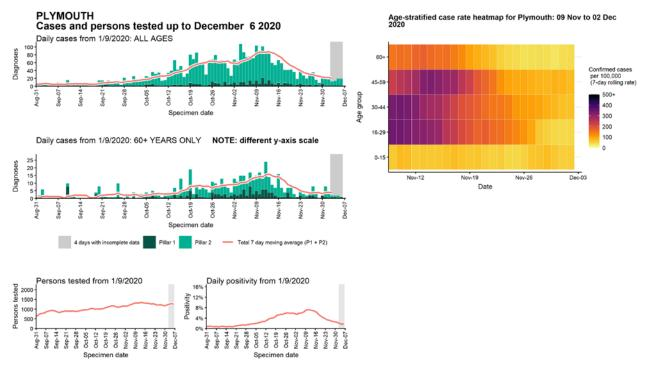
Case numbers, testing numbers and positivity, North Devon : 01 Sep to 06 Dec 2020



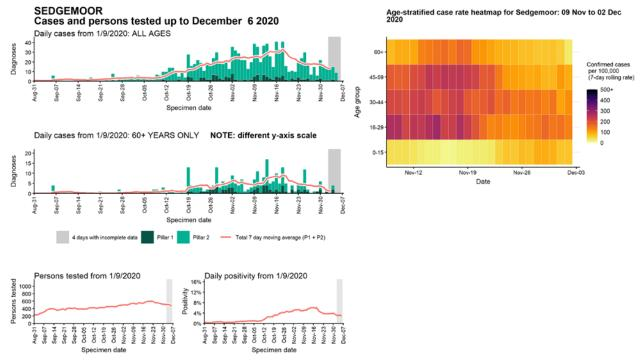
Case numbers, testing numbers and positivity, North Somerset: 01 Sep to 06 Dec 2020



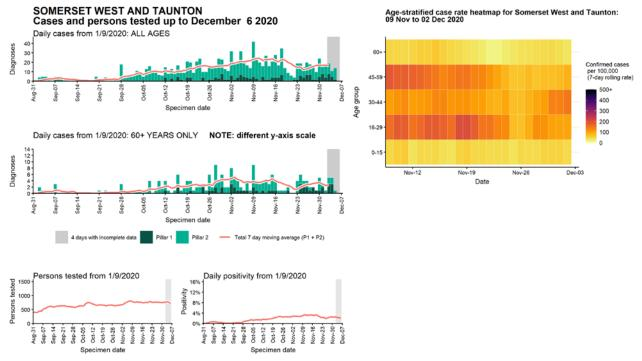
Case numbers, testing numbers and positivity, Plymouth : 01 Sep to 06 Dec 2020



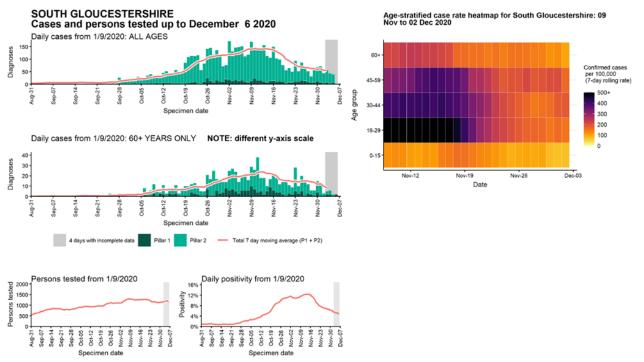
Case numbers, testing numbers and positivity, Sedgemoor : 01 Sep to 06 Dec 2020



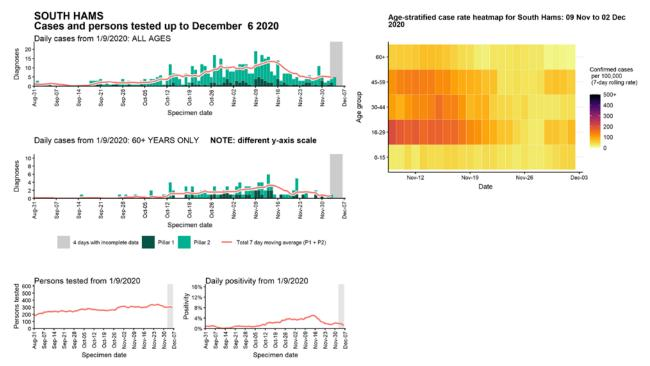
Case numbers, testing numbers and positivity, Somerset West and Taunton: 01 Sep to 06 Dec 2020



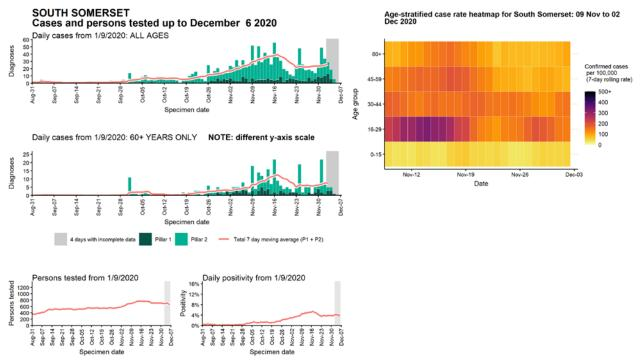
Case numbers, testing numbers and positivity, South Gloucestershire : 01 Sep to 06 Dec 2020



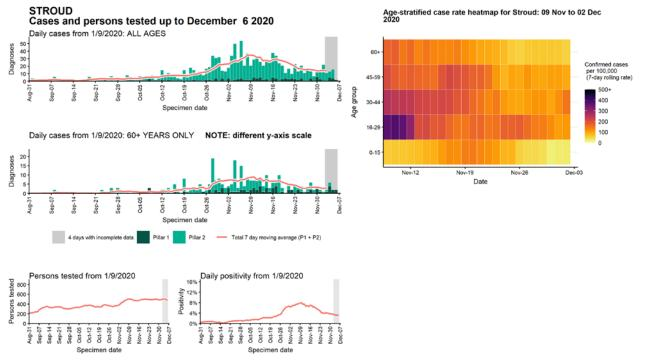
Case numbers, testing numbers and positivity, South Hams: 01 Sep to 06 Dec 2020



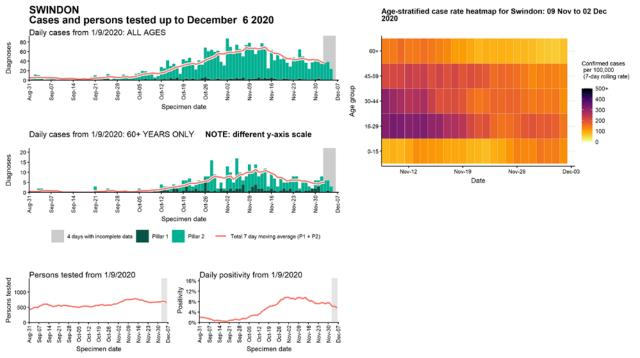
Case numbers, testing numbers and positivity, South Somerset : 01 Sep to 06 Dec 2020



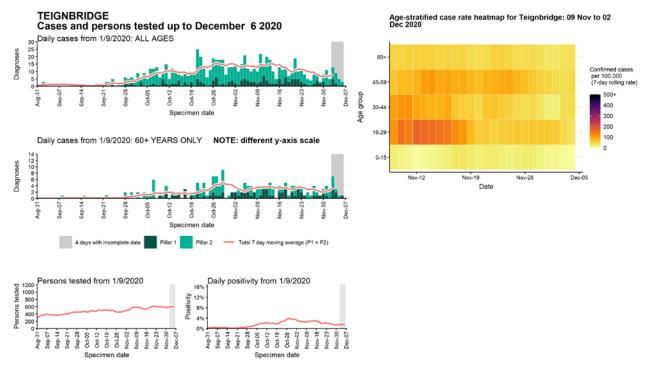
Case numbers, testing numbers and positivity, Stroud : 01 Sep to 06 Dec 2020



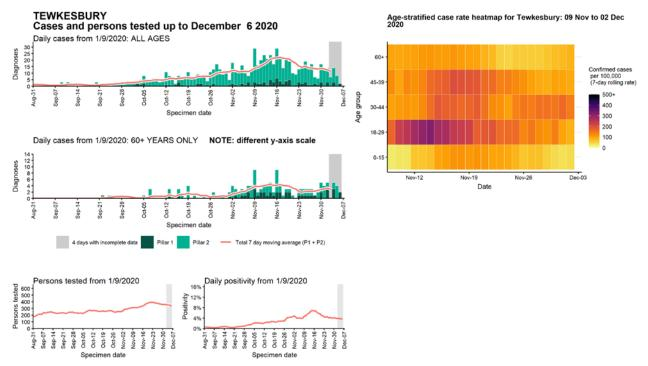
Case numbers, testing numbers and positivity, Swindon : 01 Sep to 06 Dec 2020



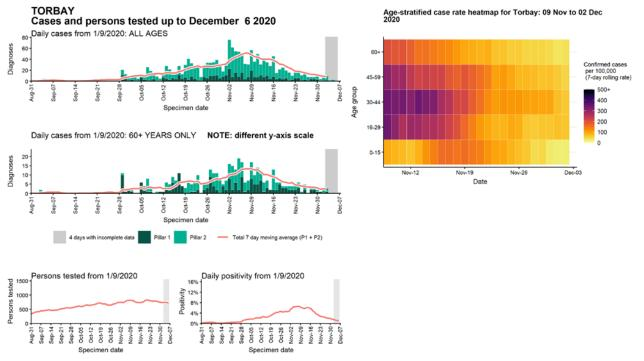
Case numbers, testing numbers and positivity, Teignbridge : 01 Sep to 06 Dec 2020



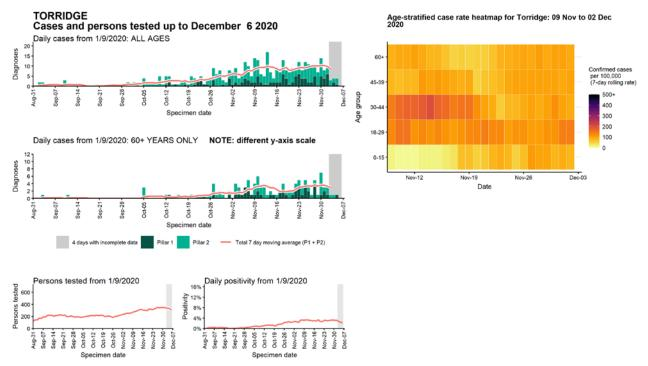
Case numbers, testing numbers and positivity, Tewkesbury : 01 Sep to 06 Dec 2020



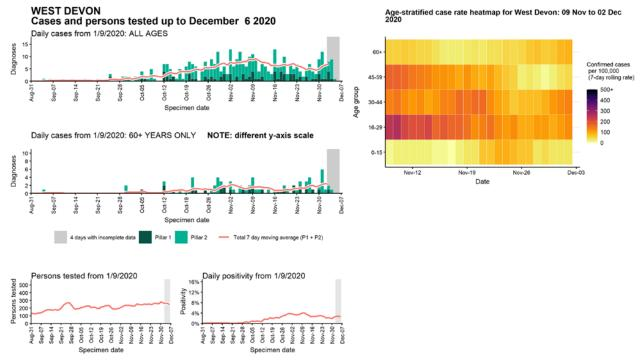
Case numbers, testing numbers and positivity, Torbay : 01 Sep to 06 Dec 2020



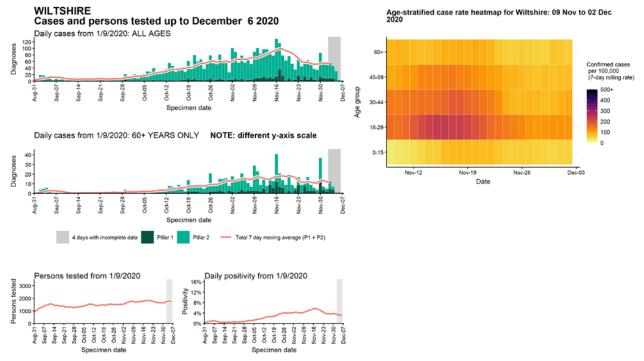
Case numbers, testing numbers and positivity, Torridge : 01 Sep to 06 Dec 2020



Case numbers, testing numbers and positivity, West Devon : 01 Sep to 06 Dec 2020



Case numbers, testing numbers and positivity, Wiltshire : 01 Sep to 06 Dec 2020



© Crown copyright 2020

www.gov.uk/dhsc

This publication is licensed under the terms of the Open Government Licence v3.0 except where otherwise stated. To view this licence, visit nationalarchives.gov.uk/doc/open-government-licence/version/3

Where we have identified any third party copyright information you will need to obtain permission from the copyright holders concerned.

