England Coast Path Stretch: Iwade to Grain



Report IGR 2: Kingsferry Bridge to Raspberry Hill

Part 2.1: Introduction

Start Point:	Kingsferry Bridge (Grid reference 591302 169239)
End Point:	Raspberry Hill (Grid reference 589283 168926)
Relevant Maps:	IGR 2a to IGR 2c

- 2.1.1 This is one of a series of linked but legally separate reports published by Natural England under section 51 of the National Parks and Access to the Countryside Act 1949, which make proposals to the Secretary of State for improved public access along and to this stretch of coast between Iwade in Kent, and Grain in Medway.
- 2.1.2 This report covers length IGR 2 of the stretch, which is the coast between Kingsferry Bridge and Raspberry Hill, in Kent. It makes free-standing statutory proposals for this part of the stretch, and seeks approval for them by the Secretary of State in their own right under section 52 of the National Parks and Access to the Countryside Act 1949.
- 2.1.3 The report explains how we propose to implement the England Coast Path ("the trail") on this part of the stretch, and details the likely consequences in terms of the wider 'Coastal Margin' that will be created if our proposals are approved by the Secretary of State. Our report also sets out:
 - any proposals we think are necessary for restricting or excluding coastal access rights to address particular issues, in line with the powers in the legislation; and
 - any proposed powers for the trail to be capable of being relocated on particular sections ("roll-back"), if this proves necessary in the future because of coastal change.
- 2.1.4 There is also a single Overview document for the whole of this stretch of coast, explaining common principles and background. This and the other individual reports relating to the stretch should be read in conjunction with the Overview. The Overview explains, among other things, how we have considered any potential environmental impacts of improving public access to this part of the coast, and this report, and other separately published assessments we refer to, then provides more detail on these aspects where appropriate.

Part 2.2: Proposals Narrative

The trail:

- 2.2.1 Follows existing walked routes, including public rights of way, along all of this length.
- 2.2.2 Mainly follows the shoreline of The Swale and Medway Estuaries.
- 2.2.3 Between sections IGR-2-S005 and IGR-2-S008 (maps IGR 2b and IGR 2c) an inland diversion is necessary to avoid important and sensitive wildlife sites on Chetney Marshes.
- 2.2.4 Follows a route similar to the promoted Saxon Shore Way long distance walking route.

Protection of the environment:

In this part of the report, we explain how we have taken account of environmental protection objectives in developing our proposals for improved coastal access.

- 2.2.5 The following designated sites affect this length of coast (see Overview Map C):
 - Medway Estuary and Marshes Special Protection Area (SPA)
 - Medway Estuary and Marshes Ramsar site
 - Medway Estuary and Marshes Site of Special Scientific Interest (SSSI)
 - Medway Estuary Marine Conservation Zone (MCZ)
 - The Swale Estuary Marine Conservation Zone (MCZ)

The following table brings together design features included in our access proposals to help to protect the environment along this length of the coast.

2.2.6 Measures to protect the environment

Map(s)	Route section number(s)	Design features of the access proposals	Reason included
IGR 2b to	IGR-2-S006 to IGR-2- S007	 The following design features are described elsewhere in this report: The trail is aligned inland of Chetney Marshes. Coastal access rights would be excluded all year across Chetney Marshes (see para 2.2.20 and 2.2.21 and Directions Maps IGR 2A, IGR 2C and IGR 2D). 	To prevent disturbance, by recreational users, of breeding, on passage and wintering birds which are found roosting, feeding and nesting along the shoreline and grazing marsh at Chetney Marsh, north of the proposed route.

2.2.7 Natural England is satisfied that the proposals for coastal access in this report are made in accordance with relevant environmental protection legislation. For more information about how we came to this conclusion, see the following assessments of the access proposals that we have published separately:

- A Habitats Regulations Assessment relating to any potential impact on the conservation objectives of European sites.
- Our Nature Conservation Assessment, in which we document our conclusions in relation to other potential impacts on nature conservation.

Part 6b of the Overview includes some contextual information about protecting the environment along this length of coast.

Accessibility:

- 2.2.8 There are few artificial barriers to accessibility on the proposed route. However, the natural coastal terrain is often challenging for some people with reduced mobility and this is the case on sections of our proposed route because:
 - The trail would follow an uneven grass or bare soil path along the seawall. There are also some places along the seawall where there are holes and cracks in the path.
 - There are existing steps near Kingsferry Bridge (map IGR 2a) where it would be necessary to ascend/descend the seawall. In this location, there are physical or other constraints to proposing a ramp or step-free route.
 - The existing kissing gates along the seawall (maps IGR 2a to IGR 2c) may not provide enough space for those with larger mobility scooters or pushchairs, however there are physical constraints to replacing these kissing gates with larger alternatives. The proposed route towards Chetney Marshes (maps IGR 2b and IGR 2c) may also be subject to change in the near future (see para 2.2.27), and more accessible options will be considered at this time.
- 2.2.9 At Kingsferry Bridge the existing steps will be replaced to make them easier to use. We envisage this happening as part of the physical establishment works described below.

See part 6a of the Overview - 'Recreational issues' - for more information.

Where we have proposed exercising statutory discretions:

- 2.2.10 **Estuary:** This report proposes that the trail should contain sections aligned on both The Swale and Medway estuaries.
- 2.2.11 Natural England proposes to exercise its functions as if the sea included the estuarial waters of The Swale between Deadmans Island, Queenborough and Ridham Dock, Iwade, as indicated by the extent of the trail shown on Overview Map A2.
- 2.2.12 The Swale Estuary connects the open coast, near Seasalter, with the Medway Estuary to the west. Our proposed alignment along the eastern section of The Swale Estuary formed part of the Whitstable to Iwade proposals, submitted in June 2017 to the Secretary of State.2.2.13 Natural England also proposes to exercise its functions as if the sea included the estuarial waters of the River Medway as far as Rochester Bridge, as indicated by the extent of the trail shown on Overview Map A2.
- 2.2.13 The Medway Estuary empties into both The Swale and Thames estuaries. Our proposed alignment along the Thames Estuary formed part of our Grain to Woolwich proposals, submitted to the Secretary of State on 5 June 2019.

See part 5 of the Overview for a detailed analysis of the options considered for these estuaries and our resulting proposals.

2.2.14 Landward boundary of the coastal margin: We have used our discretion on one section of the route to map the landward extent of the coastal margin to a physical boundary (fence line) to make the extent of the new access rights clearer. See Table 2.3.1 below.

- 2.2.15 At IGR-2-S001 we have used this discretion to limit the landward extent of the coastal margin to the fence line. This has had the effect of reducing the amount of coastal margin that would have otherwise been available by default. This option provides the most clarity because the fence line provides an easily identifiable boundary for walkers than the landward edge of bank (which extends beyond the fence line) and is unclear.
- 2.2.16 The Proposals Tables show where we are proposing to alter the default landward boundary of the coastal margin. These proposals are set out in columns 5b and 5c of table 2.3.1. Where these columns are left blank, we are making no such proposals, so the default landward boundary applies. See the note relating to Columns 5b & 5c (above Table 2.3.1) explaining what this means in practice.

See also part 3 of the Overview - 'Understanding the proposals and accompanying maps', for a more detailed explanation of the default extent of the coastal margin and how we may use our discretion to adjust the margin, either to add land or to provide clarity.

2.2.17 **Restrictions and/or exclusions:** We have proposed to exclude access by direction under the Countryside and Rights of Way Act (2000) in certain places along this section of coast.

Exclusion of access to the saltmarsh/flat at Chetney Peninsula (Swale and Medway estuaries)

- 2.2.18 Access to the mudflat and saltmarsh in the coastal margin seaward of route sections IGR-2-S001 to IGR-2-S020 is to be excluded all year round by direction under Section 25A of the Countryside and Rights of Way Act (2000) as it is unsuitable for public access. The exclusion does not affect the route itself and will have no legal effect on land where coastal access rights do not apply. See Directions Maps IGR 2A, IGR 2B, IGR 2C and IGR 2D.
- 2.2.19 The mudflat in this location is soft and sinking. It does not provide a safe walking surface and is subject to frequent tidal inundation. RNLI and Coastguard data indicates incidents of people being rescued from the mud in the Medway and Swale estuaries. Areas of saltmarsh have deep channels and creeks, some of which would not be readily apparent to walkers and can pose a significant risk.

Exclusion of access to the grazing marshes, channels and seawall at Chetney Marsh

- 2.2.20 Access is to be excluded on the grazing marshes, channels and seawall at Chetney Marsh, seaward of route sections IGR-2-S006 and IGR-2-S007 by direction under s26(3)(a) of the Countryside and Rights of Way Act (2000) all year to avoid disturbance to internationally important numbers of breeding, on-passage and wintering birds. The exclusion does not affect the route itself and will have no legal effect on land where coastal access rights do not apply. See Directions Maps IGR 2A, IGR 2C and IGR 2D.
- 2.2.21 Protected bird species use the grazing marsh, channels and seawalls of Chetney Marshes year round. Chetney Marshes is favoured by lapwing, avocet, oystercatcher, golden plover, pintail, darkbellied brent goose, and dunlin in the winter months. In addition there are breeding avocets, shelduck, oystercatcher, lapwing, redshank, teal, shoveler, pochard and gadwall. The Habitats Regulation Assessment for the site concluded that allowing access would cause a significant effect by disturbing the internationally-protected bird species using the site. The Assessment will be published alongside this report.
- 2.2.22 These directions will not prevent or affect:
 - any existing local use of the land by right: such use is not covered by coastal access rights;
 - any other use people already make of the land locally by formal agreement with the landowner, or by informal permission or traditional toleration; or
 - use of any registered rights of common or any rights at common law or by Royal Charter etc.
- 4 England Coast Path | Iwade to Grain | IGR 2: Kingsferry Bridge to Raspberry Hill

Any such use is not prohibited or limited by these arrangements.

2.2.23 The directions we give under section 25A are intended to avoid any new public rights being created over the area in question in view of the hidden dangers of mudflats and saltmarsh.

See part 8 of the Overview - 'Restrictions and exclusions' - for a summary for the entire stretch.

2.2.24 **Coastal erosion:** Natural England is able to propose that the route of the trail would be able to change in the future, without further approval from the Secretary of State, in response to coastal change. This would happen in accordance with the criteria and procedures for 'roll-back' set out in part 7 of the Overview.

Natural England may only propose the use of this roll-back power:

- as a result of coastal erosion or other geomorphological processes or encroachment by the sea,
 or
- in order to link with other parts of the route that need to roll back in direct response to such changes.
- 2.2.25 Column 4 of table 2.3.1 indicates where roll-back has been proposed in relation to a route section. Where this is the case, the route, as initially determined at the time the report was prepared, is to be at the centre of the line shown on maps IGR 2a, IGR 2b and IGR 2c as the proposed route of the trail.
- 2.2.26 If at any time in the future any part of a route section upon which roll-back has been specified needs, in Natural England's view, to change in order for the overall route to remain viable, the new route for the part in question will be determined by Natural England without further reference to the Secretary of State. This will be done in accordance with the criteria and procedures described under the title 'Roll-back' in part 7 of the Overview and section 4.10 of the Coastal Access Scheme. If this happens, the new route will become the approved route for that section for the purposes of the Order which determines where coastal access rights apply.

On sections for which roll-back is <u>not</u> proposed in table 2.3.1, the route is to be at the centre of the line shown on map IGR 2a as the proposed route of the trail.

2.2.27 We are aware that stretches of seawall along this low lying coast have been shortlisted for future 'managed realignment' within the Medway Estuary and Swale Flood and Coastal Erosion Risk Strategy. The exact locations and timings are currently being refined, however the trail is likely to be adjusted to follow any new seawall or re-alignment design.

Other future change:

2.2.28 At this point we do not foresee any need for future changes to the access provisions that we have proposed within this report.

See parts 7 - 'Future changes' of the Overview for more information.

Establishment of the trail:

2.2.29 Below we summarise how our proposed route for the trail would be physically established to make it ready for public use before any new rights come into force.

Establishment works will only start on this length of coast once these proposals have been approved by the Secretary of State. The works may therefore either precede or follow the start of establishment works on other lengths of coast within the stretch, and detailed in their separate reports.

2.2.30 Our estimate of the capital costs for physical establishment of the trail on the proposed route is £3,402 and is informed by:

- information already held by the access authority, Kent County Council, in relation to the management of the existing public rights of way;
- the conclusions of our deliberations in relation to potential impacts on the environment; and
- information gathered while visiting affected land and talking to the people who own and manage it about the options for the route.
- 2.2.31 There are three main elements to the overall cost:
 - A number of new signs would be needed on the trail.
 - Path works will be needed to improve the condition of the finished surface, in addition to clearing vegetation that obstructs the trail.
 - New timber steps will be installed at Kingsferry Bridge to improve access to the seawall.

Table 1 shows our estimate of the capital cost for each of the main elements of physical establishment described above.

Table 1: Estimate of capital costs

Item	Cost
Signs	£758
Path works (surfacing and vegetation removal) Steps	£1,700 £500
Project management	£444

Total £3,402 (Exclusive of any VAT payable)

2.2.32 Once the Secretary of State's decision on our report has been notified, and further to our conversations with land managers during the route planning stage, Kent County Council will liaise with affected land owners and occupiers about relevant aspects of the design, installation and maintenance of the new signs and infrastructure that are needed on their land. Prior to works being carried out on the ground, all necessary permissions, authorisations and consents will be obtained. All such works would conform to the published standards for National Trails and the other criteria described in our Coastal Access Scheme.

Maintenance of the trail:

- 2.2.33 Because the trail on this length of coast will form part of the National Trail being created around the whole coast of England called the England Coast Path, we envisage that it will be maintained to the same high quality standards as other National Trails in England (see The New Deal; Management of National Trails in England from April 2013: details at Annex A of the Overview).
- 2.2.34 We estimate that the annual cost to maintain the trail will be £3,887 (exclusive of any VAT payable). In developing this estimate we have taken account of the formula used to calculate Natural England's contribution to the maintenance of other National Trails.

Part 2.3: Proposals Tables

See Part 3 of Overview for guidance on reading and understanding the tables below

2.3.1 Section Details: Maps IGR 2a to IGR 2c: Kingsferry Bridge to Raspberry Hill

Key notes on table:

- 1. Column 2 an asterisk (*) against the route section number means see also table 2.3.2: Other options considered.
- 2. Column 4 'No' means no roll-back is proposed for this route section. 'Yes normal' means roll-back is proposed and is likely to follow the current feature (e.g. cliff edge/beach) for the foreseeable future as any coastal change occurs.
- 3. Column 4 'Yes see table 2.3.3' means roll-back is proposed, but refer to that table below about our likely approach to implementing it for this route section. This is because a more complex situation exists in this case and consideration must be given to how roll-back may happen in relation to excepted land, a protected site etc.
- 4. Column 5a Certain coastal land types are included automatically in the coastal margin where they fall landward of the trail if they touch it at some point. The relevant land type (foreshore, cliff, bank, barrier, dune, beach, flat or section 15 land see Glossary) is shown in this column where appropriate. "No" means none present on this route section.
- 5. Columns 5b and 5c Any entry in these columns means we are proposing to align the landward boundary of the coastal margin on this route section with the physical feature(s) shown in 5b, for the reason in 5c. No text here means that for this route section the landward edge of the margin would be that of the trail itself or if any default coastal land type is shown in 5a, that would be its landward boundary instead.

1		2	3	4	5a	5b	5c	6
Мар	o(s)	Route section number(s)	Current status of route section(s)	Roll-back proposed? (See Part 7 of Overview)	Landward margin contains coastal land type?	Proposal to specify landward boundary of margin (See maps)	Reason for landward boundary proposal	Explanatory notes
IGR	2a	IGR-2- S001	Public footpath	No	Yes - bank	Fence line	Clarity and cohesion	The fence line provides a clearer boundary than the landward edge of bank (which extends beyond the fence line)
IGR	2a	IGR-S- S002	Public footpath	No	Yes - bank			

1	2	3	4	5a	5b	5c	6
Map(s)	Route section number(s)	Current status of route section(s)	Roll-back proposed? (See Part 7 of Overview)	Landward margin contains coastal land type?	Proposal to specify landward boundary of margin (See maps)	Reason for landward boundary proposal	Explanatory notes
IGR 2a	IGR-2- S003	Public footpath	No	Yes - bank			
IGR 2a	IGR-2- S004	Public footpath	Yes – See table 2.3.3	Yes - bank			
IGR 2a and 2b	IGR-2- S005	Public footpath	Yes – See table 2.3.3	Yes - bank			
IGR 2b	IGR-2- S006*	Public footpath	Yes – See table 2.3.3	Yes - bank			
IGR 2c	IGR-2- S007	Public footpath	Yes – See table 2.3.3	No			
IGR 2c	IGR-2- S008*	Other existing walked route	Yes – See table 2.3.3	No			
IGR 2c	IGR-2- S009*	Other existing walked route	Yes – See table 2.3.3	Yes – bank			
IGR 2c	IGR-2- S010	Public footpath	Yes – See table 2.3.3	Yes - bank			

2.3.2 Other options considered: Maps IGR 2b and IGR 2c: Chetney Marshes to Raspberry Hill

Map(s)	Route section numbers(s)	Other option(s) considered	Reasons for not proposing this option
IGR 2b	IGR-2-S006	We considered a number of options around and across Chetney Marshes, north of the proposed route, with good views of the sea. This included following the seawall around the edge, or utilising tracks across the Marshes.	 We opted for the proposed route because: it avoids disturbance to areas of national and international importance for the overwintering, feeding and breeding of resident and migratory birds. we concluded that overall the proposed route struck the best balance in terms of the criteria described in chapter 4 of the Coastal Access Scheme
IGR 2c	IGR-2-S008 to IGR-2- S009	We considered aligning the trail along the seawall, to follow existing Public Rights of Way.	 We opted for the proposed route because: the proposed route follows the walked route which is more direct it maintains good views of the coast we concluded that overall the proposed route struck the best balance in terms of the criteria described in chapter 4 of the Coastal Access Scheme

Note: Any public rights of way not forming part of the proposed trail would remain available for people to use under their pre-existing rights.

2.3.3 Roll-back implementation – more complex situations: Map IGR 2a to IGR 2c: Kingsferry Bridge to Raspberry Hill

Мар		Route section number(s)	Feature(s) or site(s) potentially affected	Our likely approach to roll-back
IGR to IG 2c	R	IGR-2-S004 to IGR-2- S010	Designated site	If it is no longer possible to find a viable route seaward of the Medway Estuary and Marshes SPA, Ramsar & SSSI whose designated features are sensitive to public access, after detailed discussions with the relevant experts and with any potentially affected owners or occupiers, which will either (a) continue to pass through the site, if appropriate or (b) if necessary, be routed landward of it. In reaching this judgement we will have full regard to the need to seek a fair balance between the interests of potentially affected owners and occupiers and those of the public.

Map(s)	Route section number(s)	Feature(s) or site(s) potentially affected	Our likely approach to roll-back
			We are aware that stretches of seawall along this low lying coast have been shortlisted for future 'managed realignment' within local Shoreline Management Plans. The exact locations and timings are currently being refined as part of the Medway Estuary and Swale Flood and Coastal Erosion Risk Strategy. The trail is likely to be adjusted to follow any new sea wall or re-alignment design. If this is not appropriate, we will look for a different alignment. The details of roll back will be subject to any necessary Habitat Regulations Assessment.

In relation to all other sections where roll-back has been proposed, any later adjustment of the trail is likely to follow the current feature (e.g. cliff edge/beach) for the foreseeable future as any coastal change occurs.

Part 2.4: Proposals Maps

2.4.1 Map Index

Map reference	Map title
IGR 2a	Kingsferry Bridge to Broadness Creek
IGR 2b	Broadness Creek to Chetney Marshes
IGR 2c	Chetney Marshes to Raspberry Hill
Directions Map	Directions for Report IGR 2: Kingsferry Bridge to Raspberry Hill
Directions Map IGR 2B	Directions for Report IGR 2: Kingsferry Bridge to Raspberry Hill
Directions Map	Directions for Report IGR 2: Kingsferry Bridge to Raspberry Hill
Directions Map IGR 2D	Directions for Report IGR 2: Kingsferry Bridge to Raspberry Hill

PROPOSALS

Trail Sections

Trail using existing public right of way or highway

Trail using other existing walked route

Trail not using existing walked route

Alternative route:

Trail shown on other maps

Approved or open England Coast Path

Maps that show sections of the trail that follow the existing South West Coast Path as currently walked and managed use the following trail categories. Information on the existing status and infrastructure is not shown.

Trail using existing South West Coast Path

Alternative or optional alternative route using existing South West Coast Path

Trail sections which follow existing public rights of way or highways are indicated by a suffix:

BW - Public bridleway

BY - Public byway

CP - Cycletrack (pedestrian)

CT - Cycletrack (cycles only)

FP - Public footpath

FW - Public footway (Pavement)

RB - Restricted byway

RD - Public road

Coastal Margin

Explanatory note

Part 3 of the Overview to the report explains where the landward boundary of the coastal margin falls by default. Our proposals include any suggested variation of this default boundary. The purple wash on the map indicates where as a result of our proposals the coastal margin would extend significantly to the landward side of the proposed route of the trail. The coastal margin may include some areas where coastal access rights do not apply, either seaward or landward of the proposed route of the trail: the Overview explains more about this. The landward boundary of the coastal margin may in due course move inland, if the trail rolls back under proposals in this report to respond to coastal change.



Coastal margin landward of the trail



Coastal margin landward of the trail which is existing access land

Other Information

Other access rights and routes

---- Public bridleways +++ Public byways ----- Public footpaths Restricted byways

South West Coast Path Sustrans national routes

Existing access land

* Please note that the items in this legend may not all be present on an individual map or report.

Infrastructure types

For status of each, where shown on map, see colour codes below

Bridges:		Stile	5:	Gate	Gates:		
•	Clapper bridge	0	Ladder stile	0	Bristol gate		
	Footbridge	9	Lift-up stile	0	Field gate		
0	Quad bike bridge	0	Squeeze stile	•	Gateway with no gate		
	Sleeper bridge	0	Step stile	@	Kissing gate		
	Vehicle bridge	3	Stone stile	*	Pedestrian gate		
				(Wheelchair gate		
Miss	cellaneous:						
X	Barrier	0	Cycle chicane	0	Interpretation panel		
0	Boardwalk	0	Drainage	0	Ramp		

\otimes	Barrier	(3)	Cycle chicane	0	Interpretation pa
0	Boardwalk	0	Drainage	0	Ramp
(4)	Bollard	0	Drop-kerb	•	Revetment
0	Cattle grid	•	Gap in fence		Stepping stones
0	Culvert		Hurdle	0	Steps

Motorbike barrier

Roadside sign



Steps

Infrastructure status

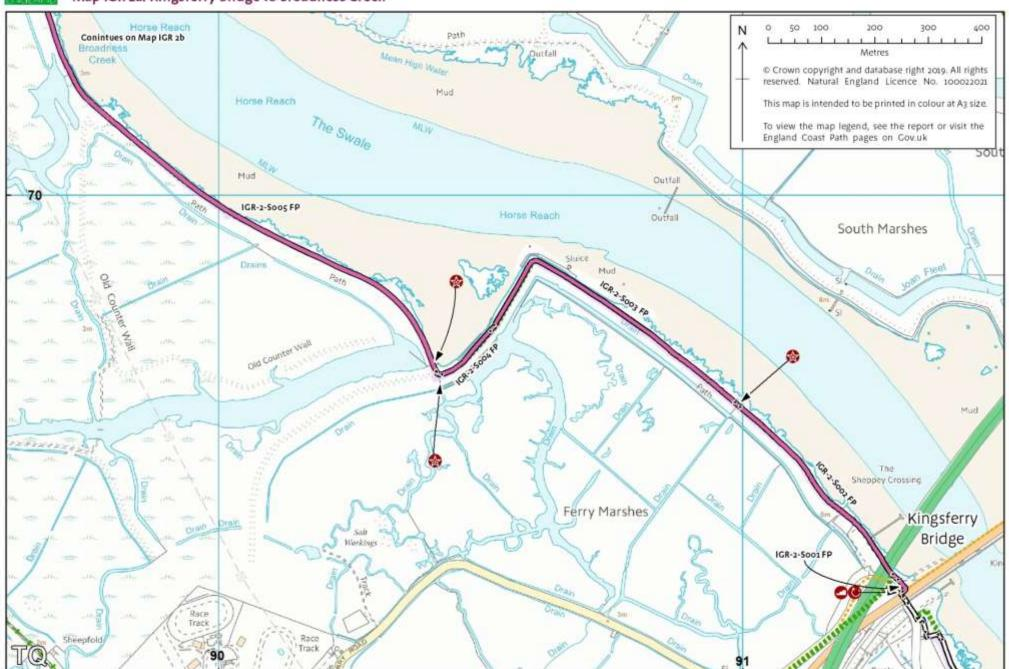
Each symbol shown on the map is colour coded as appropriate, as in this example for a set of steps:

Existing steps to be retained

- New steps required
- Existing steps to be removed

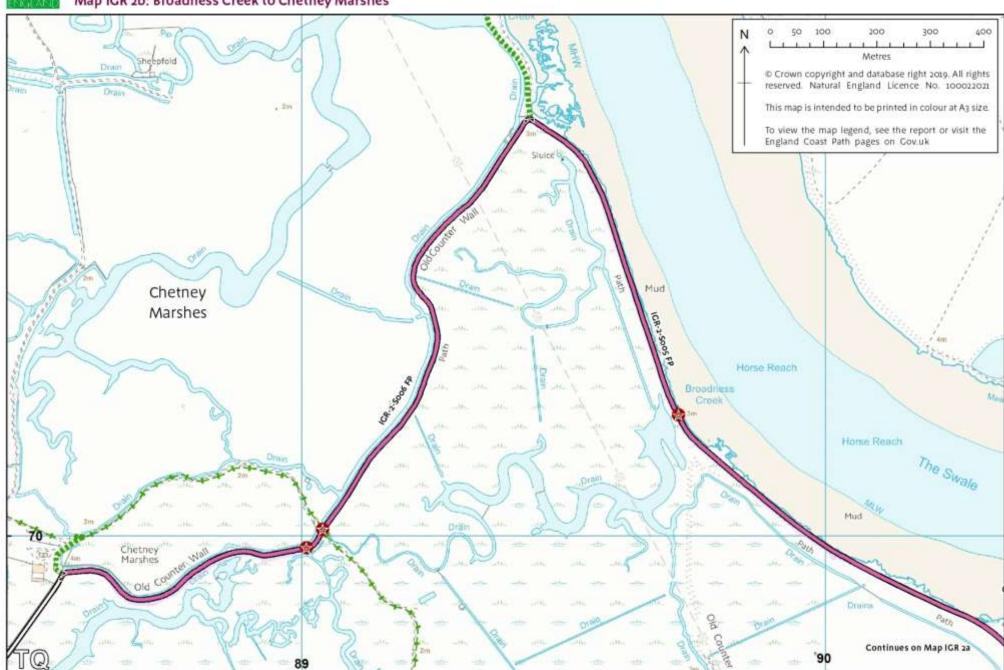
Coastal Access - Iwade to Grain - Natural England's Proposals Report IGR 2

Map IGR 2a: Kingsferry Bridge to Broadness Creek

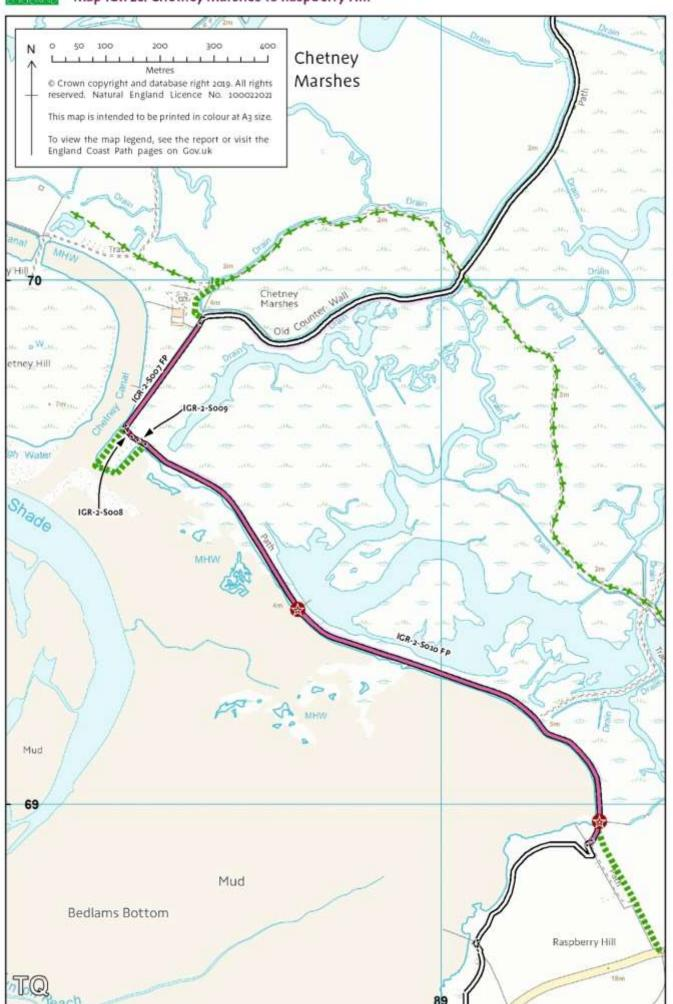


Coastal Access - Iwade to Grain - Natural England's Proposals Report IGR 2

Map IGR 2b: Broadness Creek to Chetney Marshes

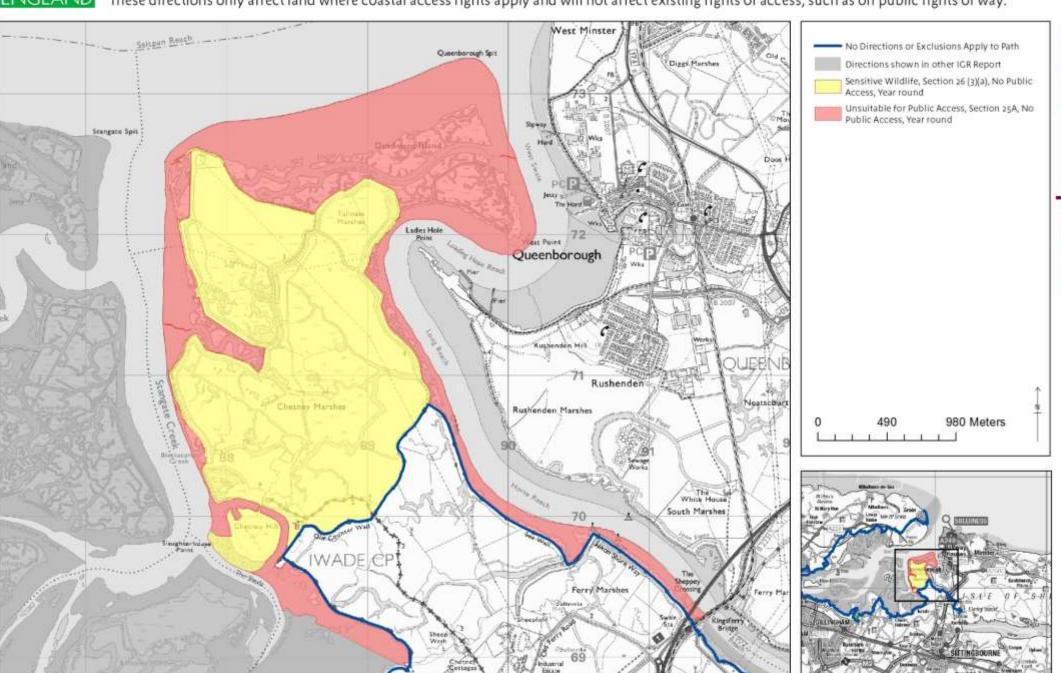


Map IGR 2c: Chetney Marshes to Raspberry Hill



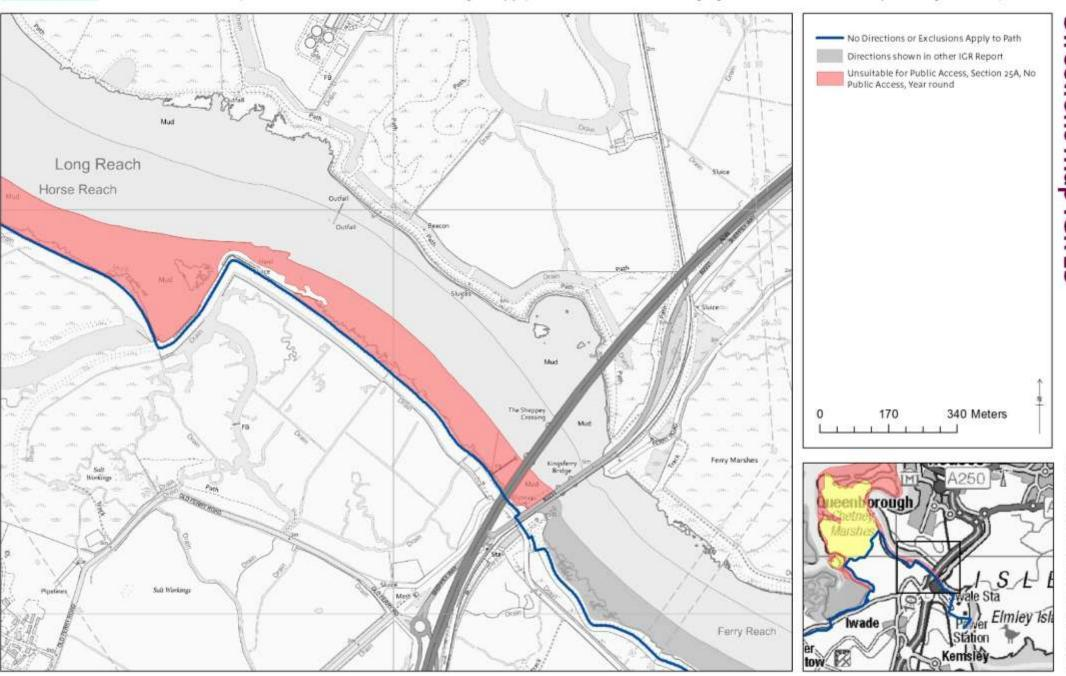
Directions Map IGR 2A

These directions only affect land where coastal access rights apply and will not affect existing rights of access, such as on public rights of way.



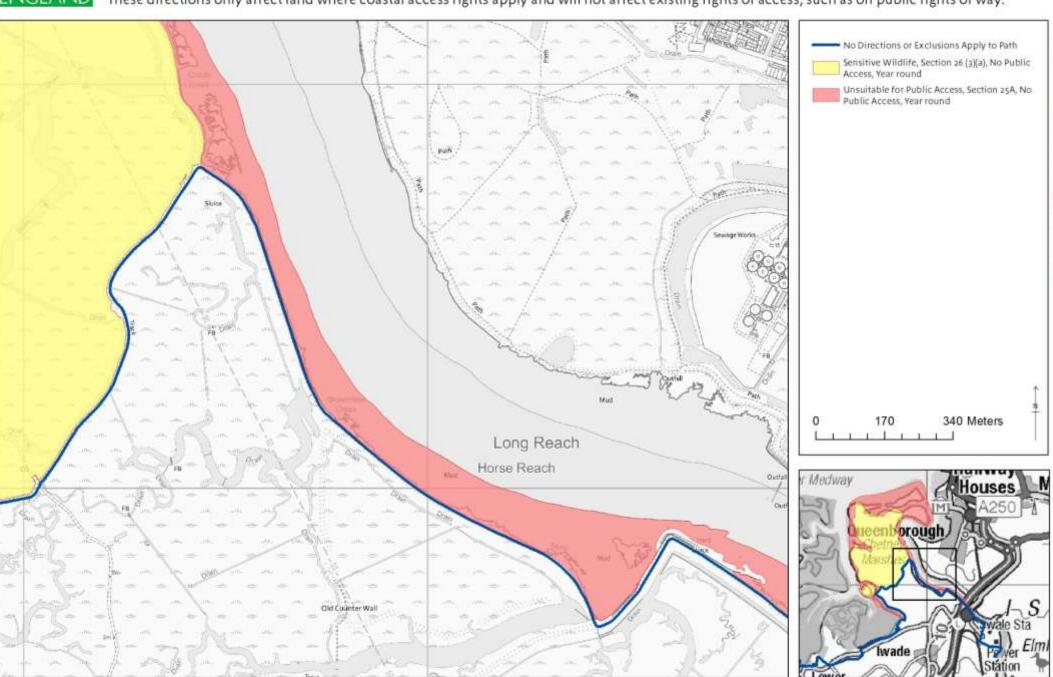
Directions Map IGR 2B

These directions only affect land where coastal access rights apply and will not affect existing rights of access, such as on public rights of way.



Directions Map IGR 2C

These directions only affect land where coastal access rights apply and will not affect existing rights of access, such as on public rights of way.



Directions Map IGR 2D

These directions only affect land where coastal access rights apply and will not affect existing rights of access, such as on public rights of way.

