

## HS2 Enabling Works: CSjv Area South EWC

#### Works Package Manager / Principal Archaeologist



Fast Track for Britain's Future



# **CSjv Area South EWC Priority Works**

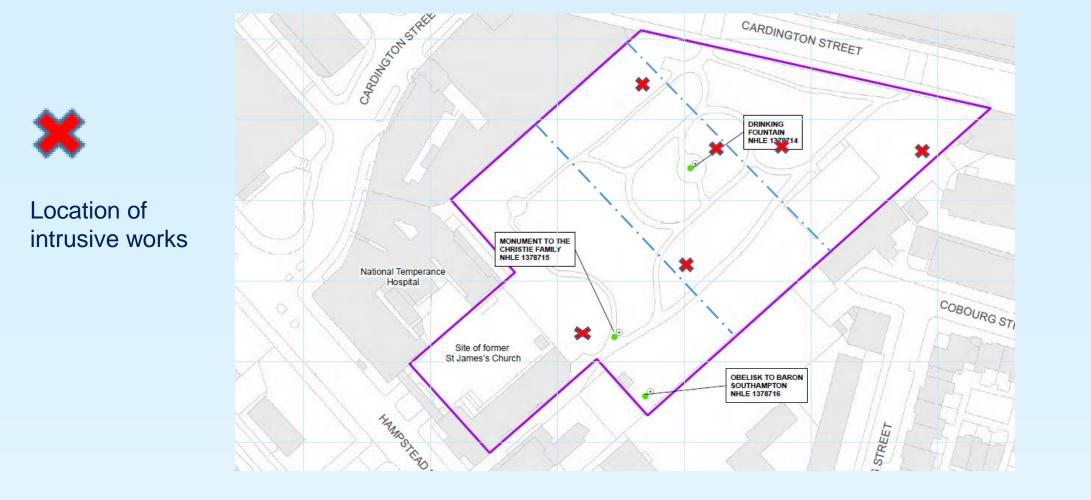


- Archaeological Trial Trenching in St James's Gardens
- Recording of Funerary Monuments
- Time Capsule Discovery
- Built Heritage Recording in advance of alteration or demolition
- Heritage Agreements/Method Statements in preparation
- Noise Insulation works on GII and GII\* Listed Structures
- Trial trenching Colne Valley
- Community Engagement



- Six trial trenches to assess preservation, density and depth of burial horizon across three of the four burial grounds
- Intrusive works into berm to check for additional buried funerary monuments
- Record extant funerary monuments
- Design for the archaeological works to maximise safety and efficiency while reducing manual handling risks and screening works from public view as per our U&A and conditions set out by the Archbishops' Council
- Design for temporary works and trenching locations for future tent foundations required as part of main works

# St James's Gardens: Trial Trenching Locations 2 Safe



#### **St James's Gardens**





Below: Etching showing St James's Chapel c. 1793



Left: Hand drawn plan for proposed cemetery lay out and chapel c. 1780





Above: St James's Gardens *c* 1890 after the construction of Cardington Street

Left: Bespoke tent with integrated lifting and rescue equipment over trial hole 1

#### **Trial Trench 1**



No of burials	Top of burial horizon (bgl)	Deepest burial (bgl)
46	1.9m	4.5m

- Characterised by very wet London Clay. Coffins filled with perched water showed unprecedented levels of preservation.
- Trench 1 sealed by 2m of post-cemetery closure capping material

- A well-preserved grip plate of a twocherub heads design
- A child's coffin with an internal divider.
  Presumably this was an 'off the shelf' coffin adapted to fit a smaller occupant
- A Queen Anne doll, dated to the 1830s, found within the coffin of a child burial





Left: Higgins Family ledger stone found in the back of Trench 1

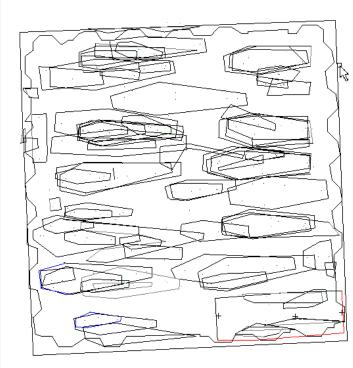
Right: Coffin with breastplate attached bearing the name of Elizabeth Higgins



# Trial Trench 2: Boundary of the middle and lower grounds 2 Safe at heart


No of burials	Top of burial horizon (bgl)	Deepest burial (bgl)
91	1.6m	3.8m

 Right: Paperless recording allowed a quick visual assessment of the organisation and frequency of coffins in each stack





 Bevelled edge of the inner lid of a double lidded coffin



• Tin-dipped iron coffin plate (rare type)



#### **Trial Trench 2: In situ memorial to the Walker Family**





Right: Note the unusual repair to the stone on the left hand side



#### **Trial Trench 3b: the Lower Ground**



No of burials	Top of burial horizon (bgl)	Deepest burial (bgl)
59	1.4m	4.4m



• Left: In situ funerary monuments and brick plinths c.1.7m below the modern ground level



- Lead Coffin plate dating to 1836. A higher status plate than might be typically expected in this area of the cemetery
- Some burials contained pieces of twig and sawdust. These would have been used to mask smells and to soak up any fluids
- A coffin from Trench 3 filled with grass and sawdust
- A sub-adult burial in a poorly preserved coffin (upper level) where the ground was drier and more friable
- At least 5 craniotomies were identified during the trial trenching which is an unusually high number

## **Trial Trench 4: The Middle Ground**



No of burials (in progress)	Top of burial horizon (bgl)	Deepest burial (bgl)
20	1m-1.7m	2.7m (in progress)

- Well preserved coffin in Trench 4, with coffin breastplate and surviving baize fabric held in place by stud work
- Part of a hair comb, used to hold a hairstyle in place rather than for grooming
- A dental bridge from the same burial. The 'teeth' seem to be ceramic. There are letters on the tooth in the right of the photo – it is not clear yet if these relate to a manufacturer or are result of recycled ceramic

# **Trial Trench 5: The Upper Ground**



• The remains of five upper class table tombs were discovered during trial trenching



• Part of a substantial base for a burial monument, probably a table tomb



## **Trial Trench 5: Funerary Monuments**

• The inscription on monument to the south of a collapsed vault in Trench 5, commemorating George John Smith



 Damage table tomb dedicated to Susanna, widow of Mr Gabriel Bowers, who died in 1816, aged 72

Safe at heart





## **Trial Trench Summary**



- 6 Areas archaeologically investigated
- A further 250+ grave stones identified
- 220 sets of remains excavated
- 22 named individuals identified
- Unprecedented level of preservation of cultural remains found
- Fair excellent skeletal preservation
- 5 Craniotomies
- Top of burial horizon at between 1.5m 2m below existing ground level
- Base of burial horizon at 4.9m below existing ground level
- Original drainage shown on 1789 cemetery plan identified in Trench 1

#### **Recording Funerary Monuments**







COSTAIN SKANSKA

hs

# National Temperance Hospital: Time Capsule 2 Safe

 2 Time Capsules discovered beneath foundation stones for the two older wings of the building







#### **National Temperance Hospital: Time Capsules**







### **Built Heritage Recording**



- DB Cargo Shed (Non designated railway asset)
- Park Village East Parapet Wall

- National Temperance Hospital Insull Wing
- Setting Surveys across Euston (done with community involvement)
- GII Listed Monument to the Christie Family
- GII Listed Obelisk to Baron Southampton (now know to be that of Baron Oxmanton)
- In prep: Euston Square Gardens, 14-15 Melton Street, GII\* War Memorial and GII Statue of Robert Stephenson

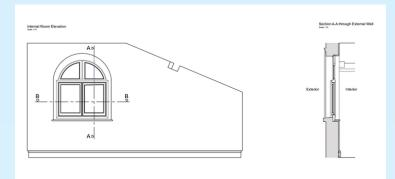
#### **Noise Insulation for Listed Buildings**

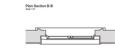


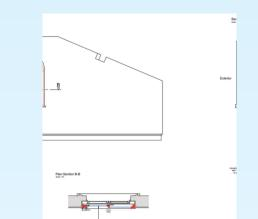
Figure 8: A view of 34 Park Village East. Windows where internal secondary glazing will be installed are annotated in red.

34 Park Village East – secondary glazing surveys carried out using 3D Photogrammetry and measured survey to produce elevations and detail drawings









Safe

at heart

COSTAIN SKANSKA

hs

#### **S2 Northolt Tunnels**







Survey and Trial Trenching at the MSD site. No archaeology identified

COSTAIN SKANSKA

hs

#### Area South EWC 2018



- Construction of encapsulation over St James's Gardens -tent structure including M&E currently in design -start of the main excavation
- Excavation 63,000 burials from St James's Gardens
- Continued recording of Heritage Assets including GII\* War Memorial and Listed Statues/public art in Euston Square and Piazza
- Major phase of trial trenching and survey at S2 Northolt Tunnels
- Historic Building recording S4 Old Oak Common
- Community recording of over 400 funerary monuments
- Programme of Schools Engagement
- 3D photogrammetry and measured drawing to discharge Listed Building Consents in respect to Secondary glazing