October 2022

# HS2

# **Construction noise and vibration Monthly Report – August 2022**

**London Borough of Hillingdon** 

© HS2 Ltd. gov.uk/hs2

Non	ı-Techni	cal Summary	1				
Abb	reviatio	ons and Descriptions	3				
1	Introduction						
	1.2	Measurement Locations	7				
2	Sum	mary of Results	9				
	2.1	Summary of Measured Noise Levels	9				
	2.2	Exceedances of the LOAEL and SOAEL	12				
	2.3	Exceedances of Trigger Level	14				
	2.4	Complaints	15				
Арр	endix A	Site Locations	16				
Арр	endix B	Monitoring Locations	22				
App	endix C	Data	27				
List	of table	es					
Tabl	e 2: Mor	le of Abbreviations nitoring Locations	3				
		nmary of Measured BBV Data over the Monitoring Period	10 12				
		nmary of Measured PPV Data over the Monitoring Period nmary of Exceedances of LOAEL and SOAEL	12				
		nmary of Exceedances of Trigger Levels	14				
		nmary of Complaints	15				

### **Non-Technical Summary**

This Noise and Vibration Monitoring Report fulfils HS2 Limited's commitment detailed in the Environmental Minimum Requirements (EMRs), Annex 1, Code of Construction Practice, to present the results of noise monitoring carried out within the London Borough of Hillingdon during the month of August 2022.

Within this period noise and vibration monitoring was undertaken at the following worksites:

- Colne Valley Viaduct Dews Lane site (ref.: CVV-DL), where compound operation, jetty
  piling, invasive vegetation removal works, ground investigation works, pier
  construction, installation of ducts, water pumping works, maintenance of the haul
  road, operation of satellite welfare and generator farms, stabilisation works,
  earthworks, concrete drilling, pontoon installation, surveys, compensation pond
  construction, material storage, fencing works, environmental maintenance works,
  excavation works, dewatering, base slab construction, river crossing construction,
  car park construction, launching girder and deck works and utility works were
  underway;
- Colne Valley Viaduct Moorhall Road site (ref.: CVV-MR), where piling, compound operation, ground investigation works, pier construction, installation of ducts, water pumping, maintenance of haul road, operation of satellite welfare and generator farms, concrete drilling, compensation pond construction, material storage, excavation works, river crossing construction, launching grinder and deck works, fencing works, utility diversion works and environmental maintenance were underway;
- West Ruislip Portal worksite (ref.: WRP) where tunnel boring machine works, haul road construction, base slab construction, topsoil stripping, construction of temporary storage area, drainage works, reinforcement of segment yard slab and installation of conveyor belt were underway;
- Breakspear Road worksite (ref.: BR), where soil removal, bridge construction, vegetation clearance, piling and earthworks were underway;
- South Ruislip Ventilation Shaft worksite (ref.: SRVS), where removal of waste, installation of wells, dewatering works, jet grouting works and excavation works were underway;
- Harvil Road worksite (ref.: HR), where construction of haul road, topsoil stripping, vegetation clearance, assembly of conveyor belt, junction works and roadworks were underway.

Further works, where monitoring did not take place, were also undertaken at The Greenway (West Ruislip) where sewer utility works were underway.

The HS2 threshold levels for significant noise impacts, which are defined in Information Paper E23 (<a href="https://www.gov.uk/government/publications/hs2-information-papers-environment">https://www.gov.uk/government/publications/hs2-information-papers-environment</a>) were noy exceeded during the reporting period.

There were no exceedances of trigger levels as defined in Section 61 consents during the reporting period.

Four (4) complaints were received during the monitoring period. A description of the complaint, the results of investigation and any actions taken are detailed in Table 7 of this report.

# **Abbreviations and Descriptions**

The abbreviations, descriptions and project terminology used within this report can be found in Table 1.

Table 1: Table of Abbreviations

Acronym/Term	Definition
L <sub>Aeq,T</sub>	See equivalent continuous sound pressure level
Ambient sound	A description of the all-encompassing sound at a given location and time which will include sound from many sources near and far. Ambient sound can be quantified in terms of the equivalent continuous sound pressure level, $L_{pAeq,T}$
Decibel(s), or dB	Between the quietest audible sound and the loudest tolerable sound there is a million to one ratio in sound pressure (measured in Pascal (Pa)). Because of this wide range, a level scale called the decibel (dB) scale, based on a logarithmic ratio, is used in sound measurement. Audibility of sound covers a range of approximately 0-140dB.
Decibel(s) A- weighted, or dB(A)	The human ear system does not respond uniformly to sound across the detectable frequency range and consequently instrumentation used to measure sound is weighted to represent the performance of the ear. This is known as the 'A weighting' and is written as 'dB(A)'.
Equivalent continuous sound pressure level, or L <sub>Aeq,T</sub>	An index used internationally for the assessment of environmental sound impacts. It is defined as the notional unchanging level that would, over a given period of time (T), deliver the same sound energy as the actual time-varying sound over the same period. Hence fluctuating sound levels can be described in terms of an equivalent single figure value, typically expressed as a decibel level.
Exclusion of data	Measurement of noise levels can be affected by weather conditions such as prolonged periods of rain, winds speeds higher than 5m/s and snow/ice ground cover. Noise levels measured during these periods are considered not representative of normal noise conditions at the site and, for the purposes of this report, are excluded from the assessment of exceedances and calculation of typical noise levels and are also greyed out in charts. Identifiable incongruous noise and vibration events not attributable to HS2 construction noise are also excluded.
Façade	A facade noise level is the noise level 1m in front of a large reflecting surface. The effect of reflection, is to produce a slightly higher (typically +3 dB) sound level than it would be if the reflecting surface was not there.
Free-field	A free-field noise level is the noise level measured at a location where no reflective surfaces, other than the ground, lies within 3.5 metres of the microphone position.
LOAEL	Lowest Observed Adverse Effect Level - the level above which adverse effects on health and quality of life can be detected.
Peak particle velocity, or PPV	Instantaneous maximum velocity reached by a vibrating element as it oscillates about its rest position. The PPV is a simple indicator of perceptibility and risk of damage to structures due to vibration. It is usually measured in mm/s.
SOAEL	Significant Observed Adverse Effect Level - the level above which significant adverse effects on health and quality of life occur.
Sound pressure level	The parameter by which sound levels are measured in air. It is measured in decibels. The threshold of hearing has been set at 0dB, while the threshold of pain is approximately 120dB. Normal speech is approximately 60dB at a distance of 1 metre and a change of 3dB in a time varying sound signal is commonly regarded as being just detectable. A change of 10dB is subjectively twice, or half, as loud.
Vibration dose value, or VDV	An index used to evaluate human exposure to vibration in buildings. While the PPV provides information regarding the magnitude of single vibration events, the VDV provides a measure of the total vibration experienced over a specified period of time (typically 16h daytime and 8h night-time). It takes into account the magnitude, the number and the duration of vibration events and can be used to quantify exposure to continuous, impulsive, occasional and intermittent vibration. The vibration dose value is measured in m/s <sup>1.75</sup> .

### 1 Introduction

- 1.1.1 HS2 is required to undertake noise (and vibration) monitoring as necessary to comply with the requirements of the High Speed Rail (London-West Midlands) Environmental Minimum Requirements, including specifically Annex 1: Code of Construction Practice, in addition to any monitoring requirements arising from conditions imposed through consents under Section 61 of the Control of Pollution Act, 1974 or through Undertakings & Assurances given to third parties. Such monitoring may be undertaken for the following purposes:
  - monitoring the impact of construction works;
  - to investigate complaints, incidents and exceedance of trigger levels; or
  - monitoring the effectiveness of noise and vibration control measures.
- 1.1.2 Monitoring data and interpretive reports are to be provided to each relevant local authority on a monthly basis and shall include a summary of the construction activities occurring, the data recorded over the monitoring period, any complaints received, any periods in exceedance of agreed trigger levels, the results of any investigations and any actions taken or mitigation measures implemented. This report provides noise data, and interpretation thereof, for monitoring carried out by HS2 within the London Borough of Hillingdon (LBH) for the period 1<sup>st</sup> to 31<sup>st</sup> August 2022.
- 1.1.3 Construction sites in the local authority area where monitoring was undertaken during this period include:
  - Colne Valley Viaduct Dews Lane site, ref.: CVV-DL (see Plan 1 in Appendix A), where work activities included:
    - Piling including jetty piling, operation of support plant, test piling, desanding of pile bore, pile trimming, installation of reinforcement cages, concrete pouring and bored pile breaking out works.
    - o Compound operations (including de-sanding works).
    - Invasive vegetation removal works.
    - Ground investigation works.
    - Pier construction, including yard supporting activities, leg post tensioning and tower crane mobilisation.
    - o Installation of ducts, including site preparation and earthworks.
    - Water pumping works.
    - Maintenance of the haul road.

- Operation of satellite welfare and generator farms.
- Stabilisation and earthworks.
- Concrete drilling.
- Pontoon installation and condition surveys.
- Construction of compensation pond.
- Material storage.
- Fencing works.
- Environmental maintenance works.
- Base slab construction.
- Excavation works.
- Dewatering works.
- Construction of river crossing including emergency obstruction dismantling works.
- Car park construction, including civilisation works.
- Deck and launching grinder works.
- Utility works.
- Colne Valley Viaduct Moorhall Road site, ref.: CVV-MR (see Plan 1 in Appendix A), where work activities included:
  - Piling including operation of support plant, jetty piling, sheet piling, pile trimming, pile cap construction, installation of reinforcement cages, concrete pouring and bored pile breaking out works.
  - o Compound operations (including de-sanding works).
  - Ground investigation works.
  - Pier construction, including yard supporting activities, leg post tensioning and tower crane mobilisation.
  - Installation of ducts, including site preparation and earthworks.
  - Water pumping works.
  - Maintenance of haul road.
  - o Operation of satellite welfare and generator farms.
  - o Concrete drilling.

- o Construction of compensation pond.
- Material storage.
- o Fencing works.
- Environmental maintenance.
- Construction of river crossing including emergency obstruction dismantling works.
- Excavation works.
- Base slab construction.
- Launch grinder and deck works.
- Utility diversion works.
- West Ruislip Portal Worksite, ref.: WRP (see Plan 3 in Appendix A), where work activities included:
  - Tunnel boring machine works including assembly, placement of components parts and segment construction.
  - o Haul road construction.
  - Construction of base slab.
  - Topsoil stripping.
  - Construction of temporary storage area.
  - Drainage works.
  - Reinforcement of segment yard slab.
  - Installation of conveyor belt.
- Breakspear Road Worksite, ref.: BR (see Plan 2 in Appendix A), formerly West Ruislip Retained Embankment, where work activities included:
  - Soil removal.
  - o Bridge construction.
  - Vegetation clearance.
  - o Bored piling.
  - Earthworks.

- South Ruislip Ventilation Shaft worksite, ref.: SRVS (see Plan 4 in Appendix A), where work activities included:
  - Removal of waste.
  - o Installation of wells.
  - Dewatering works.
  - Jet grouting works.
  - Excavation works.
- Harvil Road worksite, ref.: HR (see Plan 2 in Appendix A), where work activities included:
  - Construction of haul road.
  - Topsoil stripping.
  - Vegetation clearance.
  - o Assembly of conveyor belt.
  - Works to the junction.
  - o Roadworks, including possession works.
- 1.1.4 Further works, where monitoring did not take place, were also undertaken at The Greenway (West Ruislip) where sewer utility works were underway.
- 1.1.5 The applicable standards, guidance, and monitoring methodology are outlined in the construction noise and vibration monitoring methodology report which can be found at the following location <a href="https://www.gov.uk/government/collections/monitoring-the-environmental-effects-of-hs2">https://www.gov.uk/government/collections/monitoring-the-environmental-effects-of-hs2</a>. Noise and vibration monitoring reports for previous months can also be found at this location.

#### 1.2 Measurement Locations

- 1.2.1 Fifteen (15) noise and two (2) vibration monitoring installations were active in August in the LBH area. Table 2 summarises the position of noise and vibration monitoring installations within the LBH area in August 2022.
- 1.2.2 Two (2) noise monitors (ref.: SSPA-HR and ref.: SSPA-BSR) were installed at Harvil Road worksite (worksite ref.: HR) on Wednesday 10<sup>th</sup> August 2022.

# 1.2.3 Maps showing the position of noise monitoring installations are presented in Appendix B.

Table 2: Monitoring Locations

Worksite Reference	Measurement Reference	Address
Colne Valley Viaduct	CVV-DL-NMP2	Highway Farm House, Harvil Rd, Harefield, Uxbridge
Dews Lane (CVV-DL)	CVV-DL-NMP3	Dew's Farm Cottages, Dews Lane, Harefield, Uxbridge
Colne Valley Viaduct	CVV-MR-NMP1	Weir Cottage, Denham Garden Village, Denham, Buckinghamshire
Moorhall Road (CVV-MR)	CVV-MR-NMP2	Harefield Marina, Moorhall Road, London Borough of Hillingdon, London, Greater London
	CVV-MR-NMP3	Peerless Drive, Harefield, Uxbridge
West Ruislip Portal	N048	Ruislip Golf Course, Ickenham Rd, Ruislip
(WRP)	N056	83 The Greenway, Ickenham, Ruislip
	N057	123 The Greenway, Ickenham, Ruislip
	GW-V001	95 The Greenway, Ickenham, Uxbridge
Breakspear Road (BR)	N065	Breakspear Road South, Harefield, Uxbridge
	N066	Hoylake Crescent, Ickenham, Uxbridge
	TKL-N001	Tile Kiln Lane, Harefield, Uxbridge
South Ruislip Ventilation	N061	Cineworld South Ruislip car park, Ruislip
Shaft (SRVS)	SRVS-V001	Braintree Industrial Estate - Building D4
Harvil Road (HR)	N067	Harvil Road worksite south boundary
	SSPA-HR	Harvil Road
	SSPA-BSR	Breakspear Road

## 2 Summary of Results

### 2.1 Summary of Measured Noise and Vibration Levels

2.1.1 Table 3 presents a summary of the measured noise levels at each monitoring location over the reporting period. The  $L_{Aeq,T}$  is presented for each of the relevant time periods averaged over the calendar month, along with the highest single period  $L_{Aeq,T}$  that was found to occur within the month.

Table 3: Summary of Measured dB L<sub>Aeq</sub> Data over the Monitoring Period

Worksite Reference	Measurement Reference	Site Address	Free-field or Site Address Façade Measurement		Weekday Average L <sub>Aeq,Т</sub> (highest day L <sub>Aeq,Т</sub> )				Saturday Average L <sub>Aeq,T</sub> (highest day L <sub>Aeq,T</sub> )				Sunday / Public Holiday Average LAeq,T (highest day LAeq,T)		
				0700 - 0800	0800 - 1800	1800 - 1900	1900 - 2200	2200 - 0700	0700 - 0800	0800 - 1300	1300 - 1400	1400 - 2200	2200 - 0700	0700 - 2200	2200 - 0700
CVV-DL	CVV-DL-NMP2	Highway Farm House, Harvil Rd, Harefield, Uxbridge	Free-field	58.4 (62.7)	60.1 (65.3)	51.3 (56.5)	49.6 (55.4)	47.4 (60.7)	54.4 (56.0)	56.5 (61.9)	52.3 (60.8)	47.3 (54.6)	43.0 (47.1)	47.4 (61.2)	46.3 (57.6)
	CVV-DL-NMP3	Dew's Farm Cottages, Dews Lane, Harefield, Uxbridge,	Free-field	54.9 (56.7)	55.1 (63.2)	53.3 (55.0)	53.2 (60.1)	53.1 (60.0)	54.6 (56.7)	54.0 (55.3)	54.0 (55.7)	53.0 (54.9)	54.0 (63.3)	53.4 (56.8)	54.0 (62.6)
CVV-MR	CVV-MR-NMP1	Weir Cottage, Denham Garden Village, Denham, Buckinghamshire	Free-field	51.2 (58.9)	52.3 (56.7)	50.0 (55.2)	48.4 (58.1)	46.0 (58.7)	49.1 (49.8)	50.5 (51.3)	49.4 (51.5)	48.1 (51.5)	45.4 (49.5)	48.0 (50.8)	46.0 (56.2)
	CVV-MR-NMP2	Harefield Marina, Moorhall Road, London, Greater London	Free-field	52.6 (62.0)	56.3 (66.2)	53.0 (65.0)	50.8 (67.8)	44.9 (57.3)	47.2 (49.2)	48.7 (49.4)	45.9 (47.2)	46.5 (52.3)	41.4 (45.4)	46.7 (56.8)	42.1 (49.2)
	CVV-MR-NMP3	Peerless Drive, Harefield, Uxbridge	Free-field	49.4 (56.6)	55.9 (59.8)	46.7 (52.1)	45.5 (57.2)	42.3 (56.5)	45.4 (48.8)	46.9 (48.0)	46.8 (49.7)	49.0 (61.6)	41.6 (48.0)	46.6 (57.4)	41.8 (48.7)
WRP	N048	West Ruislip Golf Club, Ickenham Rd, Ruislip	Free-field	58.6 (63.7)	61.4 (69.3)	53.5 (60.5)	49.0 (52.1)	46.6 (56.9)	60.0 (65.4)	62.0 (65.4)	58.7 (65.8)	52.5 (64.2)	45.7 (52.8)	52.6 (65.8)	46.7 (54.7)
	N056	83 The Greenway, Ickenham, Ruislip	Façade	60.5 (62.9)	60.1 (61.3)	61.2 (63.0)	59.3 (62.4)	54.2 (61.6)	56.4 (60.5)	58.3 (59.9)	58.4 (59.6)	57.5 (61.6)	50.8 (59.7)	57.7 (61.1)	53.5 (61.3)

Worksite Reference	Measurement Reference	Site Address	Free-field or Site Address Façade Measurement			Weekday Average L <sub>Aeq,T</sub> (highest day L <sub>Aeq,T</sub> )			Saturday Average L <sub>Aeq,T</sub> (highest day L <sub>Aeq,T</sub> )				Sunday / Public Holiday Average L <sub>Aeq,T</sub> (highest day L <sub>Aeq,T</sub> )		
				0700 - 0800	0800 - 1800	1800 - 1900	1900 - 2200	2200 - 0700	0700 - 0800	0800 - 1300	1300 - 1400	1400 - 2200	2200 - 0700	0700 - 2200	2200 - 0700
	N057	123 The Greenway, Ickenham, Ruislip	Façade	56.0 (58.1)	56.6 (60.7)	58.1 (70.6)	56.2 (69.8)	51.0 (57.8)	52.5 (56.1)	56.6 (58.2)	54.9 (55.8)	54.8 (58.6)	50.8 (59.7)	54.4 (57.7)	50.0 (57.7)
WRRE	N065	Breakspear Road South, Harefield,	Free-field	63.6	63.9	63.8	61.8	57.8	61.2	62.9	63.4	62.4	56.6	61.7	56.9
		Uxbridge		(69.7)	(67.4)	(70.2)	(67.3)	(68.5)	(62.2)	(64.0)	(64.7)	(66.0)	(60.3)	(67.4)	(63.0)
	N066	Hoylake Crescent, Ickenham, Uxbridge	Free-field	54.3 (56.4)	54.9	56.0 (57.5)	54.0 (57.5)	49.2 (56.2)	51.8	54.3 (55.2)	53.3	53.8 (59.2)	46.4	52.7 (59.1)	48.7 (57.1)
	TI/L NIOO4	T'l. (C'l. 1 11 C'. 11	E. C.L.	, ,	, ,	, ,	,	, ,		, ,	,	, ,	, ,	, ,	, ,
	TKL-N001	Tile Kiln Lane, Harefield, Uxbridge	Free-тівіа	45.8 (49.7)	47.4 (51.2)	45.4 (58.2)	43.2 (47.8)	40.8 (49.8)	44.4 (46.7)	46.3 (49.8)	46.0 (49.5)	43.7 (48.2)	42.6 (55.3)	44.0 (49.0)	41.9 (48.0)
SRVS	N061	Cineworld South Ruislip car park, Ruislip	Free-field	58.3	62.0	61.6	61.4	55.9	58.3	61.3	60.9	60.8	54.7	59.9	54.1
				(61.2)	(64.8)	(67.0)	(72.2)	(75.4)	(59.0)	(61.7)	(61.6)	(64.0)	(64.7)	(65.0)	(61.1)
HR	N067	Harvil Road worksite south boundary	Free-field	52.8	57.8	57.5	56.9	48.1	50.7	55.4	51.6	57.8	47.1	54.9	50.5
				(57.7)	(64.0)	(64.9)	(67.0)	(58.0)	(53.8)	(58.4)	(51.9)	(66.3)	(54.6)	(64.9)	(62.3)
	SSPA-HR	Harvil Road	Free-field	65.7	66.5	64.7	61.8	59.2	63.0	63.2	63.1	61.6	55.9	61.5	57.8
				(69.7)	(70.6)	(69.2)	(67.8)	(70.0)	(66.5)	(68.0)	(68.1)	(67.6)	(62.7)	(66.8)	(64.4)
	SSPA-BSR	Breakspear Road	Free-field	61.5	61.8	61.0	59.1	54.9	58.8	62.2	61.4	59.8	53.7	59.0	54.5
				(62.6)	(66.5)	(62.8)	(63.9)	(62.1)	(59.2)	(66.1)	(62.9)	(63.2)	(57.1)	(64.2)	(61.4)

2.1.2 Table 4: Summary of Measured PPV Data over the Monitoring Period presents a summary of the measured vibration levels at each monitoring location over the reporting period. The highest PPV measured during the monitoring along any axis is presented in the table.

Table 4: Summary of Measured PPV Data over the Monitoring Period

Worksite Reference	Measuremen t Reference	Monitor Address	Highest PPV measured in any axis, mm/s
WRP	GW-V001	95 The Greenway, Ickenham, Uxbridge	0.87 (Y-axis)
SRVS	SRVS-V001	Braintree Industrial Estate - Building D4	2.41 (Z-axis)

2.1.3 Appendix C presents graphs of the noise and vibration monitoring data over the month for each of the measurement locations. Noise data presented consists of the hourly L<sub>Aeq</sub> values and, where relevant, the L<sub>Aeq,T</sub> values (where the time period T has been taken to be the averaging period as specified in Table 1 of HS2 Information Paper E23). Vibration data presented consist of hourly PPV values. The full data set for the monitoring equipment can be found at the following location: <a href="https://data.gov.uk/dataset/24542ae7-dd44-444f-b259-871c4cc43b5e/environmental-monitoring-data">https://data.gov.uk/dataset/24542ae7-dd44-444f-b259-871c4cc43b5e/environmental-monitoring-data</a>.

### 2.2 Exceedances of the LOAEL and SOAEL

- 2.2.1 The lowest observed adverse effect level (LOAEL) is defined in the Planning Practice Guidance Noise (PPG) as the level above which "noise starts to cause small changes in behaviour and/or attitude, e.g. turning up volume of television; speaking more loudly; where there is no alternative ventilation, having to close windows for some of the time because of the noise. Potential for some reported sleep disturbance. Affects the acoustic character of the area such that there is a perceived change in the quality of life".
- 2.2.2 The significant observed adverse effect level (SOAEL) is defined in the 'Planning Practice Guidance Noise' as the level above which "noise causes a material change in behaviour and/or attitude, e.g. avoiding certain activities during periods of intrusion; where there is no alternative ventilation, having to keep windows closed most of the time because of the noise. Potential for sleep disturbance resulting in difficulty in getting to sleep, premature awakening and difficulty in getting back to sleep. Quality of life diminished due to change in acoustic character of the area."
- 2.2.3 HS2 Phase One Information Paper E23: Control of Construction Noise and Vibration sets out the LOAELs and SOAELs for construction noise.

- 2.2.4 Where reported construction noise levels exceed the LOAEL and SOAEL, relevant periods will be identified. Summary statistics to evaluate ongoing qualification for noise insulation and temporary rehousing are also presented where relevant.
- 2.2.5 Table 5 presents a summary of recorded exceedances of the LOAEL and SOAEL at each measurement location over the reporting period, including the number of exceedances during each time period.

Table 5: Summary of Exceedances of LOAEL and SOAEL

Worksite Reference	Measuremen t Reference	Site Address	Day (Weekday, Saturday, Sunday, Night)	Time period	Number of exceedances of LOAEL	Number of exceedances of SOAEL
CVV-DL	CVV-DL-NMP2	Highway Farm House, Harvil Rd, Harefield, Uxbridge	Weekdays	0800-1800	1	No exceedance
	CVV-DL-NMP3*	Dew's Farm Cottages, Dews Lane, Harefield, Uxbridge	All days	All period	No exceedance	No exceedance
CVV-MR	CVV-MR-NMP1	Weir Cottage, Denham Garden Village, Denham, Buckinghamshire	All days	All period	No exceedance	No exceedance
	CVV-MR-NMP2	Harefield Marina, Moorhall Road, London, Greater London	Weekdays Weekdays	0800-1800 1900-2200	2 12	No exceedance No exceedance
	CVV-MR-NMP3	Peerless Drive, Harefield, Uxbridge	All days	All period	No exceedance	No exceedance
WRP	N048	West Ruislip Golf Club, Ickenham Rd, Ruislip	Nights Saturdays Saturdays	2200-0700 1300-1400 1400-2200	1 1 1	No exceedance No exceedance No exceedance
	N056	83 The Greenway, Ickenham, Ruislip	Nights	2200-0700	2	No exceedance
	N057	123 The Greenway, Ickenham, Ruislip	Nights	2200-0700	19	No exceedance
BR	N065	Breakspear Road South, Harefield, Uxbridge	Weekdays Saturdays	0800-1800 0800-1300	8	No exceedance No exceedance

Worksite Reference	Measuremen t Reference	Site Address	Day (Weekday, Saturday, Sunday, Night)	Time period	Number of exceedances of LOAEL	Number of exceedances of SOAEL
	N066	Hoylake Crescent, Ickenham, Uxbridge	All days	All period	No exceedance	No exceedance
	TKL-N1	Tile Kiln Lane, Harefield, Uxbridge	All days	All period	No exceedance	No exceedance
SRVS	N061	Hoylake Crescent, Ickenham, Uxbridge	All days	All period	Not applicable**	Not applicable**
HR	N067	Harvil Road worksite south boundary	Nights	2200-0700	5	No exceedance No exceedance
	SSPA-HR	Harvil Road	Weekdays Saturdays	0800-1800 0800-1300	7	No exceedance No exceedance
	SSPA-BSR	Breakspear Road	Weekdays Saturdays	0800-1800 0800-1300	1	No exceedance No exceedance

<sup>\*</sup>A distance correction has been applied when calculating exceedances of the LOAEL and SOAEL.

2.2.6 No SOAEL exceedances were recorded during the month of August 2022. Exceedances of the LOAEL were recorded at nine (9) monitoring locations. The LOAEL exceedances were recorded during weekdays, Saturdays and night-time working hours.

### 2.3 Exceedances of Trigger Level

2.3.1 Table 6 provides a summary of exceedances of the Section 61 trigger noise levels determined to be due to HS2 related construction noise measured during the reporting period, along with the findings of any investigation.

Table 6: Summary of Exceedances of Trigger Levels

Complaint Reference Number (if applicable)	Worksite Reference	Date and Time Period	Identified Source	Results of Investigation (including noise monitoring results)	Actions Taken
-	-	-	-	-	-

<sup>\*\*</sup> The defined LOAEL and SOAEL criteria are not applicable to non-residential receptors

### 2.4 Complaints

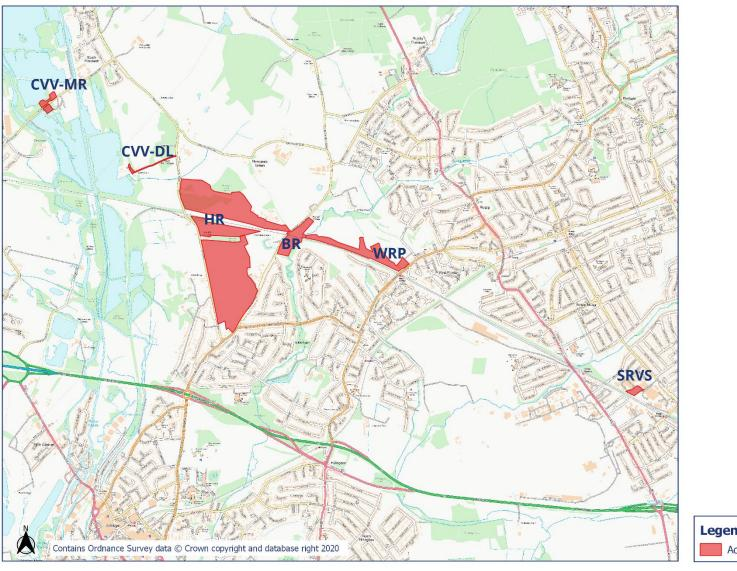
2.4.1 Table 7 provides a summary of complaint information related to noise and vibration received during the reporting period, along with the findings of any investigation.

Table 7: Summary of Complaints

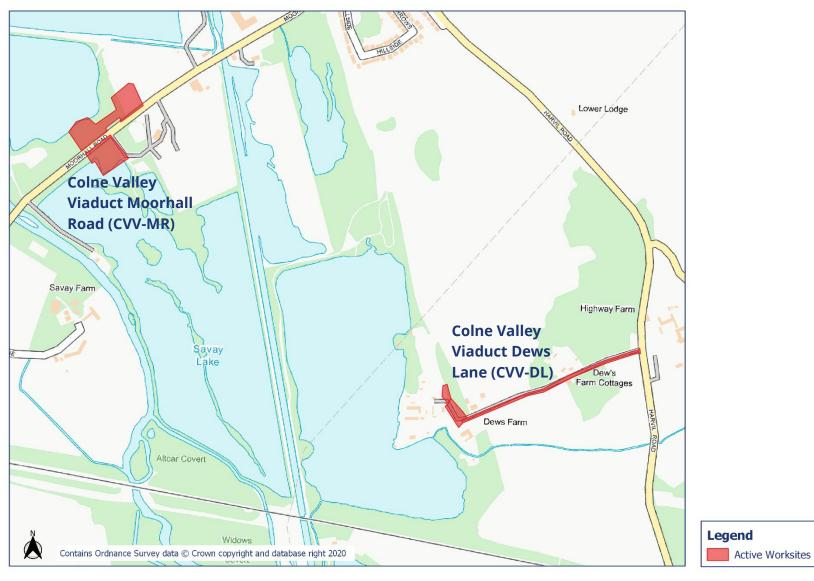
Complaint Reference Number	Worksite Reference	Description of Complaint	Results of Investigation	Actions Taken
HS2-22-43860-C	WRP	Complaint regarding noise disturbance coming from machines and banging during night-time.	Investigation determined that works were undertaken by a different contractor and were not HS2 related.	The complainant was contacted, and contact details of the contractor were provided.
HS2-22-43882-C	WRP	Complaint due to noise disturbance from cranes and site works outside of working hours, early in the mornings on a daily basis.	Investigation determined that works were undertaken by a different contractor and were not HS2 related.	The complainant was contacted, and contact details of the contractor were provided.
HS2-22-43900-C	WRP	Complaint about noise disturbance from workers talking loudly in the middle of the night and equipment being used early in the mornings.	Investigation showed that the worksite belongs to a different contractor, and it is not HS2 related.	The complainant was contacted, and contact details of the contractor were provided.
HS2-22-43923-C	West End Road - (Utility works)	Complaint regarding swearing and vehicle noise including beeping at night, thought to be due to temporary traffic lights not working	Traffic lights identified as broken.	Traffic lights fixed, update to be provided to stakeholder.

# **Appendix A Site Locations**

# **HS2** Worksite Identification Plan - Overview

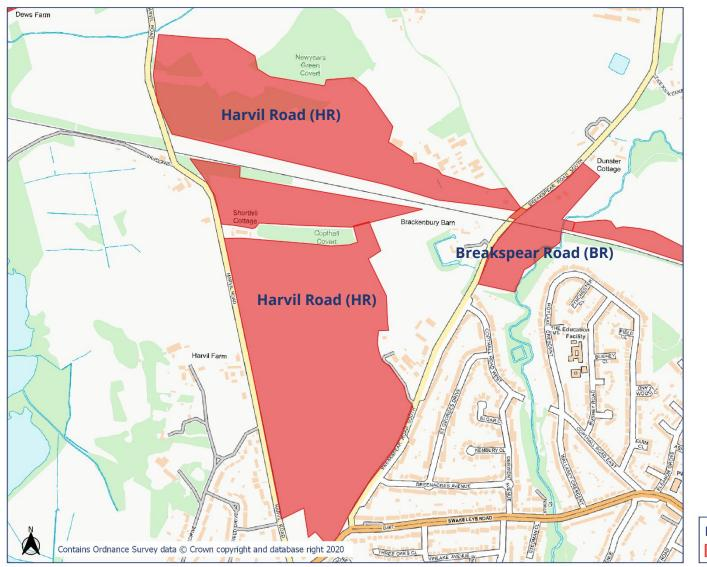


## **HS2** Worksite Identification Plan - 1



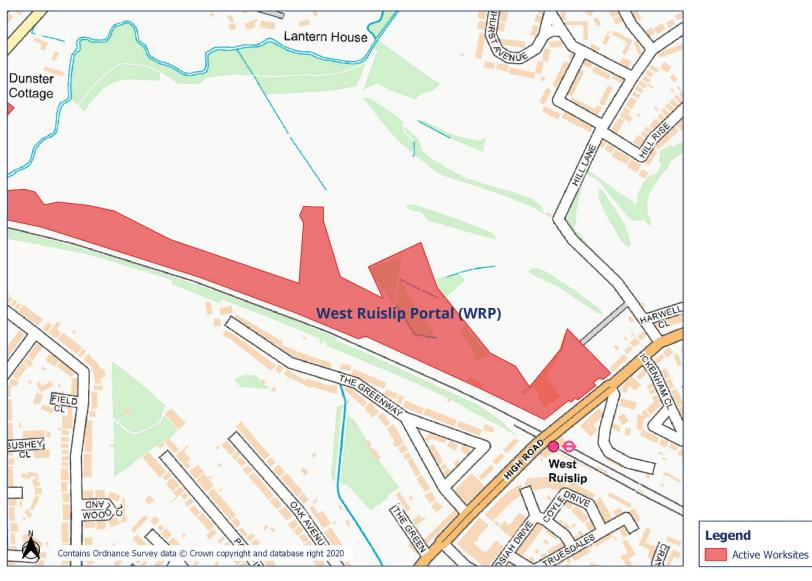
## HS2

### **Worksite Identification Plan - 2**



**Legend**Active Worksites

# **HS2** Worksite Identification Plan - 3



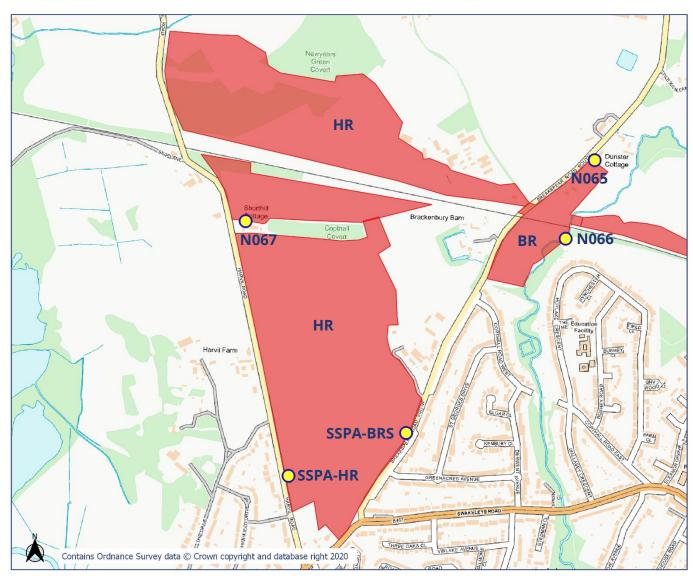
# HS2

### **Worksite Identification Plan - 4**

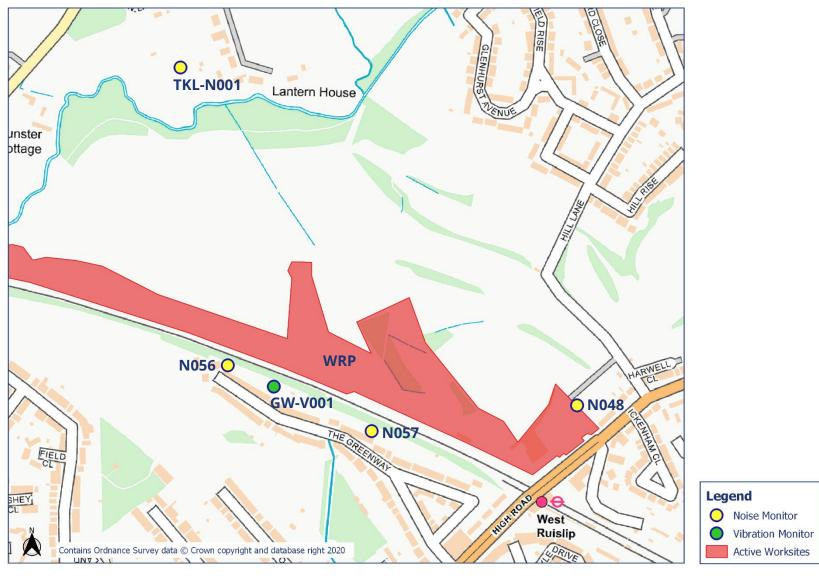


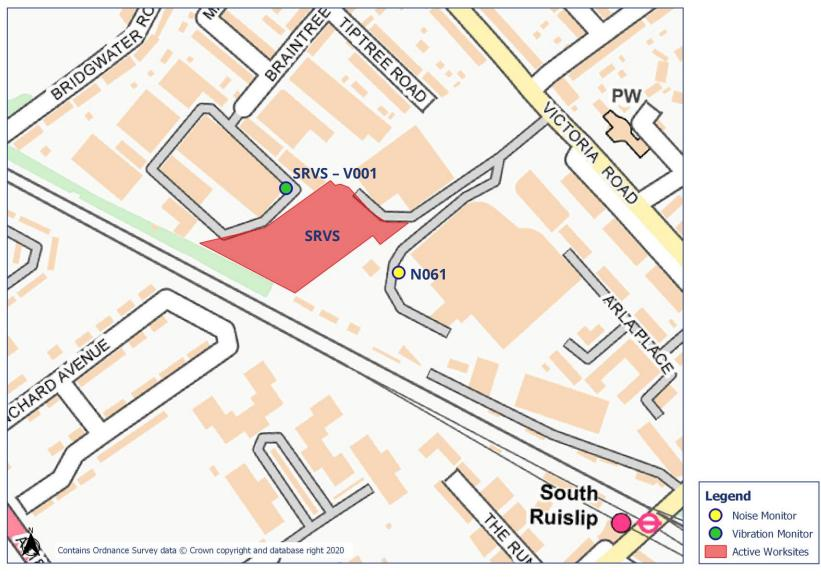
# **Appendix B Monitoring Locations**











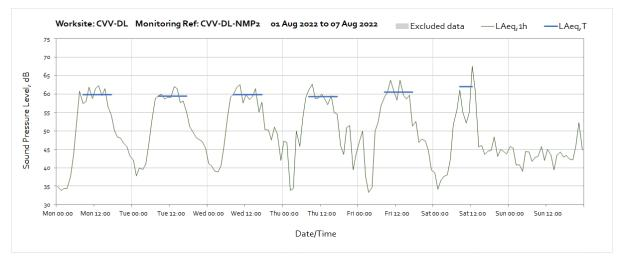
# **Appendix C Data**

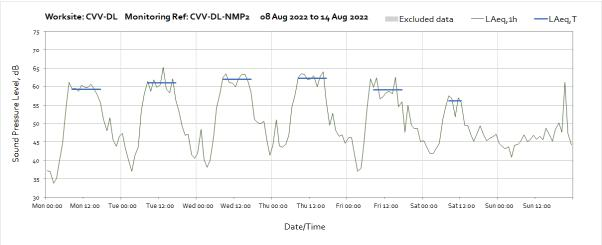
### **Noise**

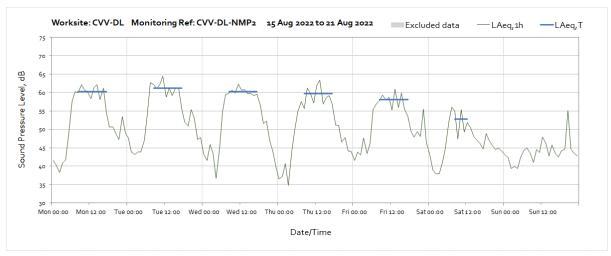
The following graphs show the hourly measured ambient noise level  $L_{Aeq,1h}$  and, where relevant, the averaged noise level  $L_{Aeq,T}$  values, where the time period T is as specified in Table 1 of HS2 Information Paper E23. Periods with adversely weather affected noise levels are greyed out and have been excluded from the calculation of the  $L_{Aeq,T}$  values in Table 3 of the main report.

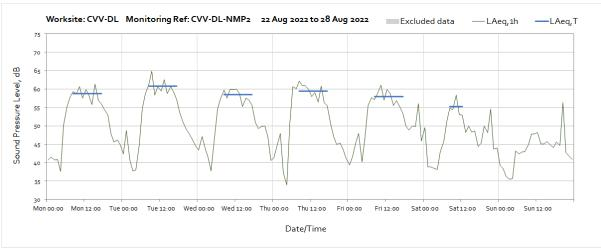
#### **Worksite: Colne Valley Viaduct Dews Lane (CVV-DL)**

#### **Monitoring Ref: CVV-DL-NMP2**







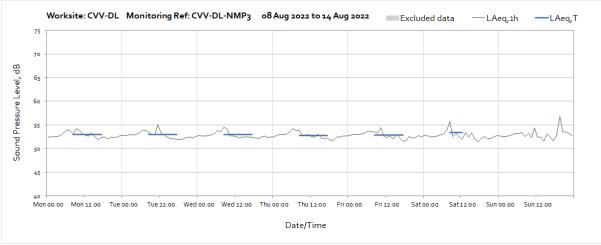




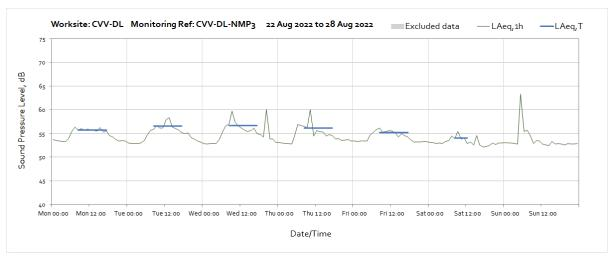
### **Worksite: Colne Valley Viaduct Dews Lane (CVV-DL)**

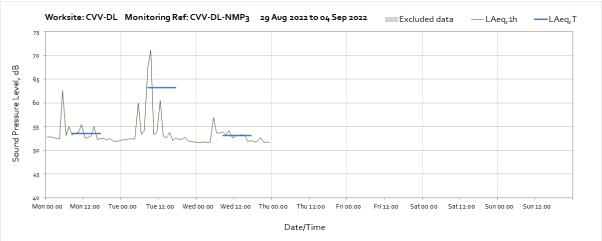
### **Monitoring Ref: CVV-DL-NMP3**





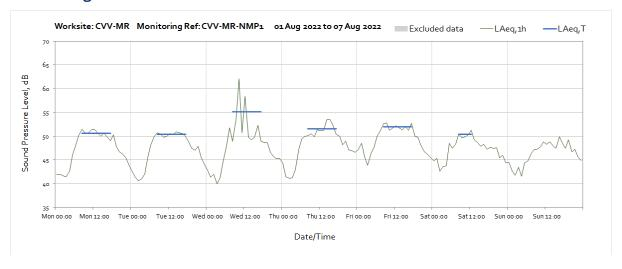


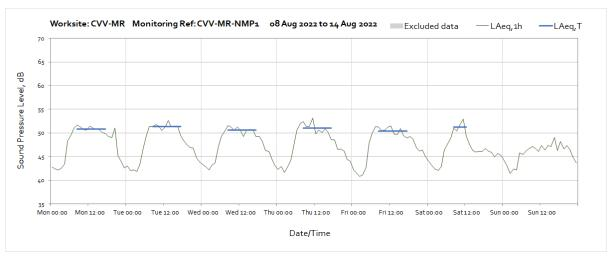


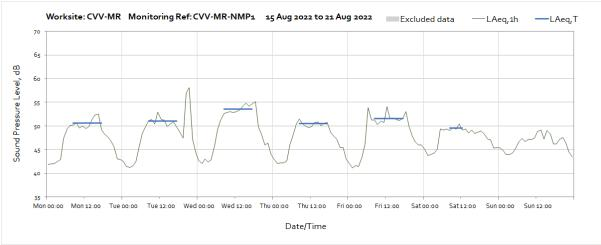


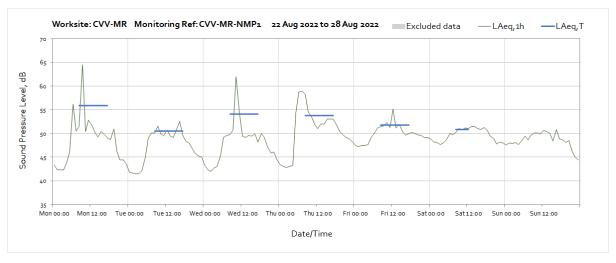
### **Worksite: Colne Valley Viaduct Moorhall Road (CVV-MR)**

### **Monitoring Ref: CVV-MR-NMP1**





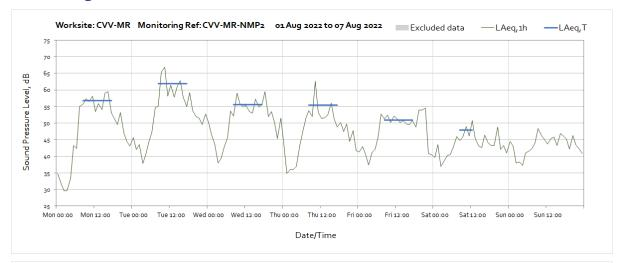


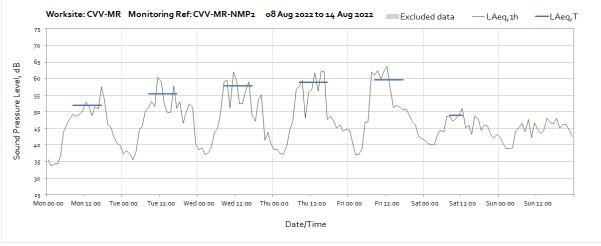


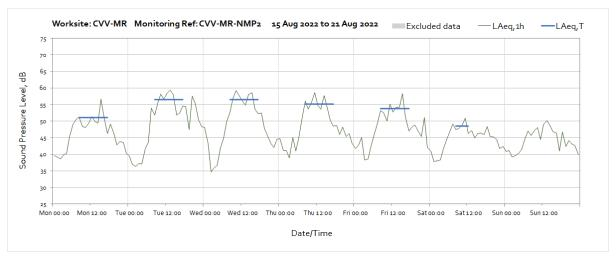


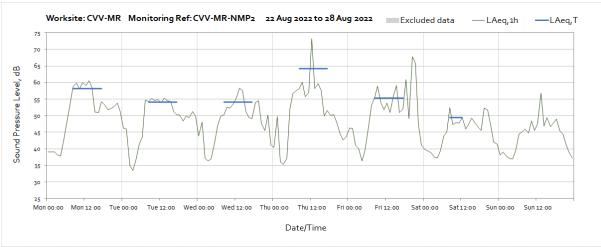
### Worksite: Colne Valley Viaduct Moorhall Road (CVV-MR)

#### **Monitoring Ref: CVV-MR-NMP2**





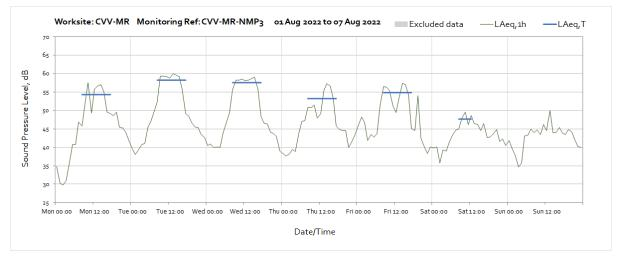


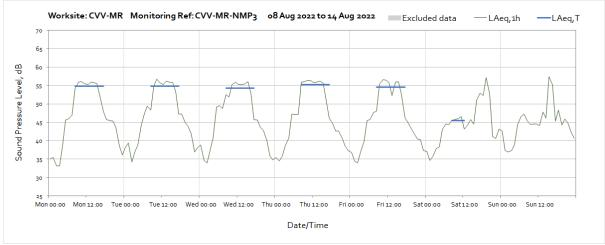


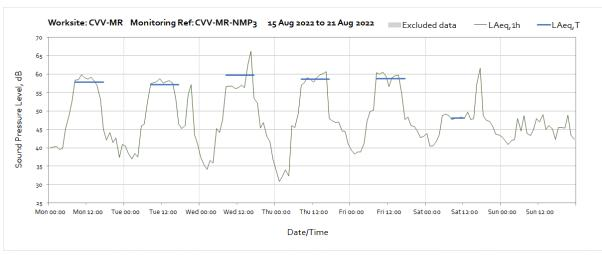


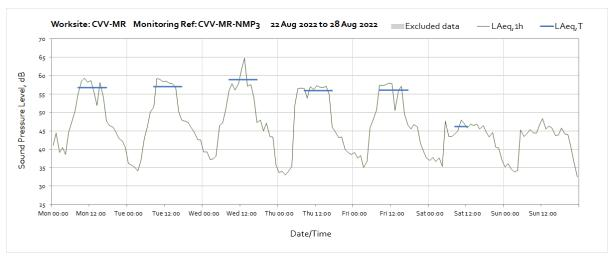
### **Worksite: Colne Valley Viaduct Moorhall Road (CVV-MR)**

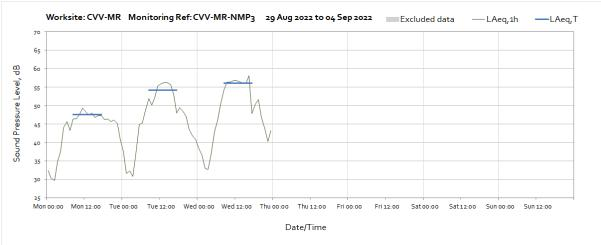
### **Monitoring Ref: CVV-MR-NMP3**



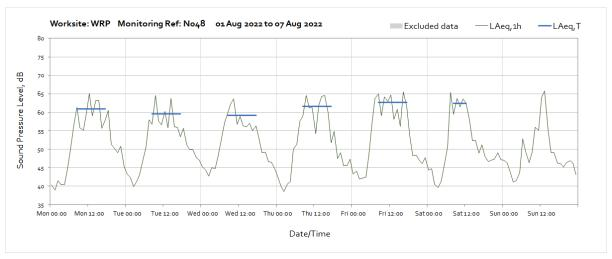


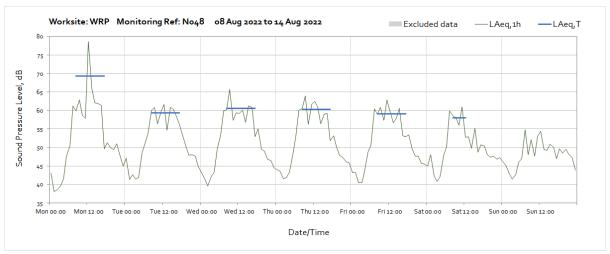


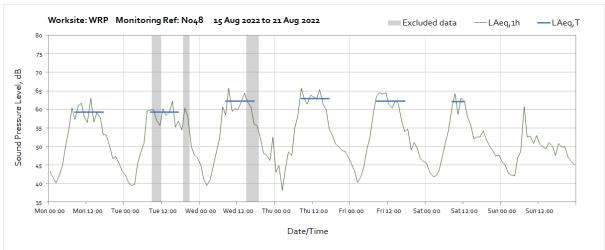


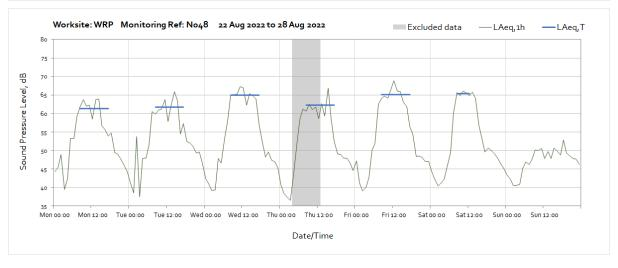


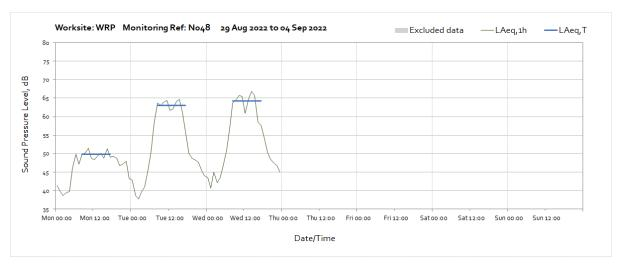
# Worksite: West Ruislip Portal (WRP) – Monitoring Ref: N048



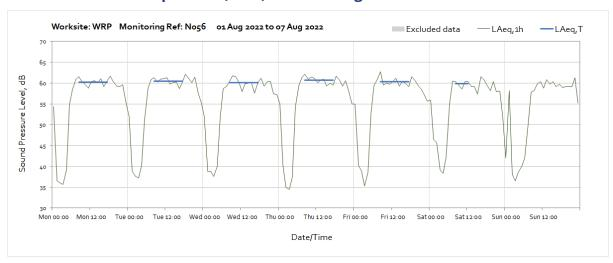


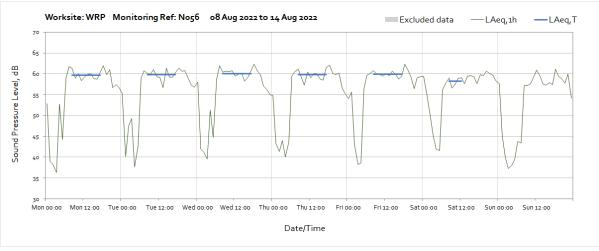


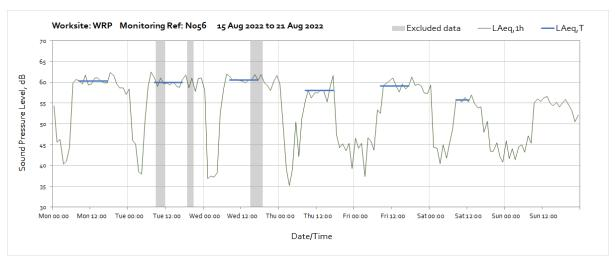


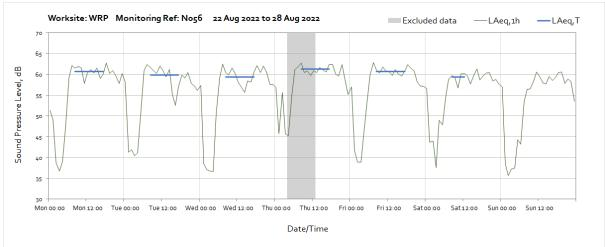


### Worksite: West Ruislip Portal (WRP) - Monitoring Ref: N056



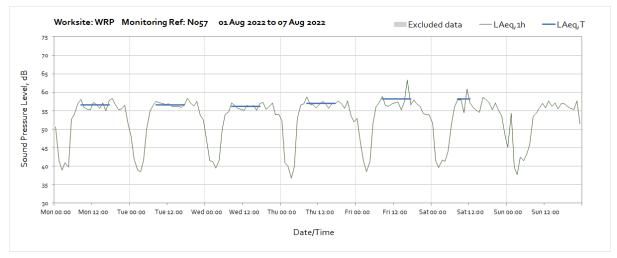


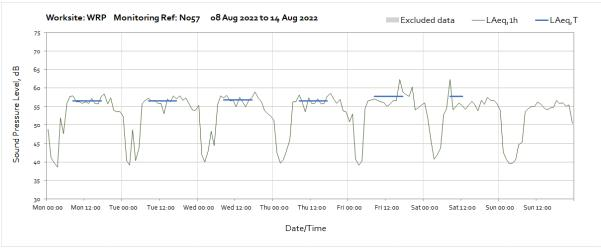




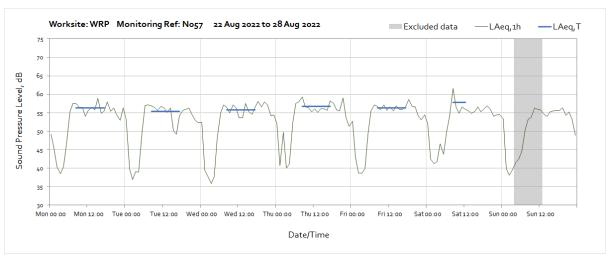


### Worksite: West Ruislip Portal (WRP) - Monitoring Ref: N057



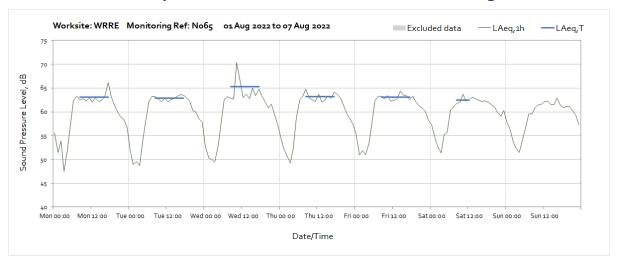


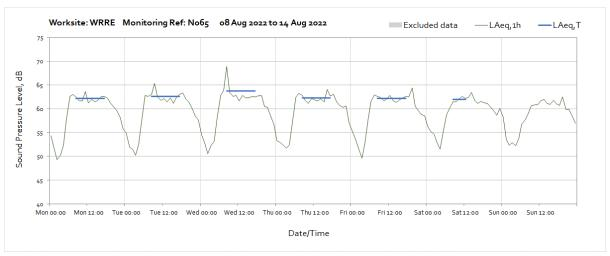


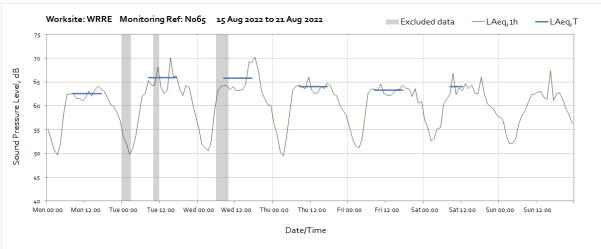


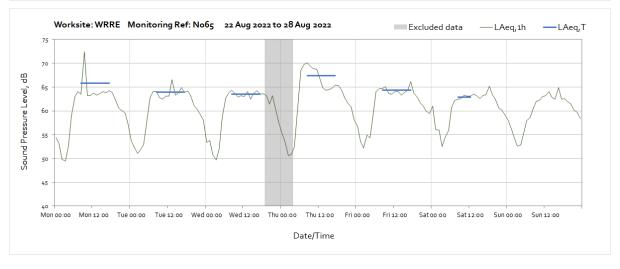


## Worksite: West Ruislip Retained Embankment (WRRE) - Monitoring Ref: N065



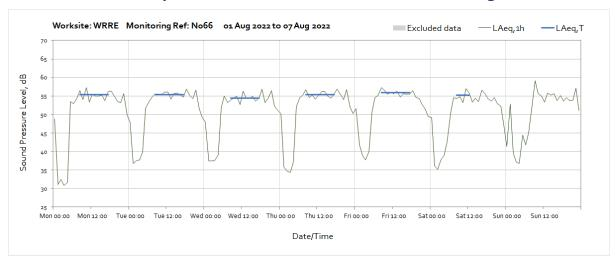


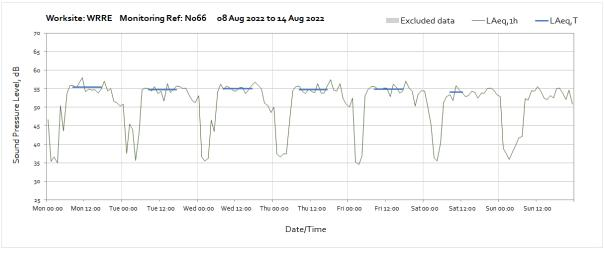


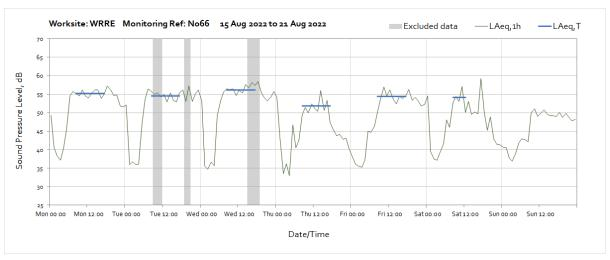


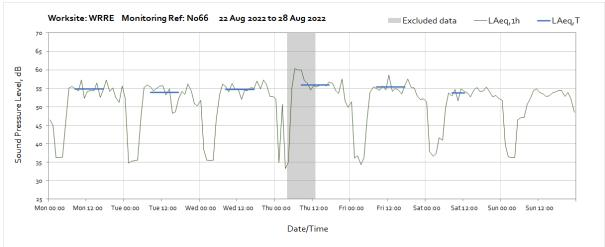


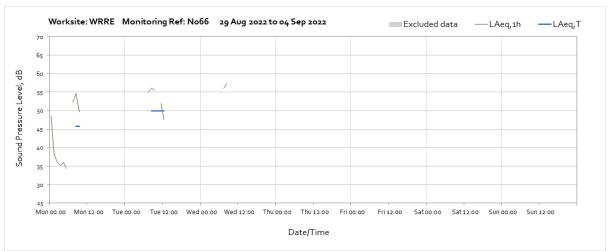
# Worksite: West Ruislip Retained Embankment (WRRE) - Monitoring Ref: N066







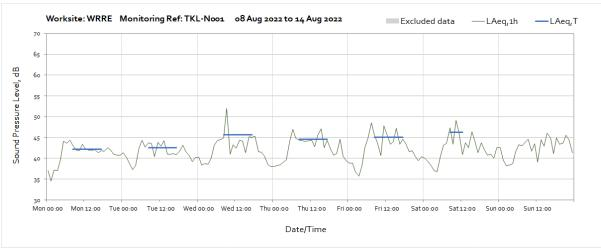


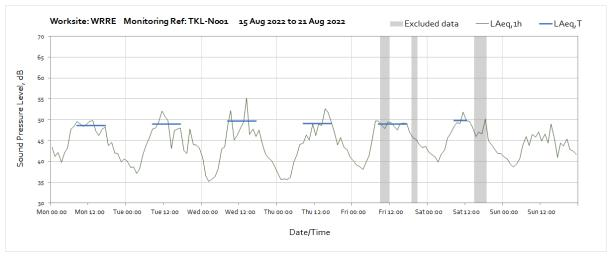


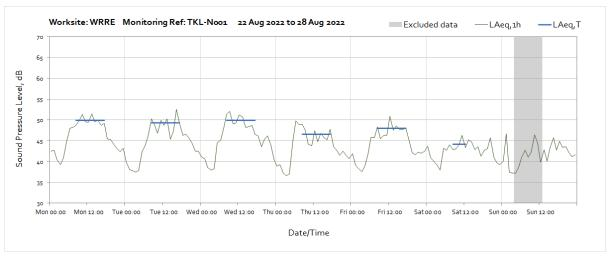
Note: Missing data throughout the week was due to loss of battery power at the monitoring station.

### Worksite: West Ruislip Retained Embankment (WRRE) - Monitoring Ref: TKL-N001



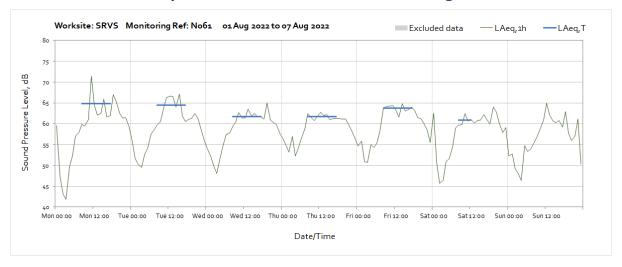


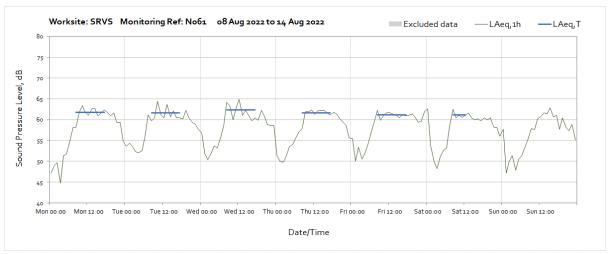


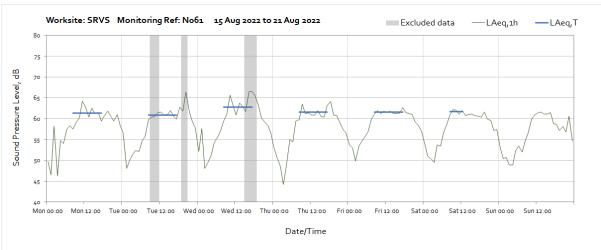


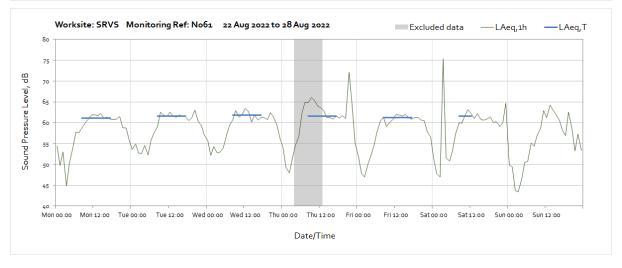


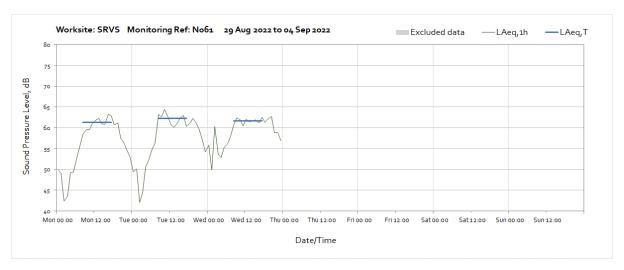
## Worksite: South Ruislip Ventilation Shaft (SRVS) - Monitoring Ref: N061



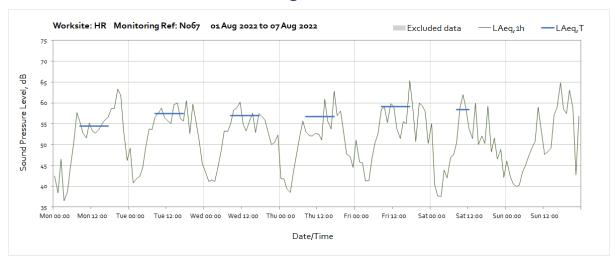


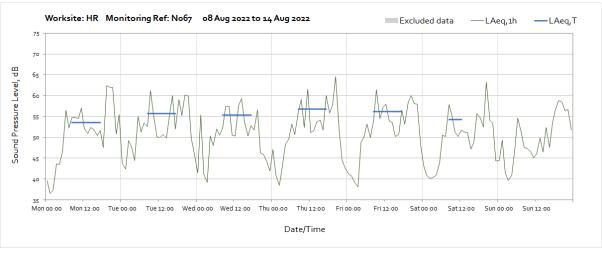


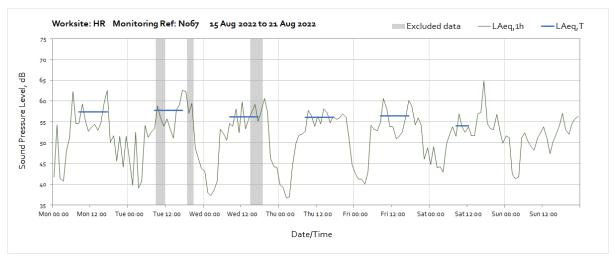


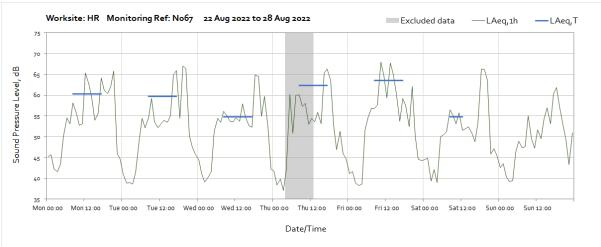


### Worksite: Harvil Road (HR) - Monitoring Ref: N067







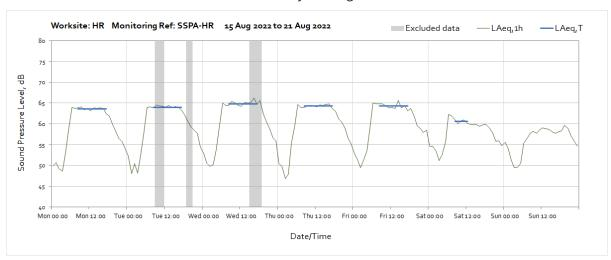


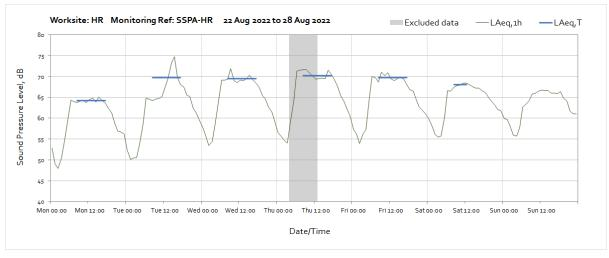


#### Worksite: Harvil Road (HR) - Monitoring Ref: SSPA-HR



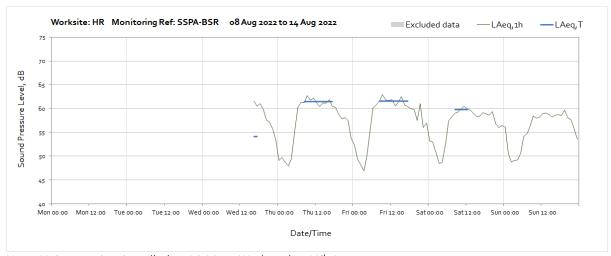
Note: Noise monitor installed at 16:00 on Wednesday 10th August.



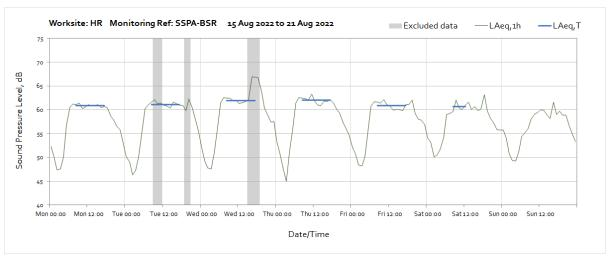


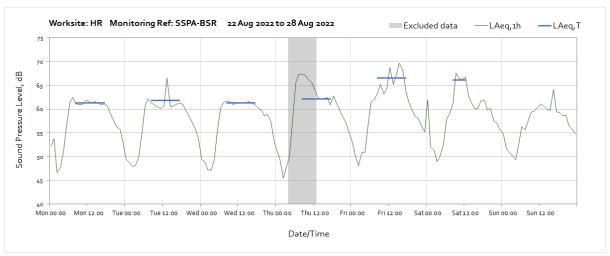


# Worksite: Harvil Road (HR) – Monitoring Ref: SSPA-BSR



Note: Noise monitor installed at 16:00 on Wednesday 10<sup>th</sup> August.



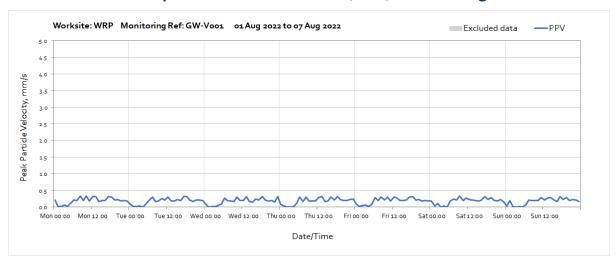


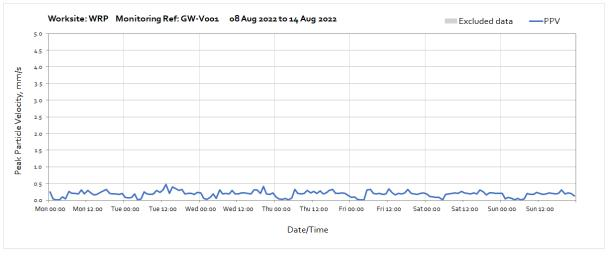


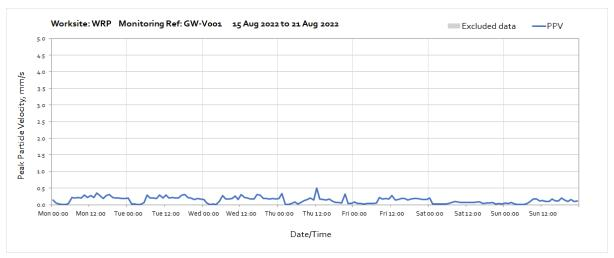
#### **Vibration**

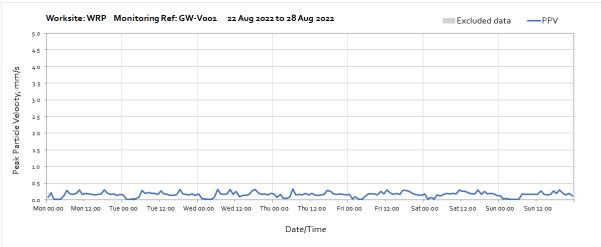
The following graphs show the hourly measured peak particle velocity PPV recorded during the monitoring period. The graphs show the highest PPV of the three orthogonal axis x, y and z. Where high values of PPV were caused by local interference with the vibration monitor, which are not representative of HS2 construction works, these values have been greyed out in the following charts and have been excluded to calculate values in Table 4 of the main report.

#### Worksite: West Ruislip Retained Embankment (WRP) - Monitoring Ref: GW-V001











#### Worksite: South Ruislip Ventilation Shaft (SRVS) - Monitoring Ref: SRVS-V001

