

Construction Noise and Vibration Monthly Report – July 2022

Cherwell District Council

Non-Tech	nical Summary	1						
Abbreviat	ions and Descriptions	2						
1 Introduction								
1.	2 Measurement Locations	4						
2 Sui	nmary of Results	5						
2.	Summary of Measured Noise Levels	5						
2.	2 Exceedances of the LOAEL and SOAEL	7						
2.	B Exceedances of Trigger Level	8						
2.	4 Complaints	8						
Appendix A Site Locations								
Appendix	B Monitoring Locations	11						
Appendix	C Data	14						
List of tak	les							
	ble of Abbreviations	2 5						
Table 2: Monitoring Locations								
Table 3: Summary of Measured dB L _{Aeq} Data over the Monitoring Period								
Table 4: Summary of Exceedances of LOAEL and SOAEL								
	mmary of Exceedances of Trigger Levels	8						
Table 6: Su	mmary of Complaints	8						

Non-Technical Summary

This Noise and Vibration Monitoring Report fulfils HS2 Limited's commitment detailed in the Environmental Minimum Requirements (EMRs), Annex 1, Code of Construction Practice, to present the results of noise and vibration monitoring carried out within Cherwell District Council during the month of July 2022.

Within this period monitoring equipment was installed at the following worksites:

- Noise monitoring was undertaken in the vicinity of the A421, Warren Farm worksite (ref: A421) where bridge installation, vegetation clearance, and embankment works were underway.
- Noise monitoring was undertaken in the vicinity of the A4421 North, Shelswell Inn worksite (ref.: A4421) where bridge removal, drainage works, Japanese knotweed remediation, site access road works, piling area preparation, railway embankment removal, pond excavation, grass cutting, ground investigation and material testing works were underway.

Further works, where monitoring did not take place, were also undertaken at:

- A421 South where compound maintenance and temporary bridge installation works were underway.
- Various locations within the Cherwell District Council area where road maintenance, vegetation clearance, grass cutting, and site drainage works took place.

There were no exceedances of the HS2 threshold levels for significant noise impacts, which are defined in Information Paper E23 (https://www.gov.uk/government/publications/hs2-information-papers-environment), during the reporting period.

There were no exceedances of trigger levels as defined in Section 61 consents during the reporting period.

No complaints were received during the monitoring period.

Abbreviations and Descriptions

The abbreviations, descriptions and project terminology used within this report can be found in Table 1.

Table 1: Table of Abbreviations

Acronym/Term	Definition
L _{Aeq,T}	See equivalent continuous sound pressure level
Ambient sound	A description of the all-encompassing sound at a given location and time which will include sound from many sources near and far. Ambient sound can be quantified in terms of the equivalent continuous sound pressure level, $L_{pAeq,T}$
Decibel(s), or dB	Between the quietest audible sound and the loudest tolerable sound there is a million to one ratio in sound pressure (measured in Pascal (Pa)). Because of this wide range, a level scale called the decibel (dB) scale, based on a logarithmic ratio, is used in sound measurement. Audibility of sound covers a range of approximately 0 -140dB.
Decibel(s) A- weighted, or dB(A)	The human ear system does not respond uniformly to sound across the detectable frequency range and consequently instrumentation used to measure sound is weighted to represent the performance of the ear. This is known as the 'A weighting' and is written as 'dB(A)'.
Equivalent continuous sound pressure level, or L _{Aeq,T}	An index used internationally for the assessment of environmental sound impacts. It is defined as the notional unchanging level that would, over a given period of time (T), deliver the same sound energy as the actual time-varying sound over the same period. Hence fluctuating sound levels can be described in terms of an equivalent single figure value, typically expressed as a decibel level.
Exclusion of data	Measurement of noise levels can be affected by weather conditions such as prolonged periods of rain, winds speeds higher than 5m/s and snow/ice ground cover. Noise levels measured during these periods are considered not representative of normal noise conditions at the site and, for the purposes of this report, are excluded from the assessment of exceedances and calculation of typical noise levels and are also greyed out in charts. Identifiable incongruous noise and vibration events not attributable to HS2 construction noise are also excluded.
Façade	A facade noise level is the noise level 1m in front of a large reflecting surface. The effect of reflection, is to produce a slightly higher (typically +3 dB) sound level than it would be if the reflecting surface was not there.
Free-field	A free-field noise level is the noise level measured at a location where no reflective surfaces, other than the ground, lies within 3.5 metres of the microphone position.
LOAEL	Lowest Observed Adverse Effect Level - the level above which adverse effects on health and quality of life can be detected.
Peak particle velocity, or PPV	Instantaneous maximum velocity reached by a vibrating element as it oscillates about its rest position. The PPV is a simple indicator of perceptibility and risk of damage to structures due to vibration. It is usually measured in mm/s.
SOAEL	Significant Observed Adverse Effect Level - the level above which significant adverse effects on health and quality of life occur.
Sound pressure level	The parameter by which sound levels are measured in air. It is measured in decibels. The threshold of hearing has been set at 0dB, while the threshold of pain is approximately 120dB. Normal speech is approximately 60dB at a distance of 1 metre and a change of 3dB in a time varying sound signal is commonly regarded as being just detectable. A change of 10dB is subjectively twice, or half, as loud.
Vibration dose value, or VDV	An index used to evaluate human exposure to vibration in buildings. While the PPV provides information regarding the magnitude of single vibration events, the VDV provides a measure of the total vibration experienced over a specified period of time (typically 16h daytime and 8h night-time). It takes into account the magnitude, the number and the duration of vibration events and can be used to quantify exposure to continuous, impulsive, occasional and intermittent vibration. The vibration dose value is measured in m/s ^{1.75} .

1 Introduction

- 1.1.1 HS2 is required to undertake noise (and vibration) monitoring as necessary to comply with the requirements of the High Speed Rail (London-West Midlands) Environmental Minimum Requirements, including specifically Annex 1: Code of Construction Practice, in addition to any monitoring requirements arising from conditions imposed through consents under Section 61 of the Control of Pollution Act, 1974 or through Undertakings & Assurances given to third parties. Such monitoring may be undertaken for the following purposes:
 - monitoring the impact of construction works;
 - to investigate complaints, incidents and exceedance of trigger levels; or
 - monitoring the effectiveness of noise and vibration control measures.
- 1.1.2 Monitoring data and interpretive reports are to be provided to each relevant local authority on a monthly basis and shall include a summary of the construction activities occurring, the data recorded over the monitoring period, any complaints received, any periods in exceedance of agreed trigger levels, the results of any investigations and any actions taken or mitigation measures implemented. This report provides noise data, and interpretation thereof, for monitoring carried out by HS2 within the Cherwell District Council (CDC) area for the period 1st to 31st July 2022.
- 1.1.3 Construction sites in the local authority area where monitoring was undertaken during this period include:
 - A421 Warren Farm worksite ref.: A421-N1 (see Works Identification Plan 1 in Appendix A), where the following work activities were undertaken:
 - Construction of A421 bridge structure, including abutment wall construction, concrete pouring, steel fixing, formwork installation and removal.
 - o Installation of the bridge deck.
 - Formation of embankment.
 - Vegetation clearance.
 - A4421 North, Shelswell Inn, worksite ref.: NPF-N1 (see Works Identification Plan 1 in Appendix A), where the following work activities were undertaken:
 - o Bridge removal.

- Drainage works.
- Japanese knotweed remediation.
- Site access road works.
- Piling area preparation.
- o Railway embankment removal.
- Ground investigation and material testing.
- Pond excavation.
- Grass cutting.
- 1.1.4 Further works, where monitoring did not take place, were also undertaken at:
 - A421 South where compound maintenance and bridge installation works were underway.
 - Various locations within the Cherwell District Council area where road maintenance, vegetation clearance, grass cutting, and site drainage took place.
- 1.1.5 The applicable standards, guidance, and monitoring methodology are outlined in the construction noise and vibration monitoring methodology report which can be found at the following location https://www.gov.uk/government/collections/monitoring-the-environmental-effects-of-hs2. Noise and vibration monitoring reports for previous months can also be found at this location.

1.2 Measurement Locations

- 1.2.1 Two monitoring installations were present during July in the CDC area. Table 2 summarises the position of noise monitoring installations within the CDC area in July 2022.
- 1.2.2 Monitoring location A421-N1 was offline throughout the month due to power supply issues. A replacement power module due for installation has been delayed and a temporary replacement is currently being pursued.
- 1.2.3 Maps showing the position of noise monitoring installations are presented in Appendix B.

Table 2: Monitoring Locations

Worksite Reference	Measurement Reference	Address
A421	A421-N1	A421 Warren Farm
A4421	NPF-N1	A4421 North, Shelswell Inn

2 Summary of Results

2.1 Summary of Measured Noise Levels

2.1.1 Table 3 presents a summary of the measured noise levels at each monitoring location over the reporting period. The $L_{Aeq,T}$ is presented for each of the relevant time periods averaged over the calendar month, along with the highest single period $L_{Aeq,T}$ that was found to occur within the month.

Table 3: Summary of Measured dB $L_{\mbox{\scriptsize Aeq}}$ Data over the Monitoring Period

Worksite Reference	Measurement Reference			(Highest Day L _{Aeq,T})			Saturday Average L _{Aeq,T} (Highest Day L _{Aeq,T})			Sunday / Public Holiday Average L _{Aeq,T} (Highest Day L _{Aeq,T})					
				0700 - 0800	0800 - 1800	1800 - 1900	1900 - 2200	2200 - 0700	0700 - 0800	0800 - 1300	1300 - 1400	1400 - 2200	2200 - 0700	0700 - 2200	2200 - 0700
A4421	NPF-N1	A4421 North, Shelswell Inn	Free field	56.0 (58.3)	57.0 (61.0)	53.8 (56.8)	50.5 (54.1)	48.8 (55.5)	53.2 (55.1)	54.4 (55.6)	54.2 (55.2)	52.1 (55.7)	46.2 (51.0)	52.3 (59.4)	48.7 (54.8)

Note: Monitor A421-N1 has not been presented here as no data was obtained during the reporting period due to a power supply fault that is still being addressed.

2.1.2 Appendix C presents graphs of the noise monitoring data over the month for each of the measurement locations. Noise data presented consists of the hourly L_{Aeq} values and, where relevant, the L_{Aeq,T} values (where the time period T has been taken to be the averaging period as specified in Table 1 of HS2 Information Paper E23). The full data set for the monitoring equipment can be found at the following location: https://data.gov.uk/dataset/24542ae7-dd44-444f-b259-871c4cc43b5e/environmental-monitoring-data.

2.2 Exceedances of the LOAEL and SOAEL

- 2.2.1 The lowest observed adverse effect level (LOAEL) is defined in the Planning Practice Guidance Noise (PPG) as the level above which "noise starts to cause small changes in behaviour and/or attitude, e.g. turning up volume of television; speaking more loudly; where there is no alternative ventilation, having to close windows for some of the time because of the noise. Potential for some reported sleep disturbance. Affects the acoustic character of the area such that there is a perceived change in the quality of life".
- 2.2.2 The significant observed adverse effect level (SOAEL) is defined in the 'Planning Practice Guidance Noise' as the level above which "noise causes a material change in behaviour and/or attitude, e.g. avoiding certain activities during periods of intrusion; where there is no alternative ventilation, having to keep windows closed most of the time because of the noise. Potential for sleep disturbance resulting in difficulty in getting to sleep, premature awakening and difficulty in getting back to sleep. Quality of life diminished due to change in acoustic character of the area."
- 2.2.3 HS2 Phase One Information Paper E23: Control of Construction Noise and Vibration sets out the LOAELs and SOAELs for construction noise.
- 2.2.4 Where reported construction noise levels exceed the LOAEL and SOAEL, relevant periods will be identified. Summary statistics to evaluate ongoing qualification for noise insulation and temporary rehousing are also presented where relevant.
- 2.2.5 Table 4 presents a summary of recorded exceedances of the LOAEL and SOAEL at each measurement location over the reporting period, including the number of exceedances during each time period.

Table 4: Summary of Exceedances of LOAEL and SOAEL

Worksite Reference	Measurement Reference	Site Address	Day (Weekday, Saturday, Sunday, Night)	Time Period	Number of Exceedances of LOAEL	Number of Exceedances of SOAEL
A4421	NPF-N1	A4421, Shelswell Inn	All days	All periods	No exceedance	No exceedance

- 2.2.6 No exceedance of the LOAEL that may have been due to HS2 construction works was recorded during July 2022.
- 2.2.7 No exceedance of the SOAEL that was due to HS2 construction works was recorded during July 2022.

2.3 Exceedances of Trigger Level

2.3.1 Table 5 provides a summary of exceedances of the Section 61 trigger noise levels determined to be due to HS2 related construction noise measured during the reporting period, along with the findings of any investigation.

Table 5: Summary of Exceedances of Trigger Levels

Complaint Reference Number (if applicable)	Worksite Reference	Date and Time Period	ldentified Source	Results of Investigation (including noise monitoring results)	Actions Taken
-	-	-	-	-	-

2.4 Complaints

2.4.1 Table 6 provides a summary of complaint information related to noise and vibration received during the reporting period, along with the findings of any investigation.

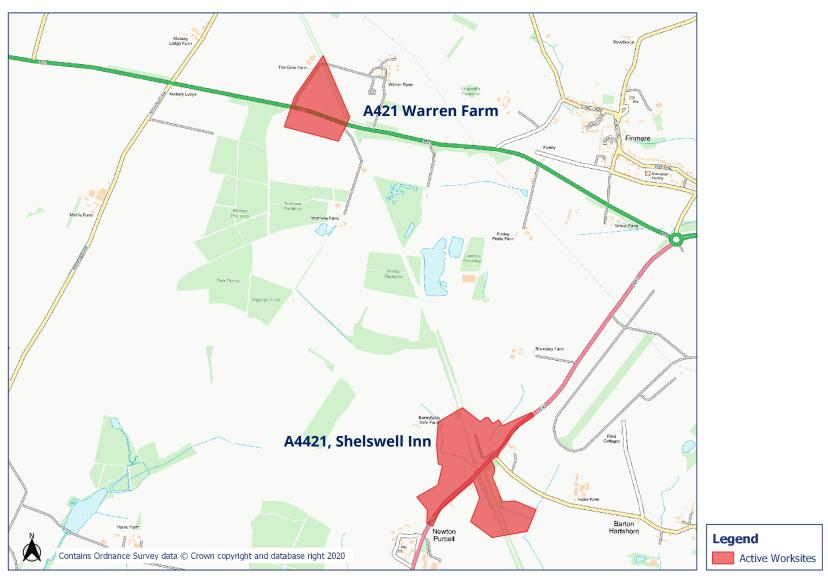
Table 6: Summary of Complaints

Complaint Reference Number	Worksite Description of Reference Complaint		Results of Investigation	Actions Taken
-	-	-	-	-

Appendix A Site Locations

OFFICIAL

HS2 Worksite Identification Plan - Overview



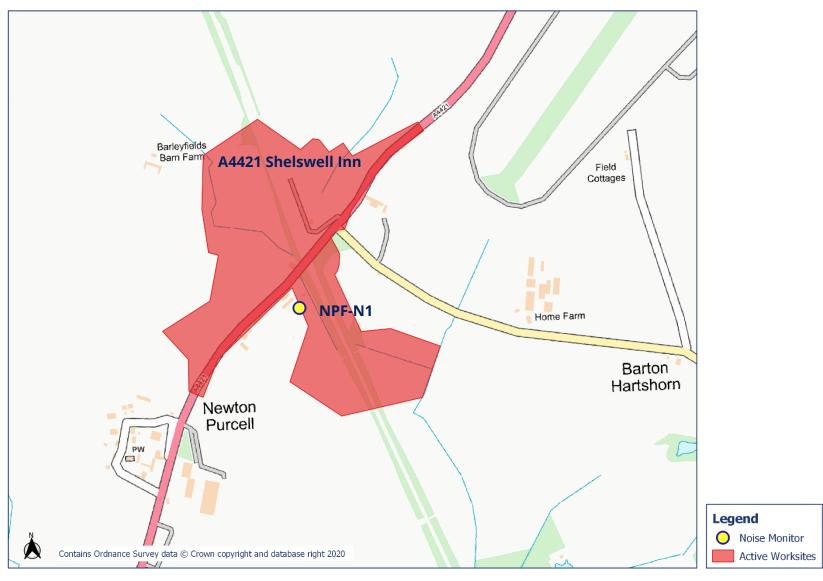
Appendix B Monitoring Locations



HS2 Noise and Vibration Monitoring Plan - 1



HS2 Noise and Vibration Monitoring Plan - 2



OFFICIAL

Appendix C Data

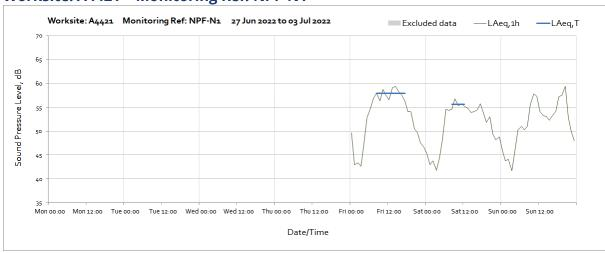
Noise

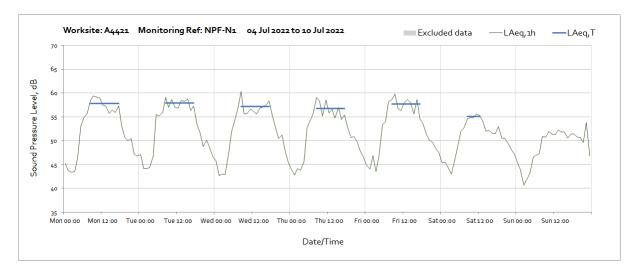
The following graphs show the hourly measured ambient noise level $L_{Aeq,1h}$ and, where relevant, the averaged noise level $L_{Aeq,T}$ values, where the time period T is as specified in Table 1 of HS2 Information Paper E23. Periods with adversely weather affected noise levels are greyed out and have been excluded from the calculation of the $L_{Aeq,T}$ values in Table 3 of the main report.

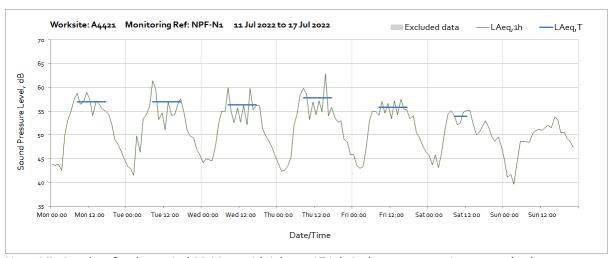
Worksite: A421 - Monitoring Ref: A421-N1

Monitor A421-N1 has not been presented here as no data was obtained during the reporting period due to a power supply fault that is still being addressed.

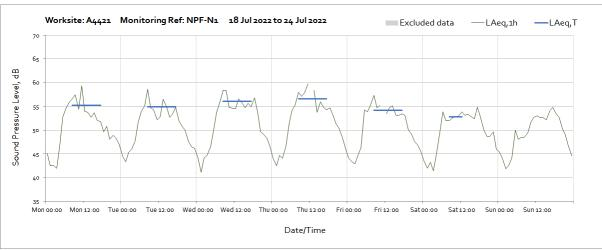
Worksite: A4421 - Monitoring Ref: NPF-N1







Note: Missing data for the period 23:00 to midnight on 17 July is due to automatic system check.



Note: Missing data for the periods 12:00 to 13:00 on 21 July and11:00 to 12:00 on 22 July was due to monitor maintenance.

